Subject: Pico Robertson resident -- drawing of Assembly Districts

From: DRA <

Date: 7/26/2011 12:12 AM

To:

Debra Cheney

Los Angeles, Ca 90035

Dear Commisioners of the 2011 District drawings

I am a resident of the Pico-Robertson neighborhood. We live between Robertson & La Cienega, south of PIco. Our family is Orthodox Jewish and we have a very, very strong daily connection to our adjacent neighborhood: Beverlywood, Beverly Hills and the Fairfax/Hancock Park neighborhoods. All of our neighborhoods constitute a single COI

<u>Please</u> keep the Pico/Robertson neighborhood part of the LAMWS district.

While we live in Pico/Robertson, my daughter attends high school on La Brea (she takes the bus there.) We shop attend classes and community events in the Fairfax/La Brea neighborhood. I go to a support group in Hancock Park. Almost every Friday night or Saturday day, we walk to friends who live in Beverlywood. For us, these three neighborhoods constitute one unified community.

I am proud to live in Pico/Robertson and enjoy the diversity of our community while still being strongly connected to the greater Orthodox community. I get the regular emails from the SoRo Neighborhood Council. We are grateful and thrilled that our local library is now open on Sundays (as Sabbath observant Jews we could not use the library on Saturdays.) The community which the library services includes the Pico/Robertson and Beverlywood neighborhoods.

Honorable Commissioners, I respect the difficulty of your job and how great are the ramifications of your decisions. Thank you for taking the time to read the emails we are sending you.

Most respectfully yours, Debra Cheney Pico Robertson resident

Subject: Proposed redrawing of district s

From: C Nassif <

Date: 7/26/2011 12:28 PM

To:

To whom it may concern:

This is to inform and make known that our community (Westchester) is part of Westchester/Playa del Rey/Playa Vista and is recognized as such by the City of Los Angeles and should remain in the same districts. Secondly, that we share common interests with the South Bay Cities and should be included with them. Exemplary issues include, but are not limited to, transportation issues (e.g. LAX), beach/coastal environmental issues. We do not share much in common with the cities to the east such as Inglewood, Compton, Lennox, Gardena, South Central, West Athens, Westmont and Florence-Graham, as much as those communities would like to emulate and pass for/be associated (in any way) with Westchester and other beach cities. Sincerely,

Dr. C. Nassif

Subject: Protect South LA - Don't Divide my Community

From: Chuma Obiora <

Date: 7/26/2011 10:01 AM

To: <

Subject: Protecting African Americans -Equitable districts

From: J WILLI <

Date: 7/26/2011 12:31 PM

To: <

Please protect the voting rights and representation of African Americans in the great State of California. The current map is not fair and needs to be revised.

I am a native Californian and the descendent of slaves with a rich American history. My parents and their parents have earned a fair deal.

Do the right thing, now. I vote.

Thank you.

Julia M. Williams

Los Angeles, CA 90008

From: Celes King IV <

Date: 7/26/2011 12:23 AM

To:

From: Celes King IV <

Subject: 33rd Congressional/Senate/Assembly District

Message Body:

The 33rd Congressional District is currently the most diverse in the State of California, To radically redraw the line of this district is from my perspective more about disenfranchisment of population of specific minority groups for the next ten years. I am oppssed and appalled st the blatent disrespect for democratic process done under the umbrella of fairness. Similar kinds of devious tactics are being used to disenfranchise whole populations of voters in the other four Assembly & two senate districts. What many of us here are seeing is a last gasp effort by mainstream white power mongers to control the elected offices for the next ten years so they can continue to roll the clock back with the placement of 21st century JIM CROW LAWS that will take the coming minority majority ten additional years to correct. Of course by then California will be tanamount to a third world country with only two groups. Those that HAVE and the HAVE NOTS

_ _

This mail is sent via contact form on Citizens Redistricting Commission

From: Don Jukam <

Date: 7/26/2011 6:22 AM

To:

From: Don Jukam <

Subject: Vally Village Redistricting

Message Body:

Please do not divide the Valley Village community.

For better or worse, LA is divided into a numnber of communities. The divisions have taken place "naturally." Pls do not disturb a sense of community. It's as if you wish to stiffle a shared interest.

We do not believe in gerrymandering. Pls do not make this political. We purchased here for a reason, i.e., community. Do not destroy that sense of community.

Thank you.

Don Jukam

_ -

This mail is sent via contact form on Citizens Redistricting Commission

From: Thomas Ward <

Date: 7/26/2011 7:02 AM

To:

From: Thomas Ward ≤
Subject: We badly need re-districting

Message Body:

I am a resident of the 33rd U.S. Congressional District (Rep. Karen Bass) and I strongly encourage our district boundaries to include more diversity. I am an American-American (Caucasian) and it is very apparent that Ms. Bass is only interested in serving the needs of African-American constituents. She ignores the needs of any other race of people and our district is diverse. We badly need the district boundaries re-drawn so that everyone is represented. the black population of our district is only 24%, but it is the only constituency that she serves. It is high time for all residents to be represented instead of the usual racial politics. Thank you.

_ _

This mail is sent via contact form on Citizens Redistricting Commission

From: Paul Klose <

Date: 7/26/2011 9:13 AM

To:

From: Paul Klose <

Subject: WLADT Congress

Message Body:

Overall it's good, but I see the district as a beach/hills communities/demographic, thus I would like to see these adjustments:

- 1. More of Santa Monica Mountains in the South San Fernando Valley (possibly including Hidden Hills) vs. Less of Beverly Hills and the strip extending East into Mid-City.
- 2. No Lomita vs. more of South Redondo Beach and Southwest Torrance.

- -

This mail is sent via contact form on Citizens Redistricting Commission

From: Paul Klose <

Date: 7/26/2011 9:27 AM

To:

From: Paul Klose <

Subject: AVSCV Congress

Message Body:

How can you leave Lancaster and parts of Quartz Hill out of this district (the Northern district border should be LA County border)?

It would be better to lose the Ventura County/Simi Valley part. Then EVENT could be decreased in Oak Park/Westlake Village. SFVWC borders would be adjusted accordingly to make the districts equal.

- -

This mail is sent via contact form on Citizens Redistricting Commission

From: "Dr. Deborah Sims LeBlanc" <

Date: 7/26/2011 9:27 AM

To:

From: Dr. Deborah Sims LeBlanc <

Subject: Support for July 25 - Proposed maps

Message Body: Dear commission:

I am writing in support of the July 25 proposed redistricting maps which would preserve black voting areas: 4 CD, 6 AD, 2 SD.

- -

This mail is sent via contact form on Citizens Redistricting Commission

RECEIVED

JUL 2 6 2011

Dear Members of the Citizens Redistricting Commission:

Per	
-----	--

Thank you for your hard work and diligence in drafting the new boundaries for our Congressional, Board of Equalization, Senate and Assembly Districts. My name is Wayne Chaney. I am writing you on behalf of my particular community of interest, the North Long Beach Community.

I support your current visualizations that place all of North Long Beach into the same Congressional and Senate Districts as neighboring Carson, Rancho Dominguez and Compton. However, your recent visualizations propose a map that divides North Long Beach into three separate Assembly Districts.

I respectfully request that you consider placing all of North Long Beach, including everything north of Del Amo Blvd. into the same Assembly District with Carson, Rancho Dominguez and Compton. This will unify our community of interests; African Americans, Latinos, Pacific Islanders, the California State University, Dominguez Hills and El Camino College - Compton Center communities and historic Dominguez Rancho communities.

This will ensure that North Long Beach residents have appropriate representation and are connected to similar communities of interest.

Thank you for your consideration.

Sincerely yours,

Wayne Chaney

RECEIVED

JUL 2 6 2011

Dear Members of the Citizens Redistricting Commission:

Per	
-----	--

Thank you for your hard work and diligence in drafting the new boundaries for our Congressional, Board of Equalization, Senate and Assembly Districts. My name is Deliana Speights. I am writing you on behalf of my particular community of interest, the North Long Beach Community.

I support your current visualizations that place all of North Long Beach into the same Congressional and Senate Districts as neighboring Carson, Rancho Dominguez and Compton. However, your recent visualizations propose a map that divides North Long Beach into three separate Assembly Districts.

I respectfully request that you consider placing all of North Long Beach, including everything north of Del Amo Blvd. into the same Assembly District with Carson, Rancho Dominguez and Compton. This will unify our community of interests; African Americans, Latinos, Pacific Islanders, the California State University, Dominguez Hills and El Camino College - Compton Center communities and historic Dominguez Rancho communities.

This will ensure that North Long Beach residents have appropriate representation and are connected to similar communities of interest.

Thank you for your consideration.

Sincerely yours,

Deliana Speights

RECEIVED

JUL 2 6 2011

Dear Members of the Citizens Redistricting Commission:

Per

Thank you for your hard work and diligence in drafting the new boundaries for our Congressional, Board of Equalization, Senate and Assembly Districts. My name is Christine Buckley. I am writing you on behalf of my particular community of interest, the North Long Beach Community.

I support your current visualizations that place all of North Long Beach into the same Congressional and Senate Districts as neighboring Carson, Rancho Dominguez and Compton. However, your recent visualizations propose a map that divides North Long Beach into three separate Assembly Districts.

I respectfully request that you consider placing all of North Long Beach, including everything north of Del Amo Blvd. into the same Assembly District with Carson, Rancho Dominguez and Compton. This will unify our community of interests; African Americans, Latinos, Pacific Islanders, the California State University, Dominguez Hills and El Camino College - Compton Center communities and historic Dominguez Rancho communities.

This will ensure that North Long Beach residents have appropriate representation and are connected to similar communities of interest.

Thank you for your consideration.

Sincerely yours,

Christine Buckley

RECEIVED

Citizens Redistricting Commission 1130 K Street, Suite 101 Sacramento. CA 95814 Dear Members of the Citizens Redistricting Commission:

Thank you for your hard work and diligence in drafting the new boundaries for our Congressional, Board of Equalization, Senate and Assembly Districts. My name is Esmeralda Flanagan. I am writing you on behalf of my particular community of interest, the North Long Beach Community.

I support your current visualizations that place all of North Long Beach into the same Congressional and Senate Districts as neighboring Carson, Rancho Dominguez and Compton. However, your recent visualizations propose a map that divides North Long Beach into three separate Assembly Districts.

I respectfully request that you consider placing all of North Long Beach, including everything north of Del Amo Blvd. into the same Assembly District with Carson, Rancho Dominguez and Compton. This will unify our community of interests; African Americans, Latinos, Pacific Islanders, the California State University, Dominguez Hills and El Camino College - Compton Center communities and historic Dominguez Rancho communities.

This will ensure that North Long Beach residents have appropriate representation and are connected to similar communities of interest.

Thank you for your consideration.

Sincerely yours,

Esmeralda Flanagan

RECEIVED

JUL 2 6 2011

Per	
-----	--

Dear Members of the Citizens Redistricting Commission:

Thank you for your hard work and diligence in drafting the new boundaries for our Congressional, Board of Equalization, Senate and Assembly Districts. My name is Steven Neal. I am writing you on behalf of my particular community of interest, the North Long Beach Community.

I support your current visualizations that place all of North Long Beach into the same Congressional and Senate Districts as neighboring Carson, Rancho Dominguez and Compton. However, your recent visualizations propose a map that divides North Long Beach into three separate Assembly Districts.

I respectfully request that you consider placing all of North Long Beach, including everything north of Del Amo Blvd. into the same Assembly District with Carson, Rancho Dominguez and Compton. This will unify our community of interests; African Americans, Latinos, Pacific Islanders, the California State University, Dominguez Hills and El Camino College - Compton Center communities and historic Dominguez Rancho communities.

This will ensure that North Long Beach residents have appropriate representation and are connected to similar communities of interest.

Thank you for your consideration.

Sincerely yours,

Steven Neal

RECEIVED

JUL 2 6 2011

Per	
LAI	

Dear Members of the Citizens Redistricting Commission:

Thank you for your hard work and diligence in drafting the new boundaries for our Congressional, Board of Equalization, Senate and Assembly Districts. My name is Malachi Neal. I am writing you on behalf of my particular community of interest, the North Long Beach Community.

I support your current visualizations that place all of North Long Beach into the same Congressional and Senate Districts as neighboring Carson, Rancho Dominguez and Compton. However, your recent visualizations propose a map that divides North Long Beach into three separate Assembly Districts.

I respectfully request that you consider placing all of North Long Beach, including everything north of Del Amo Blvd. into the same Assembly District with Carson, Rancho Dominguez and Compton. This will unify our community of interests; African Americans, Latinos, Pacific Islanders, the California State University, Dominguez Hills and El Camino College - Compton Center communities and historic Dominguez Rancho communities.

This will ensure that North Long Beach residents have appropriate representation and are connected to similar communities of interest.

Thank you for your consideration.

Sincerely yours,

Malachi Neal

RECEIVED

Citizens Redistricting Commission 1130 K Street, Suite 101 Sacramento, CA 95814

JUL	Ł.	4.011	
Per			

Dear Members of the Citizens Redistricting Commission:

Thank you for your hard work and diligence in drafting the new boundaries for our Congressional, Board of Equalization, Senate and Assembly Districts. My name is Erika Neal. I am writing you on behalf of my particular community of interest, the North Long Beach Community.

I support your current visualizations that place all of North Long Beach into the same Congressional and Senate Districts as neighboring Carson, Rancho Dominguez and Compton. However, your recent visualizations propose a map that divides North Long Beach into three separate Assembly Districts.

I respectfully request that you consider placing all of North Long Beach, including everything north of Del Amo Blvd. into the same Assembly District with Carson, Rancho Dominguez and Compton. This will unify our community of interests; African Americans, Latinos, Pacific Islanders, the California State University, Dominguez Hills and El Camino College - Compton Center communities and historic Dominguez Rancho communities.

This will ensure that North Long Beach residents have appropriate representation and are connected to similar communities of interest.

Thank you for your consideration.

Sincerely yours,

Erika Neal

RECEIVED

JUL 2 6 2011

Dear Members of the Citizens Redistricting Commission:

Per	
-----	--

Thank you for your hard work and diligence in drafting the new boundaries for our Congressional, Board of Equalization, Senate and Assembly Districts. My name is Kakia Nichols. I am writing you on behalf of my particular community of interest, the North Long Beach Community.

I support your current visualizations that place all of North Long Beach into the same Congressional and Senate Districts as neighboring Carson, Rancho Dominguez and Compton. However, your recent visualizations propose a map that divides North Long Beach into three separate Assembly Districts.

I respectfully request that you consider placing all of North Long Beach, including everything north of Del Amo Blvd. into the same Assembly District with Carson, Rancho Dominguez and Compton. This will unify our community of interests; African Americans, Latinos, Pacific Islanders, the California State University, Dominguez Hills and El Camino College - Compton Center communities and historic Dominguez Rancho communities.

This will ensure that North Long Beach residents have appropriate representation and are connected to similar communities of interest.

Thank you for your consideration.

Sincerely yours,

Kakia Nichols

RECEIVED

JUL & ZUIT

Per_______

Dear Members of the Citizens Redistricting Commission:

Thank you for your hard work and diligence in drafting the new boundaries for our Congressional, Board of Equalization, Senate and Assembly Districts. My name is Erika Hill. I am writing you on behalf of my particular community of interest, the North Long Beach Community.

I support your current visualizations that place all of North Long Beach into the same Congressional and Senate Districts as neighboring Carson, Rancho Dominguez and Compton. However, your recent visualizations propose a map that divides North Long Beach into three separate Assembly Districts.

I respectfully request that you consider placing all of North Long Beach, including everything north of Del Amo Blvd. into the same Assembly District with Carson, Rancho Dominguez and Compton. This will unify our community of interests; African Americans, Latinos, Pacific Islanders, the California State University, Dominguez Hills and El Camino College - Compton Center communities and historic Dominguez Rancho communities.

This will ensure that North Long Beach residents have appropriate representation and are connected to similar communities of interest.

Thank you for your consideration.

Sincerely yours,

Erika Hill

Lang Breach CA 00005

RECEIVED

JUL 2 6 2011

Dear Members of the Citizens Redistricting Commission:

Per	
LOI	

Thank you for your hard work and diligence in drafting the new boundaries for our Congressional, Board of Equalization, Senate and Assembly Districts. My name is Katonja Neal. I am writing you on behalf of my particular community of interest, the North Long Beach Community.

I support your current visualizations that place all of North Long Beach into the same Congressional and Senate Districts as neighboring Carson, Rancho Dominguez and Compton. However, your recent visualizations propose a map that divides North Long Beach into three separate Assembly Districts.

I respectfully request that you consider placing all of North Long Beach, including everything north of Del Amo Blvd. into the same Assembly District with Carson, Rancho Dominguez and Compton. This will unify our community of interests; African Americans, Latinos, Pacific Islanders, the California State University, Dominguez Hills and El Camino College - Compton Center communities and historic Dominguez Rancho communities.

This will ensure that North Long Beach residents have appropriate representation and are connected to similar communities of interest.

Thank you for your consideration.

Sincerely yours,

Katonja Neal

RECEIVED

JUL 2 6 2011

Dear Members of the Citizens Redistricting Commission:

Per		

Thank you for your hard work and diligence in drafting the new boundaries for our Congressional, Board of Equalization, Senate and Assembly Districts. My name is Kari Faithful. I am writing you on behalf of my particular community of interest, the North Long Beach Community.

I support your current visualizations that place all of North Long Beach into the same Congressional and Senate Districts as neighboring Carson, Rancho Dominguez and Compton. However, your recent visualizations propose a map that divides North Long Beach into three separate Assembly Districts.

I respectfully request that you consider placing all of North Long Beach, including everything north of Del Amo Blvd. into the same Assembly District with Carson, Rancho Dominguez and Compton. This will unify our community of interests; African Americans, Latinos, Pacific Islanders, the California State University, Dominguez Hills and El Camino College - Compton Center communities and historic Dominguez Rancho communities.

This will ensure that North Long Beach residents have appropriate representation and are connected to similar communities of interest.

Thank you for your consideration.

Sincerely yours,

Kari Faithful

RECEIVED

JUL 2 5 ZWILL

Dear Members of the Citizens Redistricting Commission:

Per____

Thank you for your hard work and diligence in drafting the new boundaries for our Congressional, Board of Equalization, Senate and Assembly Districts. My name is Darlene Broom. I am writing you on behalf of my particular community of interest, the North Long Beach Community.

I support your current visualizations that place all of North Long Beach into the same Congressional and Senate Districts as neighboring Carson, Rancho Dominguez and Compton. However, your recent visualizations propose a map that divides North Long Beach into three separate Assembly Districts.

I respectfully request that you consider placing all of North Long Beach, including everything north of Del Amo Blvd. into the same Assembly District with Carson, Rancho Dominguez and Compton. This will unify our community of interests; African Americans, Latinos, Pacific Islanders, the California State University, Dominguez Hills and El Camino College - Compton Center communities and historic Dominguez Rancho communities.

This will ensure that North Long Beach residents have appropriate representation and are connected to similar communities of interest.

Thank you for your consideration.

Sincerely yours,

Darlene Broom

REC	; E	= 1	VED
JUL	2	6	2011
Per_			

Dear Members of the Citizens Redistricting Commission:

Thank you for your hard work and diligence in drafting the new boundaries for our Congressional, Board of Equalization, Senate and Assembly Districts. My name is Jose Miranda. I am writing you on behalf of my particular community of interest, the North Long Beach Community.

I support your current visualizations that place all of North Long Beach into the same Congressional and Senate Districts as neighboring Carson, Rancho Dominguez and Compton. However, your recent visualizations propose a map that divides North Long Beach into three separate Assembly Districts.

I respectfully request that you consider placing all of North Long Beach, including everything north of Del Amo Blvd. into the same Assembly District with Carson, Rancho Dominguez and Compton. This will unify our community of interests; African Americans, Latinos, Pacific Islanders, the California State University, Dominguez Hills and El Camino College - Compton Center communities and historic Dominguez Rancho communities.

This will ensure that North Long Beach residents have appropriate representation and are connected to similar communities of interest.

Thank you for your consideration.

Sincerely yours,

Jose Miranda

RECEIVED

JUL 2 5 2011

Dear Members of the Citizens Redistricting Commission:

Thank you for your hard work and diligence in drafting the new boundaries for our Congressional, Board of Equalization, Senate and Assembly Districts. My name is Roscoe Harvey. I am writing you on behalf of my particular community of interest, the North Long Beach Community.

I support your current visualizations that place all of North Long Beach into the same Congressional and Senate Districts as neighboring Carson, Rancho Dominguez and Compton. However, your recent visualizations propose a map that divides North Long Beach into three separate Assembly Districts.

I respectfully request that you consider placing all of North Long Beach, including everything north of Del Amo Blvd. into the same Assembly District with Carson, Rancho Dominguez and Compton. This will unify our community of interests; African Americans, Latinos, Pacific Islanders, the California State University, Dominguez Hills and El Camino College - Compton Center communities and historic Dominguez Rancho communities.

This will ensure that North Long Beach residents have appropriate representation and are connected to similar communities of interest.

Thank you for your consideration.

Sincerely yours,

Roscoe Harvey

RECEIVED

JUL 2 F ZUIT

Dear Members of the Citizens Redistricting Commission:

Per	

Thank you for your hard work and diligence in drafting the new boundaries for our Congressional, Board of Equalization, Senate and Assembly Districts. My name is Shante Skillern. I am writing you on behalf of my particular community of interest, the North Long Beach Community.

I support your current visualizations that place all of North Long Beach into the same Congressional and Senate Districts as neighboring Carson, Rancho Dominguez and Compton. However, your recent visualizations propose a map that divides North Long Beach into three separate Assembly Districts.

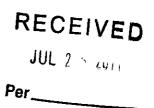
I respectfully request that you consider placing all of North Long Beach, including everything north of Del Amo Blvd. into the same Assembly District with Carson, Rancho Dominguez and Compton. This will unify our community of interests; African Americans, Latinos, Pacific Islanders, the California State University, Dominguez Hills and El Camino College - Compton Center communities and historic Dominguez Rancho communities.

This will ensure that North Long Beach residents have appropriate representation and are connected to similar communities of interest.

Thank you for your consideration.

Sincerely yours,

Shante Skillern



Dear Members of the Citizens Redistricting Commission:

Thank you for your hard work and diligence in drafting the new boundaries for our Congressional, Board of Equalization, Senate and Assembly Districts. My name is Teresa Collins. I am writing you on behalf of my particular community of interest, the North Long Beach Community.

I support your current visualizations that place all of North Long Beach into the same Congressional and Senate Districts as neighboring Carson, Rancho Dominguez and Compton. However, your recent visualizations propose a map that divides North Long Beach into three separate Assembly Districts.

I respectfully request that you consider placing all of North Long Beach, including everything north of Del Amo Blvd. into the same Assembly District with Carson, Rancho Dominguez and Compton. This will unify our community of interests; African Americans, Latinos, Pacific Islanders, the California State University, Dominguez Hills and El Camino College - Compton Center communities and historic Dominguez Rancho communities.

This will ensure that North Long Beach residents have appropriate representation and are connected to similar communities of interest.

Thank you for your consideration.

Sincerely yours,

Teresa Collins

RECEIVED

JUL 2 8 ZUIT

Dear Members of the Citizens Redistricting Commission:

Thank you for your hard work and diligence in drafting the new boundaries for our Congressional, Board of Equalization, Senate and Assembly Districts. My name is Alexis Cooper. I am writing you on behalf of my particular community of interest, the North Long Beach Community.

I support your current visualizations that place all of North Long Beach into the same Congressional and Senate Districts as neighboring Carson, Rancho Dominguez and Compton. However, your recent visualizations propose a map that divides North Long Beach into three separate Assembly Districts.

I respectfully request that you consider placing all of North Long Beach, including everything north of Del Amo Blvd. into the same Assembly District with Carson, Rancho Dominguez and Compton. This will unify our community of interests; African Americans, Latinos, Pacific Islanders, the California State University, Dominguez Hills and El Camino College - Compton Center communities and historic Dominguez Rancho communities.

This will ensure that North Long Beach residents have appropriate representation and are connected to similar communities of interest.

Thank you for your consideration.

Sincerely yours,

Alexis Cooper

RECEIVED
JUL 2 6 2011

Dear Members of the Citizens Redistricting Commission:

P	er	

My name is Mardel Baldwin. I am writing you on behalf of my particular community of interest, the North Long Beach community.

Your recent Assembly visualizations, entitled Assembly LA Option 1 and Assembly LA Option 2, propose maps that divide North Long Beach into three separate Assembly Districts.

I respectfully request that you consider placing all of North Long Beach, including everything north of San Antonio Dr. into the same Assembly District with Carson, Rancho Dominguez and Compton, instead of Lakewood and Paramount.

This will unify our communities of interest; African Americans, Latinos, Pacific Islanders, the California State University, Dominguez Hills and El Camino College - Compton Center communities and historic Dominguez Rancho communities.

This will also ensure that North Long Beach residents have appropriate representation and are connected to similar communities of interest.

Thank you for your consideration, and thank you for your hard work and diligence in drafting the new boundaries for our Congressional, Board of Equalization, Senate and Assembly Districts.

Sincerely yours,

Mardel Baldwin

RECEIVED
JUL 2 6 ZUII
Per___

Dear Members of the Citizens Redistricting Commission:

Thank you for your hard work and diligence in drafting the new boundaries for our Congressional, Board of Equalization, Senate and Assembly Districts. My name is Mary Harvey. I am writing you on behalf of my particular community of interest, the North Long Beach Community.

I support your current visualizations that place all of North Long Beach into the same Congressional and Senate Districts as neighboring Carson, Rancho Dominguez and Compton. However, your recent visualizations propose a map that divides North Long Beach into three separate Assembly Districts.

I respectfully request that you consider placing all of North Long Beach, including everything north of Del Amo Blvd. into the same Assembly District with Carson, Rancho Dominguez and Compton. This will unify our community of interests; African Americans, Latinos, Pacific Islanders, the California State University, Dominguez Hills and El Camino College - Compton Center communities and historic Dominguez Rancho communities.

This will ensure that North Long Beach residents have appropriate representation and are connected to similar communities of interest.

Thank you for your consideration.

Sincerely yours,

Mary Harvey

RECEIVED

JUL 2 6 2011

Dear Members of the Citizens Redistricting Commission:

Per

Thank you for your hard work and diligence in drafting the new boundaries for our Congressional, Board of Equalization, Senate and Assembly Districts. My name is Bryan Spragg. I am writing you on behalf of my particular community of interest, the North Long Beach Community.

I support your current visualizations that place all of North Long Beach into the same Congressional and Senate Districts as neighboring Carson, Rancho Dominguez and Compton. However, your recent visualizations propose a map that divides North Long Beach into three separate Assembly Districts.

I respectfully request that you consider placing all of North Long Beach, including everything north of Del Amo Blvd. into the same Assembly District with Carson, Rancho Dominguez and Compton. This will unify our community of interests; African Americans, Latinos, Pacific Islanders, the California State University, Dominguez Hills and El Camino College - Compton Center communities and historic Dominguez Rancho communities.

This will ensure that North Long Beach residents have appropriate representation and are connected to similar communities of interest.

Thank you for your consideration.

Sincerely yours,

Bryan Spragg

Dear Members of the Citizens Redistricting Commission:

My name is Stanley Thomas. I am writing you on behalf of my particular community of interest, the North Long Beach community.

Your recent Assembly visualizations, entitled Assembly LA Option 1 and Assembly LA Option 2, propose maps that divide North Long Beach into three separate Assembly Districts.

I respectfully request that you consider placing all of North Long Beach, including everything north of San Antonio Dr. into the same Assembly District with Carson, Rancho Dominguez and Compton, instead of Lakewood and Paramount.

This will unify our communities of interest; African Americans, Latinos, Pacific Islanders, the California State University, Dominguez Hills and El Camino College - Compton Center communities and historic Dominguez Rancho communities.

This will also ensure that North Long Beach residents have appropriate representation and are connected to similar communities of interest.

Thank you for your consideration, and thank you for your hard work and diligence in drafting the new boundaries for our Congressional, Board of Equalization, Senate and Assembly Districts.

Sincerely yours,

Stanley Thomas

Dear Members of the Citizens Redistricting Commission:

My name is Erwin Munoz. I am writing you on behalf of my particular community of interest, the North Long Beach community.

Your recent Assembly visualizations, entitled Assembly LA Option 1 and Assembly LA Option 2, propose maps that divide North Long Beach into three separate Assembly Districts.

I respectfully request that you consider placing all of North Long Beach, including everything north of San Antonio Dr. into the same Assembly District with Carson, Rancho Dominguez and Compton, instead of Lakewood and Paramount.

This will unify our communities of interest; African Americans, Latinos, Pacific Islanders, the California State University, Dominguez Hills and El Camino College - Compton Center communities and historic Dominguez Rancho communities.

This will also ensure that North Long Beach residents have appropriate representation and are connected to similar communities of interest.

Thank you for your consideration, and thank you for your hard work and diligence in drafting the new boundaries for our Congressional, Board of Equalization, Senate and Assembly Districts.

Sincerely yours,

Erwin Munoz

Ann Britt

Subject:

PLEASE CHANGE THE LATEST CONGRESSIONAL MAP BOUNDARY WHICH DIVIDES

THE COMMUNITY OF VALLEY VILLAGE CALIFORNIA.


Attachments:

Congressional District Map (07.15.2011).pdf

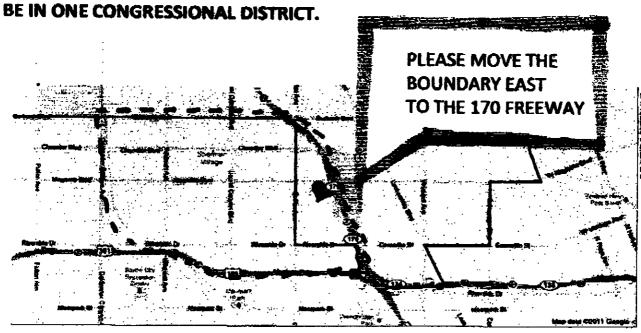
I live in Valley Village, located in Los Angeles, California. I am very concerned that the new map proposed earlier this week will divide Valley Village into two parts. Please redraw the line so that it follows the 170 Freeway and keeps the 25,000 stakeholders in Valley Village in one congressional district.

KEEP VALLEY VILLAGE CALIFORNIA TOGETHER

The current draft of the map divides the 25,000 persons in Valley Village California into two congressional districts. WE OPPOSE THE MAP AS PRESENTED BECAUSE IT DIVIDES OUR VALLEY VILLAGE COMMUNITY INTO TWO DIFFERENT DISTRICTS.



IF YOU MOVE THE BOUNDARY LINE TO THE 170 FREEWAY, IT TRACKS ALONG THE EASTERN BOUNDARY OF VALLEY VILLAGE AND ALL OF OUR STAKEHOLDERS WILL



WE RESPECTFULLY REQUEST THAT YOU REDRAW THE SOUTHEAST BOUNDARY OF THIS DISTRICT TO KEEP VALLEY VILLAGE IN ONE CONGRESSIONAL DISTRICT

- DENOTES CURRENT BOUNDARIES OF VALLEY VILLAGE

Ann Britt

Subject:

PLEASE CHANGE THE LATEST CONGRESSIONAL MAP BOUNDARY WHICH DIVIDES

THE COMMUNITY OF VALLEY VILLAGE CALIFORNIA.

Attachments:

Congressional District Map (07.15.2011).pdf

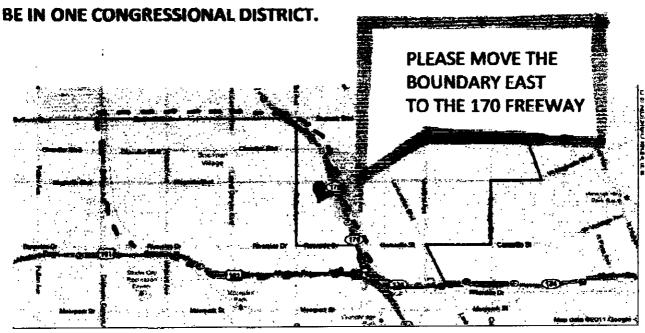
I live in Valley Village, located in Los Angeles, California. I am very concerned that the new map proposed earlier this week will divide Valley Village into two parts. Please redraw the line so that it follows the 170 Freeway and keeps the 25,000 stakeholders in Valley Village in one congressional district.

KEEP VALLEY VILLAGE CALIFORNIA TOGETHER

The current draft of the map divides the 25,000 persons in Valley Village California into two congressional districts. WE OPPOSE THE MAP AS PRESENTED BECAUSE IT DIVIDES OUR VALLEY VILLAGE COMMUNITY INTO TWO DIFFERENT DISTRICTS.



IF YOU MOVE THE BOUNDARY LINE TO THE 170 FREEWAY, IT TRACKS ALONG THE EASTERN BOUNDARY OF VALLEY VILLAGE AND ALL OF OUR STAKEHOLDERS WILL



WE RESPECTFULLY REQUEST THAT YOU REDRAW THE SOUTHEAST BOUNDARY OF THIS DISTRICT TO KEEP VALLEY VILLAGE IN ONE CONGRESSIONAL DISTRICT

DENOTES CURRENT BOUNDARIES OF VALLEY VILLAGE

REGION 4: LOS ANGELES

TO: The Citizens Redistricting Commission

FAX NO: (916) 651-5711

SUBJECT: PLEASE CHANGE THE LATEST CONGRESSIONAL MAP BOUNDARY WHICH DIVIDES THE COMMUNITY OF VALLEY VILLAGE CALIFORNIA.

Village for many years, located in Los Angeles, California. I am very concerned that the new map proposed earlier this week will divide Valley Village into two parts. Please redraw the line so that it follows the 170 Freeway and keeps the 25,000 stakeholders in Valley Village in one congressional district as outlined on the following page.

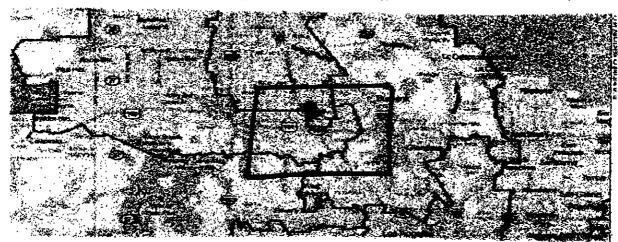
Thank you.

Barbara Valentine

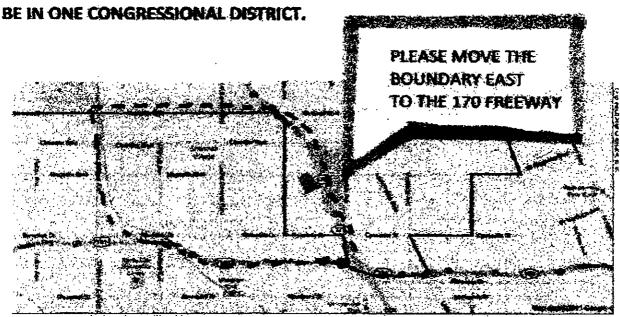
Valley Village, CA 91602

KEEP VALLEY VILLAGE CALIFORNIA TOGETHER

The current draft of the map divides the 25,000 persons in Valley Village California into two congressional districts. WE OPPOSE THE MAP AS PRESENTED BECAUSE IT DIVIDES OUR VALLEY VILLAGE COMMUNITY INTO TWO DIFFERENT DISTRICTS.



IF YOU MOVE THE BOUNDARY LINE TO THE 170 FREEWAY, IT TRACKS ALONG THE EASTERN BOUNDARY OF VALLEY VILLAGE AND ALL OF OUR STAKEHOLDERS WILL



WE RESPECTFULLY REQUEST THAT YOU REDRAW THE SOUTHEAST BOUNDARY OF THIS DISTRICT TO KEEP VALLEY VILLAGE IN ONE CONGRESSIONAL DISTRICT

- - - DENOTES CURRENT BOUNDARIES OF VALLEY VILLAGE

REGION 4: LOS ANGELES

To: Redistricting Commission

Fm: Lisa Malgeri,

Dt: 7/26/11

Re: KEEP the South Bay Congressional District Together!

Please keep the South Bay community together in the redistricting. Please put everything south of the 105 and west of the 110 (Option 1.2) in the same district.

Sincerely

Lisa Malgeri

CALIFORNIA CITIZENS REDISTRICTING COMMISSION

Re: South Bay District: Westchester to Palos Verdes

Via Facsimile: 916/651-5711

Thank you for hearing us. I urge the Commission to keep our South Bay Community of Interest whole for Congress -- please put everything south of the 105 and west of the 110 -- Option 1.2 -- in the same district. Those boundaries establish a district with common interests and common business concerns.

Millian - Exerce

Subject: districting

From:

Date: 7/26/2011 9:08 AM

To:

I am resident of the Pico Robertson neighborhood - I live south of Pico and just east of Robertson. I believe that the Fairfax/Hancock Park neighborhood and Pico-Robertson/Beverlywood neighborhood constitute a single, integrated community of interest with many shared institutions. I would like for both areas to be in the "LAMWS" district. While we live in Pico Robertson, our children attend school in Hancock Park. My job is in the Fairfax area and my husband's job is in the Hancock Park area. We frequent stores and community events in both neighborhoods.

Uniting our community in a single district will not weaken the representation of any other minority group or community of interest. Please do not divide the Pico Robertson/Beverlywood area in half, as they all should be in the LAMWS district, along with the Beverly Fairfax, Hancock Park and Beverly Hills areas.

Thank you for your consideration in this matter.

From: "Michael J. Selph" <

Date: 7/26/2011 9:55 AM

To:

From: Michael J. Selph <

Subject: valley village redistricting

Message Body:

The new map does not reflect the neighborhood. It arbitrarily splits The neighborhood without regard to obvious existing physical bounderies or the bounderies of our central Colfax Elementary school population. A more logical divider is the metro busway that runs along Chandler Blvd, especially the northwest segment west of Laurel Canyon Blvd. These folks are in a separate elementary school area. We are a closely knit community with common interests that work together to achieve those goals. These are not idle words. The parents at Colfax Elementary are highly involved. We have numerous events throughout the year that bring our neighborhood and community together for its greater good. The proposed split down Colfax Ave would literally divide our neighborhood in two and is wholly unacceptable. Please consider these things before forcing this change on us. Sincerely,

Michael J. Selph Attorney at Law

Member of the Colfax Elementary School Site Governance Council

--

This mail is sent via contact form on Citizens Redistricting Commission

From: vbland <

Date: 7/26/2011 11:09 AM

From: vbland <

Subject: Redistricting

Message Body:

Please retain the boundaries that will allow African Americans to elect representatives is the present districts. We do not wish to return to the days of limited political participation due to unfair boundaries.

V.P. Bland

-

This mail is sent via contact form on Citizens Redistricting Commission

From: FRANCINE BATTLE < Date: 7/26/2011 12:30 PM

From: FRANCINE BATTLE & Subject: LOS ANGELES,

Message Body:
Please don't dilute our already dwindling
political clout by splitting up our district and,in so doing, inhibit our ability to see to the needs of the Afro-American community.

This mail is sent via contact form on Citizens Redistricting Commission

7/27/2011 8:47 AM 1 of 1

From: Joyce Dixon <

Date: 7/26/2011 12:55 PM

From: Joyce Dixon ≤

Subject: Redistricting

Message Body:

Please preserve district alignments where African Americans can elect candidates of choice in order that issues which primaily affect African Americans on the state and national levels can be addressed.

Joyce Dixon

- -

This mail is sent via contact form on Citizens Redistricting Commission

From: Harriette Bone

Date: 7/26/2011 1:00 PM

To:

From: Harriette Bone <

Subject: Redistricting Maps

Message Body:

Please preserve and continue the configuration of maps that will enable African Americans to elect representatives of choice.

- -

This mail is sent via contact form on Citizens Redistricting Commission

From: Susie Frierson <

Date: 7/26/2011 1:05 PM

To:

From: Susie Frierson ≤

Subject: African American Communities

Message Body:

It is imperative that the Commission provide fair representation for the African American Community by preserving alignments where African Americans can elect candidates of choice, i.e., Congress, State Senate and State Assembly.

Susie & John Frierson

- -

This mail is sent via contact form on Citizens Redistricting Commission

Subject: Put Torrance back in the 36th District From: "James David" < Date: 7/26/2011 7:27 AM

Hello,

After reviewing the recent proposal for new district boundaries, I would request that you

- Put the entire city of Torrance back in the 36th Congressional District (and Assembly District)
- Consider the "South Bay" as Westchester south only. It should include El Segundo, Manhattan Beach, Hermosa Beach, Redondo Beach, Torrance, Lomita, Palos Verdes, Rolling Hills, San Pedro, Hawthorne, and Gardena belong in the same district.

This is our community. Our personal lives, business interests, economic activity and everything else are intertwined with our neighbors and our community. The beach cities to the north are not part of the South Bay and there is very little interaction or community connections between those cities and the "South Bay".

Thank you for your consideration.

James David
Torrance, CA
=========
James David

==========

Subject: Redistricting regarding the Orthodox Jewish community

From: David Reeder <

Date: 7/26/2011 12:21 PM

To: "

Dear Redistricting Commission:

This letter addresses redistricting issues affecting the Orthodox Jewish community in Los Angeles. I live in the Beverly-Fairfax area of Los Angeles, specifically, near the corner of Beverly and Gardner, across from Pan Pacific Park. I also lived in the Pico Robertson area from 1998-2003. My office is in Century City. Based thereon, I am very familiar with the Orthodox Jewish communities in Los Angeles.

Based on my having lived in both neighborhoods, attending worship services and lectures in both neighborhoods, and working in Century City, it is my experience that the Fairfax/Hancock Park neighborhood and Pico-Robertson/Beverlywood neighborhood constitute a single, integrated community-of-interest (COI) with many shared institutions.

Specifically, I attend morning prayer services in the Beverly-Fairfax neighborhood, and afternoon/evening prayer services in either the Century City or Pico Robertson neighborhoods. I attend lectures on Jewish law and other topics at Orthodox institutions in both Pico Robertson and Beverly-Fairfax. It is interesting to note the afternoon/evening prayer services in either the Century City or Pico Robertson neighborhoods are attended by those living in both the Beverly-Fairfax and Pico-Robertson neighborhoods.

I also volunteer for a charity organization known as Tomchei Shabbos. One of the things I do is to deliver boxes of food prepared at the Tomchei Shabbos warehouse located in the Beverly-Fairfax neighborhood to needy families in both the Beverly-Fairfax neighborhood and the Pico-Robertson neighborhood. I shop at establishments in both Beverly-Fairfax and Pico-Robertson that serve the Orthodox Jewish community. This includes kosher food markets in both neighborhoods, kosher restaurants in both neighborhoods, and book stores and specialty stores in both neighborhoods.

Uniting our community in a single district will not weaken the representation of any other minority group or community of interest. I appreciate your putting some of Pico-Robertson into the "LAMWS" district, but I request that you not divide Pico-Robertson/Beverlywood in half. Based on the unity of the communities, all of Pico-Robertson/Beverlywood should be in the "LAMWS" district, along with Beverly-Fairfax, Hancock Park and Beverly Hills.

Very truly yours:

David Reeder

David M. Reeder Bankruptcy/Financial Restructuring/Bankruptcy Litigation Reeder Law Corporation

Celebrating our 11th year

Los Angeles, CA 90067

Office: (310)

Cellular: (310)

Fax: (310)

Redistricting regarding the Orthodox Jewish community

www.reederlaw.com

Subject: Redistricting!

From: Barbara Bell <

Date: 7/26/2011 10:28 AM

To:

California Citizens Redistricting Commission

1130 K Street, Suite 101 Sacramento, CA 95814

FAX:

E-mail:

DATE: July 26, 2011

Re: ARCADIA, Redraw the Lines

Dear Commission Members:

As residents of Arcadia we were shocked to learn that you have removed Arcadia from it's rightful area of "Communities of Interest" and placed it with cities with which Arcadia has nothing in common. The way you have drawn the lines leaving Arcadia OUTSIDE it's "Communities of Interest" makes no sense and shows a complete disregard of the requirement of the Voters First Act. "to keep our communities together so everyone has representation."

The map clearly shows that Arcadia should be part of it's "Communities of Interest" in the San Gabriel Foothill Mountains. There is no justification and nothing to be gained by placing Arcadia where it clearly does not have shared interests with the other communities in that area.

We are aware that members of the Arcadia City Council have written and signed a letter, unanimously, asking you to comply by re-drawing the lines to include Arcadia in it's rightful community where it shares such things as location, transportation, schools, police, fire department services, medical services, environmental issues and more. To do less would be a disservice to both Arcadia and the San Gabriel communities with whom we share these common interests.

For these and more reasons, please redraw Arcadia to be included in the San Gabriel Foothill Mountain area in the assembly, senate and congressional districts. Anything less would be, in our opinion, a travesty of the goal of thoughtfully and correctly drawing redistricting lines and keeping Communities of Interest together for the benefit of all citizens.

Sincerely,

Wayne and Barbara Saunders

Arcadia, CA 91006

Subject: Redistricting

From:

Date: 7/26/2011 11:53 AM

To:

To whom it May Concern:

I live in the 33nd district and I am strongly opposed to the redistricting map that would eliminate my choices for African American representation. DON'T DO IT.

Carliss R. McGhee

Subject: FW: Letter from Councilman Mario A. Guerra to Citizens Redistricting Commission Regarding

Downey

From: CommServ

Date: 7/26/2011 8:43 AM

To: "'

From: Michael D. Antonovich

Sent: Wednesday, July 20, 2011 7:37 AM

To: CommServ

Subject: FW: Letter from Councilman Mario A. Guerra to Citizens Redistricting Commission Regarding Downey

FYI

From: Mario A. Guerra [mailto

Sent: Tuesday, July 19, 2011 5:59 PM

To: Mario A. Guerra

Subject: Letter from Councilman Mario A. Guerra to Citizens Redistricting Commission Regarding Downey

<u>Downey Kept Whole in Statewide Redistricting "Visualizations," But Separated from</u> <u>Traditional Neighbors and Regional Partners...Will have an impact on Downey for</u> <u>many years to come</u>

Downey, CA, July 19, 2011: California Citizens Redistricting Commission, electing not to release second round draft maps for state legislative and congressional districts, last week posted several versions of district "visualizations" on its website www.wedrawthelines.ca.gov.

In these visualizations, the City of Downey appears to be kept intact in proposed congressional, state assembly, state senate, and board of equalization districts. But are being separated from our traditional regional partners. This will have a large impact on our City for many years.

As expected, Downey will be paired with its traditional Gateway Cities Council of Government neighbors and partners in Southeast Los Angeles County, at least when it comes to the assembly district. However, the visualizations available on the Redistricting Commission website show proposed congressional districts have grouped Downey with neighborhoods and areas that are not traditional regional partners. We are being gerrymandered together with areas that are NOT communities of interest with Downey.

The final district maps are set to be released by the Redistricting Commission before August 1 and will be adopted on or before August 15. It is unusual that the new maps do not appear to respect the larger cooperative relationships and communities of interest long established in the Southeast Los Angeles area.

The City of Downey is a vibrant and well respected community in Southeast Los Angeles County. It has traditionally worked very closely with neighboring cities on significant economic, transportation, water, and air quality projects that address the distinctive needs of the Southeast L.A. region, particularly with the cities of Norwalk, Paramount, Bellflower, Pico Rivera, Santa Fe Springs, Signal Hill, Whittier, La Mirada, Cerritos, Lakewood and Long Beach.

FW: Letter from Councilman Mario A. Guerra to Citizens Redistrictin...

The City has previously submitted letters supporting the California Citizens' Redistricting Commission's stated principles of keeping communities whole and respecting geographic and other existing boundaries. I encourage our residents to go on line and voice your opinions. This is vital to our future.

I have enclosed a copy of the letter I sent today to the committee and urge you to consider doing the same...I welcome your thoughts and comments. The web link is http://wedrawthelines.ca.gov/contact.html

I hope all is well...All my best...God Bless.

Mario A. Guerra Councilman City of Downey Downey, Ca. 90241

-Attachments:

Letter to Redristricting Commission From Downey Councilman Guerra.pdf

57.8 KB



City of Downey

FUTURE UNLIMITED

CITY COUNCIL

MAYOR

LUIS H. MARQUEZ

MAYOR PRO TEM

ROGER C. BROSSMER

COUNCIL MEMBERS

DAVID R. GAFIN Dn. MARIO A. GUERRA FERNANDO VASQUEZ

CITY MANAGER

GERALD M. CATON

July 19, 2011

Citizens Redistricting Commission 901 P. Street, Suite 154-A Sacramento, CA 95814

Honorable Members of the Commission:

As elected representatives of the City of Downey, we have been following your proposals for our area with great expectation. When California enacted laws that allowed your commission to take responsibility for drawing the new district lines we were pleased. To know that politics would finally be taken out of the redistricting process was refreshing.

Up until July 14th we were beginning to see true Communities of Interest being formed. Downey and its residents certainly have deep connections with the communities of Cerritos, Bellflower, Santa Fe Springs, Norwalk, Whittier, La Mirada and Pico Rivera. The congressional map you had drawn PRIOR to the three new Congressional District options you recently published, were a true representation of our community. At a simple glance the map was a whole nugget that took away any appearance of gerrymander drawing and at a closer look, the districts fit with the spirit of Proposition 20.

Then, you suddenly produced very different maps that left us perplexed as to the logic in forming these proposed districts. Downey does not have common interest with cities on the path to Los Angeles. Issues and needs are very different and from a historical perspective, takes us away from Cities we have partnered with in the past for regional issues. Yet all three newly proposed options have cities drawn West towards Los Angeles. At a simple glance, the figures of the three new maps look so elongated and distorted, that it is hard to find how such drastic changes have occurred.

We understand the legal challenges that have been placed upon you in this process and we respect the commission members and all participants for undertaking such important work. Yet, as we observed and participated in the public hearings, it was hard not to also notice the parade of special interest groups advocating for political clout. Citizens Redistricting Commission July 19, 2011 Page 2

Our concern is that these political campaigns to form maps under the auspices of rule of law, drown the voices of the communities that will have to live with the burden of being misrepresented in our State and National Capitols.

We urge you, please do not link our city with cities on the path to Los Angeles. Our communities of interest in culture, business, family bonds and demographics are to our South and East. Please consider redrawing your maps to reflect the maps before July 14.

Thank you.

Sincerely,

Dn. Mario A. Guerra

Councilman

Subject: Uniting Pico-Robertson and Fairfax/Hancock Park

From: Ezra Pollak <

Date: 7/26/2011 10:03 AM

To: "

Good Morning,

I am writing to you as a resident of the Pico-Robertson neighborhood (I live on Rexford Drive between Alcott and Cashio) regarding the drawing of district lines in my neighborhood. I would like to respectfully call to your attention that the Fairfax/Hancock Park neighborhood and Pico-Robertson/Beverlywood neighborhood constitute a single, integrated community-of-interest (COI) with many shared institutions.

How do I know this? While I live in Pico-Robertson, my children go to school in Hancock Park. In addition, I have friends and even family in both neighborhoods. As you know, uniting the community in a single district will not weaken the representation of any other minority group or community of interest.

Thank them for putting some of Pico-Robertson into the "LAMWS" district, but please do not divide Pico-Robertson/Beverlywood in half. All of Pico-Robertson/Beverlywood should be in the "LAMWS" district, along with Beverly-Fairfax, Hancock Park and Beverly Hills.

Thank you very much for your consideration,

Ezra Pollak

Subject:

From: charles belden <

Date: 7/26/2011 5:29 PM

To: < CC: <

Westchester and Playa Del Rey are bordered by Marina Del Rey/Santa Monica and El Segundo. They are basically beach communities and have absolutely nothing in common with Inglewood in any respect. The last election was a prime example of misdirected redistricting. The two candidates spent as much time and money in the Playa Del Rey area as they did the rest of the beach communities. They simply assumed that we were part of the beach communities. Please put us back in the district where we belong and where we have common traits. I don't think Inglewood has much of a beachfront. Thank you.

Charles Belden Playa Del Rey, CA. 90293

From: Debbie Friedman < Date: 7/26/2011 9:46 PM To:

We are residents of the Hancock Park district and we are appealing to you to join our district with that of Pico Robertson . Our two neighborhoods would benefit greatly by joining together as we share many of the same cultural, social ,and religious issues. Our children go to the same schools, we eat at the same restauraunts and share the same community. Please join us to the LAMWS district.

Thank you, Debbie Friedman

Subject: COI

From: Michelle Lerer <

Date: 7/26/2011 8:52 PM

To:

As a resident of Beverly HIlls, who has very strong ties to both the Pico Robertson and Fairfax areas and as an Orthodox Jew who runs a charity organization in the Fairfax-Hancock Park area and is active in other Jewish organizations, I urge you to create 1 single COI so the Orthodox community can have a single voice as part of the LAMWS district.

We do want to splinter our neighborhoods but rather join together in a cohesive group as part of our local government.

I thank you for all your past support and hope our urging and encouragement will allow us to be a single, stronger voice in the Assembly.

Thanks you.
Michelle Lerer
resident of Beverly Hills
Co-manager, Tomchei Shabbos
Board member, Bnei Akiva
Board member RZLA of Los Angeles

Subject: Dividing the Jewish Community

From: "Barry Yarkoni" <

Date: 7/26/2011 3:08 PM

To: <

Dear Redistricting Commission,

My name is Barry Yarkoni, and I live at almost 25 years.

Dr, Los Angeles (90036). I have lived in this neighborhood for almost 25 years.

I order for the Jewish community of LA to have a voice, I respectfully request that the "Pico/Robertson" and "Beverly/La Brea" areas be in the same legislative districts. These two communities have close bonds, and anyone living in either will tell you that this is one unified community. Over the past year, I have eaten in, prayed in, or visited the other half of our community at least 100 times. Until recently, my daughter and her family lived in the "other half" of the community, but her husband's family is still there.

Please help keep our community unified by including some of the Pico/Robertson area into the "LAMWS" district, but please DO NOT divide Pico-Robertson/Beverlywood in half. All of Pico-Robertson/Beverlywood should be in the "LAMWS" district, along with Beverly-Fairfax, Hancock Park and Beverly Hills

Many thanks, and may your efforts be fruitful and fair!

Warmly,

Barry Yarkoni

Subject: Keep the South Bay together

From: Kathleen Clarke <

Date: 7/26/2011 4:54 PM

To:

I do not want the South Bay split - I am watching this issue and keeping others informed

--

Kathleen J Clarke

Subject: LAMWS District **From:** Nathaniel Wyckoff

Date: 7/26/2011 5:46 PM

To

To Whom It May Concern:

I am a resident of the Fairfax/La Brea area. I live on Martel Ave. near Rosewood Ave. My neighborhood and the Pico Robertson/Beverlywood neighborhood form one cohesive Community of Interest. The local Jewish school to which I send my children, as well as several other schools in this neighborhood, draws its student body almost exclusively from these two neighborhoods, with a few familes commuting from the Valley. My family meets its Jewish dietary needs (kosher) by shopping at specialty kosher markets in both neighborhoods, and frequents many of the kosher food establishements in the Pico/Beverlywood area. I also utilize the services of the Jewish Family Service Couseling Services in the Pico Area.

These two areas really function as a single neighborhood for the Jeweish Community, and should be placed together properly in the LAMWS District. I urge you to keep the neighborhoods together, and to keep the Pico Robertson and Berverlywood neighborhoods together.

Thank you for your consideration of this matter.

Signed, Nathaniel Wyckoff Registered Voter and Resident

Subject: New District Maps/LAMWS

From: Michael Abramson <

Date: 7/26/2011 3:23 PM

To: <

I live in Pico-Robertson , two blocks south of Pico, and west of Robertson. I send my children to school on La Brea in the Fairfax-Hancock Park neighborhood. Like many families, we use stores, educational resources and community institutions in both neighborhoods on an almost daily basis. For example, I drive a carpool of five children in the morning, and my wife takes a different six children in the afternoon. That represents five families, who are all living in Pico and using schools in La Brea/Fairfax. Our friends live in Hancock Park and often visit us, while we do the same for them. Pico is particularly noted for its many restaurants and many La Brea/Hancock residents are here in Pico every day and night. Similarly, there are many synagogues in both areas, which host lectures and educational/social activities for all ages. There is a constant daily and nightly exchange between the two neighborhoods. The distance is around 3-4 miles from one end to the other, and most drives take 12-20 minutes, depending on the traffic.

I therefore request that both these two neighborhoods—which are really one-- be included in the LAMWS district.

To combine the two neighborhoods makes sense. The population is an integrated community of interest and should be represented as such.

Thanks for your interest and consideration.

Michael A. Abramson, (310)

fax

Subject: please KEEP THE SOUTH BAY TOGETHER with straight lines from Westchester to

Palos Verdes.

From: David Ford <

Date: 7/26/2011 10:36 PM

To: <

Thank you for hearing us -- please keep our South Bay Community of Interest whole for Congress -- please put everything south of the 105 and west of the 110 -- Option 1.2-- in the same district. Our South Bay community deserves to be represented by someone we choose -- not someone else.

Sincerely,

David Ford Hermosa Beach

From: Barbara Smith <

Date: 7/26/2011 1:10 PM

To:

From: Barbara Smith <

Subject: Redistricting of Brentwood (Los Angeles) 90049

Message Body:

I am writing to express my concern that the VA property on federal land located in Brentwood will not be included in the same district as the Brentwood Community. The Brentwood community has worked for many years to ensure that they are good community neighbors and we want to ensure we retain the same elected representive to represent both VA concerns and Brentwood concerns. To divide these two communities would make communication more difficult. Thank you.

- -

This mail is sent via contact form on Citizens Redistricting Commission

Subject: FW: Redraw Arcadia - S.G. Foothill Mountains

From: CommServ

Date: 7/26/2011 8:44 AM

To: "'

From: Michael D. Antonovich

Sent: Wednesday, July 20, 2011 12:52 PM

To: CommServ

Subject: FW: Redraw Arcadia - S.G. Foothill Mountains

FYI

From: PA2k [mailto:

Sent: Wednesday, July 20, 2011 11:50 AM

To:

Cc: Michael D. Antonovich;

Subject: Redraw Arcadia - S.G. Foothill Mountains

California Citizens Redistricting Commission

"Visualization" Maps - Berkeley/ CA State Wide Data Base

www.swdb.berkeley.edu/gis/gis2011/

Maps Referenced:

State Assembly ARC-LA Opt1 - 2011-07-14 @ 8:42AM

State Assembly ARC-LA Opt2 - 2011-07-14 @ 08:42AM

State Senate ARC-LA - 2011-07-15 @ 10:30 AM

Congressional ARC-LA Option 1.2 2011-07-15 @ 5:59PM

<u>Mapping Narrative</u>: Redraw Arcadia back into the Foothill Mountain "Communities of Interest" (LASGF)

- ARCADIA Assembly District (AD): the northern neck is gerrymandered between Sierra Madre & Monrovia with no common contiguous connection redraw Arcadia to the Foothill mountain "Communities of Interest" (LASGF)
- ARCADIA AD: stretches south to the top of East L.A. & Montebello (with no common factors) redraw Arcadia to the Foothill mountain "Communities of Interest" (LASGF)

- ARCADIA AD: is detached from Monrovia which leapfrogs over Azusa to reconnect with San Dimas & Upland (the latter 2 communities could reasonably be drawn into the West Covina area district) redraw Arcadia back to the Foothill mountain "Communities of Interest" (LASGF)
- Duarte & Bradbury are redrawn into the West Covina district (swap with San Dimas & Upland) – drop El Monte down with South El Monte and redraw Arcadia back to the Foothill mountain "Communities of Interest"
- **ARCADIA AD:** the Monterey Park district could grow eastward to make the population deviations balance again and close up the over-extended southern lines.
- ARCADIA Senate District (SD) Lines seem to be fine But why hop-skotch over Azusa and Glendora to gerrymander San Dimas and Upland when they could be reasonably drawn into the West Covina district?
- **ARCADIA CONGRESSIONAL Lines** look OK but the CCRC lines are drawn too far south. Either move Monterey Park eastward into West Covina district or west into Los Angeles. This would close up the <u>over-extended southern lines</u>.
- Congressional Lines for Monrovia, Duarte, and Bradbury need to be redrawn (swap San Dimas & Upland) Keep these COI cities together with Arcadia, Sierra Madre, San Marino, et al.

These lines are radically changing the political landscape of our district while blatantly disregarding the "communities of interest" guidelines. The CCRC maps make no sense whatsoever, lines are drawn vertically rather than horizontally, leapfrog over boundaries and districts, and lack contiguous borders.

Redrawing the lines (by a friend and cartographer Brian M. Fuller) to include Arcadia is a fair and balanced option by swapping out other non-COI cities. The attached maps clearly show that Arcadia can be redrawn with the required derivatives, population deviation, and remain contiguous with all the Foothill 'communities of interest' in line with Sierra Madre> Monrovia> Duarte> Bradbury> et alia along the San Gabriel mountains.

Have written to the Commission before, attended the hearings, and still seems to be no real effort to make any changes to Arcadia's legislative lines. Yet, Arcadia's northernmost border extends into the Angeles National Forest in the San Gabriel Foothill Mountains and is gerrymandered / split between two cities of common interest. It's southern-most assembly & congressional border elbows into East L.A. and atop of Montebello (below the 60 Pomona freeway) This is both questionable and wrong.

Arcadia is a major player in the Foothill 'communities of interest' and shares the 210 Foothill freeway along with the Gold Line Metro Rail Transportation network with her

Foothill neighbors. Arcadia's reputation for mutual support services in the northern communities include law enforcement, fire prevention, health care and medical assistance. It has many established assets and contributes regularly to the mountain communities, and will expand East & West (not_North & South) with its planned growth and development.

Please redraw Arcadia back into the Foothill Mountain 'Communities of Interest' (LASGF).

Thank you.

Sincerely,

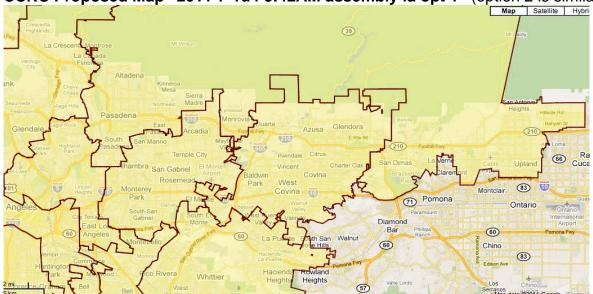
s/ R. W. Thee

Arcadia, CA 91007

(See Comparison Map attachments)

- Attachments:	
1a. Arcadia Redrawn Maps 7-19-11.doc	2.5 MB
2 UB VIZ Narative.doc	92.5 KB

ASSEMBLY – ARCADIA – CCRC REDISTRICTING MAP CCRC Proposed Map "2011-7-1û4 8:42AM assembly la opt 1" (option 2 is similar)

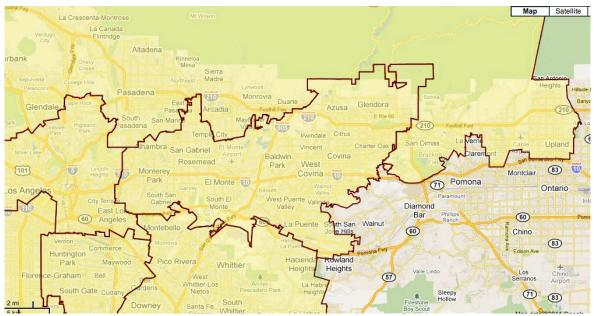


- **ARCADIA AD:** the northern neck is gerrymandered between Sierra Madre & Monrovia with no common contiguous connection. Arcadia is drawn out of a contiguous district pattern. Redraw Arcadia into the Foothill mountain "Communities of Interest" (LASGF)
- **ARCADIA AD:** stretches south to the top of East L.A. & Montebello (with no common factors) Redraw Arcadia into the Foothill mountain "Communities of Interest" (LASGF)
- ARCADIA AD: is detached from Monrovia which leapfrogs over Azusa to reconnect with San Dimas & Upland (the latter 2 communities could reasonably be drawn into the West Covina area district) Redraw Arcadia back into the Foothill mountain "Communities of Interest" (LASGF)
- Duarte & Bradbury are redrawn into the West Covina district (swap with San Dimas & Upland) Redraw Arcadia back into the Foothill mountain "Communities of Interest"
- **ARCADIA AD:** the Monterey Park district could grow eastward to make the population deviations balance again and close up the over-extended southern lines.

ASSEMBLY - ARCADIA REDISTRICTING REDRAWN Alternative Map (Blue Lines)



• More superior revision "Commnities of Interest" with balanced populations SENATE – ARCADIA – CCRC REDISTRICTING MAP CCRC Proposed Map "2011-7-15 10:30AM senate la" (only map proposed)



• **ARCADIA SD Lines** seem to be fine But why hop-skotch over Azusa and Glendora to gerrymander San Dimas and Upland when they could be reasonably drawn into the West Covina district?

SENATE - ARCADIA REDISTRICTING REDRAWN - Alternative Map (Blue Lines)



The revised district logically combines Burbank, La Canada/Flintridge, Glendale, Pasadena, South Pasadena, Altadena, San Marino, Sierra Madre, Arcadia, Monrovia, Duarte, & Bradbury.

Congress – ARCADIA – CCRC REDISTRICTING MAP
CCRC Proposed Map "2011-7-13 10:16AM congress la opt 1" (one of four similar)



- CCRC Congressional lines are drawn too far south. Either move Monterey Park eastward into West Covina or west into Los Angeles.
- Redraw Monrovia, Duarte, & Bradbury into the Foothill lines (swap San Dimas & Upland) Keep these COI cities together with Arcadia, Sierra Madre, San Marino, et al.

CONGRESS – ARCADIA REDISTRICTING REDRAWN Alternative Map (Blue Lines)



- The redrawn lines are more intact with "Communities of Interest" and more compact for legislative representation. Far more superior than the CCRC map.
- Swap exchange with San Dimas and Upland into West Covina district

Submitted by: R. W. Thee

Arcadia, CA 91007

California Citizens Redistricting Commission

"Visualization" Maps – Berkeley/ CA State Wide Data Base

www.swdb.berkeley.edu/gis/gis2011/

Maps Referenced:

State Assembly ARC–LA Opt1 – 2011-07-14 @ 8:42AM **State Assembly ARC–LA Opt2** – 2011-07-14 @ 08:42AM


State Senate ARC-LA - 2011-07-15 @ 10:30 AM

Congressional ARC-LA Option 1.2 2011-07-15 @ 5:59PM

Mapping Narrative: Redraw Arcadia back into the Foothill Mountain "Communities of Interest" (LASGF)

- ARCADIA Assembly District (AD): the northern neck is gerrymandered between Sierra Madre & Monrovia
 with no common contiguous connection redraw Arcadia to the Foothill mountain "Communities of Interest"
 (LASGF)
- **ARCADIA AD:** stretches south to the top of East L.A. & Montebello (with no common factors) redraw Arcadia to the Foothill mountain "Communities of Interest" (LASGF)
- **ARCADIA AD:** is detached from Monrovia which leapfrogs over Azusa to reconnect with San Dimas & Upland (the latter 2 communities could reasonably be drawn into the West Covina area district) redraw Arcadia back to the Foothill mountain "Communities of Interest" (LASGF)
- Duarte & Bradbury are redrawn into the West Covina district (swap with San Dimas & Upland) drop El Monte down with South El Monte and redraw Arcadia back to the Foothill mountain "Communities of Interest"
- **ARCADIA AD:** the Monterey Park district could grow eastward to make the population deviations balance again and close up the over-extended southern lines.
- ARCADIA Senate District (SD) Lines seem to be fine But why hop-skotch over Azusa and Glendora to gerrymander San Dimas and Upland when they could be reasonably drawn into the West Covina district?
- ARCADIA CONGRESSIONAL Lines look OK but the CCRC lines are drawn too far south. Either move
 Monterey Park eastward into West Covina district or west into Los Angeles. This would close up the overextended southern lines.
- Congressional Lines for Monrovia, Duarte, and Bradbury need to be redrawn (swap San Dimas & Upland) Keep these COI cities together with Arcadia, Sierra Madre, San Marino, et al.

These lines are radically changing the political landscape of our district while blatantly disregarding the "communities of interest" guidelines. The CCRC maps make no sense whatsoever, lines are drawn vertically rather than horizontally, leapfrog over boundaries and districts, lack contiguous borders, and make Picasso look like a still life artist. Arcadia will expand East & West (not North & South) with its planned growth and development.



Submitted by,

R.W. Thee

R. W. Thee

Arcadia, CA 91007-6103

From: "Arnold C.G. Platzker" <

Date: 7/26/2011 2:58 PM

To:

From: Arnold C.G. Platzker <

Subject: Redistricting

Message Body:

I am against any change in the Brentwood (90049) district that includes the VA. I have lived in this district for 38 years. It has a unique character and boundaries.

I am in favor of keeping the VA in our district. We have worked diligently with them to improve, maintain and protect the contiguous land and its use.

Many of our programs and governance is done within our zip code area that has strengthened and shielded our community from excessive development.

_ .

This mail is sent via contact form on Citizens Redistricting Commission

From: Eric Lawrence <

Date: 7/26/2011 3:51 PM

To:

From: Eric Lawrence <

Subject: South Bay, Hermosa, etc, keep us together

Message Body:

The South Bay should have fairly drawn districts.

The 2011-07-19 11:58PM q2 map is not fair. Land bridges like Vista Del Mar/Dockweiler beach is the type of districts that your committee was supposed to do away with. It is GERRYMANDERING at it worst.

For the South Bay Assembly district It should be the areas from El Segundo to San Pedro and east to where ever necessary .

for the South bay Senate district: It should generally be south of the 105 freeway and west of the 110 freeway, Prairie or Hawthorne Blvds.

For the South bay Congressional District generally it should be the area south of Jefferson Blvd. to San Pedro and from the ocean to Hawthorne, Lawndale and Torrance.

This would more closely conform to what people wanted when we passed the law taking redistricting away from the legislature, simple compact districts. No special deals.

ONE MORE THING a couple of days ago the original map and the option 1.2 map for this area are either different now or not available to view and compare.

WHY is that!!!

Sincerely, Eric

- -

This mail is sent via contact form on Citizens Redistricting Commission

From: danielle zagha <

Date: 7/26/2011 6:31 PM

To:

From: danielle zagha ≤

Subject: Uniting Pico-Robertson/Beverlywood with fairfax/ Hancock-Park/ Berverly Hills

neighborhoods

Message Body:

We live in the Hancock Park area. The Fairfax/ Ancock Park neighborhood and Pico-Robertson/ Beverly wood neighborhood constitute a single ,integrated community of interest with many shared institutions. The only way that the Orthodox community will have a voice in the assembly is if Fairfax/Hancock-Park and Pico Robertson/Beverlywood are in the "LAMWS" district.

Although we live in Hancock- Park, we shop , dine, see our doctors, take classes and are connected to several organizations in the Beverlywood area. Uniting our community in a single district will not weaken the representation of any other group or community of interest

We thank you for putting some of Pico -Robertson into the "LAMWS" district, but ask that you do not divide Pico- Robertson /Beverlywood in half. All of Pico-Robertson/Beverlywood should be in the "LAMWS" district along with Beverly /FairfaxHancock-Park and Beverly Hills. We appreciate the time and work that you will spend dividing our beautiful state of california and by such strengthening all districts.

Thank you.

Danielle zagha

- -

This mail is sent via contact form on Citizens Redistricting Commission

From: Mary Ann Carr <

Date: 7/26/2011 7:10 PM

To:

From: Mary Ann Carr ≤ Subject: El Segundo is a Beach City!!!

Message Body:

Also representing my neighbors with no email, we want to remain with our beach cities of Manhattan, Hermosa, Redondo Beach with whom we maintain police and fire mutual aid services. We want to keep our small coastal beach city government issues and concerns. Keep El Segundo in the beach cities assembly and congressional districts where we have like concerns. Thank you.

- -

This mail is sent via contact form on Citizens Redistricting Commission

From: Frances Williams <

Date: 7/26/2011 7:51 PM

To:

From: Frances Williams < Subject: redistricting

Message Body:

Please take not happy with the preliminary ruling on the subject of our district. I respectively request that you eliminate Westchester and Marina Del Rey from he 36th district.and remove Venice and Santa Monica from it. the preliminary info we received seemed to have this configuration

- -

This mail is sent via contact form on Citizens Redistricting Commission

From: Karan Clarke <

Date: 7/26/2011 8:51 PM

To:

From: Karan Clarke <

Subject: CA Citizens Redistricting

Message Body:

We believe that Tujunga residents and nearby Sunland neighbors relate to the following communities and should be linked with -

Shadow Hills, La Tuna Canyon, Glendale, Burbank, La Crescenta, Montrose, Kagel Canyon, Lake View Terrace.

Thank you for this important consideration at a time of redistricting.

Mr. and Mrs. John and Karan Clarke

Tujunga, CA 91042

- -

This mail is sent via contact form on Citizens Redistricting Commission

From: "Dr. Gloria Zuurveen" <

Date: 7/26/2011 10:06 PM **To:**

From: Dr. Gloria Zuurveen <

Subject: The CCRC Transparency

Message Body:

To the CCRC

I write this letter with much indignation as to what has been transpiring thus far with your committee and its attempt to direspect the African American community by eliminating a key district such as the 33rd where the honorable Karen Bass now represents a diverse group of constituents.

It is with much disgust to hear and to read as well as to report in my almost 17 year old newspaper, PACE NEWS, of your intent to brush over such serious and critcal issues by neglecting to fully disclosed what is really going on and who are really influencing your actions up to this point of your decisions. There has to be something inherently wrong with your advice, if it has been, in fact, to do what you have currently proposed to do relative to the African American community and its political empowerment.

I want you to know that this paper will use all of its powers and resources to bring to the public's eyes, ears and hearts what is really going on because there is something might fishy and it smells rotten to the core.

I am, along with many others, in the community, waiting and watching to find out what you will do, since you have willfully and unashamedly cancelled much needed public meeting for debate and dialogue to keep the community informed, prior to the final drawing of maps by August 15th deadline. Look, it's plain and simple, we are serious about maintaing and holding on to what our foreparents fought, bled and died for. The very acts which all others have come after to emulate and duplicate yet you want to relegate us to the back of the bus. It will not happen on my watch as the owner and publisher of PACE NEWS newspaper, the ink is running and ready to go.

So, in the words of our great President Barack Obama, "Don't call my bluff."

Dr. Gloria Zuurveen, Founder/Owner/Publisher PACE NEWS

- -

This mail is sent via contact form on Citizens Redistricting Commission

Subject: Redistricting Comment

From: ona jones <

Date: 7/26/2011 1:46 PM

To:

To the Redistricting Commission,

As a life long resident of south Los Angeles I am sending this email to voice my concern regarding recent information I received on the redistricting boundaries being considered.

I strongly urge the commission to maintain the existing boundaries encompasing south Los Angeles. There should be no redistricting to include the cities of Hawthorne or Torrance within the south Los Angeles area.

The south Los Angeles area has always been a unique culturally diverse area and should maintain that distinction.

I know that I am not alone in my concerns and my desires for south Los Angeles to maintain its existing boundaries.

Thank you.

Ona Jones

Subject: Redistricting for Sunland-Tujunga

From: DANIEL G STUBBS <

Date: 7/26/2011 9:44 PM

To:

TO: Citizens' Redistricting Committee

As residents of North Glendale, we are located in a valley immediately adjacent to Sunland-Tujunga on the west and unincorporated La Crescenta on the east. We consider our communities to be one contiguous valley with one main street running throughout and beyond. We share the same interests and goals and are actively involved with each other in pursuing those interests and goals to fruition.

Because of the closeness and mutual interests we share with Sunland-Tujunga, we believe Sunland-Tujunga and its neighbors-Shadow Hills, La Tuna Canyon, Kagel Canyon and Lakeview Terrace should be included in the redistricting plan with La Crescenta, Glendale and Burbank, NOT with the San Fernando Valley. Our common interests lie within these communities and NOT with the San Fernando Valley further to the west.

Thank you for your consideration in including the foregoing named communities in the redistricting plan with La Crescenta, Glendale and Burbank.

Dan and Sherry Stubbs North Glendale, CA

Subject: Re-Districting Re: Pico-Robertson, Beverlywood, Hancock Park

From: Michael Malk <

Date: 7/26/2011 2:37 PM

To:

To the Honorable Commission,

I write to you as someone who lives and works in the Pico-Robertson area (my office, 1180 S. Beverly Dr, is on the corner of Pico Blvd. and Beverly Drive, and my home, 1448 S. Crest, is South of Pico and West of Robertson). While I great appreciate part of the Pico-Robertson area being made part of the LAMWS, it simply doesn't make sense to divide the Pico-Robertson and Beverlywood areas since, not only do they form one community (most Jews who live in Beverlywood attend synagogue north of Pico), but the community actually extends to Hancock Park. By way of example, even though I live south of Pico and work on Pico, our hospital is Cedars Sinai, my child attends school at Ohr Eliyahu (on the corner of 3rd and Detroit at the old Daniel Murphy School), and my rabbi, with whom I frequently consult, lives in Hancock Park. Many, many families with whom I am acquainted are similarly situated, i.e., they live South of Pico in Beverlywood (and many in the Crestview area), and their children attend school in Hancock Park (e.g., Ohr Eliyahu, Toras Emes, Yavneh, or Cheder of Los Angeles). Most members of my synagogue, Aish HaTorah (on the corner of Doheny and Pico) send their children to schools in Hancock Park. Stated differently, the Jewish community in the Pico-Robertson, Beverlywood, and Hancock Park areas constitute a single, integrated community of interest, and dissecting these regions breaks-up this community of interest.

As an attorney in the area with clients from many different backgrounds, I do not believe that the representation of any other community or ethnic group will be weakened by uniting the Pico-Robertson, Beverlywood, and Hancock Park areas in a single district.

I thank you very much for your time, and I invite you to contact me in the event that I can be helpful in providing more information to you.

Sincerely,

Michael Malk

--

Michael Malk, Esq. The Malk Law Firm

Los Angeles, California 90035

Phone:

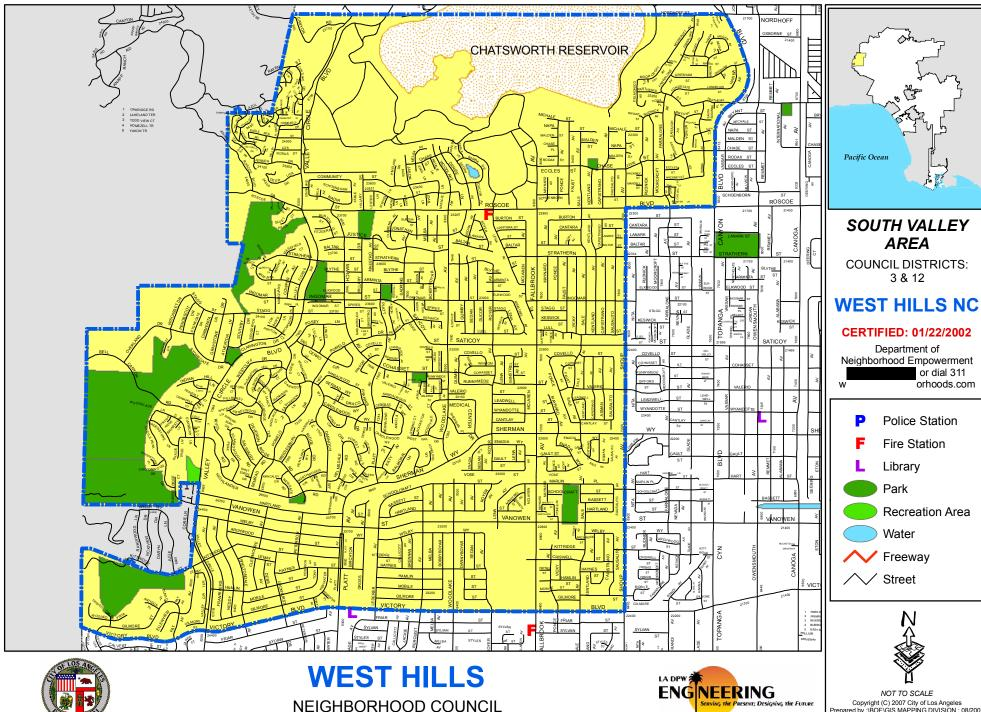
Fax:

www.MalkLawFirm.com http://www.malklawfirm.com/>

PRIVILEGED AND/OR CONFIDENTIAL INFORMATION may be contained in this electronic transmission and is intended only for the use of the recipient.

Unauthorized use, disclosure or reproduction is strictly prohibited and may be unlawful. If you have received this transmission in error, please notify the sender immediately by reply email and delete the message. Thank you.

Subject: Fwd: West Hills Neighborhood Council map From: "Leitch, Lonn" < Date: 7/26/2011 8:54 AM To: Communications Office < Info for Commissioiners	
Forwarded message From: < Date: Mon, Jul 25, 2011 at 5:39 PM Subject: West Hills Neighborhood Council map To:	
Dear Lonn,	
Thanks for your time. Here is the WHNC map.	
http://www.westhillsnc.org/	
Chris Rowe	
Lonn Leitch Assistant Commission Liaison Citizens Redistricting Commission cell "Fair Representation - Democracy at Work!"	
Attachments:	
WHNC11.pdf	667 KB



DEPARTMENT OF NEIGHBORHOOD EMPOWERMENT

CITY OF LOS ANGELES

ANTONIO R. VILLARAIGOSA

MAYOR

GARY LEE MOORE, P.E. CITY ENGINEER

NOT TO SCALE

Copyright (C) 2007 City of Los Angeles
Prepared by :\BOE\GIS MAPPING DIVISION : 08/2007 This shall not be copied or reproduced, all or any part thereof, whether for distribution or resale, without the prior written permission of the CITY ENGINEER Streets Copyright (C) 2004 Thomas Bros. Maps Subject: Redistricting Westchester, California

From: "Cheryl Gertler" <

Date: 7/26/2011 6:15 PM

To: <

Dear Sirs and Madams,

My family and I reside in the city of Westchester, near Los Angeles Airport. This is to strongly request that our current community comprising Westchester/Playa del Rey/Playa Vista should continue to be recognized as a community. Not only are we in very close proximity and all west of the 405 freeway, but we share many common interests.

We share transportation issues, we share LAX issues, we share coastal and environmental issues.

We share sports – both my children play softball and soccer in community leagues with these two areas. The children attend similar schools and churches in the neighborhood. We go to the same libraries and markets.

It is difficult to imagine, other than for voting purposes, how we would have more common interests with other cities and communities, especially those further east and east of the 405 freeway.

Thank you for your careful consideration of this matter.

Cheryl Gertler

Subject: Re-districting Westchester

From: Mary Grace Carpenter <

Date: 7/26/2011 10:07 PM

To:

CC: Michael McDermott

To Whom It May Concern, When I purchased my home in Westchester 37years ago I knew that our area was recognized by the City of Los Angeles as part of the Coastal City Community Group which included Playa del Rey and cities to the South. We all shared common interests and concerns such as Transportation issues, LAX issues, and coastal and environmental issues. Today more than ever we need to show solidarity as concerned citizens in dealing with these issues. Everywhere we turn there is division. I am proud that one of my daughters, a graduate of Westchester High School has chosen to be an environmental biologist as her life's work. She is working in Sacramento to stop the divisiveness which is threatening our water supply and tearing our state apart. We have a community committed to compassionate concern for our people and our resources. Please do not let Westchester become another pawn of the politicians greed.

Thank you for your kind consideration of our communities needs,

Marygrace Mangione Carpenter

Subject: Redistricting

From:

Date: 7/26/2011 2:24 PM

To:

Dear Sirs,

I live in the Pico-Robertson neighborhood of Los Angeles (zip code 90035).

The Fairfax/Hancock Park neighborhood and Pico-Robertson/Beverlywood neighborhood constitute a single, integrated community-of-interest (COI) with many shared institutions. Although I live in Pico-Robertson, my children go to school in the Fairfax/Hancock Park neighborhood, I shop at some of the stores there, my mother is in assisted living facility there, and my children socialize with their friends there frequently. In essence, I am there often more than once a day.

Uniting our community in a single district will not weaken the representation of any other minority group or community of interest. Thank you for putting some of Pico-Robertson into the "LAMWS" district, but please do not divide Pico-Robertson/Beverlywood in half. Pico-Robertson/Beverlywood should be in the "LAMWS" district, along with Beverly-Fairfax, Hancock Park and Beverly Hills

Thank you for listening.

Debbie Cohen

Subject: Redistricting

From: <

Date: 7/26/2011 4:11 PM

To:

Honorable Councilmen:

My family and I live in the Pico-Robertson neighborhood of Los Angeles.

The Fairfax/Hancock Park neighborhood and Pico-Robertson/Beverlywood neighborhood constitute a single, integrated community-of-interest(COI) with many shared institutions. Although we live in Pico-Robertson, the children go to school in the Fairfax/Hancock Park neighborhood, I shop at stores there, and my mother is in a 24 hour board and care home there. My son is in a summer day camp program there. We are between the neighborhoods, many times, on a daily basis.

Uniting our community in a single district will not weaken the representation of any other minority group or community of interest. Thank you for putting some of Pico-Robertson into the "LAMWS" district, but please do not divide Pico-Robertson/Beverlywood in half. Pico-Robertson/Beverlywood should be in the "LAMWS" district, along with Beverly-Fairfax, Hancock Park and Beverly Hills.

Thank you.

Subject: Redistricting **From:** Bruce Miller <

Date: 7/26/2011 6:33 PM

To: Email <

La Habra does not belong in Los Angeles county for any reason. La Habra's interest are more in line with Orange county.

Thank you.

Respectfully,

Bruce

Dance on top of the waves !!
Go For It !!!
Today is the day,

Bruce Miller, Esq.
Law Office of Bruce Miller
Bruce Miller Seminars
American Notary Institute
Professional Real Estate Education

Subject: South Bay Redistricting

From: "Grace St. Clair" <

Date: 7/26/2011 2:59 PM

To: <


Please put our boundaries back to the original proposal. We are not getting proper representation without all of the South Bay, below Venice together. Venice through Malibu should be separate. Their beach communities are completely different from ours and our lifestyles are different. The only thing we have in common is water. Torrance should NOT be split in two pieces with San Pedro. Please make this effort to change the mess in Sacramento so the politicians will not be Dictatorships.

Grace Greer St. Clair, Esq.

Hermosa Beach, California 90254



This email and its attachments are intended only for the individual or entity who is the intended recipient and may contain information that is privileged, confidential and exempt from disclosure or any type of use under applicable law. If the reader of this e-mail is not the intended recipient, or the employee, agent or representative responsible for delivering the e-mail to the intended recipient, you are hereby notified that any dissemination, distribution, copying or other use of this e-mail is strictly prohibited. If you have received this e-mail in error, please reply immediately to the sender.



To: Jodie Filkins-Webber From: Gerald Marcil

Re: South Bay Redistricting

Dear Jodie,

I can only hope the other commissioners adopt your view of the South Bay. Thank you for listening.

Our cities need to be kept together as our issues are the same. Splitting us off into various gerrymandered districts is not what I believe the Voters First Act is about. The Southbay is easily defined by the 110 FWY on the east and 105 FWY on the north. (The ocean on the west and south).

I am the past Board Chair for the Torrance/South Bay YMCA. We know our district well and we want to remain together.

Thank You,

Gerald Marcil

cc: All Commissioners

Subject: Upcoming redisricting

From: Ira Frankel <

Date: 7/26/2011 3:21 PM

To:

Please include the Pico Robertson/ Beverly Fairfax and if possible Valley Village areas together.

I have lived, worked, schooled my children in these areas for 30 years and own property as well.

Thank you, in advance, for your kind consideration.

Ira Frankel

Subject: Westchester - a South Bay City

From: "Christopher Delja" <

Date: 7/26/2011 8:07 PM

To: <

To whom it may concern,

As a Westchester resident and home owner I am concerned about the redistricing effort that will reallign our community away from the cities/communities with which we share common interests.

My family identifies with other families in the Westchester/Playa del Rey/Playa Vista neighborhoods regarding issues such as the airport, coastal environment, and community programs (like our children's little league) and we support our local community businesses in the Beach Cities because we know the business owners.

Realligning Westchester with the cities to the east would be unfortunate. We do not identify with those communities because we do not share similar issues and our community programs do not overlap with theirs as they do with the beach cities.

Thanks for your time,

Christopher Delja

Subject: Westchester redistricting

From: "Darren MacInnis" <

Date: 7/26/2011 6:09 PM

To: < CC: <

To: Citizens Redistricting Commission.

I live at 7827 Alverstone Ave Westchester, CA 90045.

The community that I live in shares common interests and concerns such as transportation, coastal, environmental and LAX with Playa del Rey/Playa Vista and the South Bay Cities. We should be in the same district as them. We do not share the same interests as the cities to the east and we should not be included with them.

Do not split us off from Playa del Rey and Playa Vista and join us with the South Bay Cities.

Thanks you.

Darren MacInnis

Subject: Keep South Bay Together

From: "Linda Goldberg" <

Date: 7/26/2011 6:05 AM

To:

Please give our South Bay a fair Congressional seat. We are asking to keep the South Bay together from Westchester to Palos Verdes with straight lines.

Please put everything south of the 105 and west of the 110 (option 1.2) in the same district. Our South Bay community deserves to be represented by someone whom we choose, not someone else.

Thank you for listening to our request.

Linda Goldberg

Subject: Westchester/Playa Del Rey/ Playa Vista

From: Annette Haen <

Date: 7/26/2011 9:16 PM

To:

To Whom it may concern:

I am writing to ask you to recognize our community as Westchester/Playa Del Rey/Playa Vista. It is recognized by the City of Los Angeles as such. We share common interests with the South Bay areas and should remain in the same district. We don't share much in common with those areas to our east. We share vastly more with the South Bay areas with our common concerns over LAX, environmental issues, coastal issues, and transportation. Please, do not consider breaking Westchester away from their neighbors - Playa Del Rey, Playa Vista, and the South Bay.

Respectfully submitted,

Annette Haen

Subject: Westchester/Playa del Rey/Playa Vista

From: Kevin Minihan <

Date: 7/26/2011 1:54 PM

To:

Gentlemen:

When the City of Los Angeles formed the Department of Neighborhood Empowerment, they decided that Westchester, Playa del Rey and Playa Vista comprised a neighborhood, allowing them to form a Neighborhood Council. This was based not only on geographical proximity but, more importantly, on commonality of interest such as the ocean and the airport.

Please respect the City's decision by keeping this community together within the same district as other South Bay cities.

Thank you for your consideration.

Sincerely,

Kevin & Elisabeth Minihan

Los Angeles CA 90045

Subject: YOUR FIGHTING FOR SOUTHBAY/BEACH CITIES DISTRICT

Prom: "Shupe, Christina" **Date:** 7/26/2011 9:34 PM **To:** Communications Office <

From: <a1ratt

Date: Tue, Jul 26, 2011 at 9:24 PM

Subject: YOUR FIGHTING FOR SOUTHBAY/BEACH CITIES DISTRICT



Dear Commissioner Filkins-Weber,

This is to thank you on behalf of my family, neighbors and the whole City of Hawthorne for your great support and real fighting for the South Bay/ Beach Cities district

You do not imagine how much this means to all of us. You are a true hero for us.

At the same time we all appreciate your commitment of voting against the entire congressional plan if the Commission

does not fix the Beach Cities congressional district.

As I best recall, the re-districting commission was voted as made of every day citizens, non-po; to better draw the districts according to interests ans wishes of the citizens of the regions of the State. How come these interests, wishes and petitions of the citizens of Hawthorne and the SouthBay are not respected, and on the contrary they are stepped on.

I am amazed!

The Commission as a whole is supposed to work for us the Citizens of Hawthorne and the South Bay too. I wonder if it

is not working for us who is it working for.

Dear Commissioner, again we thank you. And keep the heroic work that you are doing. And I hope the mayority of your

colleague commissioner would join you and support your work.

Alejandro B. Vargas Citizen of Hawthorne Since 1970.

Subject: KEEP the South Bay Congressional District Together!

From: Lisa Malgeri <

Date: 7/26/2011 9:43 AM

To: "

Please keep the South Bay community together in the redistricting. Please put everything south of the 105 and west of the 110 (Option 1.2) in the same district.

Sincerely,

Lisa Malgeri

Subject: LAMWS re-districting

From: Sidney Teichman <

Date: 7/26/2011 12:11 PM

To: "'

To Whom it May Concern:

I am a longtime resident of the Hancock Park area of LA, and have lived on the Westside for my entire life.

My neighborhood, along with the Pico-Robertson/Beverlywood neighborhood, constitute a single, integrated community-of-interest (COI) with many shared institutions. I have children living in both neighborhoods, and they have children (our grandchildren) who travel between the two neighborhoods daily to attend school and other community events. Similarly all of our shopping is usually on the "other side of town". My son-in-law is the Chaplain at Cedars-Sinai Hospital, and that is sort of the connection point between the two neighborhoods.

The only way that the Orthodox community will have a voice in the Assembly is if Hancock Park/Fairfax and Pico-Robertson/Beverlywood are all in the "LAMWS" district. By uniting our community into a single district, the representation of any other minority group or community of interest would surely not be weakened.

We appreciate and thank you for adding Pico-Robertson/Beverlywood within the "LAMWS" district, but ask that at this time you do not divide Pico-Robertson/Beverlywood in half, and that all of it now be included in the "LAMWS" district, along with Beverly-Fairfax, Hancock Park, and Beverly Hills.

Thanking you in advance,

Sincerely, Sidney Teichman

Subject: Opinion re: proposed redistricting

From: "

Date: 7/26/2011 9:04 AM

To

From a voter in Lomita:

I am against the current consideration that would revise the current districts in the South Bay. Put Torrance back in the 36th Congressional District and Assembly District. The South Bay should be Westchester South ONLY. El Segundo, Manhattan Beach, Hermosa and Redondo Beach, Torrance, LOMITA, Palos Verdes, Rolling Hills, San Pedro, Hawthorne and Gardena BELONG IN THE SAME DISTRICT.

Respectfully, Ruth Lahendro

Lomita, CA 90717

EarthLink Revolves Around You.

Subject: OPPOSITION - Proposed Downtown Los Angeles State Senate Districts

From: "Anh Nguyen" <

Date: 7/26/2011 10:55 AM

To: <

July 26, 2011

Citizens Redistricting Commission 1130 K Street, Suite 101 Sacramento, CA 95814

Re: OPPOSE – Proposed Downtown Los Angeles State Senate Districts

Dear Honorable Commission Members,

Established in 1924, Central City Association (CCA) is L.A.'s premier business advocacy association whose 450 members employ over 350,000 people in the Los Angeles region. CCA, in conjunction with the Downtown Center Business Improvement District (DCBID), has led the Downtown Los Angeles renaissance since its inception, successfully transforming Downtown's once-forgotten streets into a vibrant 24-hour community and nearly tripling Downtown's resident population in the past decade.

According to the draft California State Senate boundaries dated July 14, 2011, Downtown Los Angeles – currently served by Senate District 22 - will be divided into two separate senate districts. This action should not be taken lightly, and we *strongly oppose* the proposed division. Downtown Los Angeles is the economic engine for all of Southern California, and dividing our community into two districts will have major repercussions throughout the region.

Downtown Los Angeles is generally understood to be the area bounded by the 110, 10, and 101 freeways and the Los Angeles River. Many individuals unfamiliar with Downtown are surprised to learn that within these boundaries lies an extremely tight-knit community. Downtown Los Angeles' population has grown by almost 30,000 in the past ten years, now reaching 50,000 individuals and growing.

The Citizens Redistricting Commission is tasked with keeping "communities of interest" intact for purposes of fair and effective representation, protecting the shared social and economic interests of a population. Downtown living can be an adjustment, and our residents frequently find themselves working collaboratively on neighborhood issues. The Downtown Los Angeles Neighborhood Council is one of the most active and engaged of all the city's neighborhood councils, persistently working to improve the quality of life in our city center. For information relevant to the community, Downtown is served by a common media source, a decades-old and widely-read newspaper, the Downtown News, which locals simply refer to as "the paper." Also, as one of the most pedestrian-friendly communities in Los Angeles, Downtown residents are further linked by even the simplest act of walking their dogs. In short, Downtown residents may know each other better than any other community in Los Angeles.

Our growth is fragile, however, and not a foregone conclusion. Downtown's vibrant economic, industrial, and residential centers are interconnected and must remain united to ensure that our renaissance continues. The proposed boundaries will carve out Downtown's neighborhoods and divide our residential base, such that

our community may become secondary to other areas in the district and less important to our state senators. The redistricting process should empower our communities, not divide and disenfranchise them.

Splitting Downtown would jeopardize our rising sense of community, impeding our future growth. We strongly urge the Commission to modify the proposed senate district boundaries for Downtown Los Angeles and keep the neighborhood as one district.

Sincerely,

Carol E. Schatz
President & CEO
Central City Association of Los Angeles

Anh Nguyen Central City Association of Los Angeles Senior Director of Legislative and Legal Affairs

Los Angeles, CA 90017
Phone: ext. 229
Cell: Fax:

Attachments:

Senate Redistricting.pdf

776 KB

of LOS ANGELES

O F F I C E R S
Tim McOker, Chuis
Mgoy Boom
Lau Tiney, Necretary
Well Disney Company
Sean Voley, Trousure
Neal Disney Company
Sean Voley, Trousure
Nat Christopher
Nation
Na

Film LA.
Felley & Lardon'
Felley & Felley & Felley
Felley & Felley & Felley
Felley
Felley & Felley

Nembal Land
O'Melving & Myers
Padic Bining Cie
Padic Ching Cole
Padic Cole
Pa

System Freperty Development Com The Cevil Held The Cevil Held The City Market of Los Angeles The City Market of Los Angeles The Edison Should Themse Theyer The Edison Themse Theyerths Group Turner Construction U.S. Trost U.S. Trost U.S. Trost U.S. Trost U.S. Trost United Parts Service University of Southern California Van De Komp Consulting Van De Komp Consulting Van De Komp Consulting Van De Komp Consulting July 26, 2011

Citizens Redistricting Commission 1130 K Street, Suite 101 Sacramento, CA 95814

Re: OPPOSE - Proposed Downtown Los Angeles State Senate Districts

Dear Honorable Commission Members,

Established in 1924, Central City Association (CCA) is L.A.'s premier business advocacy association whose 450 members employ over 350,000 people in the Los Angeles region. CCA, in conjunction with the Downtown Center Business Improvement District (DCBID), has led the Downtown Los Angeles renaissance since its inception, successfully transforming Downtown's once-forgotten streets into a vibrant 24-hour community and nearly tripling Downtown's resident population in the past decade.

According to the draft California State Senate boundaries dated July 14, 2011, Downtown Los Angeles – currently served by Senate District 22 - will be divided into two separate senate districts. This action should not be taken lightly, and we *strongly oppose* the proposed division. Downtown Los Angeles is the economic engine for all of Southern California, and dividing our community into two districts will have major repercussions throughout the region.

Downtown Los Angeles is generally understood to be the area bounded by the 110, 10, and 101 freeways and the Los Angeles River. Many individuals unfamiliar with Downtown are surprised to learn that within these boundaries lies an extremely tight-knit community. Downtown Los Angeles' population has grown by almost 30,000 in the past ten years, now reaching 50,000 individuals and growing.

The Citizens Redistricting Commission is tasked with keeping "communities of interest" intact for purposes of fair and effective representation, protecting the shared social and economic interests of a population. Downtown living can be an adjustment, and our residents frequently find themselves working collaboratively on neighborhood issues. The Downtown Los Angeles Neighborhood Council is one of the most active and engaged of all the city's neighborhood councils, persistently working to improve the quality of life in our city center. For information relevant to the community, Downtown is served by a common media source, a decades-old and widely-read newspaper, the Downtown News, which locals simply refer to as "the paper." Also, as one of the most pedestrian-friendly

communities in Los Angeles, Downtown residents are further linked by even the simplest act of walking their dogs. In short, Downtown residents may know each other better than any other community in Los Angeles.

Our growth is fragile, however, and not a foregone conclusion. Downtown's vibrant economic, industrial, and residential centers are interconnected and must remain united to ensure that our renaissance continues. The proposed boundaries will carve out Downtown's neighborhoods and divide our residential base, such that our community may become secondary to other areas in the district and less important to our state senators. The redistricting process should empower our communities, not divide and disenfranchise them.

Splitting Downtown would jeopardize our rising sense of community, impeding our future growth. We strongly urge the Commission to modify the proposed senate district boundaries for Downtown Los Angeles and keep the neighborhood as one district.

Sincerely,

Carol E. Schatz

President & CEO

Central City Association of Los Angeles