## STATE OF CALIFORNIA

CITIZENS REDISTRICTING COMMISSION (CRC)

1

In the matter of:

PUBLIC INPUT MEETING

Sacramento, California

FRIDAY, NOVEMBER 19, 2021

3:00 p.m.

Reported by:

Peter Petty

#### APPEARANCES

COMMISSIONERS Derric Taylor, Chair Pedro Toledo, Vice-Chair Isra Ahmad, Commissioner Linda Akutagawa, Commissioner Jane Andersen, Commissioner Alicia Fernandez, Commissioner Neal Fornaciari, Commissioner J. Ray Kennedy, Commissioner J. Ray Kennedy, Commissioner Antonio Le Mons, Commissioner Sara Sadhwani, Commissioner Patricia S. Sinay, Commissioner Trena Turner, Chair Angela Vazquez, Commissioner Russell Yee, Commissioner

#### STAFF

Alvaro Hernandez, Executive Director Ravindar Singh, Administrative Assistant Anthony Pane, Chief Counsel Fredy Ceja, Communications Director Marcy Kaplan, Director of Outreach Sulma Hernandez, Outreach Coordinator

<u>TECHNICAL CONTRACTORS</u> Kristian Manoff, AV Technical Director/Comment Moderator

## INTERPRETERS Margarita

Jose Reyes

LINE DRAWING TEAM Sivan Tratt, HaystaqDNA Andrew Drechsler, Q2 Data & Research, LLC

### Also Present

## PUBLIC COMMENT Christine Bubser Ann O'Connor Stuart Waldman, VICA Dan Ichinose, OCCET Eileen Delaney Ann McKeown Phil Ortiz, City of El Cajon Nazish Hamid



### Also Present

PUBLIC COMMENT (Continued) Ramiro Adeva, City of Agoura Hills Rosalind Gold, NALEO Alex Garcia Tony Maldonado Sky Allen, Inland Empire United Kathy Kassel Karen Diaz, CHIRLA Jesus Garcia, Delores Huerta Foundation Lourdes Oliva Kasey Reynolds K. Patrice Williams Mary Nees Soila Rodriguez Steve Gomez Adria Jimenez, City of Buena Park Jeremy Payne, Equality California Doug Elliott Jose Verduzco Dr. Lucia Vazquez Samuel Garrett-Pate, Equality California Samuel Sukaton Liz Suk Leslie Abasta-Cummings, Livingston Community Health "Susan" Rahmo Abdi, PANA Amy Campbell-Blair Daniel Maldonado Naheed Soomar Chris Kelley, City of Hercules Christina Nguyen, OCAPACA Renee Ledbetter Mike Ai, Equality California Pedro Ramirez Debbie Avila "Marivel" Brian Kane Terry Supahan Pamela Merritt-Bennett Jeanine Erikat, PANA "Arianna" Takita Terman Charlene Kazner "Leticia" Lakisha Bodie Ana Charco Maria Valencia



### Also Present

PUBLIC COMMENT (Continued) "Margaret" Rashad Al-Dabbagh Kristin Nimmers Amy Wong, Active San Gabriel Valley Patricia Ramos Anderson Juana Torres, Nature for All Fayne Lane Susan Paulson Elizabeth Higgins Rarup Kevin Werner Hina Ahmed Chris Lopez Graciela Ortiz, City of Huntington Park Luis Alejo, Monterey County Betty Wilson, The Business Council Spencer Sias Ann Walsh John Monsen Karina Macias, City of Huntington Park Steve Quinonez Janet Mulder Unidentified Speakers

# INDEX

	PAGE
Call to Order	6
Roll Call	7
Opening by Chair Taylor	8
Public Comment	11



	Ŭ
1	<u>PROCEEDINGS</u>
2	Friday, November 19, 2021 3:00 p.m.
3	CHAIR TAYLOR: Welcome, California. Welcome,
4	listening public. Welcome, fellow community members both
5	near and far. It is 3 p.m., Friday, November 19th, 2021,
6	and I call this California Citizens Redistricting
7	Commission public map input session to order.
8	I hope everyone is well, looking forward to the
9	weekend, and perhaps some relaxation, but also excited
10	about redistricting and our path towards final maps. My
11	name is Derric Taylor, and I'm the rotating chair for
12	this cycle of meetings. And along with Vice-Chair Pedro
13	Toledo, we will be helping to facilitate today's session.
14	We are offering today LanguageLines for Spanish-
15	language speakers to listen to the meeting in their
16	native language. Could I please have the Spanish
17	interpreter provide our LanguageLine number where the
18	public can listen to today's meeting in Spanish?
19	INTERPRETER: Yes, Chair. This is Margarita,
20	Spanish interpreter. I will do a reading of the
21	LanguageLine instructions; is that correct?
22	CHAIR TAYLOR: That is correct. Thank you.
23	INTERPRETER: Okay. You're welcome. (Spanish
24	spoken). Thank you.
25	CHAIR TAYLOR: (Spanish spoken). Thank you.



1	Ravi, can we go to the roll call, please?
2	MR. SINGH: Yes, Chair.
3	Commissioner Toledo.
4	Commissioner Turner.
5	COMMISSIONER TURNER: Here.
6	MR. SINGH: Commissioner Vasquez.
7	Commissioner Yee.
8	COMMISSIONER YEE: Here.
9	MR. SINGH: Commissioner Ahmad.
10	COMMISSIONER AHMAD: Here.
11	MR. SINGH: Commissioner Akutagawa.
12	COMMISSIONER AKUTAGAWA: Here.
13	MR. SINGH: Commissioner Andersen.
14	COMMISSIONER ANDERSEN: Here.
15	MR. SINGH: Commissioner Fernandez.
16	COMMISSIONER FERNANDEZ: (Spanish spoken).
17	MR. SINGH: Commissioner Fornaciari.
18	COMMISSIONER FORNACIARI: Here.
19	MR. SINGH: Commissioner Kennedy.
20	COMMISSIONER KENNEDY: Here.
21	MR. SINGH: Commissioner Le Mons.
22	COMMISSIONER LE MONS: Here.
23	MR. SINGH: Commissioner Sadhwani.
24	COMMISSIONER SADHWANI: Here.
25	MR. SINGH: Commissioner Sinay.



COMMISSIONER SINAY: Here.

2 MR. SINGH: Commissioner Taylor. 3 CHAIR TAYLOR: I am present. And I think we have 4 some little ones that are president -- present as well. 5 So we thank you, everyone, for being here. A little background on the commission before we 6 7 begin. Every ten years, after the federal government 8 publishes updated census information, California must 9 redraw the boundaries of its congressional state Senate, 10 state assembly, and state board of equalization 11 districts, so that the districts correctly reflect the 12 state's population. The fourteen-member commission is 13 made up of five republicans, five democrats, and four not 14 affiliated with either of those two parties. The 15 commission must draw the district lines in conformity 16 with strict, non-partisan rules designed to create 17 districts of relatively equal population that will 18 provide fair representation for all Californians. More 19 information can be found at www.wedrawthelinesca.org. 20 In the overview of the next few meetings, today, 21 November 19th, from 3 p.m. to 8 p.m., we're having 22 feedback regarding the draft Senate district maps. 23 Tomorrow, Saturday, November 20th from 10 a.m. to 3 p.m., 24 during the first session, we are receiving input 25 regarding the board of equalization. For session two on



www.escribers.net | 800-257-0885

1 that day, on Saturday, we are receiving feedback for any 2 districts. On both Monday and Tuesday, November 22nd and 23rd, from 9:30 a.m. to 2:30 p.m., we are receiving 3 feedback on any district, so we encourage everyone to 4 5 participate in those meetings. The draft map input sessions are an opportunity for 6 7 the public to provide feedback on the draft maps that we released on November 10th, 2021. Participating in those 8 9 meetings is not the only way to submit input on the draft 10 maps to the commission. We encourage you to please use 11 our draft map feedback form, which provides real time 12 input to the commission. The link is available on the 13 livestream landing page and on our website, 14 www.wedrawthelinesca.org. 15 Also, the statewide database has created Draw My CA 16 Districts, an online tool for creating district maps and 17 Draw My CA, a free-to-use plug-in for the opensource GIS 18 platform, QGIS, where you can submit maps to the 19 commission. You can see more information at 20 drawmycalifornia.org. 21 A few housekeeping rules. The commission will be 22 enforcing a two-and-a-half-minute time limit for 23 appointments and will provide a warning at thirty and 24 fifteen seconds remaining. When you start your input, 25 please identify which district plan and region you will

9



1	be providing input for, so the maps can bring so the
2	mappers can bring up the map. We will open the lines at
3	the end of the day when we reach our public comment
4	session.
5	The number to provide public comment is listed on
6	the live stream landing page. For your reference, it's
7	also listed for your reference, also listed below in
8	the tables, should you want I'm sorry all right.
9	It is my hope that during these meetings that we are
10	thoughtful, considerate, and consider all of Californians
11	in our deliberations.
12	Katy, it's now in your hands. Thank you.
13	PUBLIC COMMENT MODERATOR: Thank you so much, Chair.
14	Good afternoon. Welcome to the draft map feedback
15	session. If you have not do so already, and if your
16	unique ID ends in 001 through 037, please use the raise-
17	hand button at the bottom of your screen. You will be
18	identified by your assigned unique ID number, which you
19	received with your invite for this session.
20	When it is your turn to speak, I will promote you to
21	have the ability to enable your own audio and video or
22	video in the lower left corner of your screen.
23	Public input time limit is two minutes and thirty
24	seconds. You will receive a verbal warning at thirty
25	seconds remaining and fifteen seconds remaining in your



speaking time. There will also be an active timer on the
 screen for your convenience.

3	When you start your input, please identify which
4	district map and region you will be providing input on.
5	And one more time, please use the raise-hand button at
6	the bottom of your screen to enter the public comment
7	queue line indicating you are present and ready to
8	comment if your unique ID ends in 001 through 037.
9	And we will be starting off this afternoon with
10	unique ID 009. And then up next after that, will be 005.
11	009, I will be promoting you now. 009, you can now
12	enable your audio and video in the lower left corner of
13	your screen. If you will please remind the mapper of the
14	district plan and region you would like to address, the
15	floor is yours.
16	MS. BUBSER: Thank you, Katy. Good afternoon,
17	Commissioners. I'm going to be referencing SDECA draft.
18	Okay. Thank you very much.
19	My name's Chris Bubser, and I am going to be talking
20	about the Senate district that encompasses our part of
21	the Sierra Nevada. I'm a resident of Mammoth Lakes in
22	Mono County in the eastern Sierra, and citizens across
23	the Sierra Nevada have attended multiple meeting, where
24	we've given oral comments. We've also given quite a few
25	written comments about why we needed a Sierra district.



1	The visualization from 1107 that includes the
2	eastern Sierra Nevada doesn't even begin to address the
3	Sierra Nevada. It's actually called VSD San Joaquin
4	Stani. So it crosses the Sierra for one reason only is
5	what we learned when we looked back at the meeting where
6	the maps were drawn. It was to grab population.
7	That means it breaks two rules. It breaks the rule
8	of contiguity, and it also breaks the rules of community
9	of interest. And it may also break others.
10	The 1102 visualization was much more like a Sierra
11	district, and we're wondering why that dramatic shift
12	occurred.
13	So as our community has said repeatedly, the only
14	reasonable community of interest for Inyo, Mono, and
15	Alpine County is with the rest of the Sierra Nevada,
16	heading north.
17	This very point was made by at least one of the
18	commissioners in the meeting of November 10th, when you
19	were discussing the congressional districts. At that
20	time, as you were reviewing maps, the importance of
21	keeping a Sierra community of interest together was made.
22	So that was about this, today, is about the Senate, as
23	I know, but the point holds. The community of interest
24	runs along the Sierra crest, and to move westward just to
25	pick up population dilutes the importance of our



1 community and essential needs.

2	As we've mentioned in the past, if you have to go
3	west, the place to do that would be in Placer County
4	around Roseville because there's concentrated population,
5	but they still are a community that's very attached to
6	the rest of the Sierra.
7	So like the congressional assembly districts, this
8	district
9	MR. MANOFF: Thirty seconds.
10	MS. BUBSER: now breaks the rule of contiguity.
11	Once again, the Sierra Nevada community is pleading
12	that you have allow us to have a representative that
13	will keep our community intact. We know it's possible.
14	It's existed in different visualizations throughout the
15	day.
16	One last question. Why is it so essential to make
17	the Sacramento or Central Valley have a certain limit to
18	the number of districts in population? The splits are
19	going to have to occur in population centers, and to just
20	randomly divide, you know, rural and wilderness areas,
21	isn't fair. Thank you.
22	CHAIR TAYLOR: Thank you.
23	PUBLIC COMMENT MODERATOR: And right now, we will
24	have 005. And up next after that will be 028.
25	005, I will be promoting you now. 005, you can now

1 enable your audio and video in the lower left corner of 2 If you'll please remind the mapper of what your screen. district plan and what region you'd like to address, the 3 4 floor is yours. 5 MS. O'CONNOR: Yes, event SFV. I'm Ann O'Connor, and I'm the team leader of POSO, part of Sherman Oaks and 6 7 Northern Sherman Oaks, and we are a community of 6,900 8 residents who won our renaming to Sherman Oaks in 2009. 9 On behalf of POSO, I'd like to thank you for a 10 beautiful state Senate map. It keeps us whole with 11 Sherman Oaks, which is a goal that we've had. The use of 12 the straight line from the 405 freeway east along Oxnard 13 to Hazeltine keeps POSO's borders intact, and it has no 14 carve-outs and, therefore, no loss of residents or 15 businesses. We implore the commission to use this map as 16 an excellent example in modifying the north border of our 17 congressional and assembly maps to look just like the 18 state Senate map. 19 We are very perplexed about the congressional and 20 assembly maps, which have a strange carve-out on our north border, which excludes 200 homes near Oxnard and 21 22 Vesper. There is another omission of our entire northern 23 street Tiara, which excludes another 400 homes, totaling 24 about 2,000 people, and gives them back to the City of 25 Van Nuys. Van Nuys has a positive deviation, more than



<ol> <li>Sherman Oaks, in their congressional map and very close</li> <li>deviation in their assembly map. There is room to make</li> <li>this happen. Please return our residents to Sherman</li> <li>Oaks.</li> <li>Additionally, the congressional and assembly maps</li> <li>arbitrarily take POSO businesses along Sepulveda</li> <li>Boulevard and give them to the Van Nuys congressmen and</li> <li>assemblymen. Van Nuys does not need to steal our assets.</li> <li>They have the Van Nuys Airport and a ton of businesses of</li> <li>their own. Our POSO businesses are a big part of our</li> <li>COI. We can walk to all of them: Target, Hampton Inn</li> <li>Hotel, BevMo!, Petco, FedEx, medical building, eight-</li> </ol>
3 this happen. Please return our residents to Sherman Oaks. 5 Additionally, the congressional and assembly maps arbitrarily take POSO businesses along Sepulveda 7 Boulevard and give them to the Van Nuys congressmen and assemblymen. Van Nuys does not need to steal our assets. 9 They have the Van Nuys Airport and a ton of businesses of their own. Our POSO businesses are a big part of our 11 COI. We can walk to all of them: Target, Hampton Inn
<ul> <li>4 Oaks.</li> <li>5 Additionally, the congressional and assembly maps</li> <li>6 arbitrarily take POSO businesses along Sepulveda</li> <li>7 Boulevard and give them to the Van Nuys congressmen and</li> <li>8 assemblymen. Van Nuys does not need to steal our assets.</li> <li>9 They have the Van Nuys Airport and a ton of businesses of</li> <li>10 their own. Our POSO businesses are a big part of our</li> <li>11 COI. We can walk to all of them: Target, Hampton Inn</li> </ul>
<ul> <li>Additionally, the congressional and assembly maps</li> <li>arbitrarily take POSO businesses along Sepulveda</li> <li>Boulevard and give them to the Van Nuys congressmen and</li> <li>assemblymen. Van Nuys does not need to steal our assets.</li> <li>They have the Van Nuys Airport and a ton of businesses of</li> <li>their own. Our POSO businesses are a big part of our</li> <li>COI. We can walk to all of them: Target, Hampton Inn</li> </ul>
<ul> <li>arbitrarily take POSO businesses along Sepulveda</li> <li>Boulevard and give them to the Van Nuys congressmen and</li> <li>assemblymen. Van Nuys does not need to steal our assets.</li> <li>They have the Van Nuys Airport and a ton of businesses of</li> <li>their own. Our POSO businesses are a big part of our</li> <li>COI. We can walk to all of them: Target, Hampton Inn</li> </ul>
7 Boulevard and give them to the Van Nuys congressmen and assemblymen. Van Nuys does not need to steal our assets. 9 They have the Van Nuys Airport and a ton of businesses of 10 their own. Our POSO businesses are a big part of our 11 COI. We can walk to all of them: Target, Hampton Inn
8 assemblymen. Van Nuys does not need to steal our assets. 9 They have the Van Nuys Airport and a ton of businesses of 10 their own. Our POSO businesses are a big part of our 11 COI. We can walk to all of them: Target, Hampton Inn
9 They have the Van Nuys Airport and a ton of businesses of 10 their own. Our POSO businesses are a big part of our 11 COI. We can walk to all of them: Target, Hampton Inn
10 their own. Our POSO businesses are a big part of our 11 COI. We can walk to all of them: Target, Hampton Inn
11 COI. We can walk to all of them: Target, Hampton Inn
12 Hotel, BevMo!, Petco, FedEx, medical building, eight-
13 story office building, cafes, a market, gas station, a
14 car repair.
15 POSO has significant economic impact on these
16 businesses along Sepulveda, and our kids are hired at
17 these businesses and can walk to work. They are members
18 of the Sherman Oaks Chamber of Commerce. Please put
19 our
20 MR. MANOFF: Thirty seconds.
21 MS. O'CONNOR: assets to Sherman Oaks.
22 Commissioner Le Mons, since you represent the
23 valley, we are hoping that you will advocate for us and
24 restore our business assets, as well as the 2,000
25 residents. The north sides of both Califa and Tiara are



1 included --2 MR. MANOFF: Fifteen seconds. MS. O'CONNOR: -- in our council file, and because 3 4 we know that this can be confusing, that is why we are 5 recommending the long-held precedent of using a straight line down Oxnard, like we did in the state Senate map and 6 7 our current city map. Thank you. We're very happy with 8 the state Senate map. 9 CHAIR TAYLOR: Thank you. 10 PUBLIC COMMENT MODERATOR: And right, now we will have unique ID 028. And up next after that will be 015. 11 12 028, I will be promoting you now. 028, you can now 13 enable your audio and video in the lower left corner of 14 your screen. And if you'll please remind the mapper of 15 what region you'd like to address and district plan, the 16 floor is yours. 17 MR. WALDMAN: Once again, the San Fernando Valley. 18 Stuart Waldman from -- president of VICA and with the San 19 Fernando Valley Redistricting Coalition. 20 Looking at the maps for the Senate, we're quite 21 happy. We think that the commission did everything that 22 we asked. We asked the communities be kept whole, 23 including POSO. We asked that the districts do not go 24 south of Mulholland, which the commission did. And there 25 are no changes that we could suggest whatsoever.



1	I know the one Senate district is 48.3 percent
2	Latino CVAP. We would like to see it possibly get to 50
3	percent. I haven't been able to try and figure that out
4	quite yet, but if there are adjustments that do come,
5	that's something that we would ask that we could try.
6	But as the maps stand, we're pretty happy with them,
7	and we want to thank you. And we hope they stay this
8	way.
9	CHAIR TAYLOR: Thank you.
10	PUBLIC COMMENT MODERATOR: And right now, we will
11	have 015. And up next after that will be 036.
12	015, I'll be promoting you now. 015, you can now
13	enable your audio and video in the lower left corner of
14	your screen. If you'll please remind the mapper what
15	district plan and what region you'd like to address, the
16	floor is yours.
17	MR. ICHINOSE: Yeah. My name is Danny Ichinose.
18	I'm research director at the Orange County Civic
19	Engagement Table. I'll be speaking to state Senate
20	districts in Orange County.
21	So the state Senate draft map, it's looking pretty
22	good to us here in Orange County. In the Santa Ana area
23	and district SAA, we truly appreciate your recent shift
24	towards a configuration that's similar to Federal Voting
25	Rights Act districts at the assembly and congressional



-	
1	levels. South Fullerton, West Anaheim, and Santa Ana
2	have numerous shared interests, as you've heard,
3	including the need for affordable housing and common
4	concerns with policing and immigration enforcement.
5	We do want to flag that this district does divide
6	two communities of interest: the Korean American COI in
7	North Buena Park and Northwest Fullerton, as well as the
8	AMEMSA communities spanning South Buena Park, La Palma,
9	and Cypress in Orange County and Cerritos, Artesia in
10	L.A.
11	The commission can unify the Korean American COI by
12	moving portions of Fullerton north of Bastanchury Road
13	and west of Euchlid Street from district IOC to district
14	SAA. While the AMEMSA community would prefer to remain
15	whole in an Orange County-based district, community
16	leaders do recognize that Cerritos, Artesia have been
17	drawn into a required Los Angeles-based VRA district.
18	Vietnamese American communities in Garden Grove and
19	Westminster, Fountain Valley, and Pacific Islander
20	communities in Garden Grove are together in district NOC
21	Coast. Their fit with the beach communities is a little
22	odd. Those communities are far more native born and
23	higher income, but we recognize that the pairing may be
24	required given the structure of the adjacent Federal
25	Voting Rights Act district.

ecribers

1	The one major problem in the Senate draft map is the
2	division of Irvine and the splitting of the Irvine, Costa
3	Mesa, and Tustin COI. I mean, you've heard from alliance
4	members about the importance of keeping these
5	disproportionately immigrant communities whole and
6	together, especially as Irvine
7	MR. MANOFF: Thirty seconds.
8	DAN ICHINOSE: grows rapidly.
9	We're exploring alternate configurations, and we'll
10	be sharing them with you. But I believe that Irvine can
11	be kept whole by balancing population in the south county
12	area.
13	We do want to emphasize that any changes to the
14	Irvine area should be made without major changes to the
15	district in and around Santa Ana, West Anaheim, and South
16	Fullerton. You're almost there in Orange County
17	MR. MANOFF: Ten seconds.
18	DAN ICHINOSE: and we wouldn't want to take steps
19	backwards. So again, thanks so much for all your hard
20	work on these districts. It's really paying off.
21	CHAIR TAYLOR: Thank you.
22	PUBLIC COMMENT MODERATOR: And right now, we will
23	have 036. And up next after that will be 011.
24	036, I'll be promoting you now. 036, you can now
25	enable your audio and video in the lower left corner of



www.escribers.net | 800-257-0885

ecribers

1	your screen. If you'll please remind the mapper of what
2	district plan and region you'd like to address, the floor
3	is yours.
4	MS. DELANEY: Good afternoon, Commissioners. I'm
5	going to be discussing San Diego area, and I would like
6	to thank you for your service to our community and our
7	state.
8	I'm Eileen Delaney. I'm the chairperson of the
9	elected Fallbrook Community Planning Group. We represent
10	over 50,000 Fallbrook residents in north San Diego
11	County.
12	Fallbrook is a rural community with rural concerns
13	that set us apart from coastal and urban communities. We
14	have collaborative agreements with fire departments, as
15	well as law enforcement in our region. We are part of a
16	college district, a health district in our region as
17	well. We enjoy farming excuse me and agriculture,
18	and a rural lifestyle. We should not be drawn into a
19	district with Pacific Beach and Mission Beach within the
20	City of San Diego that's over sixty miles away. We have
21	little, if anything, in common with that city area.
22	Their needs and concerns and way of life are much
23	different than ours.
24	Instead, I urge you to keep Fallbrook in the SECA
25	district map with surrounding unincorporated communities



1	and rural-type cities in Northern San Diego County, like
2	Valley Center, Pala, Pauma Valley, Bonsall, Escondido,
3	Oceanside, and even Temecula, which is in South Riverside
4	County. We are all communities of interest and
5	contiguous to each other.
6	I also ask that you please revise the November 10
7	assembly draft map to include Fallbrook, Bonsall, and
8	Rainbow with other rural communities along the I-15
9	corridor, as we are communities of interest there as well
10	and share the rural lifestyle and so many other
11	collaborative services in our region.
12	Again, thank you for your time, and I hope you
13	consider our suggestions. Thanks a lot.
14	CHAIR TAYLOR: Thank you.
15	PUBLIC COMMENT MODERATOR: And right now, we will
16	have 011. And up next after that will be 012.
17	011, I'll be promoting you now. 011, you can now
18	enable your audio and video in the lower left corner of
19	your screen. If you'll please remind the mapper of what
20	district plan and region you'd like to address, the floor
21	is yours.
22	MS. MCKEOWN: Thank you. I am here today to comment
23	on draft Senate map (indiscernible), which is in northern
24	Los Angeles and San Bernardino Counties.
25	MR. MANOFF: Thank you. Go ahead.



MS. MCKEOWN: Great. Thank you. My name is Ann
McKeown. I live in Acton. I spoke to you yesterday
about some of the challenges our area faces. This map
also keeps us with the surrounding High Desert
communities, and we thank you for that. It gives a voice
to minority voters, whereas the previous Senate map
disenfranchised them. This is an important change you've
made.
Our Latino population continues to grow, and having
a Senate district where Latino and African American
voters have a voice to select and elect a candidate who
will best represent us is crucial. It also gives us a
chance to work together to confront climate change head
on. The solar farms in this district are huge and are
crucial for California to reduce our reliance on fossil
fuels.
While water in the High Desert has been an issue
before, but it has reached crisis proportions. Wells are
running dry. One-hundred-year-old junipers are dying.
We feel a bit like the canary in the climate change coal
mine. And being districted together will give us the
ability to do everything we can to mitigate the effects
of the changing climate.
Surprising us, illegal marijuana grow houses are
actually a huge problem for us, with an estimated 200 in



1	tiny Acton alone. The growers steal water, contaminate
2	the ground water, which is our drinking water, and jerry-
3	rig electrical connections that result in fires.
4	At the Acton town council emergency meeting, the
5	task force sent to help came from San Bernardino County
6	because grow houses are an issue in the area surrounding
7	Victorville too. There are already state and county
8	agencies who recognize the things our areas have in
9	common and who are working with us to try to improve
10	them. Transportation, as well, already crosses county
11	lines. A new high-speed rail between Palmdale and
12	Victorville is planned by the Brightline company. The
13	highway known as blood alley, highway 138
14	MR. MANOFF: Thirty seconds.
15	MS. MCKEOWN: joins the Antelope Valley with
16	Victorville and came in at number 4 on ABC's list of
17	America's seven most infamous highways. One attempt to
18	lower the death toll has already happened. Hopefully,
19	the new infrastructure bill will provide funding for a
20	COMMENT MODERATOR: Fifteen seconds.
21	MS. MCKEOWN: more permanent improvement. And
22	this commission and your action of putting us together
23	will help us fight for it. We feel both seen and heard,
24	an unusual thing for us. Thank you.
25	CHAIR TAYLOR: Thank you.



ecribers

1	PUBLIC COMMENT MODERATOR: All right. Now, we will
2	have 012. And then up next after that will be 020.
3	012, I'll be promoting you now. 012, you can now
4	enable your audio and video in the lower left corner of
5	your screen. If you'll please remind the mapper of what
6	district plan and region you would like to address, the
7	floor is yours.
8	MR. ORTIZ: Hi. Good evening, Commissioners. Thank
9	you very much. I'll be discussing San Diego County map,
10	no map in particular. I just want to comment as a whole.
11	My name is Phil Ortiz. I'm the current city council
12	member for the City of El Cajon. And I submitted my
13	comments via text earlier this month, but I felt the need
14	to express them verbally.
15	I want to comment and reenforce what a earlier
16	callers about the rural versus urban divide in our maps.
17	Currently, we have El Cajon, Santee, Poway, Ramona,
18	Alpine, Lakeside represented as East County San Diego.
19	Current maps don't represent and keep that as a community
20	of interest.
21	We have for example, our hospital districts are
22	the same. Our school districts are the same. Our fire
23	districts are the same. Our water districts are the
24	same. And the so much so, East County San Diego
25	identifies itself as East County. Our chamber of



1 commerce is affectionately known as east -- the East 2 County Chamber of Commerce. Our city council unanimously 3 voted on a resolution in an attempt to convey this to 4 keep East County San Diego cities together for these 5 reasons. Our regional airport, Gillespie Field, borders the 6 7 northern part of El Cajon and the southern part of Santee, directly on the border. That is a regional asset 8 9 that we work closely in community together. On any given 10 day, these cities -- these rural and -- these rural 11 cities are the gateway to the greater rural areas of San 12 Diego County. And they have more in common than we do 13 with coastal San Diego or mid-city San Diego. 14 A chicken farmer in East County has more in common 15 with East County cities than someone living in an 16 apartment complex in mid-city San Diego. So our state 17 maps are cutting up East County San Diego. 18 Historically, we have been lumped together. Even if 19 you go on Wikipedia, it will --20 MR. MANOFF: Thirty seconds. 21 MR. ORTIZ: -- list these cities. Santee, El Cajon, 22 Poway, even going up into North San Diego, Escondido, 23 Valley Center, Vista. The urban and rural divide should 24 be represented as its own community of interest. 25 MR. MANOFF: Fifteen.

25

cribers

1	MR. ORTIZ: I appreciate your time. Thank you very
2	much.
3	CHAIR TAYLOR: Thank you.
4	PUBLIC COMMENT MODERATOR: All right. Now, we will
5	have 020. And up next after that will be 032.
6	020, I'll be promoting you now. 020, you can now
7	enable your audio and video in the lower left corner of
8	your screen. If you'll please remind the mapper of what
9	district plan and region you'd like to address, the floor
10	is yours.
11	MS. HAMID: Thank you very much. I am a resident of
12	Irvine in Orange County, so I believe I'll be speaking to
13	SDIOC draft and SD north OC coast draft maps.
14	MR. MANOFF: Thank you. Go ahead, please.
15	MS. HAMID: Thank you. So thank you, Commissioners,
16	for the work you're doing and for giving me an
17	opportunity to make public comment in the redistricting
18	process. I'll try to keep my comments brief and make
19	just three points.
20	My name is Nazish Hamid, and I'm a resident of the
21	City of Irvine and a community services commissioner
22	here. I moved to Irvine eighteen years ago, and I've
23	seen my city grow by leaps and bounds in my time here.
24	An interesting fact, roughly 48 percent of our
25	residents identify as Asian American as of 2020. This



1 large diaspora represents a community of interest as per 2 the definition used by the Census Bureau. We have one 3 city council, one school district, one water district, 4 until now, one Senate district. This community should 5 not be fractured and should stay united. My second point is that Irvine should also try and 6 7 stay connected to Tustin, Costa Mesa, and Laguna Beach. These communities have more in common with each other 8

9 than any other community. For example, our efforts to 10 address climate change.

Il I've also looked at your proposed maps and see that one suggestion puts Irvine and Garden Grove together. The Asian American communities in Irvine and Garden Grove are actually quite different. I would suggest that they remain separate as distinct communities of interest. Those are all of my points. Thank you so much for considering my feedback.

18 CHAIR TAYLOR: Thank you.

PUBLIC COMMENT MODERATOR: And right now we will have unique ID 032. And up next after that will be 023. 032, I'll be promoting you now. 032, you can now enable your audio and video in the lower left corner of your screen. If you'll please remind the mapper of what district plan and what region you'd like to address, the floor is yours.

27

cribers

MR. ADEVA: Yes. Hi. I will be doing SD Shoreline
 draft.

All right. And good afternoon, members of the 3 4 commission. My name is Romiro Adeva, and I'm the 5 assistant city manager for the City of Agoura Hills. First, let me start by thanking the commission for all 6 7 the time each of you has spent in preparing these draft maps. We recognize it's been a road full of challenges 8 9 and difficult discussions, so thank you for your efforts. 10 As for the current draft of Senate district boundary 11 maps, we have concerns about the new lines being drawn in 12 a way that hurts rather than helps, not only the City of 13 Agoura Hills, but the overall Las Virgenes-Malibu council 14 of governments. Our COG, consisting of the cities of 15 Agoura Hills, Calabasas, Hidden Hills, Malibu, and 16 Westlake Village, submitted a letter to the commission in 17 April regarding a desired community of interest, where we 18 outlined multiple reasons why it's critical to draw the 19 district boundary lines in a way that keeps the COG 20 cities together. The current Senate boundary lines 21 contain the COG only proposed to keep four of the five 22 cities together, while Hidden Hills is included in a 2.3 different district. 24 Our COG has a combined population amongst the five

25 cities of only 68,000 people. Although that population

cribers

1	seems small, we have forged a strong collective voice
2	over time, regularly partnering with each other to tackle
3	similar challenges with regional solutions. Those
4	solutions often include the involvement of shared Senate
5	representation.
6	Additionally, with all due respect to the South Bay
7	cities down the coast, towards Rancho Palos Verdes, the
8	proposed expansion of the district boundary southward
9	combines very different agencies, so much so that it's
10	near impossible to have a unified voice towards any
11	common issues.
12	For starters, Agoura Hills is located in the upper
13	western reaches of the proposed Senate boundary, where
14	many years have been spent collaborating with the
15	surrounding agencies to create a unified voice focused on
16	preserving and protecting open space, as well as natural
17	habitat and ecosystems within and connecting to the Santa
18	Monica mountains.
19	In this respect, the area is very much suburban and
20	rural, contrasted with the agencies we are proposed to be
21	combined with, which are more urban and densely populated
22	and who have different socioeconomics and demographics.
23	We are concerned
24	MR. MANOFF: Thirty seconds.
25	MR. ADEVA: the new boundaries, as presented,




1	will dilute the strength of longstanding advocacy efforts
2	and accomplishments that have spanned over decades as a
3	result of legislative representation that understands our
4	local and regional community. Once again, we thank you
5	for your commission's efforts and respectfully
6	MR. MANOFF: Fifteen.
7	MR. ADEVA: request that the boundaries be
8	revised to keep the COG together and to move the district
9	line to a point that minimizes agency differences and
10	results in districts that can be truly representative of
11	its constituents. Thank you for your time.
12	CHAIR TAYLOR: Thank you.
13	PUBLIC COMMENT MODERATOR: And right now we will
14	have 023. And then up next after that will be 016.
15	023, I will be promoting you now. 023, you can now
16	enable your audio and video in the lower left corner of
17	your screen. If you'll please remind the mapper of what
18	district plan and region you'd like to address, the floor
19	is yours.
20	MS. GOLD: Good afternoon. I'm Rosalind Gold, chief
21	public policy officer with the NALEO Educational Fund,
22	and I'm going to be just making general comments about
23	the congressional maps and the state legislative maps
24	that you commissioners have put together with such
25	tireless time and wonderful dedication.



1	And by the way, we are delighted to hear that some
2	of you commissioners seem to have some future California
3	voters and perhaps some future commissioners with you as
4	we work on this all together.
5	So with our mission at NALEO to participate
6	excuse me to facilitate full participation of the
7	Latino population in the American political process, we
8	really look to see to what extent the maps at these three
9	levels of government provided Latinos with fair
10	opportunities for representation in compliance with the
11	Federal Voting Rights Act and the U.S. Constitution,
12	which is the top two criteria of the commission.
13	And we would note that we do believe the draft maps
14	offer some improvement from where we are right now, but
15	that the commission could indeed do a better job with
16	respect to fair Latino representation.
17	And one measure of this is the number of Latino
18	majority citizen voting age population districts that the
19	maps provide. And we encourage the commissioners to look
20	at the map submitted by our partners, MALDEF, as a target
21	for the number of those Latino majority citizen voting
22	age population districts that your map should have.
23	So for example, at the congressional level, the
24	commission's maps has 13 of those districts. MALDEF's
25	maps have 16. At the assembly level, commissioners' maps



	JZ
1	have 19, and MALDEF's map have 24. At the state Senate
2	level, the commissioners' maps have 8, and MALDEF's maps
3	have 11.
4	Again, we see those number of Latino majority
5	districts as a target we think the commission should
6	strive to meet. We would note that if you look at the
7	last decade, the Latino populations increase contributed
8	to more than two-thirds, 69 percent, of the overall
9	population growth of California between 2010 and 2020.
10	We urge you to take that
11	MR. MANOFF: Thirty seconds.
12	MS. GOLD: into account, and we urge you to
13	continue to ensure that your maps really provide Latinos
14	with fair opportunities for representation to make our
15	California democracy stronger and to make sure that
16	Latinos
17	MR. MANOFF: Fifteen seconds.
18	MS. GOLD: can elect representatives that are
19	accountable and responsive to their communities. Thank
20	you so much again for your hard work, and thank you so
21	much for your time.
22	CHAIR TAYLOR: Thank you.
23	PUBLIC COMMENT MODERATOR: And right now we will
24	have 016. And up next after that will be 001.
25	016, I'll be promoting you now. 016, you can now



1	enable your audio and video in the lower left corner of
2	your screen. And if you'll please let the mapper know
3	what district plan and region you'd like to address, the
4	floor is yours.
5	MR. GARCIA: Thank you. Hello, Commission. I will
6	be commenting on the Senate drafts in the Southern
7	Central Valley.
8	My name is Alex Garcia, and I am from Western Kern
9	County. There has been a lot of testimony of folks
10	claiming Bakersfield and Fresno are so different, so
11	polar opposite they cannot possibly be in a Senate
12	district together. Listening to hearings, you would
13	think Fresno and Bakersfield are like Jupiter and Mars,
14	worlds apart. Most of those comments were initially
15	about Congress, but now some are saying the same thing
16	about the Senate.
17	This is really confusing for many of us who have
18	lived, worked, and gotten an education in Bakersfield and
19	Fresno, like myself. It's absurd, actually, because
20	Bakersfield and Fresno have been in the Senate district
21	together since 1991. These two anchor cities of the
22	South Valley were put in a Senate district together by
23	the California Supreme Court because of historic
24	redlining. This gave voice to communities of color who
25	were often marginalized and had their interests ignored,



ecribers

1 like mine.

2	After 30 years, it's suspicious that no one
3	complained about Fresno and Bakersfield in a Senate
4	district together until this November. The obvious issue
5	is that now, for the first time ever, your Fresno Kern
6	draft map combines wealthy, white parts of Fresno and
7	Bakersfield together, North Fresno and West Bakersfield.
8	Please remember why you must do this though. If
9	Fresno doesn't go south, then it must go north into the
10	Sierras. And you've heard plenty of testimony against
11	that option. If Bakersfield does not go north, then it
12	must go south into the High Desert, and you've heard
13	plenty of testimony against that.
14	I'm not here to complain about Fresno and
15	Bakersfield together. If anything, I would encourage you
16	to look at your Latino VRA district teams, Kern, and
17	include more of Fresno. As it is currently, you are
18	dismantling a historic and successful pairing of our
19	South Valley anchor cities.
20	After ensuring districts have equal population, your
21	number one priority and responsibility to valley families
22	is to make as many strong Latino VRA districts as
23	possible. So Commission, do what is necessary to make
24	that happen.
25	And as for your Fresno Kern district, Fresno and

1 Bakersfield are not worlds apart like Jupiter and Mars. 2 MR. MANOFF: Thirty seconds. 3 MR. GARCIA: They're, in fact, both a part of our 4 great Central Valley, the Golden Empire. Thank you. 5 CHAIR TAYLOR: Thank you. PUBLIC COMMENT MODERATOR: And right now we will 6 7 have unique ID 001. And up next after that will be 029. 001, I'll be promoting you now. 001, you can now 8 9 enable your audio and video in the lower left corner of 10 your screen. And if you'll please let the mapper know 11 what district plan and region you would like to address, 12 the floor is yours. 13 UNIDENTIFIED SPEAKER: Thank you. Good afternoon, 14 Commissioners and Chair Taylor. I would like to address 15 the Orange County Senate district draft map titled SDSAA 16 today. 17 Thank you. Go ahead, please. MR. MANOFF: 18 UNIDENTIFIED SPEAKER: Thank you. In this proposed 19 map, the City of Buena Park and the City of Fullerton are 20 placed in separate Senate districts. 21 And I'd like to reference one of the earlier 22 speakers today with the Orange County Civic Engagement 23 Table and the People's Alliance, and amplify the message 24 that ignoring the critical ties the residents in these 25 cities share with one another -- Buena Park and

35



1	Fullerton would be very disadvantageous for fair
2	representation. These cities have a considerable Asian
3	American, Pacific Islander population, specifically many
4	Korean residents whose diversity is reflected in
5	churches, restaurants, markets that tie the two
6	municipalities together as a community of interest.
7	Both municipal governments here have a proven track
8	record of productive collaboration on regional issues
9	like transportation, crime, and homelessness. In
10	addition to this, local the local economies have a
11	symbiotic relationship and would be much better served by
12	being represented in a district with other North Orange
13	County cities.
14	Thank you for allowing me to submit my comment, and
15	I urge you to consider these variables in proposed drafts
16	of Senate district boundaries going forward. Good
17	afternoon.
18	CHAIR TAYLOR: Thank you.
19	PUBLIC COMMENT MODERATOR: And right now we will
20	have unique ID 029. And then up next after that will be
21	017.
22	029, I'll be promoting you now. 029, you can now
23	enable your audio and video in the lower left corner of
24	your screen. And if you'll please remind the mapper of
25	what district plan and region you'd like to address, the



1 floor is yours. 2 MR. MALDONADO: Thank you. Can you hear me? PUBLIC COMMENT MODERATOR: We sure can. 3 MR. MALDONADO: Okay. I'm interested in -- I would 4 5 like to address the Santa Clarita map. Thank you. Good afternoon. 6 7 My name is Tony Maldonado. I'm Latino, and I live in Santa Clarita. I'm vehemently opposed to the map for 8 9 Santa Clarita, which forces it to once again be joined to 10 the City of Los Angeles. I'm strongly suggesting a total 11 revision for the Santa Clarita Valley to include Simi 12 Valley, all areas of the greater Santa Clarita Valley, 13 and Antelope Valley, and to entirely remove the San 14 Fernando Valley East, with whom we share nothing in 15 common and have a very bad history with. In full 16 agreement with Commissioner Sadhwani, I suggest keeping 17 the entire San Fernando Valley as one district. 18 In 1987, Santa Clarita seceded from the City of Los 19 Angeles due to Los Angeles using Santa Clarita Valley as 20 its dumping ground, landfill, nuclear missile silo site, 21 munitions site, and other egregious acts. 22 Accepting this map will be equal to forcing a victim 23 who recently found freedom after leaving a long-term 24 abusive relationship to once again be forced to live with 25 their abuser in perpetuity. That's unconscionable.



1	The Santa Clarita, Simi, and Antelope Valleys, which
2	I call the Tri-Valley, have governments that strongly
3	focuses on its residents, developing forward-thinking
4	projects that benefit the whole of our respective areas.
5	But the Tri-Valley have more to do for our residents,
6	including furthering our infrastructure and transport,
7	developing new hospitals, keeping crime low, and other
8	needs. But if joined with the San Fernando Valley East,
9	we won't be able to do so, as their problems are severe.
10	The San Fernando Valley East, as part of the City of
11	Los Angeles, is an area with high levels of crime, severe
12	income disparities, shockingly high levels of poverty,
13	skyrocketing homelessness, incredibly large community of
14	undocumented migrants, who have specific needs, and would
15	be entirely divorced from the equally large Latino San
16	Fernando Valley West. These are problems of a megacity,
17	problems that only a joint San Fernando Valley or City of
18	Los Angeles Senate district can address without Santa
19	Clarita being included. Thank you.
20	CHAIR TAYLOR: Thank you.
21	PUBLIC COMMENT MODERATOR: And right now we will
22	have 017. And up next after that will be 013.
23	017, I'll be promoting you now. 017, you can now
24	enable your audio and video in the lower left corner of
25	your screen. And if you'll please remind the mapper of



1	what district plan and region you'd like to address, the
2	floor is yours.
3	MS. ALLEN: Yes. Can you hear me?
4	PUBLIC COMMENT MODERATOR: We sure can.
5	MS. ALLEN: Perfect. If you could start off by
6	zooming in to SDSBRC.
7	All righty. Good afternoon and happy Friday,
8	Commissioners. My name is Sky Allen with IE United, and
9	I'm calling today on behalf of IE Redistricting Hub. We
10	recognize that these are very much draft maps, and you're
11	continuing to change and clean them up, but there are two
12	big concerns that we wanted to ensure are looked at
13	today.
14	First, we don't feel as residents of the IE, the
15	SDSBRC makes that much sense from a community of interest
16	perspective, and it's also not the only way to create VRA
17	districts in this area. We propose that instead of
18	nesting San Bernardino and Moreno Valley into a Senate
19	district, that you nest VRA districts within the
20	counties.
21	So for San Bernardino, you can nest ADSBCHR with
22	ADRCFR, creating a strong VRA district for Latinx voters,
23	empowering black voters, and honoring communities of
24	interest. Similarly, Riverside County, it would make
25	sense to nest ADJRC with ADMPH in creating a VRA Senate



1 district there.

2	Our second concern is with respect to the Coachella
3	Valley, to the east. Dozens of folks called in over the
4	summer emphasizing that they wished for the Coachella
5	Valley region, as a whole, to all be in one district, and
6	that came from folks that we organized and many, many,
7	many folks that we don't, just because it's such a
8	strong it's such a strong community that wants to be
9	kept together.
10	Now, we submitted maps ourselves at the Senate
11	level, so we understand or at every level. So we
12	understand that having that entire region together isn't
13	possible at every level, but it is possible for the
14	Senate, right? In our submission, we created a district
15	that united Imperial County with the entire Coachella
16	Valley, the San Gorgonio Pass, which is that Banning,
17	Beaumont area and the Morongo Valley. We like that
18	configuration.
19	If you need to do it a different way, we understand
20	that, but we hope that whatever changes you make allow
21	the Coachella Valley region, from the Desert Hot Springs
22	all the way down to North Shore, to be together at the
23	Senate level.
24	I know this is tricky stuff. We just want to thank
25	you for your hard work and your commitment, and we look

1	forward to continuing to think through what the IE will
2	look like at all the levels. Thanks so much.
3	CHAIR TAYLOR: Thank you.
4	PUBLIC COMMENT MODERATOR: And right now we will
5	have unique ID 013. And then up next after that will be
6	004.
7	013, I'll be promoting you now. 013, you can now
8	enable your audio and video in the lower left corner of
9	your screen. If you'll please remind the mapper of what
10	district plan and region you'd like to address, the floor
11	is yours. Unique ID 013.
12	MS. KASSEL: Yes. I'll be addressing draft map
13	SDSECA. I'm Kathy Kassel. I'm president and CEO of the
14	Lakeside Chamber of Commerce, and I'm also a resident of
15	Lakeside for over 40 years. I understand and appreciate
16	the time and energy and challenges the commission faces
17	in drawing these lines for our state.
18	The current draft maps for the state Senate do not
19	meet the needs of the Lakeside community. Draft maps
20	have literally split the community of Lakeside in half
21	and has also separated many of the East County San Diego
22	neighboring communities, such as Lakeside, Alpine,
23	Descanso, Jamul, Santee, Poway, Rancho San Diego, El
24	Cajon, and Ramona.
25	We share a wide variety of common interests, such as

1	a shared economic, social, and cultural interest, and we
2	must be kept together. Our sister unincorporated areas,
3	along with many of its neighboring cities, such as El
4	Cajon, Santee, and Poway, understand our unique culture
5	and way of life. I'm struggling to find any community of
6	interest with the City of San Diego or with desert
7	communities, such as Brawley or Needles. We should not
8	be placed in districts with North Park, Chula Vista,
9	Pacific Beach, or University City in the City of San
10	Diego. These communities would not understand about the
11	struggles of living and working in an unincorporated area
12	of East County.
13	Our state representative must have firsthand,
14	intimate knowledge of our needs, resources, and
15	challenges living and working in Lakeside. If the
16	current draft maps move forward, we would ultimately end
17	up with little to no representation. My community's
18	access to fair allocation of resources and effective
19	government depends on your decision. Thank you for your
20	time.
21	CHAIR TAYLOR: Thank you.
22	PUBLIC COMMENT MODERATOR: And right now we will
23	have unique ID 004. And up next after that will be 033.
24	004, I'll be promoting you now. 004, you can now
25	enable your audio and video in the lower left corner of



1	your screen. And if you will please remind the mapper of
2	what district plan and region you would like to address,
3	the floor is yours.
4	MS. DIAZ: Good evening, Commissioners. Today I
5	will be speaking on draft map SDSAA. Again, good
6	evening. My name's Karen Diaz, and I'm the electoral
7	field manager for the Coalition for Human Immigrant
8	Rights, CHIRLA. Our mission is to achieve a just society
9	fully inclusive of immigrants. I'm also a member of the
10	People Redistricting Alliance, a coalition of 16
11	community-based organizations statewide and locally in
12	Orange County. We want to express our appreciation to
13	the commission and commission staff for taking the input
14	from our communities.
15	Immigrant community members in Santa Ana share a lot
16	of common challenges, like rent control, access to low-
17	income affordable housing, mental, and health care access
18	for houseless and undocumented communities.
19	During the COI testimony, you heard from a CHIRLA
20	community member, who was documented, which means that he
21	has access to a work permit, and he's allowed to live and
22	work in the U.S., but this is only a temporary protection
23	that he's able to renew every two years.
24	Like him, there is a lot of other community members
25	that have this temporary work permits and many who are



1 undocumented.

2	The community member that you heard of, he's a
3	wheelchair user, and he has a speech impediment. He's
4	described the challenges of navigating the health care
5	for community members without status communities in
6	Santa Ana, West Anaheim, and South Fullerton. There are
7	many community members who, just like him and others,
8	face even harder challenges due to a lack of work permit,
9	Social Security numbers, and even language barriers.
10	CHIRLA has been working with those communities in
11	Orange County to win local and state level protections
12	for immigrant, Latinx communities. That's why we are
13	truly grateful and appreciative of the commission's
14	recent shift towards configuring similar Federal Voting
15	Rights Act districts at the assembly and congressional
16	level, which we have been speaking about the past few
17	days.
18	Like those levels, the Senate district for Santa Ana
19	communities of interest together, that align with South
20	Fullerton, West Anaheim communities of interest.
21	For the reasons, we want to thank them for listening
22	to the communities' COI by drafting
23	MR. MANOFF: Thirty seconds.
24	MS. DIAZ: Senate maps that support immigrant
25	communities.

1I want to emphasize, any changes to this map should2be made without major changes to districts around Santa3Ana, West Anaheim, and South Fullerton. Again, we're4almost there. Thank you so much for listening. And we5don't want to make sure that we're not6MR. MANOFF: Fifteen.7MS. DIAZ: taking steps back that could affect8the immigrant communities. Have a good rest of your9evening.10CHAIR TAYLOR: You as well. Thank you.11PUBLIC COMMENT MODERATOR: And right now we will12have unique ID 033. And then up next after that will be13030.14033, I'll be promoting you now. 033, you can now15enable your audio and video in the lower left corner of16your screen. If you'll please remind the mapper of what17district plan and region you'd like to address, the floor18is yours.19MR. GARCIA: Yes. Commissioner, my name is Jesus20Garcia, and I am the drawer for the Delores Huerta21Foundation maps. What I'd like to say is that the22commission has ignored the work of the people here in the23central Valley by placing us in districts that are the24equivalent of Beverly Hills to Boyle Heights. That would		
<ul> <li>Ana, West Anaheim, and South Fullerton. Again, we're</li> <li>almost there. Thank you so much for listening. And we</li> <li>don't want to make sure that we're not</li> <li>MR. MANOFF: Fifteen.</li> <li>MS. DIAZ: taking steps back that could affect</li> <li>the immigrant communities. Have a good rest of your</li> <li>evening.</li> <li>CHAIR TAYLOR: You as well. Thank you.</li> <li>PUBLIC COMMENT MODERATOR: And right now we will</li> <li>have unique ID 033. And then up next after that will be</li> <li>030.</li> <li>033, I'll be promoting you now. 033, you can now</li> <li>enable your audio and video in the lower left corner of</li> <li>your screen. If you'll please remind the mapper of what</li> <li>district plan and region you'd like to address, the floor</li> <li>is yours.</li> <li>MR. GARCIA: Yes. Commissioner, my name is Jesus</li> <li>Garcia, and I am the drawer for the Delores Huerta</li> <li>Foundation maps. What I'd like to say is that the</li> <li>commission has ignored the work of the people here in the</li> <li>central Valley by placing us in districts that are the</li> <li>equivalent of Beverly Hills to Boyle Heights. That would</li> </ul>	1	I want to emphasize, any changes to this map should
4 almost there. Thank you so much for listening. And we 5 don't want to make sure that we're not 6 MR. MANOFF: Fifteen. 7 MS. DIAZ: taking steps back that could affect 8 the immigrant communities. Have a good rest of your 9 evening. 10 CHAIR TAYLOR: You as well. Thank you. 11 PUBLIC COMMENT MODERATOR: And right now we will 12 have unique ID 033. And then up next after that will be 13 030. 14 033, I'll be promoting you now. 033, you can now 15 enable your audio and video in the lower left corner of 16 your screen. If you'll please remind the mapper of what 17 district plan and region you'd like to address, the floor 18 is yours. 19 MR. GARCIA: Yes. Commissioner, my name is Jesus 20 Garcia, and I am the drawer for the Delores Huerta 21 Foundation maps. What I'd like to say is that the 22 commission has ignored the work of the people here in the 23 central Valley by placing us in districts that are the 24 equivalent of Beverly Hills to Boyle Heights. That would	2	be made without major changes to districts around Santa
<ul> <li>don't want to make sure that we're not</li> <li>MR. MANOFF: Fifteen.</li> <li>MS. DIAZ: taking steps back that could affect</li> <li>the immigrant communities. Have a good rest of your</li> <li>evening.</li> <li>CHAIR TAYLOR: You as well. Thank you.</li> <li>FUBLIC COMMENT MODERATOR: And right now we will</li> <li>have unique ID 033. And then up next after that will be</li> <li>030.</li> <li>033, I'll be promoting you now. 033, you can now</li> <li>enable your audio and video in the lower left corner of</li> <li>your screen. If you'll please remind the mapper of what</li> <li>district plan and region you'd like to address, the floor</li> <li>is yours.</li> <li>MR. GARCIA: Yes. Commissioner, my name is Jesus</li> <li>Garcia, and I am the drawer for the Delores Huerta</li> <li>Foundation maps. What I'd like to say is that the</li> <li>commission has ignored the work of the people here in the</li> <li>Central Valley by placing us in districts that are the</li> <li>equivalent of Beverly Hills to Boyle Heights. That would</li> </ul>	3	Ana, West Anaheim, and South Fullerton. Again, we're
<ul> <li>MR. MANOFF: Fifteen.</li> <li>MS. DIAZ: taking steps back that could affect</li> <li>the immigrant communities. Have a good rest of your</li> <li>evening.</li> <li>CHAIR TAYLOR: You as well. Thank you.</li> <li>FUBLIC COMMENT MODERATOR: And right now we will</li> <li>have unique ID 033. And then up next after that will be</li> <li>030.</li> <li>033, I'll be promoting you now. 033, you can now</li> <li>enable your audio and video in the lower left corner of</li> <li>your screen. If you'll please remind the mapper of what</li> <li>district plan and region you'd like to address, the floor</li> <li>is yours.</li> <li>MR. GARCIA: Yes. Commissioner, my name is Jesus</li> <li>Garcia, and I am the drawer for the Delores Huerta</li> <li>Foundation maps. What I'd like to say is that the</li> <li>commission has ignored the work of the people here in the</li> <li>quivalent of Beverly Hills to Boyle Heights. That would</li> </ul>	4	almost there. Thank you so much for listening. And we
<ul> <li>MS. DIAZ: taking steps back that could affect</li> <li>the immigrant communities. Have a good rest of your</li> <li>evening.</li> <li>CHAIR TAYLOR: You as well. Thank you.</li> <li>PUBLIC COMMENT MODERATOR: And right now we will</li> <li>have unique ID 033. And then up next after that will be</li> <li>030.</li> <li>033, I'll be promoting you now. 033, you can now</li> <li>enable your audio and video in the lower left corner of</li> <li>your screen. If you'll please remind the mapper of what</li> <li>district plan and region you'd like to address, the floor</li> <li>is yours.</li> <li>MR. GARCIA: Yes. Commissioner, my name is Jesus</li> <li>Garcia, and I am the drawer for the Delores Huerta</li> <li>Foundation maps. What I'd like to say is that the</li> <li>commission has ignored the work of the people here in the</li> <li>quivalent of Beverly Hills to Boyle Heights. That would</li> </ul>	5	don't want to make sure that we're not
<ul> <li>the immigrant communities. Have a good rest of your</li> <li>evening.</li> <li>CHAIR TAYLOR: You as well. Thank you.</li> <li>PUBLIC COMMENT MODERATOR: And right now we will</li> <li>have unique ID 033. And then up next after that will be</li> <li>030.</li> <li>033, I'll be promoting you now. 033, you can now</li> <li>enable your audio and video in the lower left corner of</li> <li>your screen. If you'll please remind the mapper of what</li> <li>district plan and region you'd like to address, the floor</li> <li>is yours.</li> <li>MR. GARCIA: Yes. Commissioner, my name is Jesus</li> <li>Garcia, and I am the drawer for the Delores Huerta</li> <li>Foundation maps. What I'd like to say is that the</li> <li>commission has ignored the work of the people here in the</li> <li>quivalent of Beverly Hills to Boyle Heights. That would</li> </ul>	6	MR. MANOFF: Fifteen.
<ul> <li>evening.</li> <li>CHAIR TAYLOR: You as well. Thank you.</li> <li>PUBLIC COMMENT MODERATOR: And right now we will</li> <li>have unique ID 033. And then up next after that will be</li> <li>030.</li> <li>033, I'll be promoting you now. 033, you can now</li> <li>enable your audio and video in the lower left corner of</li> <li>your screen. If you'll please remind the mapper of what</li> <li>district plan and region you'd like to address, the floor</li> <li>is yours.</li> <li>MR. GARCIA: Yes. Commissioner, my name is Jesus</li> <li>Garcia, and I am the drawer for the Delores Huerta</li> <li>Foundation maps. What I'd like to say is that the</li> <li>central Valley by placing us in districts that are the</li> <li>equivalent of Beverly Hills to Boyle Heights. That would</li> </ul>	7	MS. DIAZ: taking steps back that could affect
<ul> <li>10 CHAIR TAYLOR: You as well. Thank you.</li> <li>11 PUBLIC COMMENT MODERATOR: And right now we will</li> <li>12 have unique ID 033. And then up next after that will be</li> <li>13 030.</li> <li>14 033, I'll be promoting you now. 033, you can now</li> <li>15 enable your audio and video in the lower left corner of</li> <li>16 your screen. If you'll please remind the mapper of what</li> <li>17 district plan and region you'd like to address, the floor</li> <li>18 is yours.</li> <li>19 MR. GARCIA: Yes. Commissioner, my name is Jesus</li> <li>20 Garcia, and I am the drawer for the Delores Huerta</li> <li>21 Foundation maps. What I'd like to say is that the</li> <li>22 commission has ignored the work of the people here in the</li> <li>23 central Valley by placing us in districts that are the</li> <li>24 equivalent of Beverly Hills to Boyle Heights. That would</li> </ul>	8	the immigrant communities. Have a good rest of your
11PUBLIC COMMENT MODERATOR: And right now we will12have unique ID 033. And then up next after that will be13030.14033, I'll be promoting you now. 033, you can now15enable your audio and video in the lower left corner of16your screen. If you'll please remind the mapper of what17district plan and region you'd like to address, the floor18is yours.19MR. GARCIA: Yes. Commissioner, my name is Jesus20Garcia, and I am the drawer for the Delores Huerta21Foundation maps. What I'd like to say is that the22central Valley by placing us in districts that are the24equivalent of Beverly Hills to Boyle Heights. That would	9	evening.
<ul> <li>have unique ID 033. And then up next after that will be</li> <li>030.</li> <li>033, I'll be promoting you now. 033, you can now</li> <li>enable your audio and video in the lower left corner of</li> <li>your screen. If you'll please remind the mapper of what</li> <li>district plan and region you'd like to address, the floor</li> <li>is yours.</li> <li>MR. GARCIA: Yes. Commissioner, my name is Jesus</li> <li>Garcia, and I am the drawer for the Delores Huerta</li> <li>Foundation maps. What I'd like to say is that the</li> <li>commission has ignored the work of the people here in the</li> <li>Central Valley by placing us in districts that are the</li> <li>equivalent of Beverly Hills to Boyle Heights. That would</li> </ul>	10	CHAIR TAYLOR: You as well. Thank you.
<ul> <li>13 030.</li> <li>14 033, I'll be promoting you now. 033, you can now</li> <li>15 enable your audio and video in the lower left corner of</li> <li>16 your screen. If you'll please remind the mapper of what</li> <li>17 district plan and region you'd like to address, the floor</li> <li>18 is yours.</li> <li>19 MR. GARCIA: Yes. Commissioner, my name is Jesus</li> <li>20 Garcia, and I am the drawer for the Delores Huerta</li> <li>21 Foundation maps. What I'd like to say is that the</li> <li>22 commission has ignored the work of the people here in the</li> <li>23 Central Valley by placing us in districts that are the</li> <li>24 equivalent of Beverly Hills to Boyle Heights. That would</li> </ul>	11	PUBLIC COMMENT MODERATOR: And right now we will
<ul> <li>14 033, I'll be promoting you now. 033, you can now</li> <li>15 enable your audio and video in the lower left corner of</li> <li>16 your screen. If you'll please remind the mapper of what</li> <li>17 district plan and region you'd like to address, the floor</li> <li>18 is yours.</li> <li>19 MR. GARCIA: Yes. Commissioner, my name is Jesus</li> <li>20 Garcia, and I am the drawer for the Delores Huerta</li> <li>21 Foundation maps. What I'd like to say is that the</li> <li>22 commission has ignored the work of the people here in the</li> <li>23 Central Valley by placing us in districts that are the</li> <li>24 equivalent of Beverly Hills to Boyle Heights. That would</li> </ul>	12	have unique ID 033. And then up next after that will be
enable your audio and video in the lower left corner of your screen. If you'll please remind the mapper of what district plan and region you'd like to address, the floor is yours. MR. GARCIA: Yes. Commissioner, my name is Jesus Garcia, and I am the drawer for the Delores Huerta Foundation maps. What I'd like to say is that the commission has ignored the work of the people here in the Central Valley by placing us in districts that are the equivalent of Beverly Hills to Boyle Heights. That would	13	030.
<pre>16 your screen. If you'll please remind the mapper of what 17 district plan and region you'd like to address, the floor 18 is yours. 19 MR. GARCIA: Yes. Commissioner, my name is Jesus 20 Garcia, and I am the drawer for the Delores Huerta 21 Foundation maps. What I'd like to say is that the 22 commission has ignored the work of the people here in the 23 Central Valley by placing us in districts that are the 24 equivalent of Beverly Hills to Boyle Heights. That would</pre>	14	033, I'll be promoting you now. 033, you can now
17 district plan and region you'd like to address, the floor 18 is yours. 19 MR. GARCIA: Yes. Commissioner, my name is Jesus 20 Garcia, and I am the drawer for the Delores Huerta 21 Foundation maps. What I'd like to say is that the 22 commission has ignored the work of the people here in the 23 Central Valley by placing us in districts that are the 24 equivalent of Beverly Hills to Boyle Heights. That would	15	enable your audio and video in the lower left corner of
18 is yours. 19 MR. GARCIA: Yes. Commissioner, my name is Jesus 20 Garcia, and I am the drawer for the Delores Huerta 21 Foundation maps. What I'd like to say is that the 22 commission has ignored the work of the people here in the 23 Central Valley by placing us in districts that are the 24 equivalent of Beverly Hills to Boyle Heights. That would	16	your screen. If you'll please remind the mapper of what
<ul> <li>MR. GARCIA: Yes. Commissioner, my name is Jesus</li> <li>Garcia, and I am the drawer for the Delores Huerta</li> <li>Foundation maps. What I'd like to say is that the</li> <li>commission has ignored the work of the people here in the</li> <li>Central Valley by placing us in districts that are the</li> <li>equivalent of Beverly Hills to Boyle Heights. That would</li> </ul>	17	district plan and region you'd like to address, the floor
20 Garcia, and I am the drawer for the Delores Huerta 21 Foundation maps. What I'd like to say is that the 22 commission has ignored the work of the people here in the 23 Central Valley by placing us in districts that are the 24 equivalent of Beverly Hills to Boyle Heights. That would	18	is yours.
Foundation maps. What I'd like to say is that the commission has ignored the work of the people here in the Central Valley by placing us in districts that are the equivalent of Beverly Hills to Boyle Heights. That would	19	MR. GARCIA: Yes. Commissioner, my name is Jesus
22 commission has ignored the work of the people here in the 23 Central Valley by placing us in districts that are the 24 equivalent of Beverly Hills to Boyle Heights. That would	20	Garcia, and I am the drawer for the Delores Huerta
23 Central Valley by placing us in districts that are the 24 equivalent of Beverly Hills to Boyle Heights. That would	21	Foundation maps. What I'd like to say is that the
24 equivalent of Beverly Hills to Boyle Heights. That would	22	commission has ignored the work of the people here in the
	23	Central Valley by placing us in districts that are the
25 be Rosedale Seven Oaks	24	equivalent of Beverly Hills to Boyle Heights. That would
25 De Robeddie, beven oaks.	25	be Rosedale, Seven Oaks.

1 Part of the issue has been that the commission has 2 adopted what I consider to be fantasy communities of interest by groups that do not recognize the value here. 3 4 The great growth of the community has been the Latino 5 population here in the Central Valley. And so that's caused, actually, quite a number of issues. 6 7 Examples are, for instance, in Bakersfield, the Senate district followed more closely the lines. We're 8 9 also working with MALDEF in the creation of the inspired 10 lines. Other issues include the separation of the 11 Antelope Valley from Simi Valley and definitely Santa 12 Clarita. Those are issues that are very important. 13 Those communities' voices would be drowned out. 14 Another issue would be in -- of placing valley 15 counties -- valley communities with the mountainous 16 areas. That, again, is an issue that is of great concern 17 to the Delores Huerta Foundation and MALDEF. There's --18 most of the growth in the Central Valley has been due to 19 the increase in the Latino community. And I believe by, 20 again, creating these fantasy VRAs, fantasy communities 21 of interest from people that do not recognize what's 22 happening here has been an issue. 2.3 Evidence of our work for the past nine months is 24 looking at the -- just Google board of supervisors in the 25 Central Valley, Kern, Fresno, Tulare, and you'll see the



1	great work that the Delores Huerta Foundation has been
2	doing at promoting local control by local people that
3	understand.
4	So again, thank you for the opportunity to present,
5	but we are strongly opposed to many of the lines that are
6	being drawn in the Central Valley because they
7	disenfranchise the community at the expense of at the
8	expense of the growth that we are bringing to this area.
9	Thank you, Commissioners, and have a great day.
10	And you will be getting visit DHF, and we have
11	lines that you can
12	MR. MANOFF: Twenty seconds.
13	MR. GARCIA: review. So again, we're working
14	closely with MALDEF on those lines, and you'll be hearing
15	more about that. Thank you very much.
16	CHAIR TAYLOR: Thank you.
17	PUBLIC COMMENT MODERATOR: And right now we will
18	have unique ID 030. And then up next after that will be
19	006.
20	030, I'll be promoting you now. 030, you can now
21	enable your audio and video in the lower left corner of
22	your screen. And if you'll please remind the mapper of
23	what district plan and region you would like to address,
24	the floor is yours.
25	MS. OLIVA: Thank you very much, commission. Hola.



1	Hello from Fresno, California. I'm Lourdes Oliva, and I
2	will speak on the Senate draft maps for the Central
3	Valley, California.
4	Thank you, commission and California for We Draw the
5	Lines. As I am here again as I was yesterday for the
6	assembly district maps. I'm back to support and to
7	promote this commission to strive for the Central Valley
8	to get its needs met, as far as the need to have equal
9	population and making sure that Latino VRAs are effective
10	and strong.
11	As a Latina of Guatemalan and Columbian parents, who
12	grew up with the power of the Chicanos, Mexicanos, and
13	Californianos, I want to see the Central Valley maps to
14	give us empowerment because (Spanish spoken). I'm very
15	concerned that the Senate maps in our region do not
16	create effective Latino Voting Rights Act districts. You
17	seem to be hitting the Latino CVAP, but what you must
18	understand is these are not effective seats that empower
19	the Latino community to elect candidates of their choice.
20	Additionally, you are displacing and misplacing many
21	Latino communities in the Central Valley from Merced,
22	Fresno, to Bakersfield. Your November 2nd versions were
23	a much stronger map.
24	As Latinos, we need to be united, and we need to
25	also be recognized for the power we bring to the table,



1 as we have been the essential workers. We have been 2 those ones that are moving the communities and moving our school districts and moving, more than anything, the 3 4 American Dream. 5 As I said, I'm very concerned. You seem to know additionally, that you're displacing and misplacing the 6 7 Latino communities from the Central Valley. As it stands today, with your official drafts, you have displaced 8 9 Merced County, putting it into a big mountain district in 10 the ECA draft. This is a big problem because Merced is a 11 Central Valley county, and our farm worker communities in 12 Merced, Livingston, and Los Banos deserve to have their 13 voices uplifted in the Central Valley district, not a 14 district with Inyo, Mono, Calaveras, and Mariposa. 15 In Fresno you have removed --16 MR. MANOFF: Thirty seconds. 17 MS. OLIVA: -- a lot of the City of Fresno and south 18 side of Fresno from the South Valley seat. Your Kings 19 Kern draft should include more of Fresno County and parts 20 of the City of Fresno. There's a big historic connection 21 between us, and we want you to look at those because we -22 2.3 MR. MANOFF: Fifteen. 24 MS. OLIVA: -- are a community of interest. 25 Thank you very much for your work, and (Spanish



```
50
 1
    spoken).
 2
         CHAIR TAYLOR:
                        Thank you.
 3
         PUBLIC COMMENT MODERATOR: And right now we will
    have unique ID 006. And up next after that will be
 4
    unique ID 025.
 5
         006, I'll be promoting you now. 006, you can now
 6
 7
    enable your audio and video in the lower left corner of
    your screen. And if you'll please remind the mapper of
 8
 9
    what district plan and region you'd like to address, the
10
    floor is yours.
11
         MS. REYNOLDS:
                       Hi.
                            My name is Kasey Reynolds, and
12
    I'm the vice-mayor of the City of Chico, and I'd like to
13
    address the Northern California map -- North Coast.
14
         My compliments to the commission on the draft Senate
    congressional maps. I think you are headed in the right
15
16
    direction overall, but I feel like the draft assembly
17
    maps of northern California really need some work.
18
         For starters, Butte County has been taken out of the
19
    Northern Central Valley assembly district, and instead
20
    drawn into the far North Coast portion of the state.
21
         Butte County is a rural farming county.
                                                   It belongs
22
    with other rural farming counties like Tehama, Sutter,
2.3
    and Butte Counties. It does not make sense to tie Butte
24
    County into the mountain assembly district from the far
25
           I would recommend drawing mountain assembly
    north.
```



1district that consists of Siskiyou, Shasta, Modoc,2Lassen, Plumas, and Nevada County. This would keep all3of the mountain counties together in one district.4To create valley ag district, I would recommend5combining Tehama, Butte, Yuba, Sutter, Glenn, and Colusa6Counties. All six of these counties are very flat7counties, where agriculture is the primary economy8driver of economy.9I know my board of supervisors in Butte County have10sent a letter requesting the same, that they should be11tied together in rural ag communities. Tehama, Glenn,12and Colusa are connected through the interstate, I-5.13And Butte, Yuba, and Sutter are all connected along14Highway 99 and the Highway 70 corridor.15I don't understand why the commission would want to16connect rural Yuba Sutter district with Sacramento urban17areas like Granite Bay and mountain areas like Nevada18City. These areas have completely different economies,19lifestyles. The mountains should have their own20district, and suburban Sacramento should have their own21district. And rural farming counties in the valley22should have their own assembly district as well.23I hope you'll consider making these common-sense24thanges before any maps are finalized. And I sincerely25thank you all for all your hard work on all these maps.		
3of the mountain counties together in one district.4To create valley ag district, I would recommend5combining Tehama, Butte, Yuba, Sutter, Glenn, and Colusa6Counties. All six of these counties are very flat7counties, where agriculture is the primary economy8driver of economy.9I know my board of supervisors in Butte County have10sent a letter requesting the same, that they should be11tied together in rural ag communities. Tehama, Glenn,12and Colusa are connected through the interstate, I-5.13And Butte, Yuba, and Sutter are all connected along14Highway 99 and the Highway 70 corridor.15I don't understand why the commission would want to16connect rural Yuba Sutter district with Sacramento urban17areas like Granite Bay and mountain areas like Nevada18City. These areas have completely different economies,19lifestyles. The mountains should have their own20district. And rural farming counties in the valley22should have their own assembly district as well.23I hope you'll consider making these common-sense24changes before any maps are finalized. And I sincerely	1	district that consists of Siskiyou, Shasta, Modoc,
4To create valley ag district, I would recommend5combining Tehama, Butte, Yuba, Sutter, Glenn, and Colusa6Counties. All six of these counties are very flat7counties, where agriculture is the primary economy8driver of economy.9I know my board of supervisors in Butte County have10sent a letter requesting the same, that they should be11tied together in rural ag communities. Tehama, Glenn,12and Colusa are connected through the interstate, I-5.13And Butte, Yuba, and Sutter are all connected along14Highway 99 and the Highway 70 corridor.15I don't understand why the commission would want to16connect rural Yuba Sutter district with Sacramento urban17areas like Granite Bay and mountain areas like Nevada18City. These areas have completely different economies,19lifestyles. The mountains should have their own21district. And rural farming counties in the valley22should have their own assembly district as well.23I hope you'll consider making these common-sense24changes before any maps are finalized. And I sincerely	2	Lassen, Plumas, and Nevada County. This would keep all
<ul> <li>combining Tehama, Butte, Yuba, Sutter, Glenn, and Colusa</li> <li>Counties. All six of these counties are very flat</li> <li>counties, where agriculture is the primary economy</li> <li>driver of economy.</li> <li>I know my board of supervisors in Butte County have</li> <li>sent a letter requesting the same, that they should be</li> <li>tied together in rural ag communities. Tehama, Glenn,</li> <li>and Colusa are connected through the interstate, I-5.</li> <li>And Butte, Yuba, and Sutter are all connected along</li> <li>Highway 99 and the Highway 70 corridor.</li> <li>I don't understand why the commission would want to</li> <li>connect rural Yuba Sutter district with Sacramento urban</li> <li>areas like Granite Bay and mountain areas like Nevada</li> <li>City. These areas have completely different economies,</li> <li>lifestyles. The mountains should have their own</li> <li>district. And rural farming counties in the valley</li> <li>should have their own assembly district as well.</li> <li>I hope you'll consider making these common-sense</li> <li>changes before any maps are finalized. And I sincerely</li> </ul>	3	of the mountain counties together in one district.
<ul> <li>6 Counties. All six of these counties are very flat</li> <li>7 counties, where agriculture is the primary economy</li> <li>8 driver of economy.</li> <li>9 I know my board of supervisors in Butte County have</li> <li>10 sent a letter requesting the same, that they should be</li> <li>11 tied together in rural ag communities. Tehama, Glenn,</li> <li>12 and Colusa are connected through the interstate, I-5.</li> <li>13 And Butte, Yuba, and Sutter are all connected along</li> <li>14 Highway 99 and the Highway 70 corridor.</li> <li>15 I don't understand why the commission would want to</li> <li>16 connect rural Yuba Sutter district with Sacramento urban</li> <li>17 areas like Granite Bay and mountain areas like Nevada</li> <li>18 City. These areas have completely different economies,</li> <li>19 lifestyles. The mountains should have their own</li> <li>20 district. And rural farming counties in the valley</li> <li>22 should have their own assembly district as well.</li> <li>23 I hope you'll consider making these common-sense</li> <li>24 changes before any maps are finalized. And I sincerely</li> </ul>	4	To create valley ag district, I would recommend
<ul> <li>counties, where agriculture is the primary economy</li> <li>driver of economy.</li> <li>I know my board of supervisors in Butte County have</li> <li>sent a letter requesting the same, that they should be</li> <li>tied together in rural ag communities. Tehama, Glenn,</li> <li>and Colusa are connected through the interstate, I-5.</li> <li>And Butte, Yuba, and Sutter are all connected along</li> <li>Highway 99 and the Highway 70 corridor.</li> <li>I don't understand why the commission would want to</li> <li>connect rural Yuba Sutter district with Sacramento urban</li> <li>areas like Granite Bay and mountain areas like Nevada</li> <li>City. These areas have completely different economies,</li> <li>lifestyles. The mountains should have their own</li> <li>district. And rural farming counties in the valley</li> <li>should have their own assembly district as well.</li> <li>I hope you'll consider making these common-sense</li> <li>changes before any maps are finalized. And I sincerely</li> </ul>	5	combining Tehama, Butte, Yuba, Sutter, Glenn, and Colusa
8driver of economy.9I know my board of supervisors in Butte County have10sent a letter requesting the same, that they should be11tied together in rural ag communities. Tehama, Glenn,12and Colusa are connected through the interstate, I-5.13And Butte, Yuba, and Sutter are all connected along14Highway 99 and the Highway 70 corridor.15I don't understand why the commission would want to16connect rural Yuba Sutter district with Sacramento urban17areas like Granite Bay and mountain areas like Nevada18City. These areas have completely different economies,19lifestyles. The mountains should have their own20district, and suburban Sacramento should have their own21district. And rural farming counties in the valley22should have their own assembly district as well.23I hope you'll consider making these common-sense24changes before any maps are finalized. And I sincerely	6	Counties. All six of these counties are very flat
9I know my board of supervisors in Butte County have10sent a letter requesting the same, that they should be11tied together in rural ag communities. Tehama, Glenn,12and Colusa are connected through the interstate, I-5.13And Butte, Yuba, and Sutter are all connected along14Highway 99 and the Highway 70 corridor.15I don't understand why the commission would want to16connect rural Yuba Sutter district with Sacramento urban17areas like Granite Bay and mountain areas like Nevada18City. These areas have completely different economies,19lifestyles. The mountains should have their own20district, and suburban Sacramento should have their own21district. And rural farming counties in the valley22should have their own assembly district as well.23I hope you'll consider making these common-sense24changes before any maps are finalized. And I sincerely	7	counties, where agriculture is the primary economy
<ul> <li>sent a letter requesting the same, that they should be</li> <li>tied together in rural ag communities. Tehama, Glenn,</li> <li>and Colusa are connected through the interstate, I-5.</li> <li>And Butte, Yuba, and Sutter are all connected along</li> <li>Highway 99 and the Highway 70 corridor.</li> <li>I don't understand why the commission would want to</li> <li>connect rural Yuba Sutter district with Sacramento urban</li> <li>areas like Granite Bay and mountain areas like Nevada</li> <li>City. These areas have completely different economies,</li> <li>lifestyles. The mountains should have their own</li> <li>district. And rural farming counties in the valley</li> <li>should have their own assembly district as well.</li> <li>I hope you'll consider making these common-sense</li> <li>changes before any maps are finalized. And I sincerely</li> </ul>	8	driver of economy.
11 tied together in rural ag communities. Tehama, Glenn, 12 and Colusa are connected through the interstate, I-5. 13 And Butte, Yuba, and Sutter are all connected along 14 Highway 99 and the Highway 70 corridor. 15 I don't understand why the commission would want to 16 connect rural Yuba Sutter district with Sacramento urban 17 areas like Granite Bay and mountain areas like Nevada 18 City. These areas have completely different economies, 19 lifestyles. The mountains should have their own 20 district, and suburban Sacramento should have their own 21 district. And rural farming counties in the valley 22 should have their own assembly district as well. 23 I hope you'll consider making these common-sense 24 changes before any maps are finalized. And I sincerely	9	I know my board of supervisors in Butte County have
12 and Colusa are connected through the interstate, I-5. 13 And Butte, Yuba, and Sutter are all connected along 14 Highway 99 and the Highway 70 corridor. 15 I don't understand why the commission would want to 16 connect rural Yuba Sutter district with Sacramento urban 17 areas like Granite Bay and mountain areas like Nevada 18 City. These areas have completely different economies, 19 lifestyles. The mountains should have their own 20 district, and suburban Sacramento should have their own 21 district. And rural farming counties in the valley 22 should have their own assembly district as well. 23 I hope you'll consider making these common-sense 24 changes before any maps are finalized. And I sincerely	10	sent a letter requesting the same, that they should be
<ul> <li>And Butte, Yuba, and Sutter are all connected along</li> <li>Highway 99 and the Highway 70 corridor.</li> <li>I don't understand why the commission would want to</li> <li>connect rural Yuba Sutter district with Sacramento urban</li> <li>areas like Granite Bay and mountain areas like Nevada</li> <li>City. These areas have completely different economies,</li> <li>lifestyles. The mountains should have their own</li> <li>district, and suburban Sacramento should have their own</li> <li>district. And rural farming counties in the valley</li> <li>should have their own assembly district as well.</li> <li>I hope you'll consider making these common-sense</li> <li>changes before any maps are finalized. And I sincerely</li> </ul>	11	tied together in rural ag communities. Tehama, Glenn,
Highway 99 and the Highway 70 corridor. I don't understand why the commission would want to connect rural Yuba Sutter district with Sacramento urban areas like Granite Bay and mountain areas like Nevada City. These areas have completely different economies, lifestyles. The mountains should have their own district, and suburban Sacramento should have their own district. And rural farming counties in the valley should have their own assembly district as well. I hope you'll consider making these common-sense changes before any maps are finalized. And I sincerely	12	and Colusa are connected through the interstate, I-5.
15I don't understand why the commission would want to16connect rural Yuba Sutter district with Sacramento urban17areas like Granite Bay and mountain areas like Nevada18City. These areas have completely different economies,19lifestyles. The mountains should have their own20district, and suburban Sacramento should have their own21district. And rural farming counties in the valley22should have their own assembly district as well.23I hope you'll consider making these common-sense24changes before any maps are finalized. And I sincerely	13	And Butte, Yuba, and Sutter are all connected along
<ul> <li>16 connect rural Yuba Sutter district with Sacramento urban</li> <li>17 areas like Granite Bay and mountain areas like Nevada</li> <li>18 City. These areas have completely different economies,</li> <li>19 lifestyles. The mountains should have their own</li> <li>20 district, and suburban Sacramento should have their own</li> <li>21 district. And rural farming counties in the valley</li> <li>22 should have their own assembly district as well.</li> <li>23 I hope you'll consider making these common-sense</li> <li>24 changes before any maps are finalized. And I sincerely</li> </ul>	14	Highway 99 and the Highway 70 corridor.
<ul> <li>17 areas like Granite Bay and mountain areas like Nevada</li> <li>18 City. These areas have completely different economies,</li> <li>19 lifestyles. The mountains should have their own</li> <li>20 district, and suburban Sacramento should have their own</li> <li>21 district. And rural farming counties in the valley</li> <li>22 should have their own assembly district as well.</li> <li>23 I hope you'll consider making these common-sense</li> <li>24 changes before any maps are finalized. And I sincerely</li> </ul>	15	I don't understand why the commission would want to
18 City. These areas have completely different economies, 19 lifestyles. The mountains should have their own 20 district, and suburban Sacramento should have their own 21 district. And rural farming counties in the valley 22 should have their own assembly district as well. 23 I hope you'll consider making these common-sense 24 changes before any maps are finalized. And I sincerely	16	connect rural Yuba Sutter district with Sacramento urban
19 lifestyles. The mountains should have their own district, and suburban Sacramento should have their own district. And rural farming counties in the valley should have their own assembly district as well. I hope you'll consider making these common-sense changes before any maps are finalized. And I sincerely	17	areas like Granite Bay and mountain areas like Nevada
20 district, and suburban Sacramento should have their own 21 district. And rural farming counties in the valley 22 should have their own assembly district as well. 23 I hope you'll consider making these common-sense 24 changes before any maps are finalized. And I sincerely	18	City. These areas have completely different economies,
21 district. And rural farming counties in the valley 22 should have their own assembly district as well. 23 I hope you'll consider making these common-sense 24 changes before any maps are finalized. And I sincerely	19	lifestyles. The mountains should have their own
22 should have their own assembly district as well. 23 I hope you'll consider making these common-sense 24 changes before any maps are finalized. And I sincerely	20	district, and suburban Sacramento should have their own
I hope you'll consider making these common-sense changes before any maps are finalized. And I sincerely	21	district. And rural farming counties in the valley
24 changes before any maps are finalized. And I sincerely	22	should have their own assembly district as well.
	23	I hope you'll consider making these common-sense
25 thank you all for all your hard work on all these maps.	24	changes before any maps are finalized. And I sincerely
	25	thank you all for all your hard work on all these maps.



1	CHAIR TAYLOR: Thank you. Thank you.
2	PUBLIC COMMENT MODERATOR: And right now we will
3	have unique ID 025. And then up next after that will be
4	unique ID 035.
5	025, I will be promoting you now. 025, you can now
6	enable your audio and video in the lower left corner of
7	your screen. And if you'll please remind the mapper of
8	what district plan and region you'd like to address, the
9	floor is yours.
10	MS. WILLIAMS: Hi. I'm not sure the map I know
11	well, but I'm talking about Solano County. I think it's
12	map Napa Byron. I think.
13	MR. MANOFF: Thank you. Go ahead, please.
14	MS. WILLIAMS: Thank you. My name is K. Patrice
15	Williams. I'm a business owner, founder of BrandGOV and
16	Empower Solano. We've done 140,000 engagements through
17	the pandemic throughout Solano County. I have been in
18	Solano County for 20 years and 11 months.
19	I am calling because I am very pleased with the
20	Senate and the assembly maps, which keep Solano County
21	whole.
22	Actually, I'd love to pause for a minute and just
23	give you all a round of applause for this. It's so
24	important.
25	Even though Solano has nearly half a million people,

Solano often is treated as an afterthought by some of our neighbors, neighboring counties -- neighboring counties are often better at being louder. But you all did a great job at making sure that Solano voices were not lost. By keeping Solano County whole, you ensure that we have a fair chance to be heard.

7 Solano County is increasingly changing. In previous districts, Solano has been split with Sacramento and 8 9 other parts tied to the bay area. But due to more bay 10 area transplants coming to our county in search of 11 affordable housing, the entire county of Solano County is 12 increasingly becoming the greater bay area. It wasn't a 13 mistake that you all included Solano County in outreach 14 zone C with other bay area counties. Please continue to 15 respect the needs and the community interest of Solano 16 County as you move forward toward drawing those final 17 maps. Thank you so much.

18 CHAIR TAYLOR: Thank you.

19 PUBLIC COMMENT MODERATOR: Right now we will have 20 035. And then up next after that will be 007.

035, I'll be promoting you now. 035, you can now enable your audio and video in the lower left corner of your screen. And if you'll please remind the mapper of what district plan and region you would like to address, the floor is yours.



1	MS. NEES: Good afternoon, Commissioners. Thank you
2	so much for your time. If you could put your attention
3	to the City of San Diego, the central part of the City of
4	San Diego.
5	My name's Mary Nees (ph.). I'm a resident of the
6	Greater City Heights area in the City of San Diego. I
7	will be discussing assembly, Senate, and congressional
8	maps that split City Heights as well as southeast San
9	Diego. And I'm suggesting that the black hub maps be
10	referred to to keep our central San Diego COIs together
11	and not have our voices diluted, ignored, or face
12	intimidations by links to either East County cities
13	East County of San Diego, cities that have extremely
14	negative or painful links to our communities, nor to
15	coastal or downtown San Diego.
16	Pairing City Heights or even portions of it with the
17	City of Santee will result in voter intimidation and a
18	dilution of our voice.
19	Perhaps you may have heard of armed anti-Black Lives
20	Matter protests in Santee in the summer of 2020 and
21	Santee grocery stores in which anti-BLM residents flouted
22	their ideas.
23	I live just east of City Heights at 59th Street and
24	El Cajon Boulevard, and my COI is definitely not aligned
25	with Santee, nor with coastal San Diego.

www.escribers.net | 800-257-0885

1	Additionally, pairing southeast San Diego or even a
2	portion of it with Coronado will also result in the
3	voices of COI, particularly in the Latinx community,
4	being drowned out, intimidated, and misrepresented as the
5	Coronado High School boosters did by throwing tortillas
6	at an opposing Latinx team a few months ago.
7	Santee, as well as affluent downtown San Diego and
8	coastal neighborhoods, don't represent the interest and
9	priorities lifted up by residents of City Heights and
10	southeast San Diego. We urge you to prioritize our COI
11	testimony this past summer and revise maps so that our
12	communities can stay together.
13	At this time, we strongly request more time and
14	concentration on our far southern region of the state.
15	It needs your fair share of time and consideration. We
16	know you started out in Northern California at the
17	meetings and spend a little bit more time on our southern
18	area.
19	Black communities in San Diego have continued to be
20	split and paired with dissimilar areas. Especially
21	MR. MANOFF: Thirty seconds.
22	MS. NEES: for Santee in the assembly maps. Keep
23	City Heights and southeast San Diego COIs whole.
24	Thank you so much for your time. We showed up and
25	let you know this summer what COIs we want together.



1	Please show us that you listen and redirect your
2	demographers to keep
3	MR. MANOFF: Fifteen.
4	MS. NEES: City Heights and southeast San Diego
5	whole. Thank you so much for this huge task you've
6	embarked on and for reviewing our COI testimony,
7	reenforce this week, and make the needed map revision.
8	We really do appreciate it. Thank you again.
9	CHAIR TAYLOR: Thank you.
10	PUBLIC COMMENT MODERATOR: And right now we will
11	have unique ID 007. And then up next after that will be
12	008.
13	007, I'll be promoting you now.
14	MS. RODRIQUEZ: Hello. I'll be speaking today on
15	San Fernando SDSCSFB.
16	My name is Soila Rodriguez, and I've been a resident
17	of San Fernando Valley ever since I came to the U.S. at
18	the age of eight. As an immigrant, I am proud to call
19	the San Fernando Valley my home. I'm also a CHIRLA
20	member, and today I will be speaking about the Senate
21	draft map SCSFV. I want to express my gratitude to the
22	commission and the staff for creating opportunities for
23	public engagement for our residents in California.
24	The cities of Van Nuys, Pacoima, and Panorama City
25	are amongst the highest numbers of COVID areas COVID



1	cases. The lack of COVID testing and vaccine clinics
2	affected my community, and because they could not miss a
3	day of work, many were unable to secure vaccines earlier.
4	Last year in December, we lost our organizing
5	director, Antonio Bernabe, due to COVID. He lived and
6	died as an undocumented person in this country,
7	dedicating his life to organizing immigrant communities
8	across the valley for over 20 years. He helped thousands
9	of immigrants in Pacoima, Van Nuys, Panorama City, and
10	Canoga Park through Know Your Rights trainings, advocacy,
11	and leadership workshops.
12	Antonio supported and organized the Jornaleros in
13	San Fernando Valley, a population that is usually
14	forgotten and not taken into consideration in local
15	resources.
16	Now that he is gone, his leaders are carrying on the
17	lucha, but they need local leaders in the Senate who can
18	continue to empower and help the communities in the
19	valley. We need legislatures that will ensure our
20	communities have access to vaccines and COVID-19 economic
21	relief.
22	In San Fernando Valley, the commission has drawn an
23	SDSCFV draft. We appreciate the commission for keeping
24	immigrant communities and Latinx communities of East San
25	Fernando Valley together. As a community member, I would

ecribers

1	like to take this opportunity to ask the commission to
2	strengthen the East San Fernando Valley Senate district
3	by drawing west of the 405 to the cities of North Hills,
4	Winnetka, Canoga Park, and taking out the region of Santa
5	Clarita. This will allow the commission to achieve a 50
6	percent Latino CVAP district that is representative of
7	the 1.8 million San Fernando residents, of which 40
8	percent are Latinos, many of them being immigrants.
9	MR. MANOFF: Thirty seconds.
10	MS. RODRIQUEZ: I thank you for receiving my input
11	and for creating these maps.
12	CHAIR TAYLOR: Thank you.
13	PUBLIC COMMENT MODERATOR: And right now we will
14	have unique ID 008. And then up next after that will be
15	031.
16	008, as you have chosen to call in this evening, if
17	you will please follow the prompts to unmute by pressing
18	star 6. And one more time, unique ID 008. The last four
19	of your phone would have been it's cut off for me.
20	Unique ID 008, if you will please follow the prompts
21	to unmute by pressing star 6. The last four of your
22	phone would have been 9586, and your unique ID is 008.
23	You may be having some type of connectivity issue at
24	the moment. I will come back to you.
25	Right now we'll be going to 031, and then up next



1 after that will be 002.

2	031, I will be promoting you now. There we go.
3	031, you can now enable your audio and video in the lower
4	left corner of your screen. If you'll please remind the
5	mapper of what district plan and region you'd like to
6	address, the floor is yours.
7	MR. GOMEZ: Thank you. My name is Steve Gomez. I'm
8	a retired educator of and was in education for 45
9	years, and I'll be talking about Merced County and the
10	my comments will be about the Senate district but also
11	applied to Merced County in general.
12	I'm a resident of Merced County for the last 71
13	years. I was born there, worked there, and all my career
14	was in Merced County.
15	The last six years, I was a Merced County
16	superintendent of schools, and so one of the things that
17	stands out right away from an educational point of view
18	is that we are in of course, we are home to the newest
19	University of California and on the threshold of
20	developing a school of medicine that is going to bring
21	highly needed people to the to our area in what I
22	have what has been termed as a health care desert.
23	And so I think that we need to have someone who
24	we need to have representation in Merced County that is
25	going to continue to promote that. Our legislators have

escribers

www.escribers.net | 800-257-0885

59

	60
1	brought it this far, and we hope to have people who will
2	continue to do that and not have diversified interests
3	other interests.
4	One of the things that has not been talked about is
5	water, and water is probably the most essential thing
6	facing California right now. And we particularly in
7	the San Joaquin Valley.
8	We see that it looks like the county is going to be
9	cut is proposed to be cut north and south and goes all
10	the way to Fresno. Fresno does not have the same
11	concerns as we do about water, or shares the same
12	interests necessarily. In fact, they've been litigating
13	for our water for some time.
14	I think as you look at the demographics and I
15	realize those districts have to be some demographics, but
16	if you can also take a look at the concerns that we have
17	about continuing to keep our water and be able to use it.
18	And I would suggest that you would look like look
19	at having
20	MR. MANOFF: Thirty seconds.
21	MR. GOMEZ: (indiscernible) Stockton and San
22	Joaquin County. The northern have the four areas. The
23	northern San Joaquin County like Merced and Stanislaus
24	and in Fresno and the southern San Joaquin, like
25	Bakersfield. If we can keep the districts



1	MR. MANOFF: Fifteen seconds.
2	MR. GOMEZ: within mostly within the counties,
3	all that's all of our legislative districts, not just
4	the Senate, I think that the area will be better served.
5	I want to thank the commission for this opportunity
6	to speak, and I know it's a very difficult job. And I
7	hope that
8	CHAIR TAYLOR: Thank you.
9	PUBLIC COMMENT MODERATOR: And right now we will
10	have unique ID 002. And then up next after that will be
11	021.
12	002, I'll be promoting you now. 002, you can now
13	enable your audio and video in the lower left corner of
14	your screen. If you'll please remind the mapper of what
15	district plan and region you'd like to address, the floor
16	is yours.
17	MS. JIMENEZ: Good afternoon. My name is Adria
18	Jimenez, and I am the city clerk for the City of Buena
19	Park, and I'm calling on behalf of the city council.
20	First, we'd like to thank the commission for your
21	efforts to redraw California's boundaries. We understand
22	that this is not an easy task at hand, and we appreciate
23	all your work.
24	Buena Park has a longstanding relationship and
25	partnerships with its neighboring North Orange County



61

cities, and we'd like to ask the commission to continue
 those relationships by reconsidering map SDS88. We have
 partnerships with the cities of Anaheim, Brea, Cypress,
 Fullerton, La Habra, La Palma, Placentia, and Yorba
 Linda.

The city is proud to be a diverse community that 6 7 includes the largest Asian American Korean population located in northern Buena Park. This demographic also 8 9 extends into the City of Fullerton. Korean Americans 10 living in these areas share many of the same resources 11 and belong to groups and organizations, such as the 12 Korean American Public Action Committee. The Korean 13 American Public Action Committee focuses on assisting the 14 communities of north -- of American -- Korean Americans 15 and assisted during the COVID-19 pandemic.

In addition, Buena Park also has very strong ties and relationships and partnerships surrounding the North Orange County communities, and this includes partnering with these communities to provide for two navigation homeless shelters in the areas, one located in Buena Park and one in Placentia. Buena Park also shares many educational

23 commonalities with its surrounding North Orange County 24 cities. And Buena Park's namesake high school, Buena 25 Park High School, is part of the Fullerton Joint Union



1 High School District.

2	North Orange County also was instrumental in
3	assisting and creating the Buena Park Police Department,
4	the North Orange County Task Force, Public Safety Task
5	Force. This joint partnerships with the cities of
6	Anaheim, Brea, Buena Park, Cypress, Fullerton, La Habra,
7	La Palma, Orange, and Placentia, and Yorba Linda has made
8	strides towards ending homelessness through shared
9	responsibilities. They provide innovative mentoring
10	services to youth and families in the community and
11	reinvent the lives of formerly incarcerated students by
12	providing housing, higher education, and career
13	placements.
14	Furthermore, the North Orange County cities support
15	like-minded businesses, both small and large, as part of
16	the North Orange County Chamber of Commerce. The
17	regional chamber of commerce supports businesses within
18	the cities of Buena Park, Fullerton, La Palma, and
19	Stanton. The success of these businesses and the
20	regional economy is crucial to the sustainability and
21	success of the North Orange County communities it
22	represents.
23	Separating Buena Park from these cities dilutes the
24	business relationships, networking, and communities that
25	strains the fiscal health of Buena Park and the other

1	member cities.
2	Buena Park has many shared
3	MR. MANOFF: Thirty seconds.
4	MS. JIMENEZ: communities of interest with its
5	North Orange County partnerships, including the cities of
6	Anaheim, Brea, Cypress, Fullerton, La Habra, La Palma,
7	Placentia, and Yorba Linda. The Buena Park city council
8	believes that redistricting Buena Park into a different
9	Senate district will be detrimental to
10	MR. MANOFF: Fifteen.
11	MS. JIMENEZ: Buena Park as it has more community
12	ties and shared community goals with these North Orange
13	County counterparts than other cities within the central
14	Orange County area. The city council would like you to
15	reconsider your Senate district mapping model and
16	redistrict Buena Park to be included with its established
17	shared communities
18	CHAIR TAYLOR: Thank you.
19	PUBLIC COMMENT MODERATOR: And right now we will
20	have 021. And then up next after that will be 014.
21	021, I'll be promoting you now. 021, you can now
22	enable your audio and video in the lower left corner of
23	your screen. If you'll please remind the mapper of what
24	district plan and region you'd like to address, the floor
25	is yours.

1	MR. PAYNE: Hi there. Thank you, Katy. This is
2	Jeremy Payne calling with Equality California.
3	Today I'm not calling about any big structural
4	changes or recommendations. I'm just calling to express
5	my deep appreciation for Senate district Korcahone (ph.)
6	in San Diego. Again, I just want to express my deep
7	appreciation for the work you've done to reunify our
8	LGBTQ+ community in San Diego at the Senate level.
9	In the early visualizations the Senate
10	visualizations for San Diego, the LGBTQ Plus community
11	was split right in half through Hillcrest. But in the
12	Senate draft map Korcahone district, our community was
13	reunified, connecting downtown to LGBTQ Plus communities
14	in Balboa Park, Hillcrest, North Park, and South Park, as
15	well as connecting us to immigrant and refugee
16	communities in City Heights, which also include the
17	historic lesbian community of Azalea Garden, which I
18	mentioned yesterday. It also connects us to our Black,
19	indigenous, and POC communities in La Mesa and Lemon
20	Grove.
21	We share similar values and concerns and have long
22	worked together to elect candidates of choice who will
23	champion our intersexual civil rights interest.
24	And it's also important to note that Korcahone
25	rightfully does not include Santee, which is not racially



1	diverse and does not share our values of racial equity
2	and social justice.
3	So again, I just want to say thank you so much for
4	unifying our community at the Senate level. We hope to
5	see a similar unification of our LGBTQ Plus community in
6	San Diego at the congressional level, so we may be
7	unified with our immigrant, refugee, and BIPOC
8	communities in San Diego.
9	So thank you so much. And I hope you have a great
10	rest of your evening.
11	CHAIR TAYLOR: Thank you.
12	PUBLIC COMMENT MODERATOR: And right now we will
13	have 018. And up next after that will be 024.
14	018, I'll be promoting you now. 018, you can now
15	enable your audio and video in the lower left corner of
16	your screen. If you'll please remind the mapper of what
17	district plan and region you would like to address, the
18	floor is yours.
19	MR. ELLIOTT: Good afternoon. I'm Doug Elliott from
20	Irvine, commenting on IOC Orange County district and also
21	the NOC post district.
22	We've been fortunate in Irvine for the past ten
23	years to see our community develop greatly and become
24	more diverse. During this time, Asian Americans have
25	become a plurality in a very diverse population. Now for

66

1	the first time, Irvine has an Asian American senator.
2	Unfortunately, the draft map threatens to reverse
3	that progress by splitting the city along the 405
4	freeway. This would have the effect of cracking and
5	substantially diluting Irvine's Asian American vote.
6	Most of the other communities in the two proposed
7	districts are less diverse than Irvine and lack the large
8	Asian American populations we have.
9	Additionally, the draft map would separate UC Irvine
10	from two-thirds of the city. UCI is not only Irvine's
11	largest employer, it's also the intellectual and cultural
12	heart and soul of our city. As a cutting-edge research
13	institution, UCI has attracted a number of major
14	businesses to the community, many of which would be in a
15	separate district from the university.
16	Our current state senator and member of congress,
17	not coincidentally, both come from the UCI faculty and
18	represent all of Irvine.
19	And like most Irvine residents, I live north of the
20	405, but have ties to the part of the city to the south.
21	I have zero ties with the North Orange County communities
22	like Yorba Linda and Brea. I rarely have occasion to
23	even go there.
24	We Irvine residents have no community of interest
25	with those distant cities and would be much better served



67

1	in a single district that includes all of us. For these
2	reasons, I urge you to adjust the boundaries on the draft
3	map so Irvine will be undivided
4	MR. MANOFF: Thirty seconds.
5	MR. ELLIOTT: within a single district.
6	I was unable to speak at the hearing on the
7	congressional district map, but much of what I've said
8	today applies equally to that, except the boundary in
9	that case is the 5 freeway instead
10	MR. MANOFF: Fifteen seconds.
11	MR. ELLIOTT: of the 450. But basically, the
12	points are the same. We'd like to remain as one district
13	in both cases. Thank you.
14	CHAIR TAYLOR: Thank you. And, Katy, I think this
15	is going to be our last caller prior to break.
16	PUBLIC COMMENT MODERATOR: Yes, Chair.
17	Right now we will have 024. I'll be promoting you
18	now. 024, you can now enable your audio and video in the
19	lower left corner of your screen. And if you'll please
20	remind the mapper of what district plan and region you
21	would like to address, the floor is yours.
22	UNIDENTIFIED SPEAKER: Thank you, Katy. And good
23	evening (audio interference)
24	MR. MANOFF: 024, your audio is cutting
25	UNIDENTIFIED SPEAKER: because



1 MR. MANOFF: -- out there. 2 UNIDENTIFIED SPEAKER: -- it unites the two (audio interference) --3 4 MR. MANOFF: 024, can you --5 UNIDENTIFIED SPEAKER: -- (audio interference) --MR. MANOFF: -- hear me? 024, can you hear me? 6 7 024, can you hear me? UNIDENTIFIED SPEAKER: Hello. 8 9 MR. MANOFF: Hey, we're having some trouble with 10 your audio. It sounds like it's cutting out there. 11 UNIDENTIFIED SPEAKER: Hello. MR. MANOFF: Hello. 024, we're going to ask if you 12 13 could try dialing in, and we'll come back to you. 14 CHAIR TAYLOR: Thank you, Kristian. 15 Katy, can you take one more? 16 PUBLIC COMMENT MODERATOR: I believe so, yes. 17 Uh, 034, if you will please follow -- or I will be 18 promoting you now. 034, you can now enable your audio 19 and video, and if you'll please remind the mapper, the 20 floor is yours. 21 UNIDENTIFIED SPEAKER: Yes. Hi. I'm calling about 22 Santa Clarita, ADSCD, and I'm calling regarding the draft 23 map showing Santa Clarita merged with San Fernando Valley 24 and is no longer with Simi Valley. 25 This would be very disastrous for us, and Santa

69



1	Clarita needs to stay with Simi Valley for these reasons.
2	Santa Clarita is powered by Southern California Edison.
3	We have our own water system. Santa Clarita and Simi
4	Valley rely on the public safety power shutoff, the PSPS,
5	to prevent wild fires. Since both cities experience high
6	wind, we heavily rely on the PSPS to prevent for
7	wildfires.
8	Each year both our cities face multiple threats of
9	fires. It is for the safety of our communities to have
10	representation a representative that understands our
11	PSPS. The Los Angeles San Fernando Valley is reg
12	utilities are the Los Angeles Department of Water and
13	Power, and they are a municipal with different rules and
14	regulations governed by the water and power commissioners
15	and the city council.
16	Southern California Edison is under the PUC, Public
17	Utilities Commission. Both operate differently, and
18	therefore, with the threats of high wind and fire, trying
19	to regulate the PSPS with two completely different
20	utility companies would put all of our communities at
21	risk.
22	In addition, with Santa Clarita Valley serviced by
23	the Sheriff's Department and Fire. San Fernando is
24	serviced by the Los Angeles Department Los Angeles
25	Police Department and Fire.

1	We're two completely different cities. City of
2	San Fernando belongs to the City of Los Angeles with
3	almost a population of four million, where Santa Clarita
4	has a population of almost 220,000. The City of Los
5	Angeles has a budget of almost I'm sorry. Our current
6	budget is 248.3 million, and we are much smaller. And we
7	just want to be represented correct represented
8	MR. MANOFF: Thirty seconds.
9	UNIDENTIFIED SPEAKER: so in addition, San
10	Fernando would better remain with its own sister cities
11	of communities of Van Nuys, Pacoima, Arleta, Panorama
12	City. And it's just better for them to remain with the
13	City of Los Angeles since they are independent. They
14	have their own
15	MR. MANOFF: Fifteen seconds.
16	UNIDENTIFIED SPEAKER: ordinances and codes and
17	regulations and completely function on their own. Please
18	keep Santa Clarita Valley with Simi Valley. Thank you so
19	much.
20	CHAIR TAYLOR: Thank you. And at this time, we'll
21	be taking a 15-minute break. If you're calling with an
22	appointment, please do not hang up, as you will lose your
23	place in line. So everyone, stretch out, take a minute,
24	come back in 15 minutes a short 15 minutes. We'll see
25	you back at 4:45. Thank you.



	72
1	(Whereupon, a recess was held from 4:31 p.m.
2	until 4:45 p.m.)
3	CHAIR TAYLOR: Thank you. And welcome back to
4	today's public feedback session regarding our Senate
5	maps.
6	Prior to starting session 2, could I please have the
7	Spanish interpreter provide our LanguageLine number where
8	the public can listen to today's meeting in Spanish.
9	INTERPRETER: Yes, most certainly. And just to
10	clarify, did you want the full call instructions?
11	CHAIR TAYLOR: No. The instructions so people can
12	listen to today's meeting in Spanish.
13	INTERPRETER: Perfect. Okay.
14	CHAIR TAYLOR: Thank you.
15	INTERPRETER: Give me one second. Absolutely, no
16	problem. (Spanish spoken). Thank you.
17	CHAIR TAYLOR: Gracias. Thank you.
18	All righty, Katy. Now back to you.
19	PUBLIC COMMENT MODERATOR: Thank you so much, Chair.
20	Welcome to the draft map feedback session. If you
21	have not done so already and if your unique ID ends from
22	001 through 077, please use the raise-hand button at the
23	bottom of your screen. You will be identified by your
24	assigned unique ID number received with your invite for
25	this session.

1	When it is your turn to speak, I will promote you to
2	have the ability to enable your own audio and/or video in
3	the lower left corner of your screen. Public input time
4	limit is two minutes and thirty seconds. You will
5	receive a verbal warning at thirty seconds remaining and
6	fifteen seconds remaining in your speaking time. There
7	will also be an active timer on the screen for your
8	convenience. When you start your input, please identify
9	which district map and region you will be providing input
10	on.
11	And one more time, please use the raise-hand button
12	at the bottom of your screen to enter the comment queue
13	line indicating you are present and ready to comment if
14	your unique ID ends in 001 through 077.
15	And right now we will begin with 014. And then up
16	next after that will be 00 I apologize 014. And
17	then up next after that will be 061.
18	014, I will be promoting you now. 014, you can now
19	enable your audio and video in the lower left corner of
20	your screen. If you will please remind the mapper of
21	what district plan and region you would like to address,
22	the floor is yours.
23	MR. VERDUZCO: Good afternoon. Let me
24	PUBLIC COMMENT MODERATOR: 014, it appears you are
25	in the meeting twice, possibly on two devices, and that

<pre>1 would have caused that reverberation. If you could 2 disconnect your other device, it may make it so that you 3 can provide your comment without that happening. 4 You can go ahead and unmute yourself once that is 5 complete. 6 MR. VERDUZCO: Can you hear me now? 7 PUBLIC COMMENT MODERATOR: We sure can.</pre>	
<pre>3 can provide your comment without that happening. 4 You can go ahead and unmute yourself once that is 5 complete. 6 MR. VERDUZCO: Can you hear me now?</pre>	
<ul> <li>4 You can go ahead and unmute yourself once that is</li> <li>5 complete.</li> <li>6 MR. VERDUZCO: Can you hear me now?</li> </ul>	
5 complete. 6 MR. VERDUZCO: Can you hear me now?	
6 MR. VERDUZCO: Can you hear me now?	
7 PUBLIC COMMENT MODERATOR: We sure can.	
8 MR. VERDUZCO: Sorry about that.	
9 PUBLIC COMMENT MODERATOR: It's okay.	
10 MR. VERDUZCO: My other laptop crashed, so it's	
11 technical issues.	
12 All right. Good afternoon. My name is Jose	
13 Verduzco, resident of Tulare County, in particular	
14 Ivanhoe, California. The map I'm referring to is the	
15 Fresno Kern one.	
16 I was recently a member of the Tulare County	
17 Redistricting Commission and have some insight at the	
18 local level, which I'd like to share, in particular with	
19 the Fresno Kern map and the communities of Ivanhoe and	
20 Woodlake in northeastern Tulare County.	
21 Small Latino communities, like Ivanhoe, are not	
22 being properly respected in the commission's draft Senate	Ģ
23 maps. One thing I learned during my time as a county	
24 redistricting commissioner is the importance of creating	
25 effective Latino districts that enable the Latino	



community to elect candidates of their choice, also
 respecting their communities of interest.

3	The Kings Kern the Kings and Kern Senate draft
4	map leaves out small Tulare County communities, such as
5	Ivanhoe and Woodlake, and places them in the Fresno Kern
6	map, two places I know like the back of my hand. I
7	encourage you to put these small Tulare County towns in
8	the Kings Kern Senate district map. Ivanhoe and Woodlake
9	are in the same county supervisor's seat as Dinuba and
10	Orosi. And I feel they should be in the same state
11	Senate district as well. It makes sense on multiple
12	fronts.
13	One thing I learned during my time as a commissioner
14	is people in those areas share a lot of common interests.
15	They're rural farm worker communities. They work in
16	packing houses, in the fields, picking our fruits and
17	vegetables. They shop together. They do business
18	together. So placing them in a district that encompasses
19	West Bakersfield and communities like Clovis and North
20	Fresno is not necessarily a good idea and in their best
21	interest.
22	Lastly, I would like to ask the commission to
23	establish effective Latino VRA districts throughout the
24	entire Central Valley. Thank you for your time and have
25	a nice night.

75

ecribers

1	CHAIR TAYLOR: Thank you.
2	PUBLIC COMMENT MODERATOR: And right now we will
3	have 061. And then up next after that will be 039.
4	061, I'll be promoting you now. 061, you can now
5	enable your audio and video in the lower left corner of
6	your screen. If you'll please remind the mapper of what
7	district plan and region you'd like to address, the floor
8	is yours.
9	DR. VAZQUEZ: Find my notes here. Good afternoon.
10	I'll be talking about the Central Valley, so Tulare,
11	Fresno, Kern, Central Valley.
12	My name is Dr. Lucia Vazquez. I'm from Tulare
13	County. My concerns are the Kerns Kern (sic) draft, the
14	Fresno County Kern drafts, the Senate maps, and the
15	Central Valley.
16	So the first thing I would ask again that the
17	commission make rural areas a priority. The cities have
18	city councils to take care of them. The counties have
19	county supervisors to take care of them. But what if
20	they don't have effective leadership? What if things
21	aren't working out? Then those little rural counties
22	don't have anybody to (audio interference) them. And
23	that's why it's so important that the commission does due
24	diligence to make sure that they're making rural
25	counties, rural towns, and areas their priority. This is



1 the idea behind the VRA to make sure that everyone has a 2 voice.

3	The rural counties also have the problem of having
4	freeways going right through them. So when you do try to
5	make wonderful, beautiful lines, please make sure that
6	you're getting both sides of those freeways when there's
7	a small town in the way and that they be able to do that.
8	The other thing is we must not only have VRA
9	districts but strong VRA districts so that we will have
10	effective get effective leadership and be able to
11	empower those communities.
12	When in doubt, you know, go to the MALDEF maps, go
13	to the equity coalitions that were helped supported by
14	the Delores Huerta Foundation. These were collaborative
15	maps that were put together by community members that
16	live in those communities. So they've done the work for
17	you. You know, I really appreciate all the work that's
18	been put in.
19	Again, I want to address, as Mr. Commissioner
20	Verduzco did, the Kings Kern draft leaves out Ivanhoe and
21	Woodlake. These are overwhelming Latino communities that
22	really need to go back into the Kings Kern district and
23	not into the Fresno Kern district.
24	I have one more ask and to please in your ending
25	recommendations to as a commission and as each individual



e cribers

1	commissioner that you can promote this third-party
2	commissioners. These third-party commissions for our
3	cities, for our counties so that we can stop the
4	gerrymandering. There are so many counties and so many
5	districts that are packed, that are cracked, and that are
6	gerrymandered, and the only way
7	MR. MANOFF: Twenty seconds.
8	DR. VAZQUEZ: we're going to be able to make any
9	movement is to be able to have individual commissions
10	such as yours. Thank you, Commissioners. Thank you,
11	(audio interference). And thank you for everyone putting
12	in their input. Have a good night.
13	CHAIR TAYLOR: Thank you. You, too.
14	PUBLIC COMMENT MODERATOR: And right now we will
15	have 039. And up next after that will be unique ID 008,
16	as they are a retry from earlier.
17	Right now we will have 039. I'll be promoting you
18	now. 039, you can now enable your audio and video in the
19	lower left corner of your screen. If you'll please
20	remind the mapper of what district plan and region you'd
21	like to address, the floor is yours.
22	UNIDENTIFIED SPEAKER: Thank you very much. I am in
23	Senate district 21 for Lancaster Antelope Valley, and I
24	see that the district is moving quite a bit to the east.
25	As I was looking for the original maps, it seems like you



1	are sharing the area north of us that was very
2	overwhelmed with that huge vast territory.
3	And yes, some of those areas I'm all right with
4	this particular draft. I think they need to share some
5	of it
6	There we go. It keeps moving around. All righty.
7	Well, actually, it looks like you deleted some of
8	Kern County. I think you could split that up a little
9	bit more and make the 21 that I'm in a little bit smaller
10	and let Kern County keep that other part where
11	Johannesburg up to Searles Valley, where it shows Ft.
12	Irwin. I know we do have a good highway system from up
13	Barstow coming down to 58 that comes through the north of
14	the Antelope Valley actually, it goes into Kern
15	County up just above Rosamond and up. Anyhow, I'm okay -
16	-
17	There we go. There we go.
18	Yes, you've increased the 21 just a little bit. I'm
19	not quite sure how much further it goes out from these
20	maps. All these lines are kind of confusing.
21	Anyhow, it's I don't know what you can say. We
22	are sharing some of the area that was a vast area for the
23	other county.
24	And are you just strictly keeping with the Senate
25	district tonight, or may I make a comment on the



1	congressional?
2	CHAIR TAYLOR: Tonight is Senate issues.
3	UNIDENTIFIED SPEAKER: Just strictly, okay.
4	All right. It looks okay.
5	Oh, there we go. Is that the one that's proposed
6	now, the draft, or is that what's current? I just see
7	the dark lines. I don't see the different color lines.
8	MR. MANOFF: Thirty seconds.
9	UNIDENTIFIED SPEAKER: Okay. Yeah, I think we can
10	make it a little bit smaller. Yeah, up in that area,
11	that should go back into the Kern County area in that
12	upper left corner. Yeah, I think that should go back to
13	the Kern County because that's a huge land area.
14	MR. MANOFF: Ten seconds.
15	UNIDENTIFIED SPEAKER: Yeah, thank you very much.
16	Have a good evening.
17	CHAIR TAYLOR: Thank you. You as well.
18	PUBLIC COMMENT MODERATOR: And right now we will be
19	retrying unique ID 008. And then up next after that will
20	be 042.
21	008, as you have called back in, if you will please
22	follow the prompts to unmute by pressing star 6. Oh, one
23	more time. Unique ID 008, if you'll please press star 6
24	one more time, the floor is yours.
25	UNIDENTIFIED SPEAKER: Yeah. Yes. Thank you,



1	members of the commission. I'm addressing all of the
2	Central Valley districts. And I'm very concerned about
3	the lack of San Joaquin Valley representation on the
4	commission. The only valley cities represented on the
5	commission are Tracy and Stockton, which are at the very
6	far forth end of the valley.
7	When I look at the Senate map, I see both Stockton
8	and Tracy have maintained their geographic integrity,
9	while the remainder of the larger cities in the San
10	Joaquin Valley have been sliced up like pizza. I'm very
11	concerned about what appears to be preferential treatment
12	for the cities of Tracy and Stockton to the detriment of
13	the other larger cities in the Central Valley.
14	Commissioners, you only get one more bite at the
15	apple. This is your opportunity to create a fair map for
16	the entire San Joaquin Valley. Thank you.
17	CHAIR TAYLOR: Thank you.
18	PUBLIC COMMENT MODERATOR: And right now we will
19	have unique ID 042. And then up next after that will be
20	049.
21	042, I'll be promoting you now. 042, you can now
22	enable your audio and video in the lower left corner of
23	your screen. If you'll please remind the mapper of what
24	district plan and region you would like to address, the
25	floor is yours.

1	MR. GARRETT-PATE: Thank you. I'll be speaking
2	about Los Angeles, specifically the SDNILA district.
3	MR. MANOFF: Thank you. Go ahead, please.
4	MR. GARRETT-PATE: Sure. Good afternoon,
5	Commissioners. My name is Samuel Garrett-Pate. I'm the
6	managing director of external affairs for Equality
7	California. I'm also a resident of downtown Los Angeles
8	and part of our emerging LGBTQ Plus community here in
9	DTLA.
10	I want to start by thanking all of you for your
11	focus on listening to, uniting, and empowering LGBTQ Plus
12	communities throughout the state and throughout this
13	process. We are deeply grateful to all of you for the
14	recognition, that it is important to keep LGBTQ Plus
15	communities of interest together and empowered and
16	united.
17	Specifically, on SDNILA, we want to thank the
18	commission for your robust conversation about how to keep
19	West Hollywood and Hollywood together in the Senate maps.
20	Unlike the assembly map, which divides the LGBTQ Plus
21	community in West Hollywood and Hollywood, this Senate
22	map does actually keep those communities together.
23	And I want to specifically thank Commissioner
24	Kennedy for his remarks about the fact that the LGBTQ
25	Plus community is not just in West Hollywood and



1	Hollywood, but also extends into Silver Lake, Los Feliz,
2	and beyond. There is a deep history within Silver Lake,
3	in particular, where the Black Cat Uprisings happened.
4	One of the first LGBTQ Plus uprisings against police
5	brutality notably happened two years before the Stonewall
6	Riots in New York.
7	So it is very important that we keep the LGBTQ Plus
8	community together. The Senate districts being larger
9	does allow you to do more of that, and we are very happy
10	with this map.
11	If we saw any changes to this map, we would just
12	appreciate the commission uniting more of Westlake in the
13	SDNILA district. This would help to increase the Latino
14	CVAP as well, and that population could be offset by
15	moving some of Bell into or uniting Bell with Bell
16	Gardens
17	MR. MANOFF: Thirty seconds.
18	MR. GARRETT-PATE: (indiscernible) to water
19	district directly south.
20	So again, just want to thank the commission for your
21	commitment to uniting the LGBTQ Plus community. Would
22	urge you respectfully to unite Hollywood and West
23	Hollywood in the assembly and
24	MR. MANOFF: Fifteen seconds.
25	MR. GARRETT-PATE: ten district the way you have

escribers

	04
1	here in the SDNILA district. Thank you so much.
2	CHAIR TAYLOR: Thank you.
3	PUBLIC COMMENT MODERATOR: And right now we will
4	have unique ID 049. And then up next after that will be
5	067.
6	049, I'll be promoting you now. 049, you can now
7	enable your audio and video in the lower left corner of
8	your screen. If you'll please remind the mapper of what
9	district plan and region you would like to address, the
10	floor is yours.
11	MR. SUKATON: Good evening. Please go to district
12	ECA in the Senate plan. Thank you.
13	Members of the commission, good evening. This is
14	Samuel Sukaton from the California Environmental Voters
15	Education Fund. I appreciate your forbearance in taking
16	public feedback so quickly and so robustly.
17	I did want to draw your attention initially to the
18	Eastern Sierra. We've had a number of conversations
19	about Zone G. Some of our partners have been very
20	expressive. We appreciate the very hard boundary between
21	the desert the San Bernardino Desert and the broader
22	Eastern Sierra Inyo San Bernardino line, which has
23	been consistent this entire process.
24	I do want to note and I will refer a number of
25	times back to our presentation, which was submitted about



1	a month again that we did suggest that if you're going
2	to draw a Sierra district, that you dip in once, and you
3	dip in at Roseville. This was not the case in that
4	Merced we call it the Modesto dip in that in all of
5	the plans, the Sierra district dips in at least to take
6	Modesto, occasionally Fresno, and in some cases as far
7	west as Merced.
8	We do believe that self-determination for the Sierra
9	Nevada is a really critical part of environmental
10	stewardship, and we would ask that you refer back to our
11	Eastern California plan, which takes in one Senate
12	district from Sierra County in the north to Inyo in the
13	south, dipping in to pick up population in Roseville that
14	leaves space for effective Latino VRA districts in the
15	Central Valley.
16	Moreover, if you could go north to SD North Coast, I
17	appreciate kind of the responsiveness and you'll hear
18	this when we talk about the other plans as well I want
19	to refer back to a Karuk tribe and Karuk tribe and
20	Yurok tribe letters asking that Siskiyou County or at
21	least the western part of Siskiyou County, where their
22	native lands are, be drawn west into a coastal district
23	at all levels of government. You can compensate for the
24	minimal population switch by taking more of Sonoma into
25	the Napa Byron and (indiscernible) congressional and



1 assembly districts.

2	Finally, to the Inland Empire, just as a resident of
3	the City of San Bernardino and who grew up in SBRC, I
4	will echo MALDEF's statement that this is a great
5	district for ten years ago, and it's not now. The cities
6	of San Bernardino, of Riverside, and then the broader
7	Pomona, Ontario Fontana
8	MR. MANOFF: Thirty seconds.
9	MR. SUKATON: corridor can constitute three
10	separate Senate seats. In Riverside, it makes sense to
11	include Riverside with Jurupa Valley, Moreno Valley, and
12	Perris. San Bernardino and Rialto should be kept
13	together. And then Pomona, Ontario, together with
14	Fontana being split to make up the difference.
15	MR. MANOFF: Fifteen seconds.
16	MR. SUKATON: Finally, since I have a little bit
17	more time, I do want to refer to the SCSOCNSD draft.
18	Removing Little Saigon and Aliso Viejo, and using the 405
19	as a boundary between inland and coastal would be
20	crucial. You can see that in our maps running as far
21	south as Carlsbad.
22	CHAIR TAYLOR: Thank you.
23	PUBLIC COMMENT MODERATOR: And right now we will
24	have unique ID 067. And then up next after that will be
25	056.

e cribers

1	067, I'll be promoting you now. 067, you can now
2	enable your audio and video in the lower left corner of
3	your screen. And if you'll please remind the mapper of
4	what district plan and region you'll be addressing, the
5	floor is yours.
6	MS. SUK: Thank you. I'll be addressing assembly
7	district maps for Oakland and for Alameda County. We are
8	very satisfied with the Senate maps.
9	My name is Liz Suk. I'm the executive director of
10	Oakland Rising. We represent and engage over 60,000
11	voter supporters in Oakland and broader Alameda County.
12	As a Korean living on Ohlone land, I identify strongly as
13	an Oaklander and East Bay resident, having lived here for
14	almost 40 years. As a long-time resident, I've seen the
15	region shift and change, and some feel like inevitable
16	changes and other feel like felt hard and heart
17	breaking.
18	Decades of disinvestment, disenfranchisement,
19	gentrification have shifted our region in very dramatic
20	ways, where once we were strong we had a strong,
21	thriving Black communities, we now see smaller pockets
22	and smaller of small businesses and small
23	businesses. We need representation at the state level
24	that will fully advocate for our communities that
25	represent us fully and wholly.



1	Currently, the CRC proposes a map that splits some
2	of these critical COIs, and I wanted to address two
3	directly, Oakland, Emeryville and unincorporated Alameda
4	County, specifically Ashland.
5	We're glad to see that a strong city like Oakland
6	continues to be connected with the east and west Oakland
7	neighborhoods intact. However, we're concerned about
8	splitting Emeryville from Oakland. Emeryville and
9	Oakland particularly West Oakland seem like they've
10	been divided by a freeway, but in fact, there's a large
11	unhoused population that spans these two areas.
12	We also have a regional shoreline and major and
13	small business districts that these communities clearly
14	access, West Oakland Shops in Emeryville, and in order
15	for and in order generally access Emeryville,
16	Oaklanders and other East Bay residents drive through
17	West Oakland.
18	Also, in regards to Ashland, the smaller cities,
19	like Ashland and Cherryland, with Castro Valley and
20	Hayward, are deeply tied. Because these communities
21	geographically are so small, they bleed right into each
22	other and all access points to these communities are
23	shared. The identity of these communities are closely
24	tied to Hayward and Castro Valley.
25	However, the map is currently placing Hayward with



1	Livermore and Pleasanton, which is divided by a very
2	giant hill, and it takes at least 20 minutes to drive
3	there, so I don't understand why
4	MR. MANOFF: Thirty seconds.
5	MS. SUK: we would we need those communities
6	to be we need those communities to stay together, and
7	we hope that you will incorporate Ashland, as it is
8	unincorporated, and it needs representation
9	MR. MANOFF: Fifteen.
10	MS. SUK: fully that doesn't receive at the
11	county level. I appreciate your time and thank you.
12	CHAIR TAYLOR: Thank you.
13	PUBLIC COMMENT MODERATOR: And right now we will
14	have 056. And then up next after that will be 070.
15	056, I'll be promoting you now. 056, it appears to
16	have some connectivity issue with you connecting, the
17	audio and video option. I'll be doing the audio only
18	option at this time, if you will please follow the
19	prompts to unmute on your screen.
20	UNIDENTIFIED SPEAKER: Hello. Can you hear me now?
21	PUBLIC COMMENT MODERATOR: We sure can. The floor
22	is yours.
23	UNIDENTIFIED SPEAKER: Okay. Thank you. Sorry
24	about that.
25	Yes, I'm here representing the Sacramento Valley

1	Landowners Association, and I would like to refer to the
2	map in the north part of the state, Yuba Sutter.
3	First, I want to compliment the commission on
4	keeping the rural valley counties north of Sacramento
5	together in your draft Senate and congressional maps. So
6	we do appreciate your listening to our feedback.
7	I would like to make one suggestion to improve the
8	north state Senate map. Lake Tahoe belongs with Placer
9	and El Dorado Counties. Cutting off Tahoe out of the
10	Placer El Dorado district and placing it into the far
11	north of the Senate district should be avoided, as Tahoe
12	is a major contributor to the Placer El Dorado economy.
13	Instead, the commission should consider adding Trinity
14	County into the North California Northern Cal Senate
15	district.
16	I believe that there has been substantial testimony
17	provided as to how Trinity and counties like Shasta and
18	Siskiyou are interconnected.
19	Additionally, the commission should look at
20	connecting West Roseville to the north Northern
21	California Senate district. West Roseville is near the
22	Sutter County line, and the two communities share a
23	similar interest. Residents often living in West
24	Roseville use Baseline Road to connect to Highway 9970,
25	and there are plans underway to develop that portion of



1	West Placer to the Sutter County line. This would seem a
2	natural connection. So adding Trinity County and West
3	Roseville to the Nor Cal district would allow the
4	commission to keep Lake Tahoe in the Placer and El Dorado
5	district.
6	Again, thank you so much for listening to us this
7	evening and taking our input. Have a good evening.
8	CHAIR TAYLOR: You, too. Thank you.
9	PUBLIC COMMENT MODERATOR: And right now we will
10	have 070. And then up next after that will be 052.
11	070, I'll be promoting you now. 070, you can now
12	enable your audio and video in the lower left corner of
13	your screen. If you'll please remind the mapper of what
14	district plan and region you'd like to address, the floor
15	is yours.
16	MS. ABASTA-CUMMINGS: Hi. Good evening,
17	Commissioners. I am commenting on the draft map for
18	Merced and Stanislaus County, as well as the for both
19	assembly and the Senate districts today.
20	Good evening. My name is Leslie Abasta-Cummings,
21	and I am the CEO for Livingston Community Health. We are
22	a federally qualified health center, providing primary
23	and preventive health care services to the underserved
24	and often undocumented residents in Merced and Stanislaus
25	County.

1	I'm calling today to offer comment because I saw on
2	the draft maps that the commission was considering
3	dividing Merced County in half, and that the line also
4	effectively splits the service territory that Livingston
5	Community Health serves. We have locations in Hilmar,
6	Livingston, Delhi, Waterford, Turlock, and Hughson. And
7	the maps would put half of our locations in one district
8	and the other half in a different district.
9	The reason we have locations in these areas that we
10	do is because of the shared cultural and economic
11	histories of the people who now call this area home.
12	There are so many small but vitally important pockets of
13	diversity in these areas, including many Hmong, Latino,
14	Portuguese, Punjabi, Laotian, and Mien communities. Many
15	of these groups came here to escape violence,
16	instability, and extreme poverty and these are all
17	aspects we cater to in order to provide culturally
18	competent care.
19	Livingston Community Health, as did most federally
20	qualified health centers arose because of the need
21	that that there was their financial resources were
22	not. They worked to provide access to healthcare, but we
23	also try to lift up our communities to help them to be
24	seen to those in power and and who would otherwise
25	would never know who they were.



1	But most of the first generation in these
2	communities were marginalized in their own countries, and
3	so it is vitally important that they do not experience
4	the same here in California. Unfortunately, your current
5	draft maps divide these communities. I know for many
6	people driving up the 99, one town may look just like the
7	rest, but drawing a line between them might seem to have
8	no consequences, but in this case, it would further the
9	divide that we are already seeing.
10	I would ask that the Commissioner take a closer look
11	at the Merced and figure out a way to keep these
12	communities of interest together. Thank you so much for
13	your time.
14	CHAIR TAYLOR: Thank you.
15	PUBLIC COMMENT MODERATOR: And right now, we will
16	have 052 and then up next after that will be 077.
17	052, I'll be promoting you now. 052, you can now
18	enable your audio and video in the lower left corner of
19	your screen. If you'll please remind the mapper of what
20	district plan and region you'd like to address, the floor
21	is yours.
22	MS. CHENG: Hi. I'd like to address the state
23	senate map for Orange County.
24	MR. MANOFF: Thank you. Go ahead please.
25	MS. CHENG: Okay. Good evening. My name is Susan



1	and I'm the organizing director at AHRI for Justice, a
2	non-profit organization focused on youth organizing
3	living engagement and providing immigration legal
4	services in Orange County.
5	Before anything else, I would like to thank you for
6	your commitment to this crucial process. We understand
7	that executing plans, collecting and organizing data
8	takes a lot of work, communication, time, and dedication.
9	Today, I wanted to comment on the communities of
10	interest in Irvine, Costa Mesa, and Tustin. As an alumni
11	of the University of Irvine and an older sister to my two
12	other siblings who have also attended University at UCI,
13	I'm no stranger to this area. It's so important that we
14	keep the communities of interest in Irvine, Costa Mesa,
15	and Tustin together because of the common challenges
16	faced such as access to affordable housing,
17	transportation, and environmental justice.
18	These parts of Orange County should be drawn
19	together, especially keeping Irvine whole and with Costa
20	Mesa.
21	While the overall state senate draft map looks
22	pretty good for Orange County, I really wanted to flag
23	this this problem, which is the city of Irvine and the
24	larger Irvine, Costa Mesa, and Tustin COI that are
25	divided.

ecribers

1	You heard you've heard from members of the
2	People's Redistricting Alliance about the importance of
3	keeping these this proportionately immigrant
4	communities whole and together, especially as Irvine
5	grows rapidly.
6	So we really believe that Irvine should be kept
7	whole by balancing population in the south county area.
8	And I also wanted to emphasize that any changes to the
9	map should be made without major changes to the districts
10	in and around Santa Ana, west Anaheim, and south
11	Fullerton.
12	Yeah, I just wanted to lastly, I just wanted to
13	thank you all for your time and commitment and listening
14	to all our comments for the Orange County maps. Have a
15	nice evening.
16	CHAIR TAYLOR: Thank you. You as well. Thank you.
17	PUBLIC COMMENT MODERATOR: And right now we will
18	have 077 and then up next after that will be 059.
19	077, as you have chosen to call in this evening, if
20	you'll please follow the prompts to unmute by pressing
21	star six. If you'll please remind the mapper what
22	district plan and region you'd like to address, the floor
23	is yours.
24	MS. ABDI: I'll be speaking on senate, assembly, and
25	congressional maps. Good evening commissioners. My name



1	is Rahmo Abdi. I'm a community organizer with PANA. I
2	have been living in City Heights for 25 years. Today I'm
3	calling on behalf of Black African Immigrant and Middle
4	Eastern Refugee Communities in San Diego. In the
5	neighborhood of City Height, La Mesa, Lemon Grove,
6	southeastern San Diego, Spring Valley, and El Cajon.
7	We live in underserved community in San Diego. We
8	are shut out of all decision making processes. We want
9	to bring change in our community by being a unified bold
10	in black. The refugee community experiences high rate of
11	hidden homelessness with families doubling up in the same
12	homes, are for rent, and having to face navigating a new
13	environment without (indiscernible) aspects.
14	This makes simpler simple tasks like applying for
15	a job, visiting doctor appointments, and running your
16	kids to school, or going to DMV is a very difficult for
17	my community.
18	In congressional draft maps, City Heights is split
19	in two with Santee. As I have shared in previous
20	meetings, we do not have anything in common with the
21	Santee residents. We don't share any interests with
22	Santee.
23	In the new draft map, I ask that you keep all City
24	Heights and southeastern San Diego districts together.
25	The senate draft map protects protects and pair the



1	Black (indiscernible) COI and a minor in a minor
2	similar (indiscernible) planned.
3	I ask that you do not pair City Heights with
4	Humboldt, or Costa, or downtown San Diego County
5	community. In the newest senate draft map, I ask that
6	you keep the city of El Cajon whole and do not pair it
7	with Santee. Like I said, we don't have anything in
8	common with Santee residents.
9	But instead, pair with other immigrant communities
10	in this area. I urge you to keep our community of
11	interest together and give us the opportunity to bring
12	change to our community. Our Black, African, Middle
13	Eastern, Muslim refugee communities are tired of being on
14	the menu. We want to be at the table. Thank you for
15	your time and keep please keep our community together.
16	CHAIR TAYLOR: Thank you.
17	PUBLIC COMMENT MODERATOR: All right. Now we will
18	have 059 and then up next after that will be 071.
19	059, I'll be promoting you now. 059, you can now
20	enable your audio and video in the lower left corner of
21	your screen. If you'll please remind the mapper of what
22	district plan and region you would like to address, the
23	floor is yours.
24	MS. CAMPBELL-BLAIR: Good evening. I will be
25	discussing the proposed maps for senate district on the

1	north coast and senate district NorCal in the far north
2	of California.
3	Yeah, all the way up there. Okay. Yes. Okay. So
4	my name is Amy Campbell-Blair and I am a community
5	organizer and a resident on the north coast of
6	California.
7	And I'm here today to speak in support of the Karuk
8	Tribe, who is asking for their tribal lands to be kept
9	together in District 2. The Karuk Tribe recently sent a
10	letter to the commission, informing you of their
11	community of the interest. That instead of being split
12	across districts as they are now, currently between
13	Districts 1 and 2, the Karuk Tribe stated the importance
14	of being fully connected through political representation
15	with the Yurok and Hupa Tribes, whose lands are in
16	District 2.
17	In particular, this political representation is
18	really important when it comes to the restoration of
19	fisheries and the river. Western Siskiyou was included
20	in District 2 in the commission's October 27th map
21	visualization, which the Karuk Tribe endorsed in their
22	letter. However, the current draft map not only leaves
23	Western Siskiyou in District 1, but it includes a
24	northeast corner of Humboldt in District 1 as well.
25	I want to commend the commission for keeping the



1	Karuk Tribe lands together. However, they're being kept
2	together in the current draft map in the exact opposite
3	district that the Tribe originally advocated for.
4	The Tribe sent a follow up letter to the commission
5	where they expressed their concerns about their lands
6	being kept together in District 1 instead of District 2,
7	and I quote, "Because our interest in water and natural
8	resource management are more aligned with that of coastal
9	communities," end quote.
10	One final point I would like to might is that prior
11	to publishing your draft maps, there was a proposed
12	visualization that took Del Norte County out of District
13	2 and included it in District 1. In response, the Yurok
14	Tribe put out a press release explaining why that was
15	against their interest and the threat to their tribal
16	sovereignty since their lands are located in both Del
17	Norte and Humboldt, and putting Del Norte in District 1
18	would split their lands between districts.
19	In the release draft maps, the interests of the
20	Yurok Tribe were were reflected and honored and Del
21	Norte in the in the draft map was kept in District 2.
22	And I would I would encourage
23	MR. MANOFF: Thirty seconds.
24	MS. CAMPBELL-BLAIR: I would encourage you to give
25	the Karuk Tribe that same consideration of their stated



1 interests for their community. And finally, I wo	ould
2 encourage the commission to review both of those	letters
3 that were sent on November 3rd and November 10th	and
4 consider making a change to the state senate map	district
5 lines	
6 MR. MANOFF: Fifteen.	
7 MS. CAMPBELL-BLAIR: in order to reflect	the
8 community of interest comments from the Karuk Tri	lbe.
9 Thank you for your time.	
10 CHAIR TAYLOR: Thank you.	
11 PUBLIC COMMENT MODERATOR: All right. Now w	ve will
12 have 071 and then up next after that will be 040.	
13 071, I'll be promoting you now. 071, you ca	an now
14 enable your audio and video in the lower left cor	ner of
15 your screen. If you'll please remind the mapper	of what
16 district plan and region you would like to addres	ss, the
17 floor is yours.	
18 MR. MALDONADO: I'll be addressing the Santa	a Clarita
19 map.	
20 MR. MANOFF: Thank you. Go ahead please.	
21 MR. MALDONADO: Hello. My name is Daniel Ma	aldonado
22 (ph.) and I am Latino. My Commissioner Sadhwani,	I
23 suggest giving San Fernando Valley neighborhoods	an
24 adjoined San Fernando Valley district.	
25 The current Santa Clarita senate map makes r	no sense



1 at all as it lumps two large areas with extremely 2 opposite interests and needs into the same senate 3 district. In all honesty, there is no logic to this map 4 outside of a population grab, or to entirely do away with 5 the interests and needs of the residents of Santa Clarita as it provides no benefit to us of any kind. 6 7 The current map combines Santa Clarita, which has higher incomes, very low levels of poverty, low levels of 8 9 crime and gang activity, a very low undocumented migrant 10 community, strong housing development, high levels of 11 employment, offers a better work-life balance, and is a 12 suburban and rural community, with the densely packed San 13 Fernando Valley east which, is a hundred percent the 14 opposite and has extremely high levels of crime and gang 15 activity, large income disparities, shockingly high 16 levels of poverty, large numbers of low income 17 households, extreme amounts of homelessness, has mostly 18 multi-family housing, and has a large undocumented 19 migrant community, who would be separated from the San 20 Fernando Valley west that has a large community of voting 21 qualified Latinos. 22 I suggest creating a senate district for Santa 2.3 Clarita that joins us with comparable cities and 24 communities to our north, east, and west, such as those 25 in the Antelope Valley or Ventura County. This cities



ecribers

1	and communities share workforce industries, community
2	college interests, national forests, wildlife threats,
3	and public safety power shutoffs. Because we are
4	serviced by SoCal Edison.
5	We also share a large law enforcement population,
6	which I'm sure commissioner Taylor understands the needs
7	and of law enforcement representation. Lastly, they
8	are nearly identical socially and economically.
9	Therefore, please remove the San Fernando Valley east
10	from the Santa Clarita map
11	MR. MANOFF: Thirty seconds.
12	MR. MALDONADO: and create a map that truly
13	represents us. Thank you.
14	CHAIR TAYLOR: Thank you.
15	PUBLIC COMMENT MODERATOR: All right. Now we will
16	have 040 and then up next after that will be 066.
17	040, I'll be promoting you now. 040, you can now
18	enable your audio and video in the lower left corner of
19	your screen. If you will please remind the mapper of
20	what district plan and region you would like to address,
21	the floor is yours.
22	MS. SOOMAR: Sorry. Hello. You can stay exactly
23	where you are right now. My name is Naheed, and I'm a
24	resident of Santa Clarita Valley as well and the the
25	speaker who spoke before me reflects exactly what I was



1 going to say, okay?

2	San Fernando Valley and Santa Clarita Valley are the
3	exact opposites. They have nothing in common. Santa
4	Clarita Valley is less dense. It's a suburban community.
5	It has newer infrastructure, newer homes, whereas San
6	Fernando Valley is older and has more in common with
7	western San Fernando Valley as the previous caller very
8	eloquently explained.
9	And so I would I just wanted to echo what what
10	he said. That San Fernando Valley has very unique set of
11	problems with congestion, crime, poverty, homelessness,
12	and aging infrastructure. And they really, really need
13	focused representation. And by splitting San Fernando
14	Valley and lumping them with Santa Clarita really, really
15	hurts them. And and doesn't represent Santa Clarita's
16	interests either.
17	So it would make more sense to keep San Fernando
18	Valley's Valley communities together and then
19	surrounding cities that are less populated, that are
20	newer in nature, and are more similar in terms of
21	economic drivers together as a separate district from San
22	Fernando Valley.
23	And I really appreciate this this panel to give
24	ordinary residents like myself the opportunity to
25	participate in this very important process. So thank you

escribers

1 and have a great night.

2	CHAIR TAYLOR: Thank you, same. Thank you.
3	PUBLIC COMMENT MODERATOR: Thank you so much. All
4	right. Now we have caller 066 and up next after that
5	will be caller 054. Or unique ID 066. I apologize.
6	Unique ID 066, I'll be promoting you now. 066, you
7	can now enable your audio and video in the lower left
8	corner of your screen. If you'll please remind the
9	mapper of what district plan and region you'd like to
10	address, the floor is yours.
11	MS. KELLEY: Thank you. Hello. My name is Chris
12	Kelley and I am the mayor of the city of Hercules. We
13	are located in the east bay of the San Francisco Bay
14	area, and I would like to address the proposed assembly
15	district map for Solano County. This map pulls in my
16	city of Hercules and my neighboring city of Pinole, and
17	it makes absolutely no sense because we two cities have
18	nothing in common with the rural cities in Solano County.
19	Hercules and Pinole are located across the Carquinez
20	Bridge from Solano County. We need to remain in assembly
21	district east bay with our west Contra Costa cities and
22	Alameda County. The residents of our cities are inner
23	suburban cities and we have very little in common with
24	Solano.
25	We, in Hercules and Pinole, we work, shop, play

1 throughout Contra Costa County and Alameda County. Our 2 children attend schools in the West Contra Costa Unified School District, Albany, Berkeley, and other areas of 3 4 Contra Costa. If you merge us with Solano County, we 5 will completely lose our voice and be drowned out by other concerns. This is just not fair to our cities. 6 7 The vast majority of Pinole and Hercules, we are 8 oriented south and east. We are ethnically diverse. 9 Most of us have moved here from bigger cities, so we have 10 big city concerns and big city needs. I urge you to keep 11 us in the East Bay assembly district. Thank you. 12 CHAIR TAYLOR: Thank you. 13 PUBLIC COMMENT MODERATOR: And right now we will 14 have unique ID 054 and up next after that will be 073. 15 054, I'll be promoting you now. 054, you can now 16 enable your audio and video in the lower left corner of 17 your screen. If you'll please remind the mapper of what 18 district plan and region you'd like to discuss, the floor 19 is yours. 20 Hello. I'd like to discuss the state MS. NGUYEN: 21 senate map in Orange County. Cool. All right. Hello 22 and good evening. My name is Christina Nguyen. I am a 23 resident of Irvine in Orange County and I am also with 24 the Orange County Asian and Pacific Islander Community 25 Alliance or OCAPICA.

I understand that this commission takes numerous
 factors and comments into consideration and I really
 would like to thank the hard work this commission has
 done to center our communities of interest.

5 I wanted to bring up that the city of Irvine has --6 has experienced a significant growth in the past decade, 7 resulting in the city of Irvine now having the largest 8 population of Asian Americans, along with a growing 9 popular of Pacific Islanders and then sub residents. The 10 city of Costa Mesa similarly has a significant population 11 of Pacific Islanders and Latinx populations.

12 We feel that it's important in the redistricting 13 process to keep the city of Irvine whole and to include 14 the city of Costa Mesa together with it. The city of 15 Costa Mesa has been included in the coastal cities -- in 16 previous redistricting efforts. However, it actually has 17 more in common with cities like Irvine and parts of 18 Their communities face similar issues around the Tustin. 19 lack of affordable housing and language access, as 20 well -- as well as receive from our public programs that 21 provide rental assistance and workforce development to 22 target communities in both of these cities. 2.3 While the overall state senate draft map looks 24 pretty good for Orange County, I wanted to flag the most 25 serious problem in which both the city of Irvine and the



1	larger Irvine, Costa Mesa, and Tustin communities of
2	interest are divided. You've heard from members of the
3	People's Redistricting Alliance about the importance of
4	keeping these disproportionately immigrant communities
5	together in whole, especially as Irvine is growing
6	rapidly.
7	We believe that Irvine can be kept whole by
8	balancing the population in the south county area. We
9	also all want to emphasize that any changes to the map
10	should be made without any major changes to the districts
11	in and around Santa Ana, west Anaheim, and south
12	Fullerton.
13	You're almost there in Orange County. We don't
14	really want to take any steps backwards. Other than
15	that, thank you so much for this opportunity and for all
16	the work you have done on behalf of our communities so
17	far. Thank you.
18	CHAIR TAYLOR: Thank you.
19	PUBLIC COMMENT MODERATOR: All right. Now we will
20	have 073 and then up next after that will be 043.
21	073, I'll be promoting you now. 073, you can now
22	enable your audio and video and if you'll please remind
23	the mapper of what district plan you and region you
24	would like to address, the floor is yours.
25	MS. LEDBETTER: I'd like to address Stanislaus

www.escribers.net | 800-257-0885

1 County. Great, thank you.

2	My name is Renee Ledbetter and I'm a realtor and the
3	executive director of the Ceres Chamber of Commerce. I'm
4	here today because the preliminary maps do not reflect
5	communities of interest within Stanislaus County or the
6	city of Ceres.
7	For those of you not familiar with Ceres, we have a
8	vibrant community. We have been actively improving our
9	downtown district and have a number of civic events each
10	year that bring together residents from across our city
11	and across the valley, actually. However, we do face
12	many challenges that are shared with our neighbors here
13	in the Central Valley, like Merced County.
14	We simply do not have shared interests with
15	Calaveras, Amador, Tuolumne, Alpine, Mono, or Inyo
16	Counties, which is how we have been drawn in the current
17	senate map. We also do not have shared interests with
18	Fresno County. You currently have our city split up in a
19	congressional district with half of our city being
20	grouped with parts of the south valley and part of our
21	city being grouped with counties in the mountain region.
22	Our town is very small compared to many of the major
23	urban areas across the state. Our community needs will
24	note be addressed if we are split up and placed with
25	portions of the state with that do not share our

1 economic interests, our agricultural interests, and our 2 cultural interests. Stanislaus County's treatment in the 3 draft maps only makes the situation worse, given the 4 commission has split the county up in such odd ways. 5 I cannot understand the rationale behind decisions like grouping Patterson with parts of Sacramento County 6 7 and then grouping Ceres with Inyo --8 MR. MANOFF: Thirty seconds. 9 MS. LEDBETTER: -- County when Patterson and Ceres 10 are both in the same county and much more aligned in 11 interests and demographics. I'm concerned that the 12 commission is carving up part of the state without a 13 focus on common interests because its priority --14 MR. MANOFF: Fifteen seconds. MS. LEDBETTER: -- prioritizing the interests of 15 16 other regions. That is not fair to the people who live 17 here, work here, and are raising their families here. Ι thank you for your time and I ask you to please have 18 19 the -- the maps redrawn for our region. Thank you. 20 CHAIR TAYLOR: Thank you. 21 PUBLIC COMMENT MODERATOR: All right. Now we will 22 have 043 and then up next after that will be 024. 2.3 043, I'll be promoting you now. 043, you can now enable your audio and video in the lower left corner of 24 25 your screen. If you'll please remind the mapper of what



1	district plan and region you would like to discuss, the
2	floor is yours.
3	MR. AI: Hello, commissioners. I am looking at
4	A-N-T-V-I-C-V-A-L, Antvicval.
5	Hello, commissioners. Oh, I'll wait until you get
6	that there. Great.
7	Hello, commissioners. My name is Mike Ai. I'm here
8	on behalf of Equality California, the nation's largest
9	statewide LGBTQ Plus civil rights organization with
10	hundreds of thousands of members statewide. I'm also
11	calling as a resident of San Bernadino County.
12	Personally, as a San Bernadino County resident, I
13	think it would make more sense for San Bernadino San
14	Bernadino County mountain communities like Yucaipa, Big
15	Bear, Big Bear Lake, Lake Arrowhead to be with
16	Victorville and the high desert and Antvicval.
17	And I would also note that numerous callers from
18	these communities have said the same thing about the
19	congressional maps. That they wanted to be with the high
20	desert because of their shared interests, priorities, and
21	values.
22	I'd like to thank the commission for your
23	recognition that our LGBTQ community throughout the state
24	should be united as much as possible and and your work
25	to do so in the Coachella Valley with the bounds of VRA



1 constraints in your maps.

2	Again, I would like to express our deep
3	disappointment that the draft assembly maps still
4	separates Desert Hot Springs and Thousand Palms from Palm
5	Springs and Cathedral City, dividing the heart of our
6	desert LGBTQ Plus community. While Palm Springs may be
7	widely known as a city with large LGBTQ Plus population,
8	it would be a mistake to assume that the community is
9	confined within the city limits.
10	Many of the LGBTQ elders in California, and now the
11	first generation of people living with HIV to live into
12	their senior years, live in the neighboring communities
13	around Palm Springs, which includes Cathedral City,
14	Desert Hot Springs, Thousand Palms, and beyond.
15	A desert LGBTQ Plus communities in Palm Springs,
16	Cathedral City, Desert Springs, and Thousand Palms shared
17	housing interests, small business priorities, tourism,
18	hospitality industries, and the Palm Springs Unified
19	School District. These communities should be united and
20	NBCB draft assembly district NBCB, which already includes
21	most of the Coachella Valley.
22	I respectfully urge the commission to revise the
23	draft assembly maps, unite Desert Hot Springs and
24	Thousand Palms currently located in the Sika (ph.)
25	district with Palm Springs and Cathedral City and NBCB.



	112
1	And I respectfully urge the commission to unite San
2	Bernadino County mountain communities like Yucaipa
3	MR. MANOFF: Thirty seconds.
4	MR. AI: Big Bear Lake, Lake Arrowhead, with
5	Victorville and high desert and Antvicval. Thank you so
6	much.
7	CHAIR TAYLOR: Thank you.
8	PUBLIC COMMENT MODERATOR: And right now we will
9	have 024 and then up next after that will be 074.
10	024, I'll be promoting you now. 024, you can now
11	enable your audio and video in the lower left corner of
12	your screen. If you'll please remind the mapper of what
13	district plan you would like to discuss, the floor is
14	yours.
15	MR. RAMIREZ: Thank you very much, Katy. My name is
16	Pedro Ramirez, and I want to a resident here of the
17	Central Valley in Tulare County. I'd like to speak on
18	the Central Valley senate district maps, particularly the
19	Merced, San Benito, and and Fresno map. And then the
20	Fresno and Kern map.
21	We respectfully urge the the commission to
22	consider and and continue to convey the message that
23	valley communities need to be held accountable together.
24	So when we look at the map right now, we see that Merced
25	has been separated from the senate district that we



1	currently have drafted. We we want to respectfully
2	encourage that Merced as a whole, as a county, be
3	continued to be part of the Salinas Valley for the shared
4	interests of agricultural workers.
5	Both of the communities have large population of
6	immigrant and documented folks Latinos. And so
7	looking at that and how it complies with the voting
8	rights act, we encourage the commission to to further
9	unify those communities. Those communities have very
10	little particularly in the Merced County area, with
11	with the current district map with the the foothill
12	communities and the mountain communities. The the
13	the foothill communities and the ag communities in Merced
14	are not aligned.
15	And then looking at the southern valley senate
16	district, we encouraged the commission to look at
17	unifying Sanger with with that senate district and
18	moving the district a little bit more into the city of
19	Bakersfield.
20	We appreciate the work and thank you very much.
21	CHAIR TAYLOR: Thank you.
22	PUBLIC COMMENT MODERATOR: All right. Now we will
23	have 074 and up next after we'll have 095.
24	074, I'll be promoting you now. 074, you can now
25	enable your audio and video in the lower left corner of

1 your screen. If you'll please remind the mapper of what 2 district plan and region you would like to discuss, the 3 floor is yours.

MS. AVILA: Yes, my name is Debbie Avila and I will 4 5 be discussing the maps in Stanislaus County. The congressional assembly, as well as the senate map. 6 I'm 7 here today because I have concerns that this commission 8 is not giving enough attention to Stanislaus County and 9 the communities of interest that exist here. To be 10 frank, when you look at the maps, Stanislaus County looks 11 like an afterthought. In the senate, you have grouped 12 part of our county with Stockton and Sacramento Counties, 13 and part of our county with the mountain counties and 14 Mono and Inyo.

In the assembly, you put some of our county with the small sliver of Merced and the rest of our county with Manteca and Sacramento. In the congressional maps, the city of Modesto, our county seat is split up with part of the city going with Fresno and part of the city going with the mountain counties. And the county as a whole is split in three different districts.

Stanislaus County does not belong with Sacramento,
Fresno, Mono, Inyo, or the mountain counties. The way
the maps are currently drawn really makes many of us here
in the valley in Stanislaus County feel that this



	113
1	commission just is looking at us and giving us the
2	leftovers in the process. Stanislaus County should be
3	split as little as possible.
4	Splitting us the way you have dramatically dilutes
5	the voices of those of us who live here. Stanislaus
6	County has a large and very vibrant Latino community.
7	60,000 people live in south Modesto alone and nearly 60
8	percent of them are Latino. Ceres, Newman, Patterson,
9	and Riverbank are also cities that are heavily Latino and
10	all of those cities are incorporated into maps in ways
11	that dilute our voices.
12	Your jobs as commissioners is to balance interests.
13	Right now, it seems like you're picking winners and
14	losers, and unfortunately Stanislaus County is losing.
15	Thank you for your time and I implore you, please take
16	another look at Stanislaus County and not dilute the
17	voices of all of those who live here. Thank you.
18	CHAIR TAYLOR: Thank you.
19	PUBLIC COMMENT MODERATOR: And right now have 095
20	and up next after that will be 068.
21	095, I'll be promoting you now. 095, you can now
22	enable your audio and video in the lower left corner of
23	your screen. If you'll please remind the mapper of what
24	district plan and region you would like to discuss, the
25	floor is yours.

	116
1	MS. BANK: Yes, Gatos Bank. I work at a local non-
2	profit here in Santa Cruz. I'm a marathoner, and I have
3	been following your process, which is most definitely a
4	marathon.
5	While my thoughts may not reflect the opinion of all
6	of my neighbors, I believe that you have created the
7	foundation for a solid assembly district. The portion of
8	Santa Cruz in Benito County or excuse me, the portion
9	of Santa Cruz in the Benito District really reflects the
10	demographic differences within Santa Cruz, and ensures
11	that no voices are diluted.
12	You've heard from plenty of community of Tustin
13	(indiscernible) connecting Watsonville to the Salinas
14	Valley. And I listened in October when the Charter
15	Schools Associations gave a clear presentation showing
16	those demographic differences.
17	So it's great that you really unite those
18	communities in your assembly and Senate drafts. And I
19	think that your lines reflect the increasingly powerful
20	pull of the Silicon Valley on Santa Cruz.
21	Our past has been tied to the south. However, the
22	reality is our present and our future are increasingly
23	tied north and over Highway 17.
24	One clear example of that is how UC Santa Cruz
25	opened a Silicon Valley extension campus in the City of



1	Santa Clara, and also that the traffic is getting so bad
2	that my friends are starting to call their commute home
3	the banana slog.
4	It's also clear that these maps create positive
5	outcomes all the way down the central coast, particularly
6	the Latino communities of western Ventura. There is,
7	however, one area of improvement. Too much of Santa Cruz
8	County is being up with the Mont Coast (ph.) district to
9	the south, despite our growing economic ties to the
10	northeast.
11	Currently, less than half of Santa Cruz county is in
12	the Gachul Cruz (ph.) district. It's clear that Santa
13	Cruz must be divided, but I'm sure that you can find a
14	way to situate more of Santa Cruz county in the Gachul
15	Cruz district, and let's unite more communities of
16	interest. Thank you.
17	CHAIR TAYLOR: Thank you.
18	PUBLIC COMMENT MODERATOR: All right. Now we will
19	have 068 and up next after that will be 075.
20	068, I'll be promoting you now. 068, you can now
21	enable your audio and video in the lower left corner of
22	your screen. If you'll please remind the mapper of what
23	district plan, the floor is yours.
24	MS. MARIVEL: Yes, hi. I am looking at the district
25	plan that is for the senate the Napa/Byron area. And

www.escribers.net | 800-257-0885

1	so so let's look at that. All right. Great.
2	So I am Marivel. I am the president and co-founder
3	of an organization based here in the Oakley, Brentwood
4	area in Contra Costa County. So I don't know if you
5	found yes. You're you're circling just that.
6	And so what I really I was a little sorry my
7	two-year-old. I was a little concerned when I'm seeing
8	this redraw and this redistricting that they're actually
9	including Byron in with Napa because there's actually a
10	big divide there that happens after the delta.
11	And there's not really much of a connection that
12	happens I'm so sorry. And what we have here is we
13	have a big agricultural community that actually we have a
14	lot more of the farm workers, campesinos, that travel
15	from the San Joaquin County over here to the Contra Costa
16	County.
17	So what I would like seeing, and I know that you
18	guys worked really hard on this, but if we could please
19	try and keep in mind that a lot of the farmworkers
20	actually travel between Byron and, you know, Victoria
21	Island, Stockton, Tracy.
22	So we're looking at that area so that's that Byron,
23	that Knightsen area does not really go up but they go
24	over. And so I would really like to keep all of those
25	people and their interests connected. Yes, there's a lot



118

1	of agricultural that happens up north but we're not
2	really going up towards that direction as much as we are
3	going towards the other.
4	So yeah. And I definitely hear a lot of people
5	calling in and, you know, with separating certain cities
6	that have higher Latino populations
7	MR. MANOFF: Thirty seconds.
8	MS. MARIVEL: and and I hope that we can keep
9	that in mind in keeping in keeping these districts
10	together. So again, Contra Costa, Byron areas, keeping
11	it with the San Joaquin areas
12	MR. MANOFF: Fifteen seconds.
13	MS. MARIVEL: I think would be best. Thank you
14	so much.
15	CHAIR TAYLOR: Thank you.
16	PUBLIC COMMENT MODERATOR: All right. Now we will
17	have 075 and up next after that will be 060.
18	075, I'll be promoting you now. 075, it appears
19	that you do not have the connectivity at this time to do
20	the audio and video option. I'll be doing the audio
21	own audio only option at this time. If you'll please
22	follow the prompts to unmute.
23	MR. KANE: Okay. Thank you.
24	PUBLIC COMMENT MODERATOR: The floor is yours.
25	MR. KANE: Excellent. Thank you. This is regarding



senate district for east Ventura and San Fernando Valley.
 Hello, my name is Brian Kane and I'm a resident of
 Simi Valley here in Ventura County where my wife and I
 have lived for 32 years. I recently retired after 38
 years building space satellites, including your XM radio,
 and DIRECTV, and some other things.

7 I have been appointed to the executive board for 8 Simi Valley neighborhood council member for and I'm very 9 grateful to the commissioners for your tireless work to 10 improve our state's representation.

11 The senate district combined Simi, Thousand Oaks, 12 and some San Fernando Valley communities, and that looks 13 good, although I would add Santa Clarita and Stevenson 14 Ranch and maybe reallocate the portions of the San 15 Fernando Valley to make this district more homogenous. 16 And that's regarding the senate district.

Come to the assembly district, you know, we prefer to keep Simi, Moorpark, Thousand Oaks together. We also have Malibu. And with regard to Malibu, that's maybe not so homogenous. Certainly like all those folks down there and their beautiful coastline, but Simi, Moorpark, Thousand Oaks are a little more homogenous and -- and a bit dissimilar to Malibu.

I do respectly request that you revise the state assembly and senate, as well as congressional districts



1	in our area. As you revise these, that you keep Simi
2	Valley, Moorpark, Thousand Oaks, and Santa Clarita
3	together in one district. We have common interests and
4	demographics, including school districts, the aerospace
5	industry, and some of the topography of mountain, ridges,
6	and valleys. And that's important in terms of the
7	management of forestry and fire prevention.
8	I do believe that the San Fernando Valley
9	communities have common interests as well and would be
10	better served if they are kept together in respective
11	districts. Their common interests are schools under Los
12	Angeles Unified School District management. Their
13	traffic and safety and community commerce in cohesion
14	MR. MANOFF: Thirty seconds.
15	MR. KANE: and thank you. And keeping those
16	communities together with the revised district boundaries
17	will enable their representatives to identify and promote
18	issues important to the San Fernando Valley communities.
19	I appreciate your consideration of my request and
20	thank you
21	MR. MANOFF: Fifteen seconds.
22	MR. KANE: again for the work that you're doing
23	in our communities.
24	CHAIR TAYLOR: Thank you.
25	PUBLIC COMMENT MODERATOR: All right. Now we will
	,



1 have 060 and up next after that is 064.

2	I'd like to invite unique ID 047, 048, 050, 057, 072
3	to please use the raise hand button at the bottom of your
4	screen. It is session two and you do have a slot to make
5	comment during this session.

6 060, I'll be promoting you now. 060, you can now 7 enable your audio and video in the lower left corner of 8 your screen. If you'll please remind the mapper of the 9 district plan and region you would like to address, the 10 floor is yours.

11 (Indiscernible) Terry Supahan. MR. SUPAHAN: I am 12 the executive director of the True North Organizing 13 Network, a multi-race, multi-faith, social justice 14 organization. And I'm here to comment in the far 15 northwest corner of the state in Humboldt, Siskiyou 16 County state senate district map. I'm not speaking as 17 representing my organization but as an enrolled travel 18 member in the Karuk Tribe.

And in that specific corner of Humboldt County that has been moved into Siskiyou county's district, I want to believe that the commission was trying to respond in support of the -- the Karuk Tribe and -- and the Yurok Tribe also. It issued letters this past week. And that particular line that you see there, in attempting to -in attempting to create a support for the tribe's



1	ancestral territory actually makes a mistake. That that
2	line should remain in Humboldt County.
3	What the tribe was trying to do what the Karuk
4	Tribe was trying to do, as I understand it, was to move
5	that line west into Humboldt County so that the tribe
6	has properties, assets, ancestral territory that goes
7	east and west. But the mistake was that it moved
8	toward included that part there of western Siskiyou
9	County, when it really should have stayed in eastern
10	Humboldt County. Perfect.
11	Whoever is doing your maps is doing a great job.
12	You you folks are tireless. It was said from a
13	gentleman from Simi Valley you guys have been tireless.
14	We all want to thank you for for the effort. Thanks
15	for running the marathon with us. That's all.
16	CHAIR TAYLOR: Thank you.
17	PUBLIC COMMENT MODERATOR: And right now we will
18	have unique ID 064, and up next after that will be 076.
19	064, I'll be promoting you now. 064, you can now
20	enable your audio and video in the lower left corner of
21	your screen. If you will please remind the mapper of
22	what district plan and region you would like to address,
23	the floor is yours.
24	MS. MERRITT-BENNETT: Yeah, I'd like to address the
25	map for Senate District 12. I'm Pamela Merritt-Bennett



1	and I'm a member of the Merced Black Parallel School
2	Board. We are a community organization established to
3	ensure equitable access and protection in public
4	educational institutions for our African American, or
5	Black, students.
6	Specifically, we work parallel with local school
7	boards to close the educational opportunity gap, to
8	advocate for educational equity, and social and emotional
9	affirmation, as well as to improve academic outcomes for
10	African American students. The past two years are the
11	first time in my entire adult life that I have been able
12	to see the interests of children of color, especially
13	those in rural areas such as Merced County, brought to
14	the dais of the California Senate.
15	Furthermore, it happened only because the Black
16	Parallel School Board was able to work together with
17	other like-minded constituent groups in Senate District
18	12. This will no longer happen if Senate District 12 is
19	dissected as proposed. If any of District 12 is placed
20	with the foothills, the voting efficacy of the
21	marginalized voting groups, such as African American,
22	Latinx, and Southeast Asians, will be not just negatively
23	impacted, but completely nullified.
24	That consequence will last for a minimum of ten
25	years and maybe even decades longer. The larger



1	coalition of communities of interests that we've been
2	able to rally around school district, LCAP funding, and
3	broadband issues will have to be resurrected and that is
4	no minor feat. Monterey, Merced Counties, and other
5	agricultural areas in Senate District 12 have similar
6	enough interests to allow for at least some of the
7	concerns of African Americans to be seriously forwarded
8	to the state level of government.
9	Moving the line to the least pardon me. Moving
10	the line to the east is also not helpful in that it will
11	disrupt the new alliances that African American voters in
12	Merced County have been able to make with some Monterey
13	County voters.
14	African Americans
15	MR. MANOFF: Thirty seconds.
16	MS. MERRITT-BENNETT: make up only about six
17	percent of the population in the state, and even less in
18	rural areas, such as Central Valley. It has been
19	virtually impossible for us in the valley to elect
20	officials who would seriously consider our
21	MR. MANOFF: Fifteen seconds.
22	MS. MERRITT-BENNETT: concerns to the point that
23	they are actually fostered legislation around it. So we
24	would really appreciate your keeping as much of Senate
25	District 12 together as possible. And if you have to



	120
1	draw a line to my untrained eye, it might be down toward
2	the south and
3	CHAIR TAYLOR: Thank you.
4	PUBLIC COMMENT MODERATOR: All right. Now we will
5	have 076 and then up next after that will be 046.
6	076, I'll be promoting you now. 076, you can now
7	enable your audio and video in the lower left corner of
8	your screen. If you will please remind the mapper of
9	what district plan and region you would like to address,
10	the floor is yours.
11	MS. ERIKAT: San Diego County. Good evening,
12	everyone. My name is Jeanine Erikat. I'm a policy
13	associate with the Partnership for Advancement of New
14	Americans and have lived in San Diego for 25 years.
15	First, I want to thank you for your continued service and
16	thoughtful dedication to the process and the countless
17	hours you have spent listening to the public.
18	Today, I am calling on behalf of Black, African,
19	Arab, Middle Eastern, Muslim immigrant and refugee
20	communities in San Diego in the neighborhoods of City
21	Heights, La Mesa, Lemon Grove, southeast San Diego,
22	Spring Valley, and El Cajon. And I'll be speaking on
23	senate, assembly, and congressional maps since I was not
24	able to get appointment time on the other days.
25	As residents of City Heights, La Mesa, Lemon Grove,

126



1 southeast San Diego, Spring Valley, we have shared needs 2 such as increased affordable housing, equitable transportation access, language access, socioeconomic 3 status, wanting to see improved refugee resettlement, and 4 5 the decriminalization of our communities. In the senate draft maps, please protect and pair 6 7 the Black hubs community of interest in a similar manner 8 to the state assembly plan. I ask that you do not pair 9 City Heights with Humboldt or with coastal or downtown 10 San Diego communities. In the new assembly draft maps, I 11 ask that you keep the city of El Cajon whole and do not 12 pair us with Santee. When you split El Cajon, you are 13 splitting a significant community of interest, the Arab 14 community, who is already disenfranchised of being 15 invisible in the census. 16 I speak on behalf of the 50 -- of over 50,000 Arab 17 and Middle Eastern El Cajon residents when I urge you not 18 to split El Cajon. But instead, pair us with other BIPOC 19 and immigrant communities in the Mesa areas. 20 In the congressional draft map, City Heights is 21 split and paired with Santee. As I've shared, and many 22 others from San Diego have shared, City Heights and 2.3 Santee have no shared interests. 24 In draft -- in the new draft maps, I ask that you 25 keep all of City Heights and southeast whole and in a



1 district together, and I urge you to keep our communities 2 of interest together and give us a chance to bring change to our communities and to -- and to -- excuse me. 3 And to 4 take and to consider the maps presented by the California Black census and redistricting hub, which were informed 5 by countless months of community (indiscernible) --6 7 MR. MANOFF: Thirty seconds. MS. ERIKAT: -- testimony. Thank you for your time 8 9 and consideration of our community. Have a wonderful day 10 and I look forward to seeing the next draft maps. 11 CHAIR TAYLOR: Thank you. 12 PUBLIC COMMENT MODERATOR: And right now we will 13 have 046 and then up next after that will be 047. 14 046, I'll be promoting you now. 046, you can now 15 enable your audio and video in the lower left corner of 16 your screen. If you'll please remind the mapper of what 17 district plan you would like to address, and region, the 18 floor is yours. 19 MS. ARIANNA: Hi. Can you confirm you can hear me 20 okay? I'm on my mobile. 21 PUBLIC COMMENT MODERATOR: We sure can. 22 MS. ARIANNA: All right. Thank you. I am calling 23 for Fresno County and the state senate. Hi commission. 24 My name is Arianna, and I live in Merced in the Central 25 Valley. I want to discuss the draft senate maps for

128



Merced County. I'm a college student here in Merced and
 I have attended UC Merced.

3 Here in Central Valley, we are very proud of UC 4 It is a major pride point that after many years Merced. 5 of fighting and advocating, we got a UC campus. UC Merced is a major part of the culture here in the city of 6 7 Merced, Merced County, and Central Valley as a whole. So 8 it is really disappointing to see your draft ECA map, 9 where you put the college campus, the city, and the 10 entire county in a senate district with a bunch of 11 mountain counties that have nothing in common with the 12 Central Valley.

It is confusing because you have Merced with other 13 14 valley districts in your assembly and congress draft 15 maps. Merced belongs in a valley-based senate district 16 too. I ask that you do right by UC Merced students, the 17 residents of Merced, and the Central Valley Latino 18 community, and put us back in a senate district with our 19 fellow valley communities, not the Sierra's. 20 Many students in the Central Valley look to UC 21 Merced as their best chance to be the first in their 22 family to earn a college degree, especially Latino

23 families. You're biggest and most important obligation

- 24 in the Central Valley is to make strong and effective
- 25 Latino voting rights districts.



1	Part of the of that mission means you must bring
2	Merced back into a senate district with a valley floor.
3	I strongly urge the commission, in particular the two
4	valley commissioners, to work towards creating a stronger
5	Latino VRA district, and keeping our valley communities
6	out of districts with the Sierras. Look back at your
7	November 2nd maps as better options for the valley.
8	And I do apologize. I meant to say Merced County,
9	not Fresno County. Thank you so much for your time.
10	CHAIR TAYLOR: Thank you.
11	PUBLIC COMMENT MODERATOR: And right now we will
12	have 047 and up next after that will be 057.
13	047, I'll be promoting you now. 047, you can now
14	enable your audio and video in the lower left corner of
15	your screen. If you will please remind the mapper of
16	what district plan and region you would like to address,
17	the floor is yours.
18	MS. TURMAN: Hello. Can you guys hear me good?
19	PUBLIC COMMENT MODERATOR: We sure can.
20	MS. TURMAN: Okay. Thank you. I am going to talk
21	about Senate District 23, San Bernadino, Rialto, and
22	Fontana fluid accessibility. Hello, my name is Shakita
23	Turman (ph.) and I work in the city of San Bernadino and
24	I'm here to talk about the African American communities
25	in the cities of San Bernadino, Rialto, and Fontana.



1	Twee locking over the Dlock Web Conste men for the
1	I was looking over the Black Hub Senate map for the
2	Inland Empire and the commission's draft map and
3	personally, I support the Black Hubs map. Often, when
4	I'm driving to work in San Bernadino, I see people on the
5	street, holding up signs saying that they are hungry.
6	It's very sad to me. I, myself, am a mother of two young
7	kids and I'm often concerned if I will have enough money
8	to buy food for the month. It's important to me that my
9	family have good quality food to eat for the sake of
10	their health.
11	And San Bernadino, Rialto, and Fontana have common
12	concerns about food accessibility. For example, 88
13	percent of the people who live in San Bernadino have lack
14	of access to quality foods. And this becomes a burden to
15	our society because lack of proper diet can contribute to
16	malnutrition, heart disease, hypertension, and a lack of
17	other diseases.
18	Access to food is fundamental to human existence. I
19	believe in being a part of solutions and not just talking
20	about the problems. So my cousin and I, we did a pop up
21	shop where we gave backpacks filled with food to kids.
22	Our communities don't have grocery stores, like the more
23	affluent communities. This is why it is important that
24	you draw maps that keep our communities together so that
25	we can advocate for the importance of our community



1 needs.

2	The way the commissions have drafted the map for the
3	Senate District 23, it breaks up our communities of
4	interest and it dilutes our voices and limits our power
5	when it comes to addressing food accessibility.
6	I'm here to ask the commissions to keep our
7	communities together in your senate state maps for the
8	Inland Empire. I'm here to ask you to draw maps that
9	keep communities of interest together. Pair San
10	Bernadino with Rialto and the Black communities in
11	Fontana. This will protect the voting strength of the
12	African American communities who celebrate the same
13	culture events
14	MR. MANOFF: Thirty seconds.
15	MS. TURMAN: Juneteenth and Black History Month.
16	This will ensure that we can improve our access to food
17	accessibilities. Thank you for listening to me and thank
18	you for your time.
19	CHAIR TAYLOR: Thank you.
20	PUBLIC COMMENT MODERATOR: And right now we have 057
21	and up next after that will be 048.
22	057, I'll be promoting you now. 057, you can now
23	enable your audio and video in the lower left corner of
24	your screen. If you'll please remind the mapper of what
25	district plan and region you would like to address, the

ecribers

1 floor is yours.

2	MS. KAZNER: Thank you. The map I will be referring
3	to is Garden Grove, Westminster in Orange County.
4	CHAIR TAYLOR: Thank you. Go ahead please.
5	MS. KAZNER: Thank you. Good evening, members of
6	the commission. My name is Charlene Kazner, a resident
7	of Garden Grove. I am with Pacific Islander Health
8	Partnership, a non-profit organization which is based in
9	Garden Grove, and serves the native Hawaiian and Pacific
10	Islander communities, advocating for good health and
11	well-being.
12	Thank you, commissioners, for your dedication and
13	hard work on the redistricting process. It is important
14	that the cities of Garden Grove and Westminster be drawn
15	together as we are disproportionately low income. Many
16	households speak a language other than English, live in
17	multi-generational households, earn minimum wage, and
18	share the needs for social services and affordable
19	housing. There are numerous small businesses from faith-
20	based organizations and civic clubs that live in these
21	cities, and we urge you to keep them together on the map.
22	Pairing Garden Grove and Westminster with the beach
23	coast committees communities is not a good fit because
24	the majority of our community, our service workers, own
25	small businesses and earn low wages as compared to the

1	beach coast communities. Again, we would like to thank
2	the commission for your continued effort and hard work on
3	the redistricting process. Have a good evening.
4	CHAIR TAYLOR: You as well. Thank you.
5	PUBLIC COMMENT MODERATOR: And right now we will
6	have 048 and up next after that will be 050.
7	And I'd like to invite 072, you do have a an
8	appointment during this session, session number two. If
9	you would please use the raise your hand option at the
10	bottom of your screen.
11	048, I'll be promoting you now. 048, you can now
12	enable your audio and video in the lower left corner of
13	your screen. If you'll please remind the mapper of what
14	district plan and region you would like to address, the
15	floor is yours.
16	MS. LETICIA: Hello. Hi, my name's Leticia (ph.).
17	Thank you so much for the introduction. I'm going to be
18	referencing SD23, San Bernadino, Inland Empire.
19	My name's Leticia. Like I said, I'm a San Bernadino
20	nativ,e and I'm here to ask the commission to keep our
21	communities together and in your senate maps for the
22	Inland Empire, and most importantly to me, to draw maps
23	that keep communities of interest together.
24	I have a question. Can you guys see my video?
25	CHAIR TAYLOR: Yes, we can. Please go ahead.



1	MS. LETICIA: Okay. Great. I am currently working
2	as an in-home care provider and for the San Bernadino
3	County Superintendent of schools for over six years.
4	Today, I'm here to talk about the African American
5	community in the cities of San Bernadino, Rialto, and
6	Fontana.
7	I'm aware of both the Black Hubs commission map and
8	the commission's map. I am in the belief that the Black
9	Hub map is more uniform and in alignment with the needs
10	of my community of interest. I cannot see okay, yes.
11	San Bernadino is right on the right upper corner and this
12	is the map that was proposed by the hub. And it keeps us
13	all together in whole.
14	San Bernadino, Rialto, and Fontana, we all share
15	common concerns about education and the many schools in
16	our communities. I'm a widowed mother of six with four
17	children in attending schools in San Bernadino and
18	Rialto districts. My communities need increased access
19	to higher education and increased opportunities to afford
20	college.
21	The way the commission has drafted the map for
22	Senate District 23 breaks up my community and limits our
23	power when it comes to addressing quality education.
24	Please keep our communities of interest together. Pair
25	San Bernadino with Rialto and Fontana, and keep our



ecribers

	150
1	cities whole. This will ensure the protection of our
2	voting strength of the African American community, who
3	worship together, live together, and learn together.
4	And this will ensure that we can improve our access
5	to quality education. Thank you to the commission for
6	your time and your considerate
7	MR. MANOFF: Thirty seconds.
8	MS. LETICIA: Thank you.
9	CHAIR TAYLOR: Thank you.
10	And Katy, let's take that last caller before break.
11	PUBLIC COMMENT MODERATOR: Absolutely. Caller 050,
12	I'll be promoting you now. 050, you can now enable your
13	audio and video in the lower left corner of your screen,
14	and if you'll please remind the mapper of what region
15	you'd like to discuss, the floor is yours.
16	MS. BODIE: Yes, hi. I will be talking about San
17	Bernardino and the Inland Empire.
18	Hi. My name is Lakisha my name is Lakisha Bodie
19	(ph.), and I am a mother of seven, and education is very
20	important to me. If my children don't have a good
21	education, chances are they will not be able to earn a
22	good job, making livable wages.
23	I live in San Bernardino, and all of our communities
24	in the Inland Empire have common concerns about the need
25	for quality jobs. The lack of jobs they offer that

136



1	are offering livable wages in our communities. It is
2	very troubling to many people in our communities who work
3	full time, 40, 50, 60 hours a week and still can't make
4	ends meet.
5	I compare the Black Hubs map for the Inland Empire
6	with your maps, and I support the Black Hubs map. The
7	way the commission has drafted the Senate map for the IE
8	separates our communities of interest and (indiscernible)
9	power.
10	When it comes to addressing quality jobs, I am here
11	to ask the commission to keep our community together in
12	your senate maps for the IE of Inland Empire.
13	I am here to ask you to draw maps that keep
14	communities of interest together. Please pair San
15	Bernardino, Rialto, and our Black communities and Fontana
16	together. This will ensure the protection of the voting
17	strength of the African American communities, who share a
18	common culture and celebrate cultures such as Kwanzaa.
19	This will ensure that we can improve our access to
20	quality jobs. Thank you.
21	CHAIR TAYLOR: Thank you. And at this time, we will
22	pause to go to a meal break or a lunch break. We will
23	return at 6:45. As a reminder, if you're calling without
24	an appointment, please do not hang up, as you will lose
25	your place in line. So hang on. We are eager to get to

137

	138
1	your calls as well.
2	And with that, we'll return at 6:45. Thank you.
3	(Whereupon, a recess was held from 6:16 p.m. until
4	6:45 p.m.)
5	CHAIR TAYLOR: Welcome back to public input. Hope
6	everyone is refreshed and ready for the evening push.
7	Could I have the Spanish interpreter provide our language
8	line number oh, I'm sorry. Yes. Could I have the
9	Spanish interpreter provide our language line number
10	where the public can listen to today's meeting in
11	Spanish?
12	THE INTERPRETER: Hi, Chair. This is Margarita, the
13	Spanish interpreter. Did you want the full call-in
14	instructions?
15	CHAIR TAYLOR: No, just the
16	THE INTERPRETER: Not the
17	CHAIR TAYLOR: Correct, same as the beginning.
18	THE INTERPRETER: Okay. Sounds good. (Spanish
19	spoken). Thank you.
20	CHAIR TAYLOR: Gracias. Thank you.
21	We're going to pick up where we left off with our
22	registered callers. When we complete those, we'll move
23	into public comment.
24	Back in your capable hands, Katy.
25	PUBLIC COMMENT MODERATOR: Thank you, Chair.

1	Welcome to the draft map feedback session. If you have
2	not done so already and if you have a unique ID that ends
3	anywhere from 001 through 099, please use the raise hand
4	button at the bottom of your screen. You will be
5	identified by your assigned unique ID number received in
6	your invite for this session. When it is your turn to
7	speak, I will promote you to have the ability to enable
8	your own video and/or audio in your lower left corner of
9	your screen. Public input time limit is two minutes and
10	thirty seconds. You will receive a verbal warning at
11	thirty seconds and fifteen seconds remaining in your
12	speaking time. There will also be an active timer on the
13	screen for your convenience.
14	When you start your input, please identify which
15	district plan and region you will be providing input on.
16	And one more time, please use the raise hand button at
17	the bottom of your screen to enter the comment queue
18	line, indicating you are present and ready to comment.
19	And that is for any unique ID number ending from 001
20	through 099.
21	We will be starting out with unique ID 087 and then
22	up next after that will be 084.
23	087, I will be promoting you now. 087, you can now
24	enable your audio and video in the lower left corner of
25	your screen. If you will please remind the mapper of



ecribers

what district plan and region you would like to address.
 The floor is yours.

3	MS. CHARCO: Perfect. Hello, my name is Ana Charco
4	and I am the program associate for the Community
5	Engagement and Advocacy Department at Latino Health
6	Access, which is located in Santa Ana, in Orange County.
7	Latino Health Access have been proudly working alongside
8	community residents for 27 years to improve the social
9	determinance of health in our city. We appreciate all
10	the long the hours you and the line drawers have put into
11	balancing so many diverse communities of interest
12	throughout the state. Santa Ana is primarily composed of
13	low-income and mixed immigration status Latinx families.
14	Many of the families include undocumented U.S. residents
15	and citizens family members.
16	They are extremely hardworking families, but with
17	many employed in essential jobs, that are often
18	overlooked and underpaid. This makes affordable housing
19	difficult, as more than 80 percent of our residents in
20	Santa Ana are tending to spending the majority of
21	their of their incomes in rent.
22	The city includes numerous communities of interest,
23	including immigrants, low-income families, families
24	without medical insurance, and mixed immigration status.
25	These communities of interest are shared with those in

www.escribers.net | 800-257-0885

e

cribers

1 west Anaheim and south Fullerton, who also share the need 2 for equitable and affordable housing, and need for social resources and services. 3

I also want to acknowledge and thank you for drawing 4 a VRA district around Latinx communities in Orange 5 County. In central Orange County, we truly appreciate 6 7 the Commission's shift towards a configuration similar to 8 federal Voting Rights Act in districts at the assembly 9 and congressional levels, like those levels -- like those 10 levels in the senate, together align with (audio 11 interference) -- like those levels draws the Santa Ana 12 community of interest together with the line with South 13 Fullerton and West Anaheim communities of interest. 14 These communities have numerous shared interests, 15 including the need for affordable housing, and common 16 concerns with policing and immigration performance, as 17 well as need to be heard and be accounted for. 18 We do not -- we do want to flag that this district 19 divides two other communities of interest, the Korean 20 American communities of interest in north Buena Park and 21 northwest Fullerton, as well as the La Mesa community 22 spanning south of Buena Park, La Palma, and Cypress in --2.3 MR. MANOFF: Thirty seconds. 24 MS. CHARCO: -- Orange County, and Cerritos and 25



(indiscernible) in L.A. County. We want to emphasize

1	that any changes to the map should be made without major
2	changes to the district in and around Santa Ana, west
3	Anaheim, and south Fullerton. If you're almost there
4	in Orange County
5	MR. MANOFF: Fifteen seconds.
6	MS. CHARCO: and we wouldn't want to take steps
7	back backwards. Once again, thank you for your time,
8	hard hard work and dedication in taking our
9	testimonies in consideration. Thank you.
10	CHAIR TAYLOR: Thank you.
11	PUBLIC COMMENT MODERATOR: And right now, we will
12	have 084 and up next after that will be 096.
13	084, I'll be promoting you now. 084, you can now
14	enable your audio and video in the lower left corner of
15	your screen. If you'll please remind the mapper of what
16	district and region you would like to address. The floor
17	is yours.
18	MS. VALENCIA: Hi, hello. I'm addressing Santa Ana,
19	in Orange County. Can you guys hear me?
20	PUBLIC COMMENT MODERATOR: We sure can.
21	MS. VALENCIA: Hello?
22	PUBLIC COMMENT MODERATOR: We can hear you.
23	MS. VALENCIA: Okay. Thank you. Hi, my name is
24	Maria okay. Thank you. My name is Maria Sela (ph.)
25	Valencia. I am a Santa Ana resident and a community



	143
1	organizer with Orange County Congregations Community
2	Organization. So the area that I'm addressing is Santa
3	Ana, in Orange County.
4	OCCCO works with congregations and community leaders
5	across the county on issues of housing and immigration
6	and education.
7	First of all, I would like to thank and acknowledge
8	the hard work of the Commission. I would like to uplift
9	the importance of Santa Ana's Latinx community. This is
10	a community that is low-income, immigrant mixed status,
11	and monolingual households. Another concern for this
12	community is affordable housing. The majority of the
13	residents are rent burdened. The the same can be said
14	for both west Anaheim and south Fullerton.
15	Overall, the state senate draft map looks pretty
16	good for Orange County. In central Orange County, we
17	truly appreciate the Commission's recent shift towards a
18	configuration similar to federal Voting Rights Act
19	districts at the assembly and congressional levels. Like
20	those levels, the senate district draws Santa Ana
21	community of interest together. These communities have
22	numerous shared interests, including the need for
23	affordable housing, and common concerns with policing and
24	immigration enforcement.
25	We do want to flag this district divides two other

1 communities of interest. The Korean American in no	rth
2 Buena Park and northwest Fullerton, as well as the	AMEMSA
3 communities spanning the south Buena Park, La Palma	and
4 Cypress, in Orange County, and Cerritos and Artesia	, in
5 Los Angeles County. We want to emphasize that any	
6 changes to the map should be made without major cha	nges
7 to the district in and around Santa Ana, west Anahe	im,
8 and Fullerton. We would also, in in Orange Coun	ty, we
9 wouldn't want to take we're almost there in Oran	ge
10 County and we wouldn't want to take steps backwards	
11 Again, thank you for your time. And we apprec	iate
12 all this effort that you guys are doing. Thank you	SO
13 much.	
14 CHAIR TAYLOR: Thank you.	
15 PUBLIC COMMENT MODERATOR: And right now, we w	ill
16 have 096 and up next after that will be 090.	
17 096, I'll be promoting now. 096, you can now	enable
18 your audio and video in the lower left corner of yo	ır
19 screen. If you'll please remind the mapper of what	
20 district plan and region you would like to address.	The
21 floor is yours.	
22 MS. MARGARET: Thank you so much. I'm Margare	t. I
23 live in Marin County and I'm addressing the SD and	CD
24 north coast map draft map. I've lived in Marin	for
25 over 45 years. I'm an avid mountain biker and hike	



1	hiker, but what has kept me here for all these years is
2	the coast.
3	I share with the residents up the north coast to the
4	Oregon border one common value, and that is that the
5	coast be protected. We support the regulation of
6	industries to ensure its preservation, and we endorse new
7	legislation to address the challenges, like climate
8	change, and we expect our legislators to prioritize the
9	coastline. It's vital that we have cohesive
10	representation and leadership.
11	For several years, I commuted to Healdsburg in
12	Sonoma County for work. And I have seen the many
13	expansions and improvements in Highway 101 that have
14	served that region's growth and gee whiz, I wish I could
15	have used the SMART train then to commute.
16	The SMART train, over the past few years, has
17	deepened the connection between Marin and Sonoma County,
18	and will do so more as it expands over the next ten
19	years. I've spent some time watching your meetings and
20	I'm so impressed to see the evolution and the creative
21	solutions. One change which particularly stands out is
22	how you reduced the splits in Sonoma County from three to
23	two.
24	I'll conclude by saying how deeply grateful I am for
25	your proposed maps for the North Bay. You truly listened



1 to the intersecting needs of the North Bay region. And 2 while you might need to make some small changes, you have 3 followed our natural north-south configuration, and 4 you've respected our communities of interest. Thank you, 5 thank you, and thank you for all your efforts. CHAIR TAYLOR: 6 Thank you. 7 PUBLIC COMMENT MODERATOR: And right now, we will 8 have 090 and up next after that will be 082. 9 090, I'll be promoting you now. 090, you can now 10 enable your audio and video in the lower left corner of 11 your screen. If you'll please remind the mapper of what 12 district plan and region you would like to address. The 13 floor is yours. 14 Hi. I'm going to address Orange MR. AL-DABBAGH: 15 County. My name is Rashad Al-Dabbagh. I live in Tustin, 16 and I'm here on behalf of the Arab American Civic 17 Council, based in Anaheim's Little Arabia District. The 18 Arab American Civic Council is also a member of the 19 People's Redistricting Alliance. Thank you for your hard 20 work over the past few months. 21 Our community is the Arab, Middle Eastern, Muslim, 22 South Asian communities. The AMEMSA communities are an 23 integral part of the state. For our communities, it's 24 important to keep Buena Park south of the 5 freeway, La 25 Palma and Cypress in Orange County, and Cerritos and



1	Artesia in Los Angeles County together. Overall, the
2	state senate draft map looks pretty good for Orange
3	County. We truly appreciate the Commission's recent
4	shift in and around the Santa Ana area toward a
5	configuration similar to the federal Voting Rights Act
6	district at the assembly and congressional levels, and
7	are pleased that Little Arabia in Anaheim is whole in
8	that district.
9	We do want to flag that this district divides the
10	AMEMSA, the Arab, Muslim, Middle Eastern, and South Asi

1 ian 11 communities, spanning south Buena Park, La Palma, and 12 Cypress, in Orange County; and Cerritos and Artesia, in 13 Los Angeles County. While the AMEMSA community would 14 prefer to remain whole in an Orange County-based 15 district, community leaders recognize that Cerritos and 16 Artesia have been drawn into a required, adjacent Los 17 Angeles-based VRA district. We want to emphasize that 18 any changes to the map should be made without major 19 changes to the district in and around Santa Ana, west 20 Anaheim, and south Fullerton. You're almost there in 21 Orange County and we wouldn't want to take steps 22 backwards. Thank you. 2.3 CHAIR TAYLOR: Thank you. 24

MALE SPEAKER: Seriously.

25 PUBLIC COMMENT MODERATOR: And right now, we have




1082 and up next after that will be 081.2082, I'll be promoting now. 082, you can now enable3your audio and video in the lower left corner of your4screen. If you'll please remind the mapper of what5district plan and region you would like to address today.6The floor is yours.7MS. NIMMERS: I'm talking about assembly for San8Joaquin County, particularly around the Stockton area.9Should I begin?10MR. MANOFF: Yes. Go ahead, please.11MS. NIMMERS: Okay. Good evening, Commissioners.12My name is Kristin Nimmers. I'm the organizing13coordinator with the Black Census and Redistricting Hub,14working with our coalition partners in Central Valley.15I'm calling to provide feedback on maps in the assembly16level for San Joaquin County, particularly Stockton and17the surrounding communities of August, Garden Acres, and18Morada.19It's appreciated that the Commission has kept20Stockton whole, which is significant and protects low-21income black and brown communities that are significantly22impacted by poverty, historic disinvestment in their23communities and schools, low life expectancy rates,24environmental issues, and over-policing. However, the25Commission's current line cut through black communities		
your audio and video in the lower left corner of your screen. If you'll please remind the mapper of what district plan and region you would like to address today. The floor is yours. MS. NIMMERS: I'm talking about assembly for San Joaquin County, particularly around the Stockton area. Should I begin? MR. MANOFF: Yes. Go ahead, please. MS. NIMMERS: Okay. Good evening, Commissioners. My name is Kristin Nimmers. I'm the organizing coordinator with the Black Census and Redistricting Hub, working with our coalition partners in Central Valley. I'm calling to provide feedback on maps in the assembly level for San Joaquin County, particularly Stockton and the surrounding communities of August, Garden Acres, and Morada. I's appreciated that the Commission has kept Stockton whole, which is significant and protects low- income black and brown communities that are significantly impacted by poverty, historic disinvestment in their communities and schools, low life expectancy rates, environmental issues, and over-policing. However, the	1	082 and up next after that will be 081.
<ul> <li>screen. If you'll please remind the mapper of what</li> <li>district plan and region you would like to address today.</li> <li>The floor is yours.</li> <li>MS. NIMMERS: I'm talking about assembly for San</li> <li>Joaquin County, particularly around the Stockton area.</li> <li>Should I begin?</li> <li>MR. MANOFF: Yes. Go ahead, please.</li> <li>MS. NIMMERS: Okay. Good evening, Commissioners.</li> <li>My name is Kristin Nimmers. I'm the organizing</li> <li>coordinator with the Black Census and Redistricting Hub,</li> <li>working with our coalition partners in Central Valley.</li> <li>I'm calling to provide feedback on maps in the assembly</li> <li>level for San Joaquin County, particularly Stockton and</li> <li>the surrounding communities of August, Garden Acres, and</li> <li>Morada.</li> <li>It's appreciated that the Commission has kept</li> <li>Stockton whole, which is significant and protects low-</li> <li>income black and brown communities that are significantly</li> <li>impacted by poverty, historic disinvestment in their</li> <li>communities and schools, low life expectancy rates,</li> <li>environmental issues, and over-policing. However, the</li> </ul>	2	082, I'll be promoting now. 082, you can now enable
<ul> <li>district plan and region you would like to address today.</li> <li>district plan and region you would like to address today.</li> <li>The floor is yours.</li> <li>MS. NIMMERS: I'm talking about assembly for San</li> <li>Joaquin County, particularly around the Stockton area.</li> <li>Should I begin?</li> <li>MR. MANOFF: Yes. Go ahead, please.</li> <li>MS. NIMMERS: Okay. Good evening, Commissioners.</li> <li>My name is Kristin Nimmers. I'm the organizing</li> <li>coordinator with the Black Census and Redistricting Hub,</li> <li>working with our coalition partners in Central Valley.</li> <li>I'm calling to provide feedback on maps in the assembly</li> <li>level for San Joaquin County, particularly Stockton and</li> <li>the surrounding communities of August, Garden Acres, and</li> <li>Morada.</li> <li>It's appreciated that the Commission has kept</li> <li>Stockton whole, which is significant and protects low-</li> <li>income black and brown communities that are significantly</li> <li>impacted by poverty, historic disinvestment in their</li> <li>communities and schools, low life expectancy rates,</li> <li>environmental issues, and over-policing. However, the</li> </ul>	3	your audio and video in the lower left corner of your
<ul> <li>6 The floor is yours.</li> <li>7 MS. NIMMERS: I'm talking about assembly for San</li> <li>8 Joaquin County, particularly around the Stockton area.</li> <li>9 Should I begin?</li> <li>10 MR. MANOFF: Yes. Go ahead, please.</li> <li>11 MS. NIMMERS: Okay. Good evening, Commissioners.</li> <li>12 My name is Kristin Nimmers. I'm the organizing</li> <li>13 coordinator with the Black Census and Redistricting Hub,</li> <li>14 working with our coalition partners in Central Valley.</li> <li>15 I'm calling to provide feedback on maps in the assembly</li> <li>16 level for San Joaquin County, particularly Stockton and</li> <li>17 the surrounding communities of August, Garden Acres, and</li> <li>18 Morada.</li> <li>19 It's appreciated that the Commission has kept</li> <li>20 Stockton whole, which is significant and protects low-</li> <li>income black and brown communities that are significantly</li> <li>impacted by poverty, historic disinvestment in their</li> <li>communities and schools, low life expectancy rates,</li> <li>environmental issues, and over-policing. However, the</li> </ul>	4	screen. If you'll please remind the mapper of what
<ul> <li>MS. NIMMERS: I'm talking about assembly for San</li> <li>Joaquin County, particularly around the Stockton area.</li> <li>Should I begin?</li> <li>MR. MANOFF: Yes. Go ahead, please.</li> <li>MS. NIMMERS: Okay. Good evening, Commissioners.</li> <li>My name is Kristin Nimmers. I'm the organizing</li> <li>coordinator with the Black Census and Redistricting Hub,</li> <li>working with our coalition partners in Central Valley.</li> <li>I'm calling to provide feedback on maps in the assembly</li> <li>level for San Joaquin County, particularly Stockton and</li> <li>the surrounding communities of August, Garden Acres, and</li> <li>Morada.</li> <li>It's appreciated that the Commission has kept</li> <li>Stockton whole, which is significant and protects low-</li> <li>income black and brown communities that are significantly</li> <li>impacted by poverty, historic disinvestment in their</li> <li>communities and schools, low life expectancy rates,</li> <li>environmental issues, and over-policing. However, the</li> </ul>	5	district plan and region you would like to address today.
<ul> <li>Joaquin County, particularly around the Stockton area.</li> <li>Should I begin?</li> <li>MR. MANOFF: Yes. Go ahead, please.</li> <li>MS. NIMMERS: Okay. Good evening, Commissioners.</li> <li>My name is Kristin Nimmers. I'm the organizing</li> <li>coordinator with the Black Census and Redistricting Hub,</li> <li>working with our coalition partners in Central Valley.</li> <li>I'm calling to provide feedback on maps in the assembly</li> <li>level for San Joaquin County, particularly Stockton and</li> <li>the surrounding communities of August, Garden Acres, and</li> <li>Morada.</li> <li>It's appreciated that the Commission has kept</li> <li>Stockton whole, which is significant and protects low-</li> <li>income black and brown communities that are significantly</li> <li>impacted by poverty, historic disinvestment in their</li> <li>communities and schools, low life expectancy rates,</li> <li>environmental issues, and over-policing. However, the</li> </ul>	6	The floor is yours.
<ul> <li>9 Should I begin?</li> <li>10 MR. MANOFF: Yes. Go ahead, please.</li> <li>11 MS. NIMMERS: Okay. Good evening, Commissioners.</li> <li>12 My name is Kristin Nimmers. I'm the organizing</li> <li>13 coordinator with the Black Census and Redistricting Hub,</li> <li>14 working with our coalition partners in Central Valley.</li> <li>15 I'm calling to provide feedback on maps in the assembly</li> <li>16 level for San Joaquin County, particularly Stockton and</li> <li>17 the surrounding communities of August, Garden Acres, and</li> <li>18 Morada.</li> <li>19 It's appreciated that the Commission has kept</li> <li>20 Stockton whole, which is significant and protects low-</li> <li>21 income black and brown communities that are significantly</li> <li>22 impacted by poverty, historic disinvestment in their</li> <li>23 communities and schools, low life expectancy rates,</li> <li>24 environmental issues, and over-policing. However, the</li> </ul>	7	MS. NIMMERS: I'm talking about assembly for San
<ul> <li>MR. MANOFF: Yes. Go ahead, please.</li> <li>MS. NIMMERS: Okay. Good evening, Commissioners.</li> <li>My name is Kristin Nimmers. I'm the organizing</li> <li>coordinator with the Black Census and Redistricting Hub,</li> <li>working with our coalition partners in Central Valley.</li> <li>I'm calling to provide feedback on maps in the assembly</li> <li>level for San Joaquin County, particularly Stockton and</li> <li>the surrounding communities of August, Garden Acres, and</li> <li>Morada.</li> <li>It's appreciated that the Commission has kept</li> <li>Stockton whole, which is significant and protects low-</li> <li>income black and brown communities that are significantly</li> <li>impacted by poverty, historic disinvestment in their</li> <li>communities and schools, low life expectancy rates,</li> <li>environmental issues, and over-policing. However, the</li> </ul>	8	Joaquin County, particularly around the Stockton area.
MS. NIMMERS: Okay. Good evening, Commissioners. My name is Kristin Nimmers. I'm the organizing coordinator with the Black Census and Redistricting Hub, working with our coalition partners in Central Valley. I'm calling to provide feedback on maps in the assembly level for San Joaquin County, particularly Stockton and the surrounding communities of August, Garden Acres, and Morada. I It's appreciated that the Commission has kept Stockton whole, which is significant and protects low- income black and brown communities that are significantly impacted by poverty, historic disinvestment in their communities and schools, low life expectancy rates, environmental issues, and over-policing. However, the	9	Should I begin?
My name is Kristin Nimmers. I'm the organizing coordinator with the Black Census and Redistricting Hub, working with our coalition partners in Central Valley. I'm calling to provide feedback on maps in the assembly level for San Joaquin County, particularly Stockton and the surrounding communities of August, Garden Acres, and Morada. It's appreciated that the Commission has kept Stockton whole, which is significant and protects low- income black and brown communities that are significantly impacted by poverty, historic disinvestment in their communities and schools, low life expectancy rates, environmental issues, and over-policing. However, the	10	MR. MANOFF: Yes. Go ahead, please.
<pre>13 coordinator with the Black Census and Redistricting Hub, 14 working with our coalition partners in Central Valley. 15 I'm calling to provide feedback on maps in the assembly 16 level for San Joaquin County, particularly Stockton and 17 the surrounding communities of August, Garden Acres, and 18 Morada. 19 It's appreciated that the Commission has kept 20 Stockton whole, which is significant and protects low- 21 income black and brown communities that are significantly 22 impacted by poverty, historic disinvestment in their 23 communities and schools, low life expectancy rates, 24 environmental issues, and over-policing. However, the</pre>	11	MS. NIMMERS: Okay. Good evening, Commissioners.
14 working with our coalition partners in Central Valley. 15 I'm calling to provide feedback on maps in the assembly 16 level for San Joaquin County, particularly Stockton and 17 the surrounding communities of August, Garden Acres, and 18 Morada. 19 It's appreciated that the Commission has kept 20 Stockton whole, which is significant and protects low- 21 income black and brown communities that are significantly 22 impacted by poverty, historic disinvestment in their 23 communities and schools, low life expectancy rates, 24 environmental issues, and over-policing. However, the	12	My name is Kristin Nimmers. I'm the organizing
15 I'm calling to provide feedback on maps in the assembly 16 level for San Joaquin County, particularly Stockton and 17 the surrounding communities of August, Garden Acres, and 18 Morada. 19 It's appreciated that the Commission has kept 20 Stockton whole, which is significant and protects low- 21 income black and brown communities that are significantly 22 impacted by poverty, historic disinvestment in their 23 communities and schools, low life expectancy rates, 24 environmental issues, and over-policing. However, the	13	coordinator with the Black Census and Redistricting Hub,
16 level for San Joaquin County, particularly Stockton and 17 the surrounding communities of August, Garden Acres, and 18 Morada. 19 It's appreciated that the Commission has kept 20 Stockton whole, which is significant and protects low- 21 income black and brown communities that are significantly 22 impacted by poverty, historic disinvestment in their 23 communities and schools, low life expectancy rates, 24 environmental issues, and over-policing. However, the	14	working with our coalition partners in Central Valley.
17 the surrounding communities of August, Garden Acres, and 18 Morada. 19 It's appreciated that the Commission has kept 20 Stockton whole, which is significant and protects low- 21 income black and brown communities that are significantly 22 impacted by poverty, historic disinvestment in their 23 communities and schools, low life expectancy rates, 24 environmental issues, and over-policing. However, the	15	I'm calling to provide feedback on maps in the assembly
Morada. It's appreciated that the Commission has kept Stockton whole, which is significant and protects low- income black and brown communities that are significantly impacted by poverty, historic disinvestment in their communities and schools, low life expectancy rates, environmental issues, and over-policing. However, the	16	level for San Joaquin County, particularly Stockton and
19 It's appreciated that the Commission has kept 20 Stockton whole, which is significant and protects low- 21 income black and brown communities that are significantly 22 impacted by poverty, historic disinvestment in their 23 communities and schools, low life expectancy rates, 24 environmental issues, and over-policing. However, the	17	the surrounding communities of August, Garden Acres, and
20 Stockton whole, which is significant and protects low- 21 income black and brown communities that are significantly 22 impacted by poverty, historic disinvestment in their 23 communities and schools, low life expectancy rates, 24 environmental issues, and over-policing. However, the	18	Morada.
21 income black and brown communities that are significantly 22 impacted by poverty, historic disinvestment in their 23 communities and schools, low life expectancy rates, 24 environmental issues, and over-policing. However, the	19	It's appreciated that the Commission has kept
<pre>22 impacted by poverty, historic disinvestment in their 23 communities and schools, low life expectancy rates, 24 environmental issues, and over-policing. However, the</pre>	20	Stockton whole, which is significant and protects low-
23 communities and schools, low life expectancy rates, 24 environmental issues, and over-policing. However, the	21	income black and brown communities that are significantly
24 environmental issues, and over-policing. However, the	22	impacted by poverty, historic disinvestment in their
	23	communities and schools, low life expectancy rates,
25 Commission's current line cuts through black communities	24	environmental issues, and over-policing. However, the
	25	Commission's current line cuts through black communities

148



1	in August, Garden Acres, and Morada, which face similar
2	issues and are connected to Stockton, and should be kept
3	whole and within the same district as Stockton.
4	The Commission should shift the western boundary of
5	the assembly district to fully capture those communities,
6	keeping them whole and united. It's important that these
7	communities are kept together, so that they can address
8	these collective issues facing all of them. Thank you
9	for your time and consideration of this input.
10	CHAIR TAYLOR: Thank you.
11	PUBLIC COMMENT MODERATOR: And right now, we have
12	081 and then up next after that will be 093.
13	081, I'll be promoting now. 081, you can now enable
14	your audio and video in the lower left corner of your
15	screen. If you'll please remind the mapper of what
16	district plan and region you would like to address. The
17	floor is yours.
18	MS. WONG: Hi and good evening. I'd like to go to
19	El Monte in the San Gabriel Valley region, in Los Angeles
20	County.
21	MR. MANOFF: Thank you. Go ahead, please.
22	MS. WONG: Great. Good evening. My name is Amy
23	Wong. I live in El Monte and work at Active San Gabriel
24	Valley, a community-based nonprofit at advancing
25	environmental justice in the SGV.



1	I'd like to, first, thank the Commission for keeping
2	El Monte and south El Monte grouped together at the
3	senate and congressional levels. El Monte and south El
4	Monte are working class environmental justice communities
5	ranked in the top ten percent most pollution burdened in
6	the state, so it's important for us to stay united.
7	At the assembly level, I do appreciate that El Monte
8	is included in the west San Gabriel Valley API-majority
9	district, as we do have a sizable API population. I
10	recommend switching Pico Rivera with La Puente Valley
11	region. This includes La Puente, Avocado Heights,
12	Bassett, south San Jose Hills, and unincorporated
13	Whittier, and unincorporated La Puente Valley. Pico
14	Rivera is not recognized as part of the San Gabriel
15	Valley, whereas La Puente Valley region is.
16	I'd also like to provide comment on the draft
17	congressional districts. The draft map divides the Asian
18	American Pacific Islander community in the west San
19	Gabriel Valley and dilutes our voting power. This is
20	unacceptable.
21	The Commission needs to unite Monterey Park,
22	Alhambra, and Rosemead with other neighboring API-
23	majority cities, like San Gabriel, Temple City, and
24	Arcadia. I urge you to support the November 2nd
25	congressional visualizations as a solution. In this way,
	4

1	our park board communities can continue organizing on
2	environmental justice issues, like more resources for our
3	San Gabriel mountains.
4	Community organizing is what led to the mountains
5	gaining national monument status in 2014. Excluding our
6	community from the mountains makes it difficult for us to
7	have a say in how the mountains are managed and
8	protected. The only way our community can have
9	meaningful influence over their federal public lands is
10	to have a member of congress who represents them, and who
11	has a public land in their congressional district. The
12	November 2nd visualization should be adjusted so several
13	congressional districts extend north into the Angeles
14	National Forest. SFV1102
15	MR. MANOFF: Thirty seconds.
16	MS. WONG: and GLEN2 (ph.) BA1102 should be
17	extended as far north as possible into the forest, and a
18	kilometer of national forest should be added north of
19	Azusa to COV1102. Azusa is a gateway city to the forest,
20	with Highway 39 as a
21	MR. MANOFF: Fifteen.
22	MS. WONG: main corridor. Thank you so much and
23	have a good evening.
24	CHAIR TAYLOR: Thank you.
25	PUBLIC COMMENT MODERATOR: And right now, we will



1	have 093 and then up next after that will be 094.
2	I'd like to invite unique ID 080, 072, 081, and
3	083 I apologize, 091 to please use the raise hand
4	button at the bottom of your screen, as it is your
5	session to give comment.
6	Right now, we have 093; I'll be promoting you. 093,
7	you can now enable your audio and video in the lower left
8	corner of your screen. If you'll please remind the
9	mapper of what district plan and region you would like to
10	address. The floor is yours. Unique ID 093, you should
11	be seeing an unmute prompt in the center of your screen.
12	MS. RAMOS-ANDERSON: Thank you. My name is
13	PUBLIC COMMENT MODERATOR: The floor is yours.
14	MS. RAMOS-ANDERSON: My name is Patricia Ramos-
15	Anderson, I'm with LULAC. I'm president of the Merced
16	County Council 3072. Historically, communities of
17	interest in Merced County include San Benito County,
18	Madera, Fresno County, and Monterey County. They've
19	created an environment of all for one and one for all,
20	and (indiscernible) engagement. This has brought about
21	change within this region.
22	Key points: communities of interest is vital in
23	addressing the minority vote, according to the Voting
24	Rights Act, especially, rural, multi-cultural,
25	agriculture communities from Pacheco Pass, both sides of




1	Merced County and again, our other communities of
2	interest.
3	Two, the issues have been health, education, water,
4	labor, addressing inequities of infrastructure
5	improvements, especially in our unincorporated
6	communities.
7	A third one, the proposed map does not reflect
8	inclusion, but division within both sides of the Pacheco
9	Pass. Merced County, including San Benito County and the
10	other Fresno County and Madera. Merced has nothing in
11	common with Ione, Mono, Amador Counties and the counties,
12	and also with Monterrey. We have San Bernardino, Madera,
13	and Fresno as counties, which make up our communities of
14	interest.
15	More importantly, we have to also include the City
16	of Salinas; it's very key. The proposed map work in SD12
17	absolutely works against the spirit of the Voting Rights
18	Act and real intent of communities of interest to
19	indemnify identify and address their issues, and also
20	elect a representative of their choice.
21	The 2020 census data confirms a significant
22	demographic changes that continue to transform Merced
23	County. Latinos comprise 33 percent of the total
24	population 1990 comprise to 62 percent. Latinos are now
25	approaching two-thirds of the county population.
	1

153



1	In closing, while the Latino population has
2 i	ncreased dramatically in the past 30 years,
3 0	opportunities for disadvantaged populations to elect
4 с	andidates of their choice has not kept up to pace. The
5 F	air Maps Act of 2019 and the Federal Voting Act
6 V.	'RA we need to do more to than to maintain the
7 s	tatus quo. And simply remove move a few censuses
8 t	racts between districts, but in this case
9	MR. MANOFF: Thirty seconds.
10	MS. RAMOS-ANDERSON: remove half the county of
11 M	lerced. This proposed map absolutely does not meet the
12 c	community of interest and will do more to maintain the
13 s	tatus quo. While we must keep the Merced County intact
14 w	ith other communities of interest in San Ber
15 i	ncluding San Benito County, Madera, Fresno County, and
16 M	ladera in SE12
17	MR. MANOFF: Ten seconds.
18	MS. RAMOS-ANDERSON: and includes Sacramento.
19 T	hank you very much for your time. We must work together
20 a	nd support and be inclusive and not divisive, and the
21 p	olan is divisive at this
22	CHAIR TAYLOR: Thank you.
23	PUBLIC COMMENT MODERATOR: And right now, we will
24 h	ave 094 and up next after that will be 083.
25	094, I'll be promoting now. 094, you can now enable



1	your audio and video in the lower left corner of your
2	screen. If you'll please remind the mapper of what
3	district plan and region you would like to discuss. The
4	floor is yours.
5	FEMALE SPEAKER: Thank you very much. Good evening
6	to the committee and thank you for the opportunity to
7	speak to you regarding the proposed map. I'm a 35-year
8	resident of Tustin and a former resident of Irvine. I am
9	also a Tustin council member. I would like to address
10	the maps involving Tustin, Irvine, and Costa Mesa.
11	Tustin is currently slotted to be in the IOC
12	district with only the northern part of Irvine, north of
13	the 405 freeway included. Tustin shares many interests
14	with all of Irvine, as well as Costa Mesa. Students in
15	the Tustin in the Tustin area attend some schools in
16	Irvine and some Irvine residents attend Tustin schools.
17	We share a border along Jamboree. Both cities' residents
18	utilize the same shopping centers, grocery stores,
19	schools, worship centers, and recreational opportunities.
20	We have the same challenges with the open space
21	development of the Great Park and the Tustin Legacy. We
22	have similar demographics with diverse populations and
23	income levels.
24	Tustin and Irvine often work together on public work
25	projects and traffic patterns that affect both of our

ecribers

1populations. As a council member, we often have2conversations with Irvine council members about similar3issues that affect both communities. Tustin and Irvine4share the same communities of interest, as long as5well as Costa Mesa, who also has similar demographics.6Tustin and Irvine are very different than Brea,7Fullerton, or Yorba Linda, and Tustin and Irvine should8not be lumped in with that group. Thank you very much.9CHAIR TAYLOR: Thank you.10PUBLIC COMMENT MODERATOR: And right now, we will11have 083 and up next after that will be 091.12083, I'll be promoting now. 083, you can now enable13your audio and video in the lower left corner of your14screen. If you will please remind the mapper of what15district plan and region you would like to address. The16floor is yours.17MS. TORRES: Thank you. Thank you for your time,18Commissioners, and for all of your your efforts with19the redistricting efforts. My name is Juana Torres. I'm10here representing Nature for All. I'm also an avid user21of the San Gabriel mountains and long-time activist22working on the protection of our local public lands.23My brief comments focus on the cities from Sylmar on24the east all the way west to the City of Rancho25Cucamonga. These are the foothill cities that lie just		
3 issues that affect both communities. Tustin and Irvine 4 share the same communities of interest, as long as 5 well as Costa Mesa, who also has similar demographics. 6 Tustin and Irvine are very different than Brea, 7 Fullerton, or Yorba Linda, and Tustin and Irvine should 8 not be lumped in with that group. Thank you very much. 9 CHAIR TAYLOR: Thank you. 10 PUBLIC COMMENT MODERATOR: And right now, we will 11 have 083 and up next after that will be 091. 12 083, I'll be promoting now. 083, you can now enable 13 your audio and video in the lower left corner of your 14 screen. If you will please remind the mapper of what 15 district plan and region you would like to address. The 16 floor is yours. 17 MS. TORRES: Thank you. Thank you for your time, 18 Commissioners, and for all of your your efforts with 19 the redistricting efforts. My name is Juana Torres. I'm 19 here representing Nature for All. I'm also an avid user 10 of the San Gabriel mountains and long-time activist 20 working on the protection of our local public lands. 21 My brief comments focus on the cities from Sylmar on 24 the east all the way west to the City of Rancho	1	populations. As a council member, we often have
A share the same communities of interest, as long as well as Costa Mesa, who also has similar demographics. Tustin and Irvine are very different than Brea, Fullerton, or Yorba Linda, and Tustin and Irvine should not be lumped in with that group. Thank you very much. CHAIR TAYLOR: Thank you. PUBLIC COMMENT MODERATOR: And right now, we will have 083 and up next after that will be 091. 083, I'll be promoting now. 083, you can now enable your audio and video in the lower left corner of your screen. If you will please remind the mapper of what floor is yours. MS. TORRES: Thank you. Thank you for your time, Commissioners, and for all of your your efforts with the redistricting efforts. My name is Juana Torres. I'm here representing Nature for All. I'm also an avid user of the San Gabriel mountains and long-time activist working on the protection of our local public lands. My brief comments focus on the cities from Sylmar on	2	conversations with Irvine council members about similar
<ul> <li>well as Costa Mesa, who also has similar demographics.</li> <li>Tustin and Irvine are very different than Brea,</li> <li>Fullerton, or Yorba Linda, and Tustin and Irvine should</li> <li>not be lumped in with that group. Thank you very much.</li> <li>CHAIR TAYLOR: Thank you.</li> <li>PUBLIC COMMENT MODERATOR: And right now, we will</li> <li>have 083 and up next after that will be 091.</li> <li>083, I'll be promoting now. 083, you can now enable</li> <li>your audio and video in the lower left corner of your</li> <li>screen. If you will please remind the mapper of what</li> <li>district plan and region you would like to address. The</li> <li>floor is yours.</li> <li>MS. TORRES: Thank you. Thank you for your time,</li> <li>Commissioners, and for all of your your efforts with</li> <li>the redistricting efforts. My name is Juana Torres. I'm</li> <li>here representing Nature for All. I'm also an avid user</li> <li>of the San Gabriel mountains and long-time activist</li> <li>working on the protection of our local public lands.</li> <li>My brief comments focus on the cities from Sylmar on</li> <li>the east all the way west to the City of Rancho</li> </ul>	3	issues that affect both communities. Tustin and Irvine
<ul> <li>Fullerton, or Yorba Linda, and Tustin and Irvine should</li> <li>not be lumped in with that group. Thank you very much.</li> <li>CHAIR TAYLOR: Thank you.</li> <li>PUBLIC COMMENT MODERATOR: And right now, we will</li> <li>have 083 and up next after that will be 091.</li> <li>083, I'll be promoting now. 083, you can now enable</li> <li>your audio and video in the lower left corner of your</li> <li>screen. If you will please remind the mapper of what</li> <li>district plan and region you would like to address. The</li> <li>floor is yours.</li> <li>MS. TORRES: Thank you. Thank you for your time,</li> <li>Commissioners, and for all of your your efforts with</li> <li>the redistricting efforts. My name is Juana Torres. I'm</li> <li>here representing Nature for All. I'm also an avid user</li> <li>of the San Gabriel mountains and long-time activist</li> <li>working on the protection of our local public lands.</li> <li>My brief comments focus on the cities from Sylmar on</li> <li>the east all the way west to the City of Rancho</li> </ul>	4	share the same communities of interest, as long as
<ul> <li>Fullerton, or Yorba Linda, and Tustin and Irvine should</li> <li>not be lumped in with that group. Thank you very much.</li> <li>CHAIR TAYLOR: Thank you.</li> <li>PUBLIC COMMENT MODERATOR: And right now, we will</li> <li>have 083 and up next after that will be 091.</li> <li>083, I'll be promoting now. 083, you can now enable</li> <li>your audio and video in the lower left corner of your</li> <li>screen. If you will please remind the mapper of what</li> <li>district plan and region you would like to address. The</li> <li>floor is yours.</li> <li>MS. TORRES: Thank you. Thank you for your time,</li> <li>Commissioners, and for all of your your efforts with</li> <li>the redistricting efforts. My name is Juana Torres. I'm</li> <li>here representing Nature for All. I'm also an avid user</li> <li>of the San Gabriel mountains and long-time activist</li> <li>working on the protection of our local public lands.</li> <li>My brief comments focus on the cities from Sylmar on</li> <li>the east all the way west to the City of Rancho</li> </ul>	5	well as Costa Mesa, who also has similar demographics.
<ul> <li>not be lumped in with that group. Thank you very much.</li> <li>CHAIR TAYLOR: Thank you.</li> <li>PUBLIC COMMENT MODERATOR: And right now, we will</li> <li>have 083 and up next after that will be 091.</li> <li>083, I'll be promoting now. 083, you can now enable</li> <li>your audio and video in the lower left corner of your</li> <li>screen. If you will please remind the mapper of what</li> <li>district plan and region you would like to address. The</li> <li>floor is yours.</li> <li>MS. TORRES: Thank you. Thank you for your time,</li> <li>Commissioners, and for all of your your efforts with</li> <li>the redistricting efforts. My name is Juana Torres. I'm</li> <li>here representing Nature for All. I'm also an avid user</li> <li>of the San Gabriel mountains and long-time activist</li> <li>working on the protection of our local public lands.</li> <li>My brief comments focus on the cities from Sylmar on</li> <li>the east all the way west to the City of Rancho</li> </ul>	6	Tustin and Irvine are very different than Brea,
<ul> <li>9 CHAIR TAYLOR: Thank you.</li> <li>10 PUBLIC COMMENT MODERATOR: And right now, we will</li> <li>11 have 083 and up next after that will be 091.</li> <li>12 083, I'll be promoting now. 083, you can now enable</li> <li>13 your audio and video in the lower left corner of your</li> <li>14 screen. If you will please remind the mapper of what</li> <li>15 district plan and region you would like to address. The</li> <li>16 floor is yours.</li> <li>17 MS. TORRES: Thank you. Thank you for your time,</li> <li>18 Commissioners, and for all of your your efforts with</li> <li>19 the redistricting efforts. My name is Juana Torres. I'm</li> <li>10 here representing Nature for All. I'm also an avid user</li> <li>21 of the San Gabriel mountains and long-time activist</li> <li>22 working on the protection of our local public lands.</li> <li>23 My brief comments focus on the cities from Sylmar on</li> <li>24 the east all the way west to the City of Rancho</li> </ul>	7	Fullerton, or Yorba Linda, and Tustin and Irvine should
10PUBLIC COMMENT MODERATOR: And right now, we will11have 083 and up next after that will be 091.12083, I'll be promoting now. 083, you can now enable13your audio and video in the lower left corner of your14screen. If you will please remind the mapper of what15district plan and region you would like to address. The16floor is yours.17MS. TORRES: Thank you. Thank you for your time,18Commissioners, and for all of your your efforts with19the redistricting efforts. My name is Juana Torres. I'm20here representing Nature for All. I'm also an avid user21of the San Gabriel mountains and long-time activist22working on the protection of our local public lands.23My brief comments focus on the cities from Sylmar on24the east all the way west to the City of Rancho	8	not be lumped in with that group. Thank you very much.
have 083 and up next after that will be 091. 083, I'll be promoting now. 083, you can now enable your audio and video in the lower left corner of your screen. If you will please remind the mapper of what district plan and region you would like to address. The floor is yours. MS. TORRES: Thank you. Thank you for your time, Commissioners, and for all of your your efforts with the redistricting efforts. My name is Juana Torres. I'm here representing Nature for All. I'm also an avid user of the San Gabriel mountains and long-time activist working on the protection of our local public lands. My brief comments focus on the cities from Sylmar on the east all the way west to the City of Rancho	9	CHAIR TAYLOR: Thank you.
12 083, I'll be promoting now. 083, you can now enable 13 your audio and video in the lower left corner of your 14 screen. If you will please remind the mapper of what 15 district plan and region you would like to address. The 16 floor is yours. 17 MS. TORRES: Thank you. Thank you for your time, 18 Commissioners, and for all of your your efforts with 19 the redistricting efforts. My name is Juana Torres. I'm 20 here representing Nature for All. I'm also an avid user 21 of the San Gabriel mountains and long-time activist 22 working on the protection of our local public lands. 23 My brief comments focus on the cities from Sylmar on 24 the east all the way west to the City of Rancho	10	PUBLIC COMMENT MODERATOR: And right now, we will
13 your audio and video in the lower left corner of your 14 screen. If you will please remind the mapper of what 15 district plan and region you would like to address. The 16 floor is yours. 17 MS. TORRES: Thank you. Thank you for your time, 18 Commissioners, and for all of your your efforts with 19 the redistricting efforts. My name is Juana Torres. I'm 20 here representing Nature for All. I'm also an avid user 21 of the San Gabriel mountains and long-time activist 22 working on the protection of our local public lands. 23 My brief comments focus on the cities from Sylmar on 24 the east all the way west to the City of Rancho	11	have 083 and up next after that will be 091.
<pre>14 screen. If you will please remind the mapper of what 15 district plan and region you would like to address. The 16 floor is yours. 17 MS. TORRES: Thank you. Thank you for your time, 18 Commissioners, and for all of your your efforts with 19 the redistricting efforts. My name is Juana Torres. I'm 20 here representing Nature for All. I'm also an avid user 21 of the San Gabriel mountains and long-time activist 22 working on the protection of our local public lands. 23 My brief comments focus on the cities from Sylmar on 24 the east all the way west to the City of Rancho</pre>	12	083, I'll be promoting now. 083, you can now enable
15 district plan and region you would like to address. The 16 floor is yours. 17 MS. TORRES: Thank you. Thank you for your time, 18 Commissioners, and for all of your your efforts with 19 the redistricting efforts. My name is Juana Torres. I'm 20 here representing Nature for All. I'm also an avid user 21 of the San Gabriel mountains and long-time activist 22 working on the protection of our local public lands. 23 My brief comments focus on the cities from Sylmar on 24 the east all the way west to the City of Rancho	13	your audio and video in the lower left corner of your
<ul> <li>floor is yours.</li> <li>MS. TORRES: Thank you. Thank you for your time,</li> <li>Commissioners, and for all of your your efforts with</li> <li>the redistricting efforts. My name is Juana Torres. I'm</li> <li>here representing Nature for All. I'm also an avid user</li> <li>of the San Gabriel mountains and long-time activist</li> <li>working on the protection of our local public lands.</li> <li>My brief comments focus on the cities from Sylmar on</li> <li>the east all the way west to the City of Rancho</li> </ul>	14	screen. If you will please remind the mapper of what
<ul> <li>MS. TORRES: Thank you. Thank you for your time,</li> <li>Commissioners, and for all of your your efforts with</li> <li>the redistricting efforts. My name is Juana Torres. I'm</li> <li>here representing Nature for All. I'm also an avid user</li> <li>of the San Gabriel mountains and long-time activist</li> <li>working on the protection of our local public lands.</li> <li>My brief comments focus on the cities from Sylmar on</li> <li>the east all the way west to the City of Rancho</li> </ul>	15	district plan and region you would like to address. The
18 Commissioners, and for all of your your efforts with 19 the redistricting efforts. My name is Juana Torres. I'm 20 here representing Nature for All. I'm also an avid user 21 of the San Gabriel mountains and long-time activist 22 working on the protection of our local public lands. 23 My brief comments focus on the cities from Sylmar on 24 the east all the way west to the City of Rancho	16	floor is yours.
19 the redistricting efforts. My name is Juana Torres. I'm 20 here representing Nature for All. I'm also an avid user 21 of the San Gabriel mountains and long-time activist 22 working on the protection of our local public lands. 23 My brief comments focus on the cities from Sylmar on 24 the east all the way west to the City of Rancho	17	MS. TORRES: Thank you. Thank you for your time,
20 here representing Nature for All. I'm also an avid user 21 of the San Gabriel mountains and long-time activist 22 working on the protection of our local public lands. 23 My brief comments focus on the cities from Sylmar on 24 the east all the way west to the City of Rancho	18	Commissioners, and for all of your your efforts with
21 of the San Gabriel mountains and long-time activist 22 working on the protection of our local public lands. 23 My brief comments focus on the cities from Sylmar on 24 the east all the way west to the City of Rancho	19	the redistricting efforts. My name is Juana Torres. I'm
22 working on the protection of our local public lands. 23 My brief comments focus on the cities from Sylmar on 24 the east all the way west to the City of Rancho	20	here representing Nature for All. I'm also an avid user
23 My brief comments focus on the cities from Sylmar on 24 the east all the way west to the City of Rancho	21	of the San Gabriel mountains and long-time activist
24 the east all the way west to the City of Rancho	22	working on the protection of our local public lands.
	23	My brief comments focus on the cities from Sylmar on
25 Cucamonga. These are the foothill cities that lie just	24	the east all the way west to the City of Rancho
	25	Cucamonga. These are the foothill cities that lie just



to the south of the Angeles and western San Bernardino
 National Forest. These cities are found along the 210
 freeway.

We believe these cities form a community of 4 5 interest, based on their proximity and relationship to the mountains. We've given numerous comments in the past 6 7 on the importance of keeping these foothill cities 8 connected and unified to the forest by ensuring that they 9 are located in the same congressional districts. So in 10 other words, you know, we -- we've recommended in the 11 past that these cities along the 210 -- that these cities 12 and the mountains both be in the same congressional 13 districts. And that will allow, of course, the -- the 14 people of -- of these cities, who -- who are the users of 15 these mountains, to have a say in the management of -- of 16 the forest.

17 You heard our comments and on November 2nd you released visualizations that followed a good part of 18 19 these recommendations. We were really excited. And 20 then, however, in the latest of the maps that were 21 released last week, we saw, once again, that the 22 mountains and these foothill cities have, once again, 23 been cut -- broken apart and -- and not unified. And so 24 I'm here to ask that you please adopt the November 2nd 25 visualizations for the geographic area that we're talking



	138
1	about. Another positive thing about these November 2nd
2	maps was that it also kept intact the API community in
3	the West San Gabriel Valley. The current ones seem to
4	have split up the API community.
5	So please, adopt the November 2nd maps for this
6	geographic area. And the only
7	MR. MANOFF: Thirty seconds.
8	MS. TORRES: improvement that I would offer to
9	the November 2nd maps is that the the boundaries of
10	the districts be included that be that they go to
11	the north, so that the congressional district boundary
12	MR. MANOFF: Fifteen seconds.
13	MS. TORRES: lines up with the forest boundary.
14	It's all public land, so just having that boundary be
15	extended would make a great difference for the people,
16	for them to have a say in how the mountains are managed.
17	CHAIR TAYLOR: Thank you.
18	PUBLIC COMMENT MODERATOR: And right now, we will
19	have 091 and then up next after that will be unique ID
20	072.
21	091, I'll be promoting now. 091, there appears to
22	be a connectivity issue with promoting for the audio and
23	video option. We'll be doing the audio only option at
24	this time. If you will please follow the prompts to
25	unmute.

ecribers

1 Unique ID 091, you should be seeing an unmute button 2 in the center of your screen, asking you to unmute. One more time. Unique ID 091, it is your turn if you are 3 4 Your hand is raised. There may be some type of there. 5 connectivity issue. I'll go ahead and try to give 072 a chance and I will come back to you, 091. One moment, 6 7 please. 072, I'll be promoting now. All right. 072 -- ah, 8 9 there it goes. All right. I'll try again. 072, we're 10 going to go ahead and go with the only -- audio only 11 option at this time. 072, if you will please follow the 12 prompts to unmute. There you are; the floor is yours. 13 MS. LANE: Yes. My name is Faye Lane. I was 14 elected to serve as a trustee on the Ceres Unified School 15 District school board in 2007 and continue to serve as a 16 trustee. Throughout my time on the school board, I have 17 seen Ceres and Stanislaus County struggle for state and 18 federal resources, and have seen us get passed over for 19 wealthier urban areas and places on the coast. I fear that the maps you have currently drawn will only make 20 21 this problem worse. 22 Ceres does not belong with the counties in the 23 foothills, as you have them drawn in the current senate -- senate map. We also should not be split in 24 25 congressional districts with half of our population being

1	placed with a district by adding (audio interference)
2	Fresno, and half of our population being placed with the
3	counties in the foothills. It makes little sense to me
4	how this Commission could consider half of a city of just
5	shy of 50,000 residents to have common interests with two
6	dramatically different parts of the state.
7	Visualization from November 2nd did a much better of
8	preserving the interests of the valley than the current
9	maps.
10	The City of Ceres and our and our county, as a
11	whole, has much more in common with Merced County than
12	counties to the far south or to the counties in the
13	foothills. Our economics are much aligned; our water
14	interests are aligned. As someone who works in
15	education, I have also seen how our educational framework
16	and educational challenges are aligned.
17	I ask you to please consider these things as you
18	draft
19	MR. MANOFF: Thirty seconds.
20	MS. LANE: final maps, and to consider revisiting
21	the visualization from November 2nd. The residents of
22	Ceres and Stanislaus County cannot be afforded as an
23	afterthought in this process.
24	MR. MANOFF: Fifteen.
25	MS. LANE: I thank you for your time and thank you

1 for listening to me.

2 CHAIR TAYLOR: Thank you.

3 PUBLIC COMMENT MODERATOR: At this time, I am going 4 to go ahead and read the instructions for general public 5 comment, which will then be followed by the instructions 6 translated by our wonderful interpreters.

7 In order to maximize transparency and public participation in our process, the Commissioners will be 8 9 taking public comment by phone. To call in, dial the 10 telephone number provided on the livestream feed. It is 11 877-853-5247. When prompted to enter the meeting ID 12 number provided on the livestream feed, it is 819-356 --13 one moment -- 356-21319 (sic). When prompted to enter a 14 participant ID, simply press the pound key.

15 Once you have dialed in, you will be placed in a 16 queue. To indicate you wish to comment, please press 17 star 9. This will raise your hand for the moderator. 18 When it is your turn to speak, you will hear a message 19 that says, "The host would like you to talk and to press 20 star 6 to speak." If you would like to give your name, 21 please state and spell it for the record. You are not 22 required to provide your name to give public comment. 2.3 Please make sure to mute your computer or livestream 24 audio to prevent any feedback or distortion during your 25 call. Once you are waiting in the queue, be alert for



1	when it is your turn to speak and again, please turn down
2	the livestream volume.
3	Now, if I could have Margarita or Jose, please do
4	the phone call-in instructions, as well.
5	INTERPRETER: Most certainly.
6	PUBLIC COMMENT MODERATOR: Thank you so much.
7	INTERPRETER: My pleasure. (Spanish spoken). Thank
8	you.
9	CHAIR TAYLOR: Gracias, thank you. And as a
10	reminder to our listening public, if your intention is to
11	provide input today, you must call in before 8 p.m. or
12	until the queue is exhausted. So thank you.
13	And Katy, let's go ahead and begin with our callers.
14	PUBLIC COMMENT MODERATOR: Thank you so much, Chair.
15	And would like to remind those that have called in to
16	please press star 9, indicating you have called in to
17	give comment this evening. It will make us move along.
18	Caller 7547, you will be first. And then up next
19	after that will be caller 2717.
20	Caller 7547, if you will please follow the prompts
21	to unmute by pressing star 6. And one more time. Caller
22	with the last four 7547, if you will please follow the
23	prompts to unmute by pressing star 6. The floor is
24	yours.
25	MS. PAULSON: Oh, great. Hi. Hi. Susan Paulson

ecribers

1 (ph.). I am -- I'm calling about the assembly district 2 LAOSB draft. And I must say, just on a personal note, I 3 was rather saddened when the Tustin council member spoke 4 about how Brea and La Habra just don't fit in the lower 5 area without much explanation. But anyway, that's on an 6 aside.

7 But I live in northern Orange County in Brea area, and I was speaking about how I really feel Brea and La 8 9 Habra have more in common with Fullerton and nothing at 10 all in common with the district that is represented with 11 Yorba Linda, Anaheim Hills, Orange Hills, which are all 12 wealthy, high-end communities, and they take pride in 13 that. Very well planned out. And I just feel we would 14 lose our representation for a very long time, in terms of 15 the breakdown -- breakdown of demographics. And we 16 support affordable housing for people to live in. We 17 support diversity and ethnicity. And I just don't feel 18 that that is represented in some of the wealthier 19 enclaves. And I look at Brea as being more middle class. 20 So I'm just looking for representation that I feel 21 we would lose for a long time. And my community of 22 interest are Fullerton, La Habra, Diamond Bar, the 23 regions that already exist in our current assembly 24 district. 25 Anyway, so that's what I wanted to say. Thank you

www.escribers.net | 800-257-0885

cribers

1	so much for all that you're doing. Bye-bye.
2	CHAIR TAYLOR: Thank you.
3	PUBLIC COMMENT MODERATOR: And right now, we will
4	have caller 2717. And as we will be giving everyone a
5	chance to speak, but I would like to remind those, if you
6	would please press star 9 to raise your hand. It makes
7	it a little easier.
8	Right now, we have caller 2717. That is our only
9	raised hand. Maybe that will help. Caller 2717, if you
10	will please follow the prompts to unmute by pressing star
11	6. The floor is yours.
12	MS. HIGGINS-RARUP: Okay. Thank you. My name is
13	Elizabeth Higgins-Rarup (ph.), and I live in the
14	community of Lakeside, in San Diego County. And I'm
15	speaking on your proposed FEC's senate map. I have lived
16	in Lakeside or East County nearly all my life and I am a
17	real estate broker. I've been in real estate business
18	for 50 years. I have been have participated in many
19	committees for the county of San Diego, school districts,
20	and planning groups out in this area.
21	I, to keep I just have a couple questions and
22	would like to comment on those. I'd like to wonder why
23	is Lakeside, the community I live in, being split in
24	half? One side of the 67 is in Mission Beach and Pacific
25	Beach, while the other side of 67 is with Needles,



164

1	California, and Chula Vista. And these are very
2	different communities and different areas of San Diego
3	County.
4	I appreciate the work the hard work the
5	Commission has done, because I know it's a very time-
6	consuming venture for all of you. I'd like to share that
7	I believe the current draft maps for the state senate do
8	not represent my community. The draft maps separate many
9	of the east County of San Diego's sister communities,
10	such as Lakeside, Alpine, Descanso, Humboldt, Santee,
11	Poway, Rancho San Diego, El Cajon, and Ramona. We have
12	shared economic
13	MR. MANOFF: Thirty seconds.
14	MS. HIGGINS-RARUP: social and and cultural
15	interests for many years, such as water districts, school
16	districts, and (indiscernible). We need to be kept
17	together. We are unincorporated communities and have
18	more in common with
19	MR. MANOFF: Fifteen.
20	MS. HIGGINS-RARUP: small cities like El Cajon,
21	Santee, and Poway than we do with the City of San Diego
22	or with desert communities, such as Brawley or Needles.
23	We should not be placed in districts with North Park,
24	Chula Vista, Pacific Beach, or
25	CHAIR TAYLOR: Thank you.

1	PUBLIC COMMENT MODERATOR: And right now, we will
2	have caller 7350. And then up next after that, we will
3	go ahead and give unique ID 091 another shot.
4	Caller 7350, if you will please follow the prompts
5	to unmute by pressing star 6. The floor is yours.
6	MR. WERNER: Good evening. Thank you. My name is
7	Kevin Werner. I am the city administrator in the City of
8	Ripon, which is located in San Joaquin County. The City
9	of Ripon has been included in both senate district ECA
10	and congressional district ECA maps, which the Ripon City
11	Council is requesting be reconsidered.
12	Ripon is the second smallest city in San Joaquin
13	County, with a population of 16,000 residents, that is
14	located along the Stanislaus River, which is the most
15	southern boundary that separates San Joaquin County from
16	Stanislaus County.
17	For some reason that we believe may have been a
18	mistake, the City of Ripon is the only San Joaquin County
19	city that has been included in both of these senate
20	district ECA and the congressional district DCA maps.
21	The issues facing the jurisdictions located in these
22	ECA districts are very different than the issues facing
23	San Joaquin County and the cities within San Joaquin
24	County, specifically as it relates to transportation,
25	water, and emergency response.



1	It is important for the City of Ripon to be in the
2	same district with other San Joaquin County cities, as
3	this gives us the strongest voice advocating for local
4	and regional priorities to our representatives. The
5	Ripon City Council is strongly requesting that the
6	Commission make two changes that will respect county
7	lines and continue to provide the Ripon community's
8	strongest voice advocating for our issues. We're
9	requesting that the southern boundary of congressional
10	district map, the south San Joaquin be adjusted to
11	include the City of Ripon. Also requesting that the
12	senate
13	MR. MANOFF: Thirty seconds.
14	MR. WERNER: district south Stanis Stanislaus,
15	I believe it was meant to be to also include the City
16	of Ripon, and we are no longer included in the ECA as the
17	only San Joaquin County city.
18	MR. MANOFF: Fifteen seconds.
19	MR. WERNER: We appreciate the Commissioners'
20	consideration in making this change. Thank you very
21	much.
22	CHAIR TAYLOR: Thank you.
23	PUBLIC COMMENT MODERATOR: And right now, we will
24	have unique ID 091 and then up next after that will be
25	caller 3535.

167

www.escribers.net | 800-257-0885

ecribers

1	Unique ID 091, I'll be promoting you now. 091, you
2	can now enable your audio and video in the lower left
3	corner of your screen. If you'll please remind the
4	mapper of what district plan and region you'd like to
5	address. The floor is yours.
6	MS. AHMAD: Thank you. My name is Hina Ahmad and
7	I'm speaking on behalf of the state senate Orange County
8	draft maps. I live in Orange County and I work at the
9	South Asian Network in Artesia. We're a nonprofit
10	organization that provides public benefits application
11	assistance, as well as citizenship, mental health
12	therapy, and domestic violence case management. I just
13	wanted to start off by thanking the Commission for all of
14	your hard work.
15	As a South Asian American living in Orange County, I
16	would like to state my reasoning for keeping La Palma,
17	Cypress, Buena Park, and Artesia, and Cerritos in an
18	Orange County-based community. There's a large South
19	Asian community in Orange County, including myself, that
20	crossed over to Los Angeles County to receive culturally-
21	specific services, South Asian groceries, and to visit
22	culture (audio interference).
23	I appreciate the Commission's shift in and around
24	the Santa Ana area toward a configuration similar to the
25	federal Voting Rights Act districts at the assembly and



<ol> <li>congressional levels. And we're really pleased that</li> <li>Little Arabia is whole in that district.</li> <li>We do (audio interference) Commission want to flag</li> <li>that this district divides AMEMSA communities, spanning</li> <li>south of Buena Park (audio interference) Cerritos and</li> <li>Artesia in in Los Angeles County. While the AMEMSA</li> <li>community would prefer to remain whole (audio</li> <li>interference) district, Committee leaders</li> <li>CHAIR TAYLOR: Thank you.</li> <li>PUBLIC COMMENT MODERATOR: Oh, hold on one one</li> <li>moment, Chair, please.</li> <li>CHAIR TAYLOR: Are we</li> <li>PUBLIC COMMENT MODERATOR: It looks like the</li> <li>CHAIR TAYLOR: Oh, we got dropped?</li> <li>PUBLIC COMMENT MODERATOR: Yeah. It was a</li> </ol>
<ul> <li>We do (audio interference) Commission want to flag</li> <li>that this district divides AMEMSA communities, spanning</li> <li>south of Buena Park (audio interference) Cerritos and</li> <li>Artesia in in Los Angeles County. While the AMEMSA</li> <li>community would prefer to remain whole (audio</li> <li>interference) district, Committee leaders</li> <li>CHAIR TAYLOR: Thank you.</li> <li>PUBLIC COMMENT MODERATOR: Oh, hold on one one</li> <li>moment, Chair, please.</li> <li>CHAIR TAYLOR: Are we</li> <li>PUBLIC COMMENT MODERATOR: It looks like the</li> <li>CHAIR TAYLOR: Oh, we got dropped?</li> </ul>
4 that this district divides AMEMSA communities, spanning 5 south of Buena Park (audio interference) Cerritos and 6 Artesia in in Los Angeles County. While the AMEMSA 7 community would prefer to remain whole (audio 8 interference) district, Committee leaders 9 CHAIR TAYLOR: Thank you. 10 PUBLIC COMMENT MODERATOR: Oh, hold on one one 11 moment, Chair, please. 12 CHAIR TAYLOR: Are we 13 PUBLIC COMMENT MODERATOR: It looks like the 14 CHAIR TAYLOR: Oh, we got dropped?
<pre>5 south of Buena Park (audio interference) Cerritos and 6 Artesia in in Los Angeles County. While the AMEMSA 7 community would prefer to remain whole (audio 8 interference) district, Committee leaders 9 CHAIR TAYLOR: Thank you. 10 PUBLIC COMMENT MODERATOR: Oh, hold on one one 11 moment, Chair, please. 12 CHAIR TAYLOR: Are we 13 PUBLIC COMMENT MODERATOR: It looks like the 14 CHAIR TAYLOR: Oh, we got dropped?</pre>
<ul> <li>Artesia in in Los Angeles County. While the AMEMSA</li> <li>community would prefer to remain whole (audio</li> <li>interference) district, Committee leaders</li> <li>CHAIR TAYLOR: Thank you.</li> <li>PUBLIC COMMENT MODERATOR: Oh, hold on one one</li> <li>moment, Chair, please.</li> <li>CHAIR TAYLOR: Are we</li> <li>PUBLIC COMMENT MODERATOR: It looks like the</li> <li>CHAIR TAYLOR: Oh, we got dropped?</li> </ul>
<pre>7 community would prefer to remain whole (audio 8 interference) district, Committee leaders 9 CHAIR TAYLOR: Thank you. 10 PUBLIC COMMENT MODERATOR: Oh, hold on one one 11 moment, Chair, please. 12 CHAIR TAYLOR: Are we 13 PUBLIC COMMENT MODERATOR: It looks like the 14 CHAIR TAYLOR: Oh, we got dropped?</pre>
<pre>8 interference) district, Committee leaders 9 CHAIR TAYLOR: Thank you. 10 PUBLIC COMMENT MODERATOR: Oh, hold on one one 11 moment, Chair, please. 12 CHAIR TAYLOR: Are we 13 PUBLIC COMMENT MODERATOR: It looks like the 14 CHAIR TAYLOR: Oh, we got dropped?</pre>
9 CHAIR TAYLOR: Thank you. 10 PUBLIC COMMENT MODERATOR: Oh, hold on one one 11 moment, Chair, please. 12 CHAIR TAYLOR: Are we 13 PUBLIC COMMENT MODERATOR: It looks like the 14 CHAIR TAYLOR: Oh, we got dropped?
10 PUBLIC COMMENT MODERATOR: Oh, hold on one one 11 moment, Chair, please. 12 CHAIR TAYLOR: Are we 13 PUBLIC COMMENT MODERATOR: It looks like the 14 CHAIR TAYLOR: Oh, we got dropped?
<pre>11 moment, Chair, please. 12 CHAIR TAYLOR: Are we 13 PUBLIC COMMENT MODERATOR: It looks like the 14 CHAIR TAYLOR: Oh, we got dropped?</pre>
12 CHAIR TAYLOR: Are we 13 PUBLIC COMMENT MODERATOR: It looks like the 14 CHAIR TAYLOR: Oh, we got dropped?
13 PUBLIC COMMENT MODERATOR: It looks like the 14 CHAIR TAYLOR: Oh, we got dropped?
14 CHAIR TAYLOR: Oh, we got dropped?
15 PUBLIC COMMENT MODERATOR: Yeah. It was a
16 connectivity issue. She's popped out and in right now.
17 CHAIR TAYLOR: Got it.
18 PUBLIC COMMENT MODERATOR: 091, you did lose
19 connection. I don't know if you are still there. You
20 popped back in.
21 MS. AHMAD: Can you hear me?
22 PUBLIC COMMENT MODERATOR: Oh.
23 MS. AHMAD: Hello?
24 PUBLIC COMMENT MODERATOR: 091? There you are.
25 MS. AHMAD: Can you hear me?



	I / O
1	PUBLIC COMMENT MODERATOR: We sure can. Go ahead
2	and finish.
3	MS. AHMAD: Okay. I just want to I think I'm
4	I'm hoping you heard me all. So I'll just stop there and
5	say thank you.
6	CHAIR TAYLOR: Thank you. If you if you feel
7	that there's a you know, the last section, we're
8	we're able to take that. You you still had some
9	allotted time. We didn't realize you dropped off.
10	MS. AHMAD: Oh, okay. So I just want to emphasize
11	that any changes to the map should be made without any
12	changes to the district in and around Santa Ana, west
13	Anaheim, and south Fullerton. You're almost there in
14	Orange County and we just wouldn't want to take steps
15	backwards. Thank you.
16	CHAIR TAYLOR: Thank you very much.
17	PUBLIC COMMENT MODERATOR: And right now, we will be
18	going to caller 3535. And then up next after that will
19	be caller 8852.
20	Caller 3535, if you'll please follow the prompts to
21	unmute by pressing star 6. The floor is yours.
22	MR. LOPEZ: Hi. Thank you so much. This is
23	Supervisor Chris Lopez, representing Monterey County's
24	3rd District. And I want to start by saying that I'm
25	speaking in a unified voice for my communities.

170



1 Yesterday we had a press conference, which included 2 supervisors from the County of San Benito, the County of Monterey, as well as the mayors of Salinas, Greenfield, 3 4 King City, Soledad; the vice mayor of the City of San 5 Juan Batista; as well as the mayor of King City. We spoke together to say that what we would like to 6 7 see in these maps is a unified connection of the Salinas Valley. Currently, the maps on the congressional map 8 9 punch out the community of Soledad down the 101. Our communities are farm worker communities and for 10 one to be selected out and sent to the coastal 11 12 congressional seat and the rest of us to be put into a 13 district that now is primarily made up of downtown San 14 Jose is painful for us. We fought for our community to 15 be represented by Latinos. We've had historic cases come 16 out of Monterey County. We were, historically, 17 (indiscernible) county for the Voting Right Act -- Voters 18 Right Act -- and at this point, the maps that have been 19 put out for the senate, assembly, and congressional 20 districts divide us down the Salinas Valley. 21 Our community is feeling the pain of this proposal 22 and is asking you to reconsider. Yesterday, 25 elected 2.3 leaders came together to hold a press conference to make 24 us ask of your Commission. And so as we look at this, 25 the -- the clear request is this: please keep Salinas,



Gonzales, Soledad, Greenfield --1 2 MR. MANOFF: Thirty seconds. MR. LOPEZ: -- King City, the communities of San 3 Lucas, San Ardo, Bradley, Lockwood, and San Benito's 4 5 rural communities, which are also agriculturally-based, in a single district for all of the above seats. 6 7 MR. MANOFF: Fifteen seconds. MR. LOPEZ: Our congressional, our assembly, and our 8 9 senate seats. We appreciate your careful consideration 10 and want you to know that the proposal, we feel, is 11 deeply flawed and hope you will do some work to help us 12 out. Thank you. 13 CHAIR TAYLOR: Thank you. 14 PUBLIC COMMENT MODERATOR: And right now, we're 15 going to caller 8852. And up next after that will be 16 caller 6032. 17 And I'd like to invite those that have just called 18 in to please press star 9, indicating you have called in 19 to give comment this evening. Please press star 9; this 20 will raise your hand. 21 Caller 8852, if you will please follow the prompts 22 to unmute by pressing star 6. The floor is yours. 2.3 MS. ORTIZ: Good afternoon, Redistricting 24 Commission. And I'm Graciela Ortiz, the mayor of City of 25 Huntington Park in southeast Los Angeles. I'm here to

172



speak on draft assembly district's map -- maps,
specifically the current assembly district 59 map, which
includes south Los Angeles, Huntington Park, Walnut Park,
and is currently over a 75 percent Latino population.
The current draft maps gerrymander our community and
manipulates the numbers by decreasing the Latino feedback
by almost half and silencing our Latino voices.

8 For decades, the Latino communities have fought to 9 have representation that is reflective of our communities 10 in Sacramento. Our communities of Walnut Park, Florence-11 Firestone, and Huntington Park have a lot in common, and 12 we have worked together to organize and advocate for our 13 communities.

With your proposed maps, you're dividing us. For example, during the pandemic, the City of Huntington Park provided Walnut Park, Florence-Firestone, and parts of south L.A. with food and much needed supplies. We also delivered hot meals and groceries to local senior citizens and to the most vulnerable members of our communities.

Our assembly district needs to include south Los Angeles. It should be bordered by the 110 freeway to the west, the 10 freeway to the north, all the way to the City of Huntington Park or Maywood to the east. I ask you not to silence our Latino voices, as our



1	population numbers speak for themselves. Representation
2	matters. Thank you for all that you're doing with the
3	redistricting process. Have a good evening.
4	CHAIR TAYLOR: You too. Thank you.
5	PUBLIC COMMENT MODERATOR: And right now, we will
6	have caller 6032. And up next after that will be caller
7	3700.
8	Caller 6032, if you'll please follow the prompts to
9	unmute by pressing star 6. The floor is yours.
10	MR. ALEJO: Good evening, Commissioners. This is
11	Monterey County Supervisor Luis Alejo. As Supervisor
12	Lopez just stated, dozens of elected officials and
13	community leaders from both Monterey and San Benito
14	Counties came together at a press conference yesterday to
15	urge you to completely rework your draft maps for the
16	Monterey Bay region for congress, state senate, and state
17	assembly.
18	It's egregious that our local communities have been
19	divided and diluted and the political power shifted
20	elsewhere, despite the fact that our communities in both
21	counties share a common interest as a Monterey Bay region
22	and in being in the same congressional district.
23	The proposed senate district map also shifts power
24	away from Salinas and excludes Merced, and there's been
25	egregious division of Salinas Valley rural communities in

174



the proposed assembly district, despite that all the cities and all the rural unincorporated communities are currently in the same district, the district I used to represent. These are communities that share a rich, common agricultural economy and are home to tens of thousands of essential farm workers that often don't have a voice in these reapportionment matters.


Monterey County was one of only three counties 8 9 subject to the Section 5 of the federal Voting Rights Act 10 of 1965 that required the Department of Justice to pre-11 clear any changes to (indiscernible) boundaries in our 12 county to ensure that disenfranchisement of Latino voters 13 did not occur. But unfortunately, that law was struck 14 down by the Supreme Court as unconstitutional, and a new 15 formula for the Voting Rights Act has yet to be approved 16 by Congress.

17 But it is now incumbent that the Commission pay 18 closer attention to these concerns from Monterey County's 19 rural and Latino communities, and correct these draft maps that are completely unacceptable and unjust to our 20 21 local communities. Thank you very much. 22 CHAIR TAYLOR: Thank you. 2.3 PUBLIC COMMENT MODERATOR: And right now, we will

- 24 have caller 3700. And then up next after that will be
- 25 caller 8359.

cribers

1	Caller 3700, if you will please follow the prompts
2	to unmute by pressing star 6. The floor is yours.
3	MS. WILSON: Hi. My name is Betty Wilson. I am the
4	executive director for the Business Council. We are
5	calling in regarding BONAP (ph.) draft senate map dated
6	11/21 11/10/21. We would like to thank the
7	Commissioners for your for listening to our broad
8	community coalition that reached out, and our community
9	is very pleased with our draft senate map. This map will
10	allow us equal representation and allow our community to
11	stay together, as requested. Thank you very much for
12	your consideration.
13	CHAIR TAYLOR: Thank you.
14	PUBLIC COMMENT MODERATOR: And right now, we will
15	have caller 8359. And up next after that will be caller
16	6524. I'd like to invite unique ID 051, as you have just
17	joined. If you are ready and present to give comment,
18	please use the raise hand button at the bottom of your
19	screen.
20	Right now, we will go to caller 8359. If you will
21	please follow the prompts to unmute by pressing star 6.
22	The floor is yours.
23	MS. CORRIDA: Thank you. Good evening.
24	(Indiscernible). I want to thank you for taking the time
25	to do the right thing for our community. My name is



1	Marta Corrida (ph.), I'm the (indiscernible) community
2	leader and I am also part of the Florence-Firestone
3	community organization.
4	I'm calling just to let you know that we really
5	appreciate the fact (indiscernible) Voting Rights Act for
6	our map for our community. Since we have been always
7	been neglected, and it is really sad to know that you
8	(indiscernible) just to make a change. But hopefully,
9	this time it will be the right change for us.
10	We are a community that is all the time trying to
11	make things better for our own residents. But
12	unfortunately, and it sometimes kind of kind of I
13	don't know how you shocked to see that not that many
14	people know about what's going on with this map and all
15	the things are going with our congress representatives or
16	our governor government representatives.
17	So I think it will be an issue for the next time,
18	when in ten years, and God knows if we're still going to
19	be alive, but at least for the people to know that is
20	always good to (indiscernible) that it follows through.
21	It is really important for the new people that are
22	becoming adults and then they are going to
23	(indiscernible) and making a nice society for our own
24	lifestyles here in in this state in this wonderful
25	State of California.

	178
1	So thank you very much for all your efforts and I
2	hope you really follows through. Thank you. Have a good
3	night.
4	PUBLIC COMMENT MODERATOR: And right now, we
5	thank you so much. And right now, we have caller 6524.
6	And then up next after that will be caller 8993.
7	I'd like to invite those that have just called in to
8	please use the raise hand option or to please press
9	star 9 to raise your hand. And and 051, I do see your
10	raised hand from the raise hand option.
11	So 6 caller 6524, if you will please follow the
12	prompts to unmute by pressing star 6. The floor is
13	yours.
14	MR. SIAS: Thank you for the opportunity to speak
15	with you. I am Spencer Sias. That's spelled
16	S-P-E-N-C-E-R, last name is S-I-A-S. I'm a 65-year
17	resident of Marin County in San Anselmo, and we this
18	is the place where we've raised two children. I'm
19	calling with regard to congressional District Number 2
20	and the senate district in the north coast.
21	My family has five generations in this community.
22	We share this with Marin, up north through Petaluma, and
23	to ranch in Mendocino where we've celebrated Thanksgiving
24	for years. And as a boy, I worked on a family Christmas
25	tree farm and of course, Tony Brazil's dairy farm next to



1	Muir Woods. What I'm asking for here is fair
2	representation for my community of interest.
3	I was concerned by early maps severing Marin from
4	Sonoma County. Marin's ties to Sonoma and the coast are
5	much stronger than to Lake, Napa, or Solano Counties.
6	Now, I'm truly grateful and thankful to see new maps
7	showing Marin and Sonoma, as well as the north coast
8	counties, retied into a continuous district, where we
9	share common interests related to water, transportation,
10	agriculture, fishing, tourism, and more.
11	Let me focus on water. Marin and Sonoma share a
12	watershed that stretches north from Mount Tamalpais up to
13	the Russian and Eel Rivers. We need one another to get
14	through this drought and to establish diversified
15	resilience versus the water for the long term. Marin
16	Municipal Water District in the north and Marin Water
17	District rely on supplies from the Sonoma County Water
18	Agency for 25 percent and 75 percent of their water,
19	respectively. Marin is looking at helping Sonoma
20	MR. MANOFF: Thirty seconds.
21	MR. SIAS: to dispel its aquafer for increased
22	storage capacity. It will serve all of our communities.
23	Maintaining the integrity of this community is critical
24	to our chances of improving the long-term reliability of
25	our mutual water supplies. Potentially, we could work

ecribers

www.escribers.net | 800-257-0885

179

1 together on our regional --2 MR. MANOFF: Fifteen seconds. MR. SIAS: -- desalination plant that leads to all 3 4 of our counties with a drought-proof water supply. We stand a better chance with dealing with water and all of 5 our issues if we remain united. Thanks again for letting 6 7 me speak with you. Thank you. 8 CHAIR TAYLOR: 9 PUBLIC COMMENT MODERATOR: And right now, we will have caller 8993. And then up next after that will be 10 11 unique ID 051. 12 Caller 8993, if you'll please follow the prompts to 13 unmute by pressing star 6. The floor is yours. 14 MS. WALSH: Hi. Thank you. Hi, this is -- my name 15 is Ann Walsh, of Nevada City, California. And my 16 comments concern the senate district PLACEREV draft map 17 boundaries. As a western Nevada County resident, I want 18 to emphasize the interdependence of western Nevada County 19 with western Placer County. If you have ever driven up 20 Interstate 80 towards the Tahoe area, you know the 21 journey crisscrosses between these two counties multiple 22 times. Nevada and Placer County share a great number of 23 area resources, share the same concerns, such as wild 24 fires, such as, you know, CAL FIRE and economic 25 development, and the challenges that bring -- have

180



experienced strong population growth and rely heavily on
 tourism.

3	To put it plainly, our two counties are strongly
4	aligned and belong together, if we want the area to be
5	governed efficiently. And like that previous caller
6	said, water supply is a major issue. I need to re-
7	emphasize, Nevada County and Placer County share an
8	inordinate amount of community, local, state, and federal
9	resources. Nevada County, much like Placer County, have
10	strong ties to the eastern Sacramento area and are
11	actively a bedroom community and retirement destination
12	and are demographically aligned.
13	While I harbor no ill will to the counties of the
14	north, we have little in common with the rural and
15	agricultural regions of the north. The their regional
16	priorities
17	MR. MANOFF: Thirty seconds.
18	MS. WALSH: are goals and different than those of
19	Nevada County. Please do not dilute our proud and strong
20	community of western Nevada County. Our community's
21	interests are tied to the Sacramento region. And so
22	thank you for your time and consideration in potentially
23	repositioning the western Nevada County region into the
24	senate district PLACEREV
25	MR. MANOFF: Ten seconds.

www.escribers.net | 800-257-0885

e cribers

	182
1	MS. WALSH: draft area and removing it from
2	senate district NORCAL NORCAL draft area. Thank you.
3	I'm sorry.
4	CHAIR TAYLOR: Thank you.
5	PUBLIC COMMENT MODERATOR: And right now, we will
6	have unique ID 051. And up next after that will be
7	caller 5672. I'd like to invite those that have called
8	in to please press star 9. Those as those are my only
9	two hands at this time. So those that have called in,
10	please press star 9, if you've called in to give comment.
11	Unique ID 051, I will be promoting you now. One
12	moment. Unique ID 051, you can now enable your
13	standby one moment, we need to get our map back up.
14	MR. MONSEN: Sorry.
15	PUBLIC COMMENT MODERATOR: One moment.
16	MR. MANOFF: Just a moment. I think Sivan, our
17	mapper, got disconnected.
18	Andrew, are you available?
19	MR. DRECHSLER: Yes, I am. Give me one second.
20	MR. MANOFF: Sounds good.
21	MR. DRECHSLER: Okay.
22	PUBLIC COMMENT MODERATOR: Unique ID 051, it will be
23	just one moment. We are dealing with a technical
24	MR. MONSEN: No problem at all.
25	CHAIR TAYLOR: Thank you for your patience.



	183
1	PUBLIC COMMENT MODERATOR: All right.
2	MR. MANOFF: We see your map. And if you could use
3	the full screen option? That looks good. Thank you.
4	MS. TRATT: Kristian, I'm sorry. I'm back, if you
5	want or Andrew, are you going to share for this one?
6	MR. MANOFF: If you are ready, Andrew, you can stop
7	your sharing, and Sivan, you can start.
8	MS. TRATT: Okay. I think you need to update me to
9	host again. I'm so sorry, the Zoom app totally crashed,
10	so I think it booted me off.
11	MR. MANOFF: You should be good to go.
12	MS. TRATT: Okay. I think as soon as Andrew stops.
13	Yeah, perfect.
14	Thanks, everyone. Sorry about that. Does that look
15	okay to everyone?
16	MR. MANOFF: That looks great. Thanks, Sivan.
17	MS. TRATT: Okay. Thanks.
18	MR. MANOFF: Unique ID 051.
19	MR. MONSEN: Yes, thank you.
20	MR. MANOFF: How are you?
21	MR. MONSEN: This is John Monsen and I have a quick
22	congressional district comment. Our congressional
23	districts are drawn that include the federal public land,
24	like the Angeles National Forest, determines who has a
25	voice in their management or in seeking new resources.



1	We've mentioned this to you before and I believe you
2	agree with us.
3	The new draft maps SFV and GLEN2BA inexplicably do
4	not include the Angeles National Forest to their north,
5	as do the current day districts 28 and 29. This cuts off
6	a million and a half people from being in a district with
7	national forests in them, as they currently are now.
8	Again, we presume this is accidental.
9	The forest needs all of the stewards it can, as
10	it they face climate change, drought, lack of
11	resources, and protected wildlife quarters from both
12	climate adaptations. So that means you need to extend
13	the districts above the cities of Sylmar, Lake View
14	Terrace, and Tujunga north into the national forest, so
15	that those new districts are represented.
16	Currently, they're devoted to District 20 current
17	District 25 or AV Santa Clarita Valley new Santa
18	Clarita Valley district. Remember that that district
19	already contains to its west 100,000 acres of national
20	forest and it will already have a representative that
21	will represent those interests.
22	Most of the visitors come, not from Santa Clarita to
23	the main section of the Angeles National Forest don't
24	come from the from Santa Clarita. They come from the
25	south from major population centers to the south.



1	There's very few visitors to the Antelope from the
2	Antelope Valley in the north to the south. The reason
3	for that, there are very few entrances from the north or
4	the west from Antelope Valley or Santa Clarita, to that
5	main section in the Angeles National Forest. They're all
6	located where the people are, which is all of the cities
7	from Sylmar east to Rancho Cucamonga.
8	So again, we this is an important correction
9	that's actually pretty easy to make, because there's no
10	people living there where we're asking the correction to
11	be made. Thank you very much.
12	CHAIR TAYLOR: Thank you.
13	PUBLIC COMMENT MODERATOR: And right now, we will
14	have
15	Chair, would you like to make an announcement real
16	fast?
17	CHAIR TAYLOR: Okay. Absolutely. Thank you, Katy.
18	Just as a reminder to our listening public, if your
19	intention is to call in and provide public input today,
20	you must do so prior to 8 p.m. when the lines will close.
21	After 8 p.m., you will not be able to connect with us.
22	So we want your input; call in. Thank you.
23	PUBLIC COMMENT MODERATOR: Thank you, Chair.
24	Right now, we will have caller 3225. And then up
25	next after that will be caller 6898. And I'd like to



1	invite those that have called in to please press star 9
2	to raise your hand.
3	Caller 3225, if you will please follow the prompts
4	to unmute by pressing star 6. And one more time. Caller
5	with the last four 3225, if you'll please follow the
6	prompts to unmute by pressing star 6. The floor is
7	yours.
8	MALE SPEAKER: Yes. I want to thank the Commission
9	for all of your tireless efforts and hard work done so
10	far in regard to this redistricting. Being a 50-year
11	resident of Kern County myself, I want to encourage the
12	Commission to seek ways to find keep Kern County
13	separated from Fresno County. The two regions, although
14	they're a hundred and plus miles apart, they're decades
15	apart in their commonalities. There's really no cultural
16	connection or historical connections. And unfortunately,
17	if they were combined, it would be a forced competition,
18	really, for very scarce funds.
19	We have a unique oil-basis and industrial-basis here
20	in Kern County, and our agriculture, actually, is quite
21	different than the Fresno County area. And so I want to
22	make sure that everything that I've worked for and
23	strived for here in Kern County doesn't get taken away
24	through extending representation and combining it with
25	that Fresno County. So I'm asking that you guys would



187
keep us separate, that we would have, really, a much more
common interest with Tulare County to our immediate
north.
MR. MANOFF: Thirty seconds.
MALE SPEAKER: And I just want to thank you so much
for your time.
CHAIR TAYLOR: Thank you.
PUBLIC COMMENT MODERATOR: And right now, we will
have caller 6898. And then up next after that will be
caller 4233.
Caller 6898, if you will please follow the prompts
to unmute by pressing star 6. The floor is yours.
MS. MACIAS: Thank you so much. Good evening,
Commissioners. My name is Karina Macias. I'm a council
member for the City of Huntington Park. And I want to
address the the assembly gateway cities region draft
map.
The current draft map, unfortunately, not only does
it connect Huntington Park to cities like Lakewood the
Lakewood and Hawaiian Gardens that have very distinct
community needs and priorities, compared to the southeast
cities. But most importantly, it does disconnect us from
our surrounding community.
It is imperative that the southeast is not only
together, but the district needs to include south Los



Angeles border by the 110 freeway to the west, the 10 freeway to the north, City of Lakewood to the south, and City of Maywood to the east. These are communities that have common priorities and common needs to the City of Huntington Park. The current draft silences the Latino communities' voices.

7 I urge you to not make the same mistake that the
8 LAUSD redistricting has done in this area and closed the
9 door on true representation. I urge you to take the time
10 in this region, because any movement in the assembly
11 district in this area, not to mention also congressional,
12 can heavily impact the lives of thousands of families in
13 our communities. Thank you.

14 CHAIR TAYLOR: Thank you.

25

15 PUBLIC COMMENT MODERATOR: And right now, we will 16 have caller 4233. And then up next after that will be 17 caller 4599.

Caller 4233, if you will please follow the prompts
to unmute by pressing star 6. The floor is yours.
FEMALE SPEAKER: Thank you, Commissioners. I would
also like to thank you for all of your time and
dedication to this important effort. I am speaking to
the maps of ADMBCV, the Coachella Valley, please, mapper.
Okay. Thank you very much.



I am also commenting, as others, that I have been a

1	part of this process since April. I have testified many
2	times. I live in La Quinta, California, and it is
3	imperative that our community be held together. And if
4	you can see from this map, it's almost like a giant
5	finger right up through the middle of our community. In
6	fact, I can't even really tell if my town is in the green
7	district or the blue district. But right across the
8	street from me is the Town of Indio, which would be in
9	another assembly district.
10	The Coachella Valley is a resort and agricultural
11	community that starts in the Santa Rosa mountains and
12	Palm Springs, and really goes all the way to the Palo
13	Verde valley to the east. Right now, you have La Quinta
14	connected with Yucaipa, and those communities have
15	nothing to do with one another. You that area to the
16	west has nothing to do with tourism, has nothing to do
17	with agriculture. And in fact, I think one of your
18	efforts is to try and keep the Imperial, Coachella, and
19	Palo Verde agricultural regions together, which really
20	doesn't explain why that finger goes up into desert Hot
21	Springs, because there is no agriculture north of Indio
22	and the valley.
23	I also don't under don't understand why there is
24	the extreme disparity in the ethnic separation. In one
25	of the districts there's 63 percent white, and in the



www.escribers.net | 800-257-0885

ecribers

1	other one there is 58 percent Latino. Both of those more
2	than twice
3	MR. MANOFF: Thirty seconds.
4	FEMALE SPEAKER: dominating any other racial
5	groups in the community. I just implore you. I am
6	frustrated. I have testified so many times, as has many
7	others, that our community needs to stay together. We
8	have the association of governments that works
9	MR. MANOFF: Fifteen seconds.
10	FEMALE SPEAKER: on community projects all over
11	the Coachella Valley. Thank you very much.
12	CHAIR TAYLOR: Thank you.
13	PUBLIC COMMENT MODERATOR: And right now, we will
14	have caller 4599. And then up next after that will be
15	caller 5672.
16	Caller 4599, if you will please follow the prompts
17	to unmute by pressing star 6. The floor is yours.
18	MR. QUINONEZ: Good evening, Commissioners. I am
19	Steve Quinonez, the leader and resident of the Florence-
20	Firestone community in South Lake. I'm here to speak on
21	the draft assembly district map, currently assembly
22	district 59 that has already 75 percent Latino
23	population.
24	With your proposed maps, we will lose our Latino
25	voice in our communities of Buena Park, Florence-



1 Firestone, and Huntington Park. I have a lot of comments 2 and we have worked together to organize and advocate for our communities. With your proposed maps, you are 3 4 dividing us. Please keep us together. Thank you. 5 CHAIR TAYLOR: Thank you. PUBLIC COMMENT MODERATOR: And right now, we have 6 7 caller 5672. And up next after that will be caller 2554. Caller 5672, if you will please follow the prompts 8 9 to unmute by pressing star 6. The floor is yours. 10 MS. MULDER: Hi. My name is Janet Mulder, and I've 11 been an elected member of the Jamul/Dulzura community 12 planning group since its inception in the 1970s, charged 13 with giving land use opinions to our San Diego planning 14 commission and board of supervisors on land use. We have been -- we have lived in Jamul for almost 50 15 16 years and I grew up in San Diego County for another 30 17 years, and I'm terribly concerned that you would think 18 that our rural community should be separated from other 19 rural communities as they now exist, and would have more 20 in common with a city like Chula Vista, where we've been 21 put in one of the maps, or you combine us with North Park 22 and allow the district to go from coast to Imperial 23 County. 24 You know, the problem is that rural areas, such as 25 Jamul and Dulzura, have much in common with other rural

escribers

1	areas, such as Alpine, Ramona, Lakeside, Julian. And
2	those even up further north, as they have so much more in
3	common in their mutual concerns and solutions to
4	problems. One of the most difficult problems is that of
5	the dangers of fire and the difficulties evacuating on
6	our two-lane roads in the event of wild fires. This is
7	totally different problems than those of urban areas. In
8	fact, the problems are all quite different and
9	challenging for us to handle, even today when most of the
10	back country country folks are gathered together
11	under, like, one state congressman, or when most
12	(indiscernible) one senator.
13	To combine the rural, heavily wooded areas with the
14	density of the City of Chula Vista or North Park makes
15	little or no sense, as their problems are totally
16	different.
17	MR. MANOFF: Thirty seconds.
18	MS. MULDER: How much how much oh, I'm sorry.
19	How much wiser it is to have the unincorporated, back
20	country areas clustered together under one or two
21	districts, other than split all apart and try to blend
22	them in with all of the cities. They have
23	extraordinarily different needs and problems, and would
24	have a great difficulty even being heard with the
25	clamor

ecribers

1	MR. MANOFF: Ten seconds.
2	MS. MULDER: of voices coming from the cities.
3	Thank you so much for all of your help. Please recognize
4	that rural communities have very different needs and
5	problems. And please, and in your in all of your
6	state
7	CHAIR TAYLOR: Thank you.
8	PUBLIC COMMENT MODERATOR: And right now, we will
9	have caller 2554. And then our last hand in caller for
10	the evening will be caller 0378.
11	Caller 2554, if you will please follow the prompts
12	to unmute by pressing star 6. The floor is yours.
13	FEMALE SPEAKER: Thank you. Hi. Good evening,
14	Commissioners. I'm a resident of Manteca and I want to
15	speak to the state assembly map for the current district
16	of District 5. And I was very saddened to see the
17	proposed district map state senate district map and
18	it's stretching all the way up to Sacramento and Elk
19	Grove. Our needs are we're pretty much at the bottom
20	of the map, Manteca is. And I fear that we will have
21	very little say in in putting forth our needs, which
22	are quite different from a highly populated city like
23	Sacramento and Elk Grove.
24	We have public transportation needs, job needs,
25	agricultural needs, and water needs that are different



1	from them. And I would and we're also being cut off
2	from Tracy in this new map, which we have a lot in common
3	with and have connections with it and a working
4	cooperation with them regarding these issues of
5	transportation and water.
6	I would like the district to 5 to remain the same
7	as it is. It has worked and is you know, we're
8	getting results. And Manteca is designated a
9	disadvantaged community. We need strong representation
10	in our state senate and this will only happen if our
11	district is composed of communities and counties that
12	have common interests and needs, and a history of
13	cooperation and working together to solve problems.
14	Thank you for listening to me.
15	CHAIR TAYLOR: Thank you.
16	PUBLIC COMMENT MODERATOR: And our last but not
17	least wonderful caller. 0378, if you will please follow
18	the prompts to unmute by pressing star 6. The floor is
19	yours.
20	MALE SPEAKER: Thank you so very much for all of the
21	Commissioners who have been serving our state and doing
22	this very difficult job.
23	Today, I am concerned about our need to really be
24	sensitive about the various different cultures that are
25	California. Certainly, we have different cultures that

1	have great numbers. Nobody has a number over 50 percent,
2	which means that as we look, we have to look very
3	sensitively and culturally, developing districts that
4	create an opportunity for as many people as possible to
5	participate. In some of these districts, we must keep
6	communities together. But some of these districts, in
7	keeping them together, should be a multi-cultural kind of
8	mix as it currently exists in many of the existing
9	districts.
10	There seems to be an insensitivity to certain
11	cultures, and probably not purposefully so. We have a
12	void in leadership on the Commission and it's nobody's
13	fault, but it exists and it's real.
14	For example, in the south L.A. area, we have no
15	African American male that's democrat on the committee in
16	the south area. And yet, over 90 percent of the African
17	American males are democrat in the south L.A. area. Why
18	does we say that; why is that important? Because some of
19	the thinking is very similar.
20	MR. MANOFF: Thirty seconds.
21	MALE SPEAKER: Some of the value is similar. We
22	have packed Latinos into the 59th and we have cracked
23	Blacks out of it. We have disproportionately proposed to
24	not have an African American represent the Marina area
25	MR. MANOFF: Fifteen seconds.



1	MALE SPEAKER: which is definitely a multi-
2	cultural area, along with various cultures in the 63rd
3	assembly district. And keep the 30th senate district and
4	the senate 35 District the same. We only have two
5	African Americans in the
6	CHAIR TAYLOR: Thank you.
7	PUBLIC COMMENT MODERATOR: And that was all of our
8	callers, Chair.
9	CHAIR TAYLOR: Well, being that we have exhausted
10	our call-ins for the evening, I would like to thank
11	California for all of their input. It is in
12	invaluable and tantamount to our deliberations. So I
13	thank California for all that you have provided.
14	And guess what, Commissioners, we are going to do
15	this all again tomorrow. So tomorrow, bright and early,
16	10 a.m., we will have another feedback input meeting
17	regarding our Board of Equalization draft maps starting
18	with session one. Then session two and three and into
19	public comment. We are accepting or or we are taking
20	input feedback regarding any district any draft map
21	that you want to speak on.
22	So without hearing any other objections, I know we
23	all want to contemplate the information received and get
24	on with our evening, so that we can be bright eyed and
25	bushy tailed for tomorrow. I will bring this meeting to

ecribers

		197
1	a close and recess until tomorrow at 10 a.m.	Good job,
2	Commissioners.	
3	(Meeting ended at 8:10 p.m.)	
4		
5		
6		
7		
8		
9		
10		
11		
12		
13		
14		
15		
16		
17		
18		
19		
20		
21		
22		
23		
24		
25		
	ecribers	

	198
1	REPORTER'S CERTIFICATE
2	I do hereby certify that the testimony in the
3	foregoing hearing was taken at the time and place
4	therein stated; that the testimony of said witnesses
5	were reported by me, a disinterested person, and was
6	under my supervision thereafter transcribed into
7 8	typewriting.
9	And I further certify that I am not of counsel
10	or attorney for either or any of the parties to said
11	hearing nor in any way interested in the outcome of
12	the cause named in said caption.
13	IN WITNESS WHEREOF, I have hereunto set my hand this 12 day of December,
14	2021.
15	
16	
17	A
18 19	PETER PETTY, CER-493 Court Reporter
20	Court Keporter
21	
22	
23	
24	
25	
	ecribers

	199
1	TRANSCRIBER'S CERTIFICATE
2	T de benehu gentifu that the testimony in the
3	I do hereby certify that the testimony in the
4	foregoing hearing was taken at the time and place
5	therein stated; that the testimony of said witnesses
6	were transcribed by me, a certified transcriber and
7	a disinterested person, and was under my supervision
8	thereafter transcribed into typewriting.
9	And I further certify that I am not of counsel
10	or attorney for either or any of the parties to said
11	hearing nor in any way interested in the outcome of
12	the cause named in said caption.
13	IN WITNESS WHEREOF, I have hereunto set my hand
	this 12 day of December, 2021.
14	
15	
16	Jamie Shar
17	JAMIE GALLAGHER, CET-1243
18	
19	
20	
21	
22	
23	
24	
25	
	escribers