STATE OF CALIFORNIA

CITIZENS REDISTRICTING COMMISSION (CRC)

1

In the matter of:

REVIEW PUBLIC INPUT/LINE DRAWING MEETING

Southern California

WEDNESDAY, DECEMBER 1, 2021

11:00 a.m.

Reported by:

Claudine Metoyer

APPEARANCES

COMMISSIONERS

Isra Ahmad, Commissioner Linda Akutagawa, Commissioner Jane Andersen, Vice Chair Alicia Fernández, Commissioner Neal Fornaciari, Commissioner J. Kennedy, Commissioner Antonio Le Mons, Commissioner Sara Sadhwani, Commissioner Patricia Sinay, Commissioner Derric Taylor, Commissioner Pedro Toledo, Chair Trena Turner, Commissioner Angela Vázquez, Commissioner Russell Yee, Commissioner

STAFF

Alvaro Hernandez, Executive Director Ravindar Singh, Administrative Assistant Anthony Pane, Chief Counsel Fredy Ceja, Communications Director Marcy Kaplan, Outreach Manager Toni Antonova, Data Manager

Technical Contractors

Kristian Manoff, A/V Technical Director/Comment Moderator

Line Drawing Team

Karin MacDonald, Statewide Database Jaime Clark Kennedy Wilson, Q2 Data & Research Sivan Tratt, HaystaqDNA

VRA Counsel Strumwasser & Woocher

David Becker

Also Present Public Comment

Maria Stella Valencia Kayla Asato, Orange County Environmental Justice Margaret Susan Chang Stephanie Wilson Ana Chadquin, Latino Health Access Katie Alexawitz



www.escribers.net | 800-257-0885

Taavi Kaskla, United Domestic Workers Adria Orr, Advancing Justice Asian American Law Caucus PUBLIC COMMENT (Continued) Ethan Terry Hudgens Lourdes Cruz Mike Carroll, Irvine City Council Melenaite Fifita, Pacific Islander Health Partnership Mark Creffield, Greater High Desert Chamber of Commerce Jennifer Jones Facil Kazee Bob Tiffany, San Benito County Board of Supervisors Jennifer Oaks Alissa Deborah Allen, City of Rancho Cucamonga Larry Felchier Jesse Brad Stephanie Angela Morgan Jonathan Harry Chris Dennis Kriz, St. Philip Benizi Church Chris Bowman Sarissa Kelly Zalis Griffin Bobat Dodvan JT Vincent Tran, VietRISE Manny De Leon, Orange County Asian Pacific Islander Community Alliance Unidentified Speakers

cribers

INDEX

PAGECall to Order and Roll Call4Assembly Line Drawing/Visualization7Discussion8Closed Session8Public Comment154

1	<u>PROCEEDINGS</u>
2	Wednesday, December 1, 2021 11:00 a.m.
3	CHAIR TOLEDO: Good morning, California. Buenos
4	dias. We're on our second day of visualizations, a very
5	exciting process. We were working on San Diego, Southern
6	California yesterday, and we were able to get through
7	quite a few of the VRA districts in terms of just giving
8	feedback and direction.
9	You know, overnight I've been thinking about it, and
10	have just thinking about our process and really the
11	focus, and the direction, and trajectory of where we're
12	going, and I really do think we need to make many more
13	decisions than we've made. We've given directions, but
14	haven't really made some concrete decisions, especially
15	around some of the Los Angeles regions, the VRA regions.
16	And so for today we're going to go back, I'm going
17	to use Chair's discretion, and go back to Los Angeles and
18	focus on some of these VRA areas where we really need to
19	make some difficult decisions, I think. We've made some,
20	and we've come up with some refinements, and given
21	direction to the line drawers, but we need to do more of
22	that, and especially in some of the areas that we haven't
23	looked at.
24	And so that's what we'll be doing today, is going
25	back to Los Angeles area. And from there, as time

1	permits, we will be going to the other VRA areas, so that
2	will be impacted by that, which likely would be, if we
3	have time, the Central Valley. So we will be doing that
4	today. And so that is a change from our run of show, and
5	so I just wanted to alert the Commission, and the public.
6	With that, we will do roll call.
7	MR. SINGH: Okay, Chair.
8	Commissioner Turner.
9	COMMISSIONER TURNER: Here.
10	MR. SINGH: Commissioner Vazquez.
11	Commissioner Yee.
12	COMMISSIONER YEE: Here.
13	MR. SINGH: Commissioner Ahmad.
14	COMMISSIONER AHMAD: Here.
15	MR. SINGH: Commissioner Akutagawa.
16	Commissioner Andersen.
17	VICE CHAIR ANDERSEN: Here.
18	MR. SINGH: Commissioner Fernandez.
19	COMMISSIONER FERNANDEZ: Presente.
20	MR. SINGH: Commissioner Fornaciari.
21	COMMISSIONER FORNACIARI: Here.
22	MR. SINGH: Commissioner Kennedy.
23	COMMISSIONER KENNEDY: Here.
24	MR. SINGH: Commissioner Le Mons.
25	COMMISSIONER LE MONS: Here.



1	MR. SINGH: Commissioner Sadhwani.
2	COMMISSIONER SADHWANI: Here.
3	MR. SINGH: Commissioner Sinay.
4	COMMISSIONER SINAY: Here.
5	MR. SINGH: Commissioner Taylor.
6	COMMISSIONER TAYLOR: Presente.
7	MR. SINGH: Commissioner Toledo.
8	CHAIR TOLEDO: Here.
9	MR. SINGH: The roll call is complete, Chair.
10	CHAIR TOLEDO: Thank you, Ravi, as always. And I
11	think I I see Commissioner Akutagawa joined, so she
12	can be present as well.
13	COMMISSIONER AKUTAGAWA: Hi. I'm here now.
14	CHAIR TOLEDO: Excellent, sounds good. So I just
15	mentioned that we will be focusing on the Los Angeles
16	region, finishing up some of our VRA work there and
17	giving further direction and further concrete
18	direction and making some decisions.
19	Before we do that, we'll go into a brief closed
20	session just to go over some of the go over some of
21	the pending litigation issues that we must look at before
22	we begin this work.
23	So with that, we will adjourn to closed session
24	or not adjourn we will recess to closed session, and
25	then come back in an hour. Thank you.



CHAIR TOLEDO: Welcome back to the California
Citizens Redistricting Commission. We are coming back
from closed session on the litigation exception that
was -- no action was taken during that meeting. We will
continue on with the visualizations. We will be focusing
on the Los Angeles region.

(Closed Session)

1

8

In particular, I just want to thank the public. 8 9 We've been getting so much feedback from the public, and 10 it's something that we're looking at, and that our --11 especially with the feedback from the VRA districts which 12 we've, you know, encouraged communities to give us input 13 on these important and critical areas for fair maps. 14 And we have received significant input from the --15 from Lancaster, Palmdale area, Victor Valley area, and 16 those are areas where the Commission is going to be 17 looking at and focused on for -- we're going to start in 18 that area because we've received significant feedback, 19 and we, after consulting with VRA counsel, we do believe 20 that that VRA -- that that area has VRA considerations as 21 we've been -- as we've been hearing from the public, and 22 also from our own analysis. 2.3 And so we will be focused there. And then work

24 through the Los Angeles VRA districts. And if we have 25 time we will be continuing on to the Central Valley this



2So we will start with Jaime. Can you please load3the Los Angeles map, and go to the Palmdale area.4MS. CLARK: Just one moment.5CHAIR TOLEDO: And I think just for the public, and6for the Commission, our goal today is to really focus on7the VRA areas to get to consensus on what they look like,8the region looks like, and less on the specific aspects9of all of the underlying COIs. We need to make sure that10we address the VRA compliance aspects, and then once we11do that, then we'll come back and do refinement as time12permits.13MS. CLARK: So right now on the map, we're showing14Antelope Valley here in this area, and Victor Valley here15in this area. Currently, the boundary between these two16districts is on the county line between San Bernardino17and Los Angeles County. Additionally I'm just going18to zoom out a little bit the Antelope Valley District19currently includes areas like Tehachapi, California City,20Edwards Air Force Base, et cetera.21And the Victor Valley-based District includes22northern areas here in San Bernardino County. And I will23zoom back into these specific areas.	1	afternoon.
 MS. CLARK: Just one moment. CHAIR TOLEDO: And I think just for the public, and for the Commission, our goal today is to really focus on the VRA areas to get to consensus on what they look like, the region looks like, and less on the specific aspects of all of the underlying COIs. We need to make sure that we address the VRA compliance aspects, and then once we do that, then we'll come back and do refinement as time permits. MS. CLARK: So right now on the map, we're showing Antelope Valley here in this area, and Victor Valley here in this area. Currently, the boundary between these two districts is on the county line between San Bernardino and Los Angeles County. Additionally I'm just going to zoom out a little bit the Antelope Valley District currently includes areas like Tehachapi, California City, Edwards Air Force Base, et cetera. And the Victor Valley-based District includes northern areas here in San Bernardino County. And I will 	2	So we will start with Jaime. Can you please load
5 CHAIR TOLEDO: And I think just for the public, and 6 for the Commission, our goal today is to really focus on 7 the VRA areas to get to consensus on what they look like, 8 the region looks like, and less on the specific aspects 9 of all of the underlying COIs. We need to make sure that 10 we address the VRA compliance aspects, and then once we 11 do that, then we'll come back and do refinement as time 12 permits. 13 MS. CLARK: So right now on the map, we're showing 14 Antelope Valley here in this area, and Victor Valley here 15 in this area. Currently, the boundary between these two 16 districts is on the county line between San Bernardino 17 and Los Angeles County. Additionally I'm just going 18 to zoom out a little bit the Antelope Valley District 19 currently includes areas like Tehachapi, California City, 20 Edwards Air Force Base, et cetera. 21 And the Victor Valley-based District includes 22 horthern areas here in San Bernardino County. And I will	3	the Los Angeles map, and go to the Palmdale area.
6 for the Commission, our goal today is to really focus on 7 the VRA areas to get to consensus on what they look like, 8 the region looks like, and less on the specific aspects 9 of all of the underlying COIs. We need to make sure that 10 we address the VRA compliance aspects, and then once we 11 do that, then we'll come back and do refinement as time 12 permits. 13 MS. CLARK: So right now on the map, we're showing 14 Antelope Valley here in this area, and Victor Valley here 15 in this area. Currently, the boundary between these two 16 districts is on the county line between San Bernardino 17 and Los Angeles County. Additionally I'm just going 18 to zoom out a little bit the Antelope Valley District 19 currently includes areas like Tehachapi, California City, 20 Edwards Air Force Base, et cetera. 21 And the Victor Valley-based District includes 22 northern areas here in San Bernardino County. And I will	4	MS. CLARK: Just one moment.
7 the VRA areas to get to consensus on what they look like, 8 the region looks like, and less on the specific aspects 9 of all of the underlying COIs. We need to make sure that 10 we address the VRA compliance aspects, and then once we 11 do that, then we'll come back and do refinement as time 12 permits. 13 MS. CLARK: So right now on the map, we're showing 14 Antelope Valley here in this area, and Victor Valley here 15 in this area. Currently, the boundary between these two 16 districts is on the county line between San Bernardino 17 and Los Angeles County. Additionally I'm just going 18 to zoom out a little bit the Antelope Valley District 19 currently includes areas like Tehachapi, California City, 20 Edwards Air Force Base, et cetera. 21 And the Victor Valley-based District includes 22 northern areas here in San Bernardino County. And I will	5	CHAIR TOLEDO: And I think just for the public, and
8 the region looks like, and less on the specific aspects 9 of all of the underlying COIs. We need to make sure that 10 we address the VRA compliance aspects, and then once we 11 do that, then we'll come back and do refinement as time 12 permits. 13 MS. CLARK: So right now on the map, we're showing 14 Antelope Valley here in this area, and Victor Valley here 15 in this area. Currently, the boundary between these two 16 districts is on the county line between San Bernardino 17 and Los Angeles County. Additionally I'm just going 18 to zoom out a little bit the Antelope Valley District 19 currently includes areas like Tehachapi, California City, 20 Edwards Air Force Base, et cetera. 21 And the Victor Valley-based District includes 22 northern areas here in San Bernardino County. And I will	6	for the Commission, our goal today is to really focus on
9 of all of the underlying COIs. We need to make sure that 10 we address the VRA compliance aspects, and then once we 11 do that, then we'll come back and do refinement as time 12 permits. 13 MS. CLARK: So right now on the map, we're showing 14 Antelope Valley here in this area, and Victor Valley here 15 in this area. Currently, the boundary between these two 16 districts is on the county line between San Bernardino 17 and Los Angeles County. Additionally I'm just going 18 to zoom out a little bit the Antelope Valley District 19 currently includes areas like Tehachapi, California City, 20 Edwards Air Force Base, et cetera. 21 And the Victor Valley-based District includes 22 northern areas here in San Bernardino County. And I will	7	the VRA areas to get to consensus on what they look like,
10 we address the VRA compliance aspects, and then once we 11 do that, then we'll come back and do refinement as time 12 permits. 13 MS. CLARK: So right now on the map, we're showing 14 Antelope Valley here in this area, and Victor Valley here 15 in this area. Currently, the boundary between these two 16 districts is on the county line between San Bernardino 17 and Los Angeles County. Additionally I'm just going 18 to zoom out a little bit the Antelope Valley District 19 currently includes areas like Tehachapi, California City, 20 Edwards Air Force Base, et cetera. 21 And the Victor Valley-based District includes 22 northern areas here in San Bernardino County. And I will	8	the region looks like, and less on the specific aspects
do that, then we'll come back and do refinement as time permits. MS. CLARK: So right now on the map, we're showing Antelope Valley here in this area, and Victor Valley here in this area. Currently, the boundary between these two districts is on the county line between San Bernardino and Los Angeles County. Additionally I'm just going to zoom out a little bit the Antelope Valley District currently includes areas like Tehachapi, California City, Edwards Air Force Base, et cetera. And the Victor Valley-based District includes northern areas here in San Bernardino County. And I will	9	of all of the underlying COIs. We need to make sure that
12 permits. 13 MS. CLARK: So right now on the map, we're showing 14 Antelope Valley here in this area, and Victor Valley here 15 in this area. Currently, the boundary between these two 16 districts is on the county line between San Bernardino 17 and Los Angeles County. Additionally I'm just going 18 to zoom out a little bit the Antelope Valley District 19 currently includes areas like Tehachapi, California City, 20 Edwards Air Force Base, et cetera. 21 And the Victor Valley-based District includes 22 northern areas here in San Bernardino County. And I will	10	we address the VRA compliance aspects, and then once we
MS. CLARK: So right now on the map, we're showing Antelope Valley here in this area, and Victor Valley here in this area. Currently, the boundary between these two districts is on the county line between San Bernardino and Los Angeles County. Additionally I'm just going to zoom out a little bit the Antelope Valley District currently includes areas like Tehachapi, California City, Edwards Air Force Base, et cetera. And the Victor Valley-based District includes northern areas here in San Bernardino County. And I will	11	do that, then we'll come back and do refinement as time
Antelope Valley here in this area, and Victor Valley here in this area. Currently, the boundary between these two districts is on the county line between San Bernardino and Los Angeles County. Additionally I'm just going to zoom out a little bit the Antelope Valley District currently includes areas like Tehachapi, California City, Edwards Air Force Base, et cetera. And the Victor Valley-based District includes northern areas here in San Bernardino County. And I will	12	permits.
15 in this area. Currently, the boundary between these two districts is on the county line between San Bernardino and Los Angeles County. Additionally I'm just going to zoom out a little bit the Antelope Valley District gurrently includes areas like Tehachapi, California City, Edwards Air Force Base, et cetera. And the Victor Valley-based District includes northern areas here in San Bernardino County. And I will	13	MS. CLARK: So right now on the map, we're showing
16 districts is on the county line between San Bernardino 17 and Los Angeles County. Additionally I'm just going 18 to zoom out a little bit the Antelope Valley District 19 currently includes areas like Tehachapi, California City, 20 Edwards Air Force Base, et cetera. 21 And the Victor Valley-based District includes 22 northern areas here in San Bernardino County. And I will	14	Antelope Valley here in this area, and Victor Valley here
17 and Los Angeles County. Additionally I'm just going 18 to zoom out a little bit the Antelope Valley District 19 currently includes areas like Tehachapi, California City, 20 Edwards Air Force Base, et cetera. 21 And the Victor Valley-based District includes 22 northern areas here in San Bernardino County. And I will	15	in this area. Currently, the boundary between these two
18 to zoom out a little bit the Antelope Valley District 19 currently includes areas like Tehachapi, California City, 20 Edwards Air Force Base, et cetera. 21 And the Victor Valley-based District includes 22 northern areas here in San Bernardino County. And I will	16	districts is on the county line between San Bernardino
<pre>19 currently includes areas like Tehachapi, California City, 20 Edwards Air Force Base, et cetera. 21 And the Victor Valley-based District includes 22 northern areas here in San Bernardino County. And I will</pre>	17	and Los Angeles County. Additionally I'm just going
20 Edwards Air Force Base, et cetera. 21 And the Victor Valley-based District includes 22 northern areas here in San Bernardino County. And I will	18	to zoom out a little bit the Antelope Valley District
21 And the Victor Valley-based District includes 22 northern areas here in San Bernardino County. And I will	19	currently includes areas like Tehachapi, California City,
22 northern areas here in San Bernardino County. And I will	20	Edwards Air Force Base, et cetera.
	21	And the Victor Valley-based District includes
23 zoom back into these specific areas.	22	northern areas here in San Bernardino County. And I will
	23	zoom back into these specific areas.
24 CHAIR TOLEDO: Thank you. And if you can	24	CHAIR TOLEDO: Thank you. And if you can
25 specifically focus on the Palmdale area. Thank you very	25	specifically focus on the Palmdale area. Thank you very



1	much. So now, in looking at the VRA considerations, and
2	I think if Mr. Becker is available perhaps he can give us
3	a general overview of the VRA considerations in this
4	specific region.
5	MR. BECKER: Yes. Thank you. Hopefully my internet
6	will cooperate and you all can hear me. Can I get a few
7	nods if people can hear me okay? Okay.
8	So what we have found is that in Assembly elections,
9	all three Gingles preconditions appear in that minority
10	voters in this area of California, and the
11	Lancaster/Palmdale area, and going across into San
12	Bernardino County into the Victory Valley area, are large
13	enough to comprise the majority of an Assembly district,
14	and that there is racially polarized voting in Assembly
15	elections sufficient to trigger VRA protections for
16	Latino voters in this area.
17	CHAIR TOLEDO: Thank you. At this point we are
18	seeking suggestions from the Commission. I want really
19	concrete direction on how we can potentially modify this
20	district to meet VRA requirements.
21	Commissioner Kennedy, and then Commissioner Andersen
22	and Fernandez; we'll start with Kennedy first.
23	COMMISSIONER KENNEDY: Thank you, Chair. Just as a
24	general principle; and this is reiterating something that
25	I've said before: Having heard community input on this



1	at various points throughout the throughout the
2	process, I would urge the Commission to ensure that the
3	population if we do cross the county line, that the
4	population be balanced between a Los Angeles County
5	portion and a San Bernardino County portion so that both
6	elements of the district have an opportunity to elect a
7	candidate of their choice. Thank you.
8	CHAIR TOLEDO: Thank you, Commissioner Kennedy.
9	And Commissioner Andersen?
10	VICE CHAIR ANDERSEN: Thank you, Chair. To do this
11	process, could we please have the see the CVAP, Latino
12	CVAP heat map turned on, please.
13	CHAIR TOLEDO: Thank you. In the meantime, while
14	we're looking at the heat map. Commissioner Fernandez?
15	COMMISSIONER FERNANDEZ: Fornaciari, Fernandez, it's
16	all blended right now. Is there any way to overlay
17	Mr. Becker had provided us with a like, a similar heat
18	map type that just so that we could see or I could
19	see where some of the concentrations are. But I think
20	that would be a really good starting point for us.
21	CHAIR TOLEDO: So you'd like to look at the Gingles
22	preconditions?
23	COMMISSIONER FERNANDEZ: Is there any way to overlay
24	it with this? Or maybe there isn't.
25	MR. BECKER: Yeah, that's in a PDF and I that you
	1



1	have.
2	COMMISSIONER FERNANDEZ: Oh, okay.
3	MR. BECKER: But if you want, I can share that, and
4	show that if you think it'd be helpful.
5	COMMISSIONER FERNANDEZ: Well, probably not because
6	we need to be drawing the drawings. Ugh, I'm trying
7	to see, obviously the Palmdale side. But then on the San
8	Bernardino side we have those huge concentrations, so I'm
9	just I'm thinking out loud right now with the
10	Victorville, trying to link the two, so let me let me
11	think about it a little bit more. Thanks. And I think I
12	have those maps so I can actually reference them.
13	Thanks.
14	CHAIR TOLEDO: Thank you, Commissioner Fernandez.
15	Commissioner Akutagawa?
16	COMMISSIONER AKUTAGAWA: Thank you. I do want to
17	reference some COI testimony that perhaps to give us a
18	starting point, that mentions the cities of Hesperia,
19	Victorville, Adelanto, and Apple Valley that seem to be
20	the core of a High Desert community in the Inland Empire
21	that also are home to significant communities of color.
22	And as we can see from the heat map, they seem to also be
23	quite significantly home to a very concentrated
24	population of Latinos.
25	Separately, I believe we're for population



1 purposes, if we're crossing county boundaries, and I 2 believe that's what I've heard, just again, a starting 3 place, looking at cities like Palmdale and perhaps even 4 Lancaster as well too into -- also including Sun Village 5 and Lake Los Angeles. Perhaps that might give us an evenly-balanced starting point that aligns with what 6 7 Commissioner Kennedy mentioned. 8 CHAIR TOLEDO: That is helpful. Thank you, 9 Commissioner Akutagawa. 10 And then Jaime, if you would, taking into

11 consideration Commissioner Kennedy's feedback, and 12 Commissioner Akutagawa's feedback, if you could give us 13 some suggestions on how we might draw a VRA district in 14 this area. And what your thoughts are around this. So 15 if you can walk us through the -- and also the potential 16 opportunities, and also some of the challenges.

17 MS. CLARK: Sure. Thank you for that question. As 18 we all know, you can't draw one district without 19 impacting a different one, so I'm going to zoom the map 20 out to kind of show where these areas have some overlap 21 because -- it slows the map down; I'm going to turn off 22 the heat map with Latino CVAP. So I think that it is 23 possible to have approximately fifty percent of the 24 population in each county without creating huge ripple 25 effects, or without creating huge impacts to the rest of



1	the state, or large portions of the state, it would be
2	possible to basically have a switch, or a, you know,
3	population change just between these two districts,
4	potentially slightly impacting, actually, the Tulare-Kern
5	district.
6	And so I guess I would suggest, first, removing
7	population from this Antelope Valley District, maybe
8	assigning this area of western Antelope Valley and the
9	areas that are currently in Kern County to Tulare-Kern.
10	So I would first assign that so then you know, basically,
11	how much population you're looking at, and how much more
12	you then would need while also looking at the Latino CVAP
13	in the area that you're picking up.
14	So first, unassigning a lot of this area, in this,
15	and then and then working on creating that the
16	district that are under discussion right now, and then
17	balancing population between the remaining between the
18	remaining areas. That is how I would accomplish that.
19	CHAIR TOLEDO: And that sounds like a good plan. To
20	that, if Akutagawa and Fornaciari have any input on that
21	particular plan, please let us know. Commissioner
22	Fornaciari or Commissioner Andersen, any concerns with
23	that plan, moving forward?
24	Commissioner Andersen, any concerns with moving in
25	that direction?

1	VICE CHAIR ANDERSEN: I have some recommendations of
2	how or where to give directions to how to start.
3	CHAIR TOLEDO: Oh. And that will be excellent.
4	We're going to ask for concrete direction at the moment.
5	So Jaime, are you ready to
6	VICE CHAIR ANDERSEN: I'll wait.
7	CHAIR TOLEDO: Thank you. So yeah, and it will be
8	very helpful to have very concrete direction on what
9	areas to take out, and when areas to add in, so.
10	VICE CHAIR ANDERSEN: Yeah. So could we put the
11	CVAP back on, please?
12	CHAIR TOLEDO: And I believe Commissioner Akutagawa
13	did give some areas to add and to take out as well.
14	VICE CHAIR ANDERSEN: Yeah. I would like to go, but
15	since we're sort of looking at the LA Country right now,
16	sort of get an idea on this one. And then I totally
17	agree with, and grab that same chunk over, that
18	Commissioner Akutagawa said, in the VVHD, and see if
19	those are the same, and we can do switch, sort of.
20	But in this, Antelope, I would start with the area
21	of and I'm kind of thinking of more like a not a
22	solid block, but actually more like a C, and leaving the
23	open space of Palmdale, I believe that is
24	Correct, just like that, Jaime. It's exactly what
25	I'm thinking. And one quick question, and I don't know



<pre>1 what that is, it's just a large block, it doesn't have 2 much population in it, but directly over the Los Angeles 3 County title, that little if that has any 4 population yes. I don't know if that has the 5 population, but if you could grab that section and see 6 how much population it has. 7 CHAIR TOLEDO: So Jaime, if you can start capturing 8 some of this area. Of course, and be responsive to 9 Commissioner Andersen's question, but if you can start 10 grabbing some of this area so we can start shifting. 11 MS. CLARK: Yeah. So if it's okay, I do think the 12 most efficient way to accomplish this is going to be to 13 kind of unassign some of these areas first, and then 14 you'll know how much population you have left, how much 15 population you'll need to gain basically to start 16 balancing this, and start great. Yeah. 17 CHAIR TOLEDO: We trust your guidance. I trust your 18 guidance, so let's move forward with that. 19 MS. CLARK: Okay. That's perfect. Thank you very 20 much. 21 CHAIR TOLEDO: And so 22 MS. CLARK: So just one second, I will get that 23 ready, I'll get it started, grab the areas that you just 24 mentioned, and we'll see where we're at. 25 CHAIR TOLEDO: And while you're doing that, we'll 21 CHAIR TOLEDO: And while you're doing that, we'll</pre>		
County title, that little if that has any population yes. I don't know if that has the population, but if you could grab that section and see how much population it has. CHAIR TOLEDO: So Jaime, if you can start capturing some of this area. Of course, and be responsive to Commissioner Andersen's question, but if you can start grabbing some of this area so we can start shifting. MS. CLARK: Yeah. So if it's okay, I do think the most efficient way to accomplish this is going to be to kind of unassign some of these areas first, and then you'll know how much population you have left, how much population you'll need to gain basically to start balancing this, and start great. Yeah. CHAIR TOLEDO: We trust your guidance. I trust your guidance, so let's move forward with that. MS. CLARK: So just one second, I will get that ready, I'll get it started, grab the areas that you just mentioned, and we'll see where we're at.	1	what that is, it's just a large block, it doesn't have
4 population yes. I don't know if that has the 5 population, but if you could grab that section and see 6 how much population it has. 7 CHAIR TOLEDO: So Jaime, if you can start capturing 8 some of this area. Of course, and be responsive to 9 Commissioner Andersen's question, but if you can start 10 grabbing some of this area so we can start shifting. 11 MS. CLARK: Yeah. So if it's okay, I do think the 12 most efficient way to accomplish this is going to be to 13 kind of unassign some of these areas first, and then 14 you'll know how much population you have left, how much 15 population you'll need to gain basically to start 16 balancing this, and start great. Yeah. 17 CHAIR TOLEDO: We trust your guidance. I trust your 18 guidance, so let's move forward with that. 19 MS. CLARK: Okay. That's perfect. Thank you very 10 much. 21 CHAIR TOLEDO: And so 22 MS. CLARK: So just one second, I will get that 23 ready, I'll get it started, grab the areas that you just 24 mentioned, and we'll see where we're at.	2	much population in it, but directly over the Los Angeles
 population, but if you could grab that section and see how much population it has. CHAIR TOLEDO: So Jaime, if you can start capturing some of this area. Of course, and be responsive to Commissioner Andersen's question, but if you can start grabbing some of this area so we can start shifting. MS. CLARK: Yeah. So if it's okay, I do think the most efficient way to accomplish this is going to be to kind of unassign some of these areas first, and then you'll know how much population you have left, how much population you'll need to gain basically to start balancing this, and start great. Yeah. CHAIR TOLEDO: We trust your guidance. I trust your guidance, so let's move forward with that. MS. CLARK: Okay. That's perfect. Thank you very much. CHAIR TOLEDO: And so MS. CLARK: So just one second, I will get that ready, I'll get it started, grab the areas that you just mentioned, and we'll see where we're at. 	3	County title, that little if that has any
 how much population it has. CHAIR TOLEDO: So Jaime, if you can start capturing some of this area. Of course, and be responsive to Commissioner Andersen's question, but if you can start grabbing some of this area so we can start shifting. MS. CLARK: Yeah. So if it's okay, I do think the most efficient way to accomplish this is going to be to kind of unassign some of these areas first, and then you'll know how much population you have left, how much population you'll need to gain basically to start balancing this, and start great. Yeah. CHAIR TOLEDO: We trust your guidance. I trust your guidance, so let's move forward with that. MS. CLARK: Okay. That's perfect. Thank you very much. CHAIR TOLEDO: And so MS. CLARK: So just one second, I will get that ready, I'll get it started, grab the areas that you just mentioned, and we'll see where we're at. 	4	population yes. I don't know if that has the
 CHAIR TOLEDO: So Jaime, if you can start capturing some of this area. Of course, and be responsive to Commissioner Andersen's question, but if you can start grabbing some of this area so we can start shifting. MS. CLARK: Yeah. So if it's okay, I do think the most efficient way to accomplish this is going to be to kind of unassign some of these areas first, and then you'll know how much population you have left, how much population you'll need to gain basically to start balancing this, and start great. Yeah. CHAIR TOLEDO: We trust your guidance. I trust your guidance, so let's move forward with that. MS. CLARK: Okay. That's perfect. Thank you very much. CHAIR TOLEDO: And so MS. CLARK: So just one second, I will get that ready, I'll get it started, grab the areas that you just mentioned, and we'll see where we're at. 	5	population, but if you could grab that section and see
 some of this area. Of course, and be responsive to Commissioner Andersen's question, but if you can start grabbing some of this area so we can start shifting. MS. CLARK: Yeah. So if it's okay, I do think the most efficient way to accomplish this is going to be to kind of unassign some of these areas first, and then you'll know how much population you have left, how much population you'll need to gain basically to start balancing this, and start great. Yeah. CHAIR TOLEDO: We trust your guidance. I trust your guidance, so let's move forward with that. MS. CLARK: Okay. That's perfect. Thank you very much. CHAIR TOLEDO: And so MS. CLARK: So just one second, I will get that ready, I'll get it started, grab the areas that you just mentioned, and we'll see where we're at. 	6	how much population it has.
9 Commissioner Andersen's question, but if you can start grabbing some of this area so we can start shifting. MS. CLARK: Yeah. So if it's okay, I do think the most efficient way to accomplish this is going to be to kind of unassign some of these areas first, and then you'll know how much population you have left, how much population you'll need to gain basically to start balancing this, and start great. Yeah. CHAIR TOLEDO: We trust your guidance. I trust your guidance, so let's move forward with that. MS. CLARK: Okay. That's perfect. Thank you very much. CHAIR TOLEDO: And so MS. CLARK: So just one second, I will get that ready, I'll get it started, grab the areas that you just mentioned, and we'll see where we're at.	7	CHAIR TOLEDO: So Jaime, if you can start capturing
<pre>10 grabbing some of this area so we can start shifting. 11 MS. CLARK: Yeah. So if it's okay, I do think the 12 most efficient way to accomplish this is going to be to 13 kind of unassign some of these areas first, and then 14 you'll know how much population you have left, how much 15 population you'll need to gain basically to start 16 balancing this, and start great. Yeah. 17 CHAIR TOLEDO: We trust your guidance. I trust your 18 guidance, so let's move forward with that. 19 MS. CLARK: Okay. That's perfect. Thank you very 20 much. 21 CHAIR TOLEDO: And so 22 MS. CLARK: So just one second, I will get that 23 ready, I'll get it started, grab the areas that you just 24 mentioned, and we'll see where we're at.</pre>	8	some of this area. Of course, and be responsive to
MS. CLARK: Yeah. So if it's okay, I do think the most efficient way to accomplish this is going to be to kind of unassign some of these areas first, and then you'll know how much population you have left, how much population you'll need to gain basically to start balancing this, and start great. Yeah. CHAIR TOLEDO: We trust your guidance. I trust your guidance, so let's move forward with that. MS. CLARK: Okay. That's perfect. Thank you very much. CHAIR TOLEDO: And so MS. CLARK: So just one second, I will get that ready, I'll get it started, grab the areas that you just mentioned, and we'll see where we're at.	9	Commissioner Andersen's question, but if you can start
12 most efficient way to accomplish this is going to be to 13 kind of unassign some of these areas first, and then 14 you'll know how much population you have left, how much 15 population you'll need to gain basically to start 16 balancing this, and start great. Yeah. 17 CHAIR TOLEDO: We trust your guidance. I trust your 18 guidance, so let's move forward with that. 19 MS. CLARK: Okay. That's perfect. Thank you very 20 much. 21 CHAIR TOLEDO: And so 22 MS. CLARK: So just one second, I will get that 23 ready, I'll get it started, grab the areas that you just 24 mentioned, and we'll see where we're at.	10	grabbing some of this area so we can start shifting.
13 kind of unassign some of these areas first, and then 14 you'll know how much population you have left, how much 15 population you'll need to gain basically to start 16 balancing this, and start great. Yeah. 17 CHAIR TOLEDO: We trust your guidance. I trust your 18 guidance, so let's move forward with that. 19 MS. CLARK: Okay. That's perfect. Thank you very 20 much. 21 CHAIR TOLEDO: And so 22 MS. CLARK: So just one second, I will get that 23 ready, I'll get it started, grab the areas that you just 24 mentioned, and we'll see where we're at.	11	MS. CLARK: Yeah. So if it's okay, I do think the
14 you'll know how much population you have left, how much 15 population you'll need to gain basically to start 16 balancing this, and start great. Yeah. 17 CHAIR TOLEDO: We trust your guidance. I trust your 18 guidance, so let's move forward with that. 19 MS. CLARK: Okay. That's perfect. Thank you very 20 much. 21 CHAIR TOLEDO: And so 22 MS. CLARK: So just one second, I will get that 23 ready, I'll get it started, grab the areas that you just 24 mentioned, and we'll see where we're at.	12	most efficient way to accomplish this is going to be to
<pre>15 population you'll need to gain basically to start 16 balancing this, and start great. Yeah. 17 CHAIR TOLEDO: We trust your guidance. I trust your 18 guidance, so let's move forward with that. 19 MS. CLARK: Okay. That's perfect. Thank you very 20 much. 21 CHAIR TOLEDO: And so 22 MS. CLARK: So just one second, I will get that 23 ready, I'll get it started, grab the areas that you just 24 mentioned, and we'll see where we're at.</pre>	13	kind of unassign some of these areas first, and then
16 balancing this, and start great. Yeah. 17 CHAIR TOLEDO: We trust your guidance. I trust your 18 guidance, so let's move forward with that. 19 MS. CLARK: Okay. That's perfect. Thank you very 20 much. 21 CHAIR TOLEDO: And so 22 MS. CLARK: So just one second, I will get that 23 ready, I'll get it started, grab the areas that you just 24 mentioned, and we'll see where we're at.	14	you'll know how much population you have left, how much
<pre>17 CHAIR TOLEDO: We trust your guidance. I trust your 18 guidance, so let's move forward with that. 19 MS. CLARK: Okay. That's perfect. Thank you very 20 much. 21 CHAIR TOLEDO: And so 22 MS. CLARK: So just one second, I will get that 23 ready, I'll get it started, grab the areas that you just 24 mentioned, and we'll see where we're at.</pre>	15	population you'll need to gain basically to start
<pre>18 guidance, so let's move forward with that. 19 MS. CLARK: Okay. That's perfect. Thank you very 20 much. 21 CHAIR TOLEDO: And so 22 MS. CLARK: So just one second, I will get that 23 ready, I'll get it started, grab the areas that you just 24 mentioned, and we'll see where we're at.</pre>	16	balancing this, and start great. Yeah.
MS. CLARK: Okay. That's perfect. Thank you very much. CHAIR TOLEDO: And so MS. CLARK: So just one second, I will get that ready, I'll get it started, grab the areas that you just mentioned, and we'll see where we're at.	17	CHAIR TOLEDO: We trust your guidance. I trust your
<pre>20 much. 21 CHAIR TOLEDO: And so 22 MS. CLARK: So just one second, I will get that 23 ready, I'll get it started, grab the areas that you just 24 mentioned, and we'll see where we're at.</pre>	18	guidance, so let's move forward with that.
21 CHAIR TOLEDO: And so 22 MS. CLARK: So just one second, I will get that 23 ready, I'll get it started, grab the areas that you just 24 mentioned, and we'll see where we're at.	19	MS. CLARK: Okay. That's perfect. Thank you very
MS. CLARK: So just one second, I will get that ready, I'll get it started, grab the areas that you just mentioned, and we'll see where we're at.	20	much.
23 ready, I'll get it started, grab the areas that you just 24 mentioned, and we'll see where we're at.	21	CHAIR TOLEDO: And so
24 mentioned, and we'll see where we're at.	22	MS. CLARK: So just one second, I will get that
	23	ready, I'll get it started, grab the areas that you just
25 CHAIR TOLEDO: And while you're doing that, we'll	24	mentioned, and we'll see where we're at.
	25	CHAIR TOLEDO: And while you're doing that, we'll



1	take discussion with Commissioner Andersen, if she has
2	additional discussion around that, and then Commissioner
3	Vazquez.
4	VICE CHAIR ANDERSEN: Yes. So as she's doing that,
5	yes. My idea is to take that, essentially, large C area
6	and connect it with that same area that Commissioner
7	Akutagawa mentioned, Hesperia, not necessarily taking all
8	of Apple Valley, Victor Valley, because there are large
9	sections which are you know, are not the same density
10	of CVAP, and we're trying to see how we can make this
11	district.
12	CHAIR TOLEDO: Thank you, Commissioner Andersen.
13	Commissioner Vazquez?
14	And Jaime, let us know when you're ready, too.
15	Commissioner Vazquez, did you have a comment,
16	question? I think you're on mute, or we can't hear you.
17	I think we're having technical issues. Let us know when
18	your audio is working.
19	COMMISSIONER AKUTAGAWA: Is your computer on mute
20	too?
21	COMMISSIONER VAZQUEZ: Here we go. You all should
22	hear me now. Okay, great. So I agree where this is
23	going. Just wanted to note that I think, to the extent
24	possible, I don't think they need to be completely whole,
25	but I do think that the majority of Lancaster and



	IO
1	Palmdale, specifically, should be included in sort of the
2	attempt at district, sort of, pairing with the Victor
3	Valley, with those sections.
4	Again, don't need to be kept whole, but I think
5	there's just such a concentration of both population of
6	particularly Latinos in those cities that I think it
7	makes sense for us to try to include the majority of
8	those of those two particular cities.
9	CHAIR TOLEDO: Great. So once we start adding
10	areas, we'll take the we'll take that we'll take
11	that into consideration. And if you can give that in
12	very concrete direction, as you just did, once we get to
13	that point.
14	MS. CLARK: So I believe, Commissioner Andersen,
15	this is generally the area you wished to include, and
16	this right now is almost sixty percent of a district; it
17	needs about thirty-nine percent of a district to complete
18	your or to meet your population requirements.
19	VICE CHAIR ANDERSEN: So this, we're trying to get
20	to essentially half a district here, so we can get half a
21	district in the other, put them together, so one
22	district, and then the other a district out of the
23	since we're taking two districts, trying to make a VRA in
24	the middle here, and the remaining would be the second.
25	CHAIR TOLEDO: So we're trying to. But it may not

www.escribers.net | 800-257-0885

ecribers

1	be possible given the if we look at the heat map, and
2	maybe, Jaime, you can give us a little bit of
3	information, but when I look at this heat map I see
4	strong concentrations on the Los Angeles/Palmdale area,
5	less on the San Bernardino side. And so it may not be
6	possible to achieve compliance of the Voting Rights Act
7	and also do the half and half. But we can try to get it
8	as close as possible.
9	MS. CLARK: Yeah
10	CHAIR TOLEDO: Can you give us guidance on how to do
11	that?
12	MS. CLARK: I would suggest from here, trying to
13	meet your fifty percent CVAP, and then you can, you know,
14	refine from there, once you know for sure that you've got
15	that population that you need.
16	CHAIR TOLEDO: So that's great. So if you would
17	begin the process of expanding population and getting the
18	population in there. So do we have any concrete
19	direction from Commissioners for Jaime, in terms of what
20	communities to add?
21	Commissioner Vazquez?
22	COMMISSIONER VAZQUEZ: Yeah, I would start sort
23	of I would aim south, and then we can work I would
24	say go up per population. So I'd start with, sort of,
25	Pinon Hills, Phelan, Oak Hills, Hesperia, and



1	Victorville, and see where that gets us, and then we can
2	start yeah.
3	CHAIR TOLEDO: And I think that is in alignment with
4	what Commissioner Akutagawa and what Commissioner
5	Andersen had said, as well as Commissioner Kennedy. So
6	let's move in that direction.
7	(Pause)
8	CHAIR TOLEDO: Commissioner Akutagawa, if you have
9	some comment while we're while this is being
10	constructed?
11	COMMISSIONER AKUTAGAWA: Yes. I'm going because
12	what I did read in terms of some of the COI testimony, is
13	that Victorville is an important part of this, and I'm
14	wondering if, as much as, you know, we I know people
15	don't like to be split, whether it's better to split
16	Pinon Hills and Phelan, and include more of Victorville
17	as well as Spring it looks like Spring Valley Lake.
18	CHAIR TOLEDO: Thank you. That will be helpful as
19	we get to refinement.
20	Ms. Clarke?
21	MS. CLARK: Thank you. So just what is highlighted
22	on the map is Pinon Hills, Phelan, [Phe-lon] and I
23	don't know how to say that one, apologies Hesperia,
24	Oak Hills, some of the unincorporated areas, and then
25	southern, sort of southwestern Victorville. And the

1	percent deviation is good, it's negative 1.28 percent,
2	the Latino CVAP is 46.9 percent, so basically some areas
3	with less Latino CVAP concentrations need to be removed
4	in areas where more Latino CVAP concentrations need to be
5	added.
6	CHAIR TOLEDO: Okay. At this point, are you
7	suggesting we add this area to the district we're
8	creating?
9	MS. CLARK: I would suggest, potentially, removing
10	maybe starting with some of the southern Hesperia area,
11	from what would be added to this district and kind of
12	working from there. Would it be okay if I made that
13	change?
14	CHAIR TOLEDO: Absolutely.
15	Commissioner Andersen, if you have some feedback?
16	VICE CHAIR ANDERSEN: Yes. I like what we're doing
17	here, and what I would like to do is, along with what
18	Jaime is essentially planning on doing, going up a bit
19	north in this section. I'd also like to, in the Antelope
20	section, the northern border with Kern County, I'd like
21	to draw that line down. It would reduce some of the
22	but that's population which is certainly not Latino.
23	CHAIR TOLEDO: Thank you. As we finish this
24	process, we'll look at that as well. Thank you.
25	MS. CLARK: So this area, it'd be negative 6.6

1	percent deviation, and have a Latino CVAP of 47.23
2	percent; I could commit this change and then move that
3	border down per Commissioner Andersen's suggestion, and
4	then continue working on this.
5	CHAIR TOLEDO: Do you think that adding moving
6	the border down is going to help in meeting the
7	requirements or based on what you're looking at at
8	this point?
9	MS. CLARK: I don't think that it will hurt.
10	CHAIR TOLEDO: Perfect.
11	MS. CLARK: I don't think that there's a ton of
12	population in there, but there is some population.
13	CHAIR TOLEDO: Okay. So let's let's commit this.
14	I don't see any objections. So let's commit this, and
15	then let's look at I agree, I don't see a lot of
16	population, so it shouldn't be it shouldn't hurt us in
17	our goal. It might help.
18	So while you're doing that, we'll hear from
19	Commissioner Vazquez, and Commissioner Akutagawa, and
20	Commissioner Fornaciari, to see if they have any concrete
21	guidance on next steps to get us to a compliant VRA
22	district. That also is in alignment with the community
23	input we've received. Akutagawa?
24	COMMISSIONER AKUTAGAWA: Yeah. As Jaime is bringing
25	down the northern border in the Antelope Valley, I would



1	still like to also go back to that Victorville/Spring
2	Valley area and try to capture more of those areas.
3	Again, I think, going back to some of the COI testimony
4	those the Victor Valley oh, Victorville and
5	Hesperia were noted.
6	Adelanto and Apple Valley were mentioned, but they
7	do have lower Latino CVAP, so as we're, I think trying to
8	create this, I think we should try to first capture the
9	areas where there's higher Latino CVAP, which it does
10	look like Victorville and Spring Valley Spring Valley
11	Lake, yeah.
12	CHAIR TOLEDO: Thank you. Yeah, that is the plan.
13	Ms. Clark?
14	MS. CLARK: Thanks. So the highlighted area is a
15	little over 1,600 people. Making this change would move
16	the Latino CVAP from 47.23 percent to 47.29 percent.
17	Please let me know if it
18	CHAIR TOLEDO: So it doesn't make it doesn't make
19	too much a difference because the population is so low,
20	is our I'm fine with committing this change. In terms
21	of the compactness, it's becoming a little bit more
22	compact. So let's commit it.
23	All right, let's hear from Commissioner Fornaciari
24	to see.
25	COMMISSIONER FORNACIARI: I'll wait until after

1	Commissioner Akutagawa's change is made to see if that
2	has something
3	CHAIR TOLEDO: Oh, good. Let's add Commissioner
4	Akutagawa's changes, and then we'll go on to Commissioner
5	Fornaciari for his direction.
6	MS. CLARK: Commissioner Akutagawa, is there a
7	specific area you would like me to add?
8	CHAIR TOLEDO: I believe it was the Victorville.
9	COMMISSIONER AKUTAGAWA: Yeah, the Victorville. I
10	wish you could see my cursor. In looking at the map,
11	it's going yeah, you kind of have it, you just might
12	need to pare away some of the areas where there's no
13	Latino CVAP really.
14	MS. CLARK: Okay. So I will start doing that. This
15	is the rest of City of Victorville. Making this change
16	will make the deviation 9.6 percent, and the Latino CVAP
17	47.14 percent. I will start removing some of the areas
18	in Northern (audio interference), so it's a lot less
19	populated up there. I'm just going to keep kind of
20	removing some areas, trying to get closer to that needed
21	population.
22	COMMISSIONER AKUTAGAWA: What about also going a
23	little bit west of Victorville, like almost straight
24	across you could see yeah, exactly, and maybe even up
25	into Adelanto, if where are we in deviation right now?

1	MS. CLARK: Right now we're still at 6.1 percent
2	deviation; adding this area would make the Antelope
3	Valley, Victor Valley District 47.34 percent Latino CVAP,
4	it's currently at 47.29 percent.
5	COMMISSIONER AKUTAGAWA: And would splitting Phelan
6	and Pinon Hills move removing some of that southern
7	parts of it, also help I don't know how how much
8	population they would have there, and if it would also
9	help raise the CVAP.
10	MS. CLARK: I think that one if I may, I might
11	suggest trying removing them all together,
12	(indiscernible) across the counties through this less
13	populated area, and then grabbing the populations, like
14	here, kind of right in the center of Victor Valley, like
15	parts of Adelanto, parts of Victorville, parts of
16	Hesperia, and seeing where that would get you. If that
17	sounds okay with the Commission, I would suggest that.
18	COMMISSIONER AKUTAGAWA: That's sounds good.
19	CHAIR TOLEDO: That sounds excellent. Let's move in
20	that direction.
21	Commissioner Fornaciari, did you have any comment on
22	how to get to the fifty percent plus?
23	COMMISSIONER FORNACIARI: Yeah, but let's finish
24	this. Okay?
25	CHAIR TOLEDO: Yeah.

1	COMMISSIONER FORNACIARI: Let's exercise that first,
2	and then I'll see where we're going. Okay?
3	CHAIR TOLEDO: And Commissioner Taylor?
4	COMMISSIONER TAYLOR: Yes. Jaime, would it be
5	advisable to based on CVAP numbers to move Mountain
6	Meadows and Tehachapi, because of their lower Latino
7	CVAP, into the district to the north? So that would
8	be because that could help with the proportions into
9	Tulare-Kern?
10	MS. CLARK: Yeah. Thank you for that suggestion.
11	Right now those are the removed and in the Tulare-Kern
12	area right now.
13	COMMISSIONER TAYLOR: Okay, thank you.
14	MS. CLARK: So I think, yeah. So if this
15	highlighted area was included, it would be joining this
16	Hesperia with this area, kind of making a bridge to
17	the Antelope Valley areas. This would be 2.49 percent
18	deviation, and 48.86 percent Latino CVAP. One suggestion
19	is you could try making this change, maybe adding some of
20	this area a little bit, and potentially looking at
21	removing some area right here that's currently assigned
22	to the Antelope District, if you wish.
23	CHAIR TOLEDO: Let's move in that direction. Yes.
24	(Pause)
25	CHAIR TOLEDO: While waiting for the change,

1	Commissioner Fornaciari, Commissioner Fernandez,
2	anything, any comment relating to potential changes that
3	will get us to the fifty percent plus?
4	COMMISSIONER FORNACIARI: Yeah, I thought I
5	thought that when we first started, and she took out the
6	area south of Oak Hill, I thought we'd gotten to fifty
7	percent CVAP at that point, but maybe I just wished that
8	we had. I don't know, but it I don't know if grabbing
9	some of this Oak Hill might help. And maybe we're
10	getting to the point where this is an offline exercise
11	for Jaime to refine and get us to our goals.
12	CHAIR TOLEDO: Yeah. So we may need to get to
13	and we probably do need to get to the point where we give
14	the general input, and give directions for Jaime to get
15	us to compliance here.
16	Commissioner Fernandez?
17	COMMISSIONER FERNANDEZ: Yeah. I just had a I
18	mean, I agree with giving Jaime general direction, but
19	I Jaime, I believe when we had the Victorville and
20	maybe Adelanto, it didn't change the CVAP, but the
21	population wasn't that high, so if we don't have to split
22	up the cities, I would prefer to keep the cities if it's
23	really not going to hinder the VRA.
24	I don't know how the rest of the Commissioners feel,
25	but that could also be additional direction that you



1 could work on later. Thank you.

2	MS. CLARK: Thank you so much for that. So we
3	are I'm happy to work on that offline later today,
4	this evening. I did want to note when I turned the
5	blocks off, I did want to note that currently the Victor
6	Valley-based or the San Bernardino County-based
7	District, is negative 39 percent, and the Tulare-Kern
8	District is over by 34.58 percent. Would the Commission
9	(audio interference) me to try to join these areas
10	together to make the districts more balanced before we
11	move on?
12	CHAIR TOLEDO: Feedback from Commissioners?
13	Commissioner Fornaciari, Commissioner Turner, and
14	Vazquez.
15	COMMISSIONER FORNACIARI: Yeah. I think that's a
16	great idea. I'd like to you know, you had talked,
17	initially, Jaime, that you were hoping this could just be
18	a two-district swap. So if we can do that, I think that
19	would be outstanding.
20	CHAIR TOLEDO: Can you give direction for that?
21	COMMISSIONER FORNACIARI: Please do that. I direct
22	you to do that. You know, I mean, I think you understand
23	what
24	CHAIR TOLEDO: Yeah, I
25	COMMISSIONER FORNACIARI: So okay, here's my

28

e

cribers

1direction. Work on creating a VRA district kind of in2the direction that we were going using using just3those two districts. And if you could come back with4that, that would be outstanding. Thank you.5CHAIR TOLEDO: Commissioner Turner?6COMMISSIONER TURNER: Thank you. In addition with7that, Jaime, if it helps with your offline there's also8community of interest testimony that may help with that,9keeping these cities together when you're moving,10considering, you know, so with Adelanto, Hesperia,11Victorville, Apple Valley, so any of those that can go12into that district when you're doing the work, would be13great.14CHAIR TOLEDO: Thank you, Commissioner Turner.15Commissioner Vazquez?16COMMISSIONER VAZQUEZ: Yeah. I was just going to17say that I am not completely sold that the this, like,18current C-shape in what is now the Antelope, the new19Antelope district is helping us with our goals of getting20a VRA district in the center. So my direction is if we21need if we need to eliminate that shape, I would like22us to do so in the Antelope district.23CHAIR TOLEDO: Thank you. We'll reconcile all the24directions in a moment. Commissioner Taylor?		
 those two districts. And if you could come back with that, that would be outstanding. Thank you. CHAIR TOLEDO: Commissioner Turner? COMMISSIONER TURNER: Thank you. In addition with that, Jaime, if it helps with your offline there's also community of interest testimony that may help with that, keeping these cities together when you're moving, considering, you know, so with Adelanto, Hesperia, Victorville, Apple Valley, so any of those that can go into that district when you're doing the work, would be great. CHAIR TOLEDO: Thank you, Commissioner Turner. Commissioner Vazquez? COMMISSIONER VAZQUEZ: Yeah. I was just going to say that I am not completely sold that the this, like, current C-shape in what is now the Antelope, the new Antelope district in the center. So my direction is if we need if we need to eliminate that shape, I would like us to do so in the Antelope district. CHAIR TOLEDO: Thank you. We'll reconcile all the directions in a moment. Commissioner Taylor? 	1	direction. Work on creating a VRA district kind of in
4 that, that would be outstanding. Thank you. 5 CHAIR TOLEDO: Commissioner Turner? 6 COMMISSIONER TURNER: Thank you. In addition with 7 that, Jaime, if it helps with your offline there's also 8 community of interest testimony that may help with that, 9 keeping these cities together when you're moving, 10 considering, you know, so with Adelanto, Hesperia, 11 Victorville, Apple Valley, so any of those that can go 12 into that district when you're doing the work, would be 13 great. 14 CHAIR TOLEDO: Thank you, Commissioner Turner. 15 Commissioner Vazquez? 16 COMMISSIONER VAZQUEZ: Yeah. I was just going to 17 say that I am not completely sold that the this, like, 18 current C-shape in what is now the Antelope, the new 19 Antelope district is helping us with our goals of getting 20 a VRA district in the center. So my direction is if we 21 need if we need to eliminate that shape, I would like 22 us to do so in the Antelope district. 23 CHAIR TOLEDO: Thank you. We'll reconcile all the 24 directions in a moment. Commissioner Taylor?	2	the direction that we were going using using just
5 CHAIR TOLEDO: Commissioner Turner? 6 COMMISSIONER TURNER: Thank you. In addition with 7 that, Jaime, if it helps with your offline there's also 8 community of interest testimony that may help with that, 9 keeping these cities together when you're moving, 10 considering, you know, so with Adelanto, Hesperia, 11 Victorville, Apple Valley, so any of those that can go 12 into that district when you're doing the work, would be 13 great. 14 CHAIR TOLEDO: Thank you, Commissioner Turner. 15 Commissioner Vazquez? 16 COMMISSIONER VAZQUEZ: Yeah. I was just going to 17 say that I am not completely sold that the this, like, 18 current C-shape in what is now the Antelope, the new 19 Antelope district is helping us with our goals of getting 20 a VRA district in the center. So my direction is if we 21 need if we need to eliminate that shape, I would like 22 us to do so in the Antelope district. 23 CHAIR TOLEDO: Thank you. We'll reconcile all the 24 directions in a moment. Commissioner Taylor?	3	those two districts. And if you could come back with
 COMMISSIONER TURNER: Thank you. In addition with that, Jaime, if it helps with your offline there's also community of interest testimony that may help with that, keeping these cities together when you're moving, considering, you know, so with Adelanto, Hesperia, Victorville, Apple Valley, so any of those that can go into that district when you're doing the work, would be great. CHAIR TOLEDO: Thank you, Commissioner Turner. Commissioner Vazquez? COMMISSIONER VAZQUEZ: Yeah. I was just going to say that I am not completely sold that the this, like, current C-shape in what is now the Antelope, the new Antelope district is helping us with our goals of getting a VRA district in the center. So my direction is if we need if we need to eliminate that shape, I would like us to do so in the Antelope district. CHAIR TOLEDO: Thank you. We'll reconcile all the directions in a moment. Commissioner Taylor? 	4	that, that would be outstanding. Thank you.
 that, Jaime, if it helps with your offline there's also community of interest testimony that may help with that, keeping these cities together when you're moving, considering, you know, so with Adelanto, Hesperia, Victorville, Apple Valley, so any of those that can go into that district when you're doing the work, would be great. CHAIR TOLEDO: Thank you, Commissioner Turner. Commissioner Vazquez? COMMISSIONER VAZQUEZ: Yeah. I was just going to say that I am not completely sold that the this, like, current C-shape in what is now the Antelope, the new Antelope district in the center. So my direction is if we need if we need to eliminate that shape, I would like us to do so in the Antelope district. CHAIR TOLEDO: Thank you. We'll reconcile all the directions in a moment. Commissioner Taylor? 	5	CHAIR TOLEDO: Commissioner Turner?
<pre>8 community of interest testimony that may help with that, 9 keeping these cities together when you're moving, 10 considering, you know, so with Adelanto, Hesperia, 11 Victorville, Apple Valley, so any of those that can go 12 into that district when you're doing the work, would be 13 great. 14 CHAIR TOLEDO: Thank you, Commissioner Turner. 15 Commissioner Vazquez? 16 COMMISSIONER VAZQUEZ: Yeah. I was just going to 17 say that I am not completely sold that the this, like, 18 current C-shape in what is now the Antelope, the new 19 Antelope district is helping us with our goals of getting 20 a VRA district in the center. So my direction is if we 11 need if we need to eliminate that shape, I would like 12 us to do so in the Antelope district. 13 CHAIR TOLEDO: Thank you. We'll reconcile all the 14 directions in a moment. Commissioner Taylor?</pre>	6	COMMISSIONER TURNER: Thank you. In addition with
9 keeping these cities together when you're moving, considering, you know, so with Adelanto, Hesperia, Victorville, Apple Valley, so any of those that can go into that district when you're doing the work, would be great. CHAIR TOLEDO: Thank you, Commissioner Turner. Commissioner Vazquez? COMMISSIONER VAZQUEZ: Yeah. I was just going to say that I am not completely sold that the this, like, current C-shape in what is now the Antelope, the new Antelope district is helping us with our goals of getting a VRA district in the center. So my direction is if we need if we need to eliminate that shape, I would like us to do so in the Antelope district. CHAIR TOLEDO: Thank you. We'll reconcile all the directions in a moment. Commissioner Taylor?	7	that, Jaime, if it helps with your offline there's also
<pre>10 considering, you know, so with Adelanto, Hesperia, 11 Victorville, Apple Valley, so any of those that can go 12 into that district when you're doing the work, would be 13 great. 14 CHAIR TOLEDO: Thank you, Commissioner Turner. 15 Commissioner Vazquez? 16 COMMISSIONER VAZQUEZ: Yeah. I was just going to 17 say that I am not completely sold that the this, like, 18 current C-shape in what is now the Antelope, the new 19 Antelope district is helping us with our goals of getting 20 a VRA district in the center. So my direction is if we 21 need if we need to eliminate that shape, I would like 22 us to do so in the Antelope district. 23 CHAIR TOLEDO: Thank you. We'll reconcile all the 24 directions in a moment. Commissioner Taylor?</pre>	8	community of interest testimony that may help with that,
11 Victorville, Apple Valley, so any of those that can go 12 into that district when you're doing the work, would be 13 great. 14 CHAIR TOLEDO: Thank you, Commissioner Turner. 15 Commissioner Vazquez? 16 COMMISSIONER VAZQUEZ: Yeah. I was just going to 17 say that I am not completely sold that the this, like, 18 current C-shape in what is now the Antelope, the new 19 Antelope district is helping us with our goals of getting 20 a VRA district in the center. So my direction is if we 11 need if we need to eliminate that shape, I would like 22 us to do so in the Antelope district. 23 CHAIR TOLEDO: Thank you. We'll reconcile all the 24 directions in a moment. Commissioner Taylor?	9	keeping these cities together when you're moving,
12 into that district when you're doing the work, would be 13 great. 14 CHAIR TOLEDO: Thank you, Commissioner Turner. 15 Commissioner Vazquez? 16 COMMISSIONER VAZQUEZ: Yeah. I was just going to 17 say that I am not completely sold that the this, like, 18 current C-shape in what is now the Antelope, the new 19 Antelope district is helping us with our goals of getting 20 a VRA district in the center. So my direction is if we 11 need if we need to eliminate that shape, I would like 22 us to do so in the Antelope district. 23 CHAIR TOLEDO: Thank you. We'll reconcile all the 24 directions in a moment. Commissioner Taylor?	10	considering, you know, so with Adelanto, Hesperia,
<pre>13 great. 14 CHAIR TOLEDO: Thank you, Commissioner Turner. 15 Commissioner Vazquez? 16 COMMISSIONER VAZQUEZ: Yeah. I was just going to 17 say that I am not completely sold that the this, like, 18 current C-shape in what is now the Antelope, the new 19 Antelope district is helping us with our goals of getting 20 a VRA district in the center. So my direction is if we 21 need if we need to eliminate that shape, I would like 22 us to do so in the Antelope district. 23 CHAIR TOLEDO: Thank you. We'll reconcile all the 24 directions in a moment. Commissioner Taylor?</pre>	11	Victorville, Apple Valley, so any of those that can go
CHAIR TOLEDO: Thank you, Commissioner Turner. Commissioner Vazquez? COMMISSIONER VAZQUEZ: Yeah. I was just going to say that I am not completely sold that the this, like, current C-shape in what is now the Antelope, the new Antelope district is helping us with our goals of getting a VRA district in the center. So my direction is if we need if we need to eliminate that shape, I would like us to do so in the Antelope district. CHAIR TOLEDO: Thank you. We'll reconcile all the directions in a moment. Commissioner Taylor?	12	into that district when you're doing the work, would be
15 Commissioner Vazquez? 16 COMMISSIONER VAZQUEZ: Yeah. I was just going to 17 say that I am not completely sold that the this, like, 18 current C-shape in what is now the Antelope, the new 19 Antelope district is helping us with our goals of getting 20 a VRA district in the center. So my direction is if we 21 need if we need to eliminate that shape, I would like 22 us to do so in the Antelope district. 23 CHAIR TOLEDO: Thank you. We'll reconcile all the 24 directions in a moment. Commissioner Taylor?	13	great.
16 COMMISSIONER VAZQUEZ: Yeah. I was just going to 17 say that I am not completely sold that the this, like, 18 current C-shape in what is now the Antelope, the new 19 Antelope district is helping us with our goals of getting 20 a VRA district in the center. So my direction is if we 21 need if we need to eliminate that shape, I would like 22 us to do so in the Antelope district. 23 CHAIR TOLEDO: Thank you. We'll reconcile all the 24 directions in a moment. Commissioner Taylor?	14	CHAIR TOLEDO: Thank you, Commissioner Turner.
<pre>17 say that I am not completely sold that the this, like, 18 current C-shape in what is now the Antelope, the new 19 Antelope district is helping us with our goals of getting 20 a VRA district in the center. So my direction is if we 21 need if we need to eliminate that shape, I would like 22 us to do so in the Antelope district. 23 CHAIR TOLEDO: Thank you. We'll reconcile all the 24 directions in a moment. Commissioner Taylor?</pre>	15	Commissioner Vazquez?
<pre>18 current C-shape in what is now the Antelope, the new 19 Antelope district is helping us with our goals of getting 20 a VRA district in the center. So my direction is if we 21 need if we need to eliminate that shape, I would like 22 us to do so in the Antelope district. 23 CHAIR TOLEDO: Thank you. We'll reconcile all the 24 directions in a moment. Commissioner Taylor?</pre>	16	COMMISSIONER VAZQUEZ: Yeah. I was just going to
19 Antelope district is helping us with our goals of getting 20 a VRA district in the center. So my direction is if we 21 need if we need to eliminate that shape, I would like 22 us to do so in the Antelope district. 23 CHAIR TOLEDO: Thank you. We'll reconcile all the 24 directions in a moment. Commissioner Taylor?	17	say that I am not completely sold that the this, like,
20 a VRA district in the center. So my direction is if we 21 need if we need to eliminate that shape, I would like 22 us to do so in the Antelope district. 23 CHAIR TOLEDO: Thank you. We'll reconcile all the 24 directions in a moment. Commissioner Taylor?	18	current C-shape in what is now the Antelope, the new
21 need if we need to eliminate that shape, I would like 22 us to do so in the Antelope district. 23 CHAIR TOLEDO: Thank you. We'll reconcile all the 24 directions in a moment. Commissioner Taylor?	19	Antelope district is helping us with our goals of getting
22 us to do so in the Antelope district. 23 CHAIR TOLEDO: Thank you. We'll reconcile all the 24 directions in a moment. Commissioner Taylor?	20	a VRA district in the center. So my direction is if we
23 CHAIR TOLEDO: Thank you. We'll reconcile all the 24 directions in a moment. Commissioner Taylor?	21	need if we need to eliminate that shape, I would like
24 directions in a moment. Commissioner Taylor?	22	us to do so in the Antelope district.
	23	CHAIR TOLEDO: Thank you. We'll reconcile all the
25 COMMISSIONED TAVIOD, Thank you There is some	24	directions in a moment. Commissioner Taylor?
25 COMMISSIONER TAILOR: INdik you. There is some	25	COMMISSIONER TAYLOR: Thank you. There is some



1	community input, and again I'm looking at the
2	proportional numbers in order to create a VRA district.
3	Is there some thought to adding California City to that,
4	to that northern district?
5	CHAIR TOLEDO: Thank you, Commissioner Taylor.
6	Commissioner Turner?
7	Okay, so Ms. Clarke?
8	MS. CLARK: Thank you. So what is on the map right
9	now, I'm going to zoom out, this would just impact the
10	Victor Valley the San Bernardino-based district, the
11	Tulare-Kern, and then the northern Los Angeles County
12	area. Moving these areas, which are kind of the rest of
13	Antelope Valley, and northwestern Los Angeles County, and
14	then including sort of the California City, Edwards Air
15	Force Base areas with the rest of the San Bernardino
16	County-based district, that would it would leave the
17	San Bernardino County-based District at a little bit over
18	negative five percent.
19	This is something that, you know, the Commission
20	could you could direct me to make this change right
21	now. And then as I'm working on this Antelope Valley and
22	Victor Valley-based district, we'll also, you know, fix
23	the deviation in that area as well, so that you have
24	balanced districts, and a district that is over fifty
25	percent Latino CVAP next time you look at this.



	JI JI
1	CHAIR TOLEDO: Commissioner Kennedy?
2	MS. CLARK: Would that be okay?
3	CHAIR TOLEDO: Let's hear from Commissioner Kennedy,
4	and then we'll decide.
5	COMMISSIONER KENNEDY: Thank you, Chair. Again, I
6	would like to urge us, to the extent possible, to ensure
7	in this area, when we we're crossing county lines, that
8	populations are balanced between counties.
9	Jaime, the other thing is that yesterday, in giving
10	direction to Sivan, she was asked to look at that. The
11	boundaries of what is on your map as SECA, but the
12	southeastern part of San Bernardino County, at all
13	levels, that is tying into eastern Riverside, and down
14	into Imperial County so that we can have a uniform
15	western boundary of that area, which is going to make the
16	administrative portion of this much easier.
17	So you know, seeing that SECA is slightly
18	overpopulated, I know that's not a densely populated
19	area, but you know, we might pick up a little bit. I
20	just want you to be aware that we do want to adjust that
21	area that's going down into Riverside and Imperial, so
22	that we have a uniform, western boundary with that
23	element. Thank you.
24	CHAIR TOLEDO: Thank you.
25	MS. CLARK: Thank you. Sivan and I will definitely

1	collaborate on this to make that possible. Thank you.
2	CHAIR TOLEDO: Okay. So I believe, Jaime, we're
3	asking about direction to add this area, this space to
4	that district. And am I do I hear is there any
5	opposition to adding this space to the district?
6	Seeing none, we'll add this area to the district.
7	MS. CLARK: Thank you. One moment while the program
8	makes that change.
9	CHAIR TOLEDO: Thank you. Then we'll go over our
10	decision points now. What we decided on for this area,
11	and the direction that we were giving to Jaime, and then
12	we'll move on to our next area of focus.
13	(Pause)
14	MS. CLARK: So that change was made, and we're ready
15	to move on to any area.
16	CHAIR TOLEDO: Appreciate it. So in terms of moving
17	on to the next area, let's go over the decision points.
18	So what we've decided here is to give and Jaime, if
19	you can highlight the area that we're working on, just to
20	help us.
21	That in this area, the Antelope district where we're
22	at 48-point it looks like 48.1 percent CVAP Latino
23	CVAP, that we're going to give you, essentially,
24	discretion not discretion, but that we're going to
25	direct you to get us to fifty percent plus Latino CVAP in

escribers

1 this general area, and to -- and what I'm hearing from 2 Commissioner Vazquez, and others, is that if we need to change the border somewhat, if we need to even change the 3 4 backward C, in order to achieve that, that that would be 5 acceptable. And so that, as long as it's within this space that 6 7 we're looking at this point, that you have a direction to develop a compliant district for us to make any minor 8 9 refinements at the end. I just want to make sure I 10 captured that direction correctly, and adequately. And 11 that it's clear to both Ms. Clark and the Commission. 12 Commissioner Andersen? 13 VICE CHAIR ANDERSEN: Thank you, Chair. I had one 14 additional point which, if it comes to half a city, or 15 half a city of one -- one-half of a city versus a city, 16 and it doesn't change the CVAP negatively, please keep -you know, try to go for whole cities where possible. 17 18 CHAIR TOLEDO: So where possible, keep --19 VICE CHAIR ANDERSEN: Where possible, whole. 20 CHAIR TOLEDO: -- communities of interest and cities 21 whole, as long as it doesn't impact the CVAP. 22 VICE CHAIR ANDERSEN: Great. Also --2.3 CHAIR TOLEDO: But of course, the CVAP is more 24 important than -- yeah. 25 VICE CHAIR ANDERSEN: Absolutely. Also, if we do

33

www.escribers.net | 800-257-0885

cribers

1	cut cities in terms of, you know, which ones we cut, if
2	you make that sort of look like don't just cut out
3	little, tiny piece of a city, try to make it out so it's
4	half and half. Try that one first.
5	CHAIR TOLEDO: Where possible, where practical.
6	VICE CHAIR ANDERSEN: Where possible.
7	CHAIR TOLEDO: Yeah. And then Commissioner
8	Fernandez?
9	COMMISSIONER FERNANDEZ: Yeah. I was going to I
10	was going to bring up the if you don't have to cut a
11	city, keep it whole. And also, I mean, we're giving you
12	the discretion, and I hope you understand that that means
13	that if it's going to look completely different than
14	this, that's okay, too, because we're just trying to do
15	it quickly. So yes, I would like to give Jaime that
16	discretion as well.
17	CHAIR TOLEDO: The direction is in this area; so
18	within these communities that we just discussed, it may
19	look different, but we want to get to compliance, but
20	that is the direction, that within these parameters that
21	you're looking at, that we get to a compliant district.
22	Commissioner Vazquez?
23	COMMISSIONER VAZQUEZ: Yeah. I just, since it
24	wasn't in your summary, Chair, I do think I heard
25	CHAIR TOLEDO: Oh, absolutely.




1COMMISSIONER VAZQUEZ: and agree that the new2excuse me new VRA district we are creating should be3balanced of the two counties (audio interference) when4possible, that we should be able to keep I'm sorry,5about half the district population, and the LA County6about half of the population of this in San Bernardino7County.8CHAIR TOLEDO: Thank you. And so where possible, if9it is possible to do so, to shift, to be as balanced as10possible with the counties' lines, and that that was,11we're giving general direction in this area right here12between the county lines.13Is that clear enough direction, Jaime? Do you need14more specificity?15MS. CLARK: No. I understood the direction. Thank16you all so much.17CHAIR TOLEDO: I just wanted to make sure. Because18you're not the only we're also having staff take notes19on the reasoning for the direction. It's not just for20the line drawers; it's for our recordkeeping as well.21Commissioner Vazquez, did you still have your hand22up? Okay. It doesn't look like it.23So for this area that we are creating a VRA24district, it will be sort of in this specified area that25we've been talking about, and that we will have this back		
3 balanced of the two counties (audio interference) when 4 possible, that we should be able to keep I'm sorry, 5 about half the district population, and the LA County 6 about half of the population of this in San Bernardino 7 County. 8 CHAIR TOLEDO: Thank you. And so where possible, if 9 it is possible to do so, to shift, to be as balanced as 10 possible with the counties' lines, and that that was, 11 we're giving general direction in this area right here 12 between the county lines. 13 Is that clear enough direction, Jaime? Do you need 14 more specificity? 15 MS. CLARK: No. I understood the direction. Thank 16 you all so much. 17 CHAIR TOLEDO: I just wanted to make sure. Because 18 you're not the only we're also having staff take notes 19 on the reasoning for the direction. It's not just for 14 the line drawers; it's for our recordkeeping as well. 15 Commissioner Vazquez, did you still have your hand 26 up? Okay. It doesn't look like it. 27 So for this area that we are creating a VRA 24 district, it will be sort of in this specified area that	1	COMMISSIONER VAZQUEZ: and agree that the new
4 possible, that we should be able to keep I'm sorry, 5 about half the district population, and the LA County 6 about half of the population of this in San Bernardino 7 County. 8 CHAIR TOLEDO: Thank you. And so where possible, if 9 it is possible to do so, to shift, to be as balanced as 10 possible with the counties' lines, and that that was, 11 we're giving general direction in this area right here 12 between the county lines. 13 Is that clear enough direction, Jaime? Do you need 14 more specificity? 15 MS. CLARK: No. I understood the direction. Thank 16 you all so much. 17 CHAIR TOLEDO: I just wanted to make sure. Because 18 you're not the only we're also having staff take notes 19 on the reasoning for the direction. It's not just for 20 the line drawers; it's for our recordkeeping as well. 21 Commissioner Vazquez, did you still have your hand 22 up? Okay. It doesn't look like it. 23 So for this area that we are creating a VRA 24 district, it will be sort of in this specified area that	2	excuse me new VRA district we are creating should be
about half the district population, and the LA County about half of the population of this in San Bernardino County. CHAIR TOLEDO: Thank you. And so where possible, if it is possible to do so, to shift, to be as balanced as possible with the counties' lines, and that that was, we're giving general direction in this area right here between the county lines. Is that clear enough direction, Jaime? Do you need more specificity? MS. CLARK: No. I understood the direction. Thank you all so much. CHAIR TOLEDO: I just wanted to make sure. Because you're not the only we're also having staff take notes on the reasoning for the direction. It's not just for the line drawers; it's for our recordkeeping as well. Commissioner Vazquez, did you still have your hand up? Okay. It doesn't look like it. So for this area that we are creating a VRA	3	balanced of the two counties (audio interference) when
about half of the population of this in San Bernardino County. CHAIR TOLEDO: Thank you. And so where possible, if it is possible to do so, to shift, to be as balanced as possible with the counties' lines, and that that was, we're giving general direction in this area right here between the county lines. Is that clear enough direction, Jaime? Do you need more specificity? MS. CLARK: No. I understood the direction. Thank you all so much. CHAIR TOLEDO: I just wanted to make sure. Because you're not the only we're also having staff take notes on the reasoning for the direction. It's not just for the line drawers; it's for our recordkeeping as well. Commissioner Vazquez, did you still have your hand up? Okay. It doesn't look like it. So for this area that we are creating a VRA	4	possible, that we should be able to keep I'm sorry,
 County. CHAIR TOLEDO: Thank you. And so where possible, if it is possible to do so, to shift, to be as balanced as possible with the counties' lines, and that that was, we're giving general direction in this area right here between the county lines. Is that clear enough direction, Jaime? Do you need more specificity? MS. CLARK: No. I understood the direction. Thank you all so much. CHAIR TOLEDO: I just wanted to make sure. Because you're not the only we're also having staff take notes on the reasoning for the direction. It's not just for the line drawers; it's for our recordkeeping as well. Commissioner Vazquez, did you still have your hand up? Okay. It doesn't look like it. So for this area that we are creating a VRA district, it will be sort of in this specified area that 	5	about half the district population, and the LA County
 CHAIR TOLEDO: Thank you. And so where possible, if it is possible to do so, to shift, to be as balanced as possible with the counties' lines, and that that was, we're giving general direction in this area right here between the county lines. Is that clear enough direction, Jaime? Do you need more specificity? MS. CLARK: No. I understood the direction. Thank you all so much. CHAIR TOLEDO: I just wanted to make sure. Because you're not the only we're also having staff take notes on the reasoning for the direction. It's not just for the line drawers; it's for our recordkeeping as well. Commissioner Vazquez, did you still have your hand up? Okay. It doesn't look like it. So for this area that we are creating a VRA district, it will be sort of in this specified area that 	6	about half of the population of this in San Bernardino
9 it is possible to do so, to shift, to be as balanced as 10 possible with the counties' lines, and that that was, 11 we're giving general direction in this area right here 12 between the county lines. 13 Is that clear enough direction, Jaime? Do you need 14 more specificity? 15 MS. CLARK: No. I understood the direction. Thank 16 you all so much. 17 CHAIR TOLEDO: I just wanted to make sure. Because 18 you're not the only we're also having staff take notes 19 on the reasoning for the direction. It's not just for 20 the line drawers; it's for our recordkeeping as well. 21 Commissioner Vazquez, did you still have your hand 22 up? Okay. It doesn't look like it. 23 So for this area that we are creating a VRA 24 district, it will be sort of in this specified area that	7	County.
<pre>10 possible with the counties' lines, and that that was, 11 we're giving general direction in this area right here 12 between the county lines. 13 Is that clear enough direction, Jaime? Do you need 14 more specificity? 15 MS. CLARK: No. I understood the direction. Thank 16 you all so much. 17 CHAIR TOLEDO: I just wanted to make sure. Because 18 you're not the only we're also having staff take notes 19 on the reasoning for the direction. It's not just for 10 the line drawers; it's for our recordkeeping as well. 11 Commissioner Vazquez, did you still have your hand 12 up? Okay. It doesn't look like it. 13 So for this area that we are creating a VRA 14 district, it will be sort of in this specified area that</pre>	8	CHAIR TOLEDO: Thank you. And so where possible, if
<pre>11 we're giving general direction in this area right here 12 between the county lines. 13 Is that clear enough direction, Jaime? Do you need 14 more specificity? 15 MS. CLARK: No. I understood the direction. Thank 16 you all so much. 17 CHAIR TOLEDO: I just wanted to make sure. Because 18 you're not the only we're also having staff take notes 19 on the reasoning for the direction. It's not just for 20 the line drawers; it's for our recordkeeping as well. 21 Commissioner Vazquez, did you still have your hand 22 up? Okay. It doesn't look like it. 23 So for this area that we are creating a VRA 24 district, it will be sort of in this specified area that</pre>	9	it is possible to do so, to shift, to be as balanced as
between the county lines. Is that clear enough direction, Jaime? Do you need more specificity? MS. CLARK: No. I understood the direction. Thank you all so much. CHAIR TOLEDO: I just wanted to make sure. Because you're not the only we're also having staff take notes on the reasoning for the direction. It's not just for the line drawers; it's for our recordkeeping as well. Commissioner Vazquez, did you still have your hand up? Okay. It doesn't look like it. So for this area that we are creating a VRA district, it will be sort of in this specified area that	10	possible with the counties' lines, and that that was,
 Is that clear enough direction, Jaime? Do you need more specificity? MS. CLARK: No. I understood the direction. Thank you all so much. CHAIR TOLEDO: I just wanted to make sure. Because you're not the only we're also having staff take notes on the reasoning for the direction. It's not just for the line drawers; it's for our recordkeeping as well. Commissioner Vazquez, did you still have your hand up? Okay. It doesn't look like it. So for this area that we are creating a VRA district, it will be sort of in this specified area that 	11	we're giving general direction in this area right here
14 more specificity? 15 MS. CLARK: No. I understood the direction. Thank 16 you all so much. 17 CHAIR TOLEDO: I just wanted to make sure. Because 18 you're not the only we're also having staff take notes 19 on the reasoning for the direction. It's not just for 20 the line drawers; it's for our recordkeeping as well. 21 Commissioner Vazquez, did you still have your hand 22 up? Okay. It doesn't look like it. 23 So for this area that we are creating a VRA 24 district, it will be sort of in this specified area that	12	between the county lines.
MS. CLARK: No. I understood the direction. Thank you all so much. CHAIR TOLEDO: I just wanted to make sure. Because you're not the only we're also having staff take notes on the reasoning for the direction. It's not just for the line drawers; it's for our recordkeeping as well. Commissioner Vazquez, did you still have your hand up? Okay. It doesn't look like it. So for this area that we are creating a VRA district, it will be sort of in this specified area that	13	Is that clear enough direction, Jaime? Do you need
16 you all so much. 17 CHAIR TOLEDO: I just wanted to make sure. Because 18 you're not the only we're also having staff take notes 19 on the reasoning for the direction. It's not just for 20 the line drawers; it's for our recordkeeping as well. 21 Commissioner Vazquez, did you still have your hand 22 up? Okay. It doesn't look like it. 23 So for this area that we are creating a VRA 24 district, it will be sort of in this specified area that	14	more specificity?
17 CHAIR TOLEDO: I just wanted to make sure. Because 18 you're not the only we're also having staff take notes 19 on the reasoning for the direction. It's not just for 20 the line drawers; it's for our recordkeeping as well. 21 Commissioner Vazquez, did you still have your hand 22 up? Okay. It doesn't look like it. 23 So for this area that we are creating a VRA 24 district, it will be sort of in this specified area that	15	MS. CLARK: No. I understood the direction. Thank
18 you're not the only we're also having staff take notes 19 on the reasoning for the direction. It's not just for 20 the line drawers; it's for our recordkeeping as well. 21 Commissioner Vazquez, did you still have your hand 22 up? Okay. It doesn't look like it. 23 So for this area that we are creating a VRA 24 district, it will be sort of in this specified area that	16	you all so much.
19 on the reasoning for the direction. It's not just for 20 the line drawers; it's for our recordkeeping as well. 21 Commissioner Vazquez, did you still have your hand 22 up? Okay. It doesn't look like it. 23 So for this area that we are creating a VRA 24 district, it will be sort of in this specified area that	17	CHAIR TOLEDO: I just wanted to make sure. Because
20 the line drawers; it's for our recordkeeping as well. 21 Commissioner Vazquez, did you still have your hand 22 up? Okay. It doesn't look like it. 23 So for this area that we are creating a VRA 24 district, it will be sort of in this specified area that	18	you're not the only we're also having staff take notes
21 Commissioner Vazquez, did you still have your hand 22 up? Okay. It doesn't look like it. 23 So for this area that we are creating a VRA 24 district, it will be sort of in this specified area that	19	on the reasoning for the direction. It's not just for
<pre>22 up? Okay. It doesn't look like it. 23 So for this area that we are creating a VRA 24 district, it will be sort of in this specified area that</pre>	20	the line drawers; it's for our recordkeeping as well.
23 So for this area that we are creating a VRA 24 district, it will be sort of in this specified area that	21	Commissioner Vazquez, did you still have your hand
24 district, it will be sort of in this specified area that	22	up? Okay. It doesn't look like it.
	23	So for this area that we are creating a VRA
25 we've been talking about, and that we will have this back	24	district, it will be sort of in this specified area that
	25	we've been talking about, and that we will have this back



1	in the next day or so for at that point it would be
2	minimal refinement. Thank you.
3	And so that is the decision we made in the Antelope
4	Valley. With that, we do need to go to the MPH district.
5	So let's go to MPH district.
6	Thank you. And in the MPH district, can you go over
7	the district, Jaime. And then Mr. Becker can go over the
8	VRA considerations here as well. Or if you want let's
9	start with Mr. Becker, and then Jaime can walk us
10	through.
11	MR. BECKER: And this is pretty simple, this is an
12	area Voting Rights Act concerns where the 3 Gingles
13	preconditions existed. The Latino CVAP is probably on
14	the low end of what would adequately protect Latino
15	voters in this area under Voting Rights Act. So I think
16	the only consideration is: Can Latino CVAP be increased?
17	It doesn't have to be a large amount, it has to at
18	least should definitely go over fifty percent, perhaps
19	even a shade higher, to adequately protect Latino voters
20	in this area.
21	CHAIR TOLEDO: Thank you. And then, Jaime?
22	MS. CLARK: Yeah, so this includes
23	CHAIR TOLEDO: And can you put the CVAP on this?
24	MS. CLARK: Okay.
25	CHAIR TOLEDO: The Latino heat map. Thank you. She



1	has it up.
2	MS. CLARK: Yeah. So would just like me to describe
3	the areas that are in here?
4	CHAIR TOLEDO: Yes, please, and specifically,
5	potential areas that might get us to over the fifty
6	percent.
7	MR. BECKER: Chair, can I make one more point that
8	might be helpful here as well?
9	CHAIR TOLEDO: Yes, absolutely. Thank you.
10	MR. BECKER: As Ms. Clarke continues. I'll just
11	note the SECA district has putting my glasses on
12	has the percentage of 50 it's at 58.05 percent of
13	Latino CVAP, which is very adequate to protect Latino
14	voting rights under the Voting Rights Act in that area.
15	So there might be that's another area where, if that
16	were lowered a little bit, but that but it yielded a
17	higher percentage in the MPH district, that would
18	that's one possibility among probably some others.
19	CHAIR TOLEDO: Thank you. And Commissioner
20	Fornaciari?
21	COMMISSIONER FORNACIARI: I'm sorry. I thought we
22	spent time on this yesterday, and gave the line drawer
23	specific direction on to take on, or to go off as
24	homework, to bring back tomorrow to figure this out for
25	us. We were going to move Winchester and Hemet into



```
1 SW -- well I have it here.
```

2	CHAIR TOLEDO: Well, let's hear from
3	COMMISSIONER FORNACIARI: Is there something is
4	there something different that I'm missing here?
5	CHAIR TOLEDO: So we're getting feedback that we
6	need to increase the CVAP additionally. And so we'll
7	look at that. So let's Clark Jaime, do you have
8	the instruction that we had yesterday, and can you read
9	that out?
10	MS. CLARK: So I do not have that, this is Sivan's
11	area. And I do believe that yesterday the Commission
12	gave Sivan direction on this area, that she is working to
13	incorporate, and we will have that tomorrow.
14	CHAIR TOLEDO: Okay; sounds good. So given that,
15	and given that direction was made, I think we'll just
16	reiterate that direction is to get us to the VRA
17	thresholds needed to assure that Latinos have an
18	opportunity to elect candidates of their choice in this
19	area.
20	And with that, we can move to the La Habra area. I
21	believe this is also an area we worked on yesterday that
22	Counsel wants us to focus on. And just clarify direction
23	on that as well.
24	MS. TRATT: Hi, Chair, this is Sivan, the mapper
25	from this region. I just wanted to come on quickly, I



1	was listening on the live stream, so I'm, like, two
2	minutes or so behind. But I was just wanted to
3	confirm that I did get those directions from you all
4	yesterday, and I do have several versions of changes that
5	were made, that I was going to present on Thursday,
6	pursuant to the plan that was discussed.
7	So I didn't know that we were going to be returning
8	to this region, but I do have those changes that raise
9	the CVAP the Latino CVAP of MPH to above fifty
10	percent, and was planning on presenting those to the
11	Commission during the meeting tomorrow.
12	CHAIR TOLEDO: Excellent, Sivan. We'll look forward
13	to that tomorrow. And I believe La Habra is also a part
14	of your area, if I remember correctly Orange County,
15	or is that Jaime?
16	MS. TRATT: Yes. That is correct.
17	CHAIR TOLEDO: Can you also give us feedback on how
18	the La Habra is doing, and going?
19	MS. CLARK: So that was actually an area that I was
20	working on, so I can I can speak to that. We heard
21	from counsel yesterday that La Habra area should be
22	included in one of these districts with Orange or
23	excuse me with Los Angeles County. La Habra is about
24	thirteen percent of an Assembly district in size, so
25	still working on exactly how that will work, and if it is



1 the Commission's direction, then I can present something 2 tomorrow with that included.

CHAIR TOLEDO: Thank you. The direction of the Commission is to get these -- these areas that are in -that you just mentioned, into a VRA district to ensure that they're protected and are able to -- to elect candidates of their choice.

And with that, since we have -- since we've roughed 8 9 our VRA areas, and have made decisions points on all of 10 these, the goal of course is not to make huge changes to 11 the VRA areas, but rather to make refinements. I think 12 we will be getting those in the next day or two for this 13 area. We have them for the Antelope Valley, we are -- we 14 have explored them in Orange County, and we'll have 15 drafts, hopefully, tomorrow.

16 Is that correct, Jaime and Sivan? Yes, so tomorrow, 17 and then once we've looked at those, we can make further 18 refinement as necessary.

And then, with that, we will -- we will be moving on to the Central Valley, the VRA districts in the Central Valley. So we do need some time for a change with -- for change for our line drawers to prepare for that. So let's take a fifteen-minute break. (At 1:26 p.m. a recess was taken until 1:39

40

cribers

25

p.m.)

CHAIR TOLEDO: Welcome back to the California
 Citizens Redistricting Commission. We are working on
 visualizations in the Central Valley, focused on the VRA
 districts, starting with a global overview of the VRA
 areas, as well as our VRA considerations and
 requirements. So we'll start with Mr. Becker, if he's - if he's on at this point.

MR. BECKER: I am. Thanks. As we've talked about 8 9 before, we have substantial Voting Rights Act concerns in 10 this area for Latino voters. Throughout the Central 11 Valley and into San Benito County, we have seen Latino 12 voters that are large enough and geographically compact 13 enough to form majorities in districts, and racially 14 polarized voting between Latinos and non-Latinos 15 sufficient to invoke Voting Rights Act protections. 16 And here we've got several districts that are 17 designed to protect Latino voters' ability to continue to 18 elect candidates of their choice, and they range --19 excuse me -- from a high of 57.23 percent Latino CVAP in 20 the West Bakersfield district to 50.94 percent in the 21 Merced/Fresno area. I should also say, we do see some 22 cohesion in some of these areas between, particularly, 2.3 black voters and Latino voters. 24 CHAIR TOLEDO: Thank you, Mr. Becker. And this is

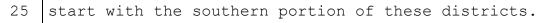
25 | an area where we've received significant community input,

cribers

1	significant comment and testimony from the public,
2	specific to our VRA districts in the Bakersfield, Kings,
3	Merced, and San Benito areas. Actually, we've received
4	significant testimony on all of these areas, and it's an
5	area that certainly deserves and merits our attention.
6	And with that, we'll go to Ms. Kennedy, so she can
7	give us an overview of the districts, where we are now,
8	and some of the work some of the some of the
9	potential areas we might move into. So if you can just
10	give an overview of the VRA districts?
11	MS. WILSON: Yes, so starting with West
12	Bakersfield I'm going to zoom in quickly to that we
13	have a bit of concern, last time we met was in this area
14	of Bakersfield by the Olde Stockdale Country Club areas,
15	and so possibly looking to move some of this out of
16	there, is where we looked at. And we still have we still
17	Benton Park, La Cresta, Hillcrest, down to Arvin, those
18	communities of interest all kept together. And then
19	moving north into Kern County, we also have Wasco and
20	Delano all together.
21	And then hits a line at the county lines between
22	Kern, Kings, and Tulare, and then moving into the Kings
23	and Tulare District. We have Kings kept whole, and then
24	in moving into the County of Tulare, we have carved
25	out population in the northeastern part of Visalia, and



1	we took in Farmersville, and the entirety of Tulare as
2	well.
3	And then moving north, it takes a bit into Fresno
4	County, and we have Kingsburg and Reedley a part of this
5	as well, and then continuing north into Fresno. We have
6	the City of Fresno that goes up to Old Fig Garden, and we
7	take Mayfair, and we kept Sunnyside and Sanger together,
8	Fowler, Selma as well.
9	And then moving into Merced-Fresno, we have the
10	western part of Fresno County, along with Madera County,
11	the City of Madera, Madera Acres up to Fairmead and
12	Chowchilla, and then we have almost all of Merced, but we
13	do have a line that excludes Delhi, Ballico, Cressey,
14	Snelling, Hilmar, Irwin as well, but Livingstone and
15	Montana South are a part of it.
16	And then moving a bit more west, we have San Benito
17	and the Salinas Valley, and it goes into a bit of Santa
18	Cruz County, and Santa Clara as well, and you can see in
19	Santa Clara, San Martin and Gilroy are taken in as well,
20	Watsonville to Corralitos in Santa Cruz County.
21	And that is a general overview of what these
22	districts include as far as counties and cities go.
23	CHAIR TOLEDO: Thank you so much. At this point, we
24	are doing at this point, we're looking at the let's
o -	






1	Let's	start	with	the	Bakersfield	district.

2	So I will ask Commissioners, in general, is this
3	the just like for Los Angeles, our focus here is not
4	so much on the community of interest, but more on
5	compliance with the VRA district, and so VRA
6	requirements, and making sure that the VRA requirements
7	are met. And we've received significant testimony from
8	communities in the Central Valley, asking us to ensure
9	that our CVAP levels are at are sufficient to meet the
10	ability to allow Latinos to be able to vote for
11	candidates of their choice.
12	So with that in mind, thinking about the making
13	sure that these districts meet the compliance
14	requirements; I would like directions, if there is any,
15	from Commissioners. Ms. Fernandez Commissioner
16	Fernandez?
17	COMMISSIONER FERNANDEZ: Thank you, Chair. In terms
18	of the Bakersfield, I do believe the CVAP number is good.
19	I did have some information on that, but it looks like
20	based on the feedback. And I apologize, I was I
21	didn't realize that we were going to go through the
22	Central Valley. But as Kennedy mentioned, the feedback
23	has been, in terms of removing Oildale, Stockdale, and
24	Rosedale. But it looks like Oildale is already out.
25	And the one district, VRA district that I would like

1	to see us try to get additional CVAP, would be the			
2	Merced-Fresno, because I think that one is, like, just at			
3	fifty percent. So when we get to that then maybe we can			
4	discuss it.			
5	CHAIR TOLEDO: Absolutely.			
6	COMMISSIONER FERNANDEZ: Thank you.			
7	CHAIR TOLEDO: Commissioner Yee.			
8	COMMISSIONER YEE: Yes. So Kennedy, you had			
9	mentioned one of the country club neighborhoods, and I			
10	think it was Olde Stockdale. That's probably already			
11	out. But there were others that we were in the middle of			
12	working on that we never completed. I'm wondering if			
13	this is the best time to work on that, or whether that			
14	kind of detailed work should be left for later.			
15	I have census tract numbers, I don't know if you're			
16	able to reference areas by that, or whether we should			
17	work that out differently.			
18	CHAIR TOLEDO: Perhaps if we give the general			
19	direction to and Kennedy can work on this offline.			
20	But if the general direction is given so that she has the			
21	information, and it's in the public record, we have			
22	specific			
23	MS. WILSON: If we oh, sorry.			
24	CHAIR TOLEDO: Oh. Go ahead, Kennedy.			
25	MS. WILSON: I was just going to say, I can do that.			



1	I can handle that over the break with that information
2	given to me, with the tract numbers.
3	COMMISSIONER YEE: Why don't I go ahead and can I
4	go ahead and read them off then?
5	CHAIR TOLEDO: Yes.
6	COMMISSIONER YEE: For the public record then?
7	CHAIR TOLEDO: Please.
8	COMMISSIONER YEE: Okay. Some of these may already
9	be out, I would have to double-check that, but the
10	numbers are 32.21, 32.12, 28.11, 28.22, 28.23, 28.18,
11	28.07 that's the Olde Stockdale one, 28.04, and then
12	the Bakersfield Country Club which I don't have a number
13	for.
14	CHAIR TOLEDO: Thank you, Commissioner Kennedy or
15	Commissioner Yee. Sorry.
16	Commissioner Fornaciari?
17	COMMISSIONER FORNACIARI: Yeah, that's kind of where
18	I was going too. Kennedy, did you have a chance to I
19	mean, I didn't know if offline you had a chance to look
20	at this at all, and had an idea of
21	MS. WILSON: So I oh
22	COMMISSIONER FORNACIARI: what the COI I mean,
23	so Commissioner Yee gave you the numbers, but kind of
24	where the line would be or something, do you have kind of
25	an idea for us? Or if you



1	MS. WILSON: I have a general I don't have
2	COMMISSIONER FORNACIARI: Okay.
3	MS. WILSON: shapefiles up right now, but the
4	general line would be still keeping Benton, Parkwood, Old
5	Stine, and kind of going down this way. It would be
6	removing more of the area. Farther west of Olde
7	Stockdale, and kind of down this line, here, from Old
8	Stine down, is the general area.
9	COMMISSIONER FORNACIARI: Thank you.
10	CHAIR TOLEDO: And Kennedy, it would be helpful if
11	you could overlay the Latino CVAP, just so we can see. I
12	know that slows down the program, but if you can just
13	provide it so that we can take a look at it, as we're
14	looking at this area.
15	Commissioner Turner?
16	COMMISSIONER TURNER: Yeah, I was going to I
17	don't know the census tract numbers, but I just wanted
18	to Kennedy, I think some of the previous discussion
19	where we may have failed to give direction, there were
20	two country clubs up in that area. There was the one
21	that was mentioned, and I think there was a second one.
22	I'm wondering if that was some of the census tract that
23	was given. And then also, the west part of the area that
24	you're that we're talking about removing. What's in
25	that area?

1	MS. WILSON: So this is the City of Bakersfield,
2	there are there's Pumpkin Center, that's here, and
3	Greenfield, Old Stine, Olde Stockdale. But other than
4	that there aren't any other CDPs or cities in this area.
5	COMMISSIONER TURNER: So this is it. Okay.
6	MS. WILSON: This is the City of Bakersfield.
7	COMMISSIONER TURNER: So that the consideration is
8	separating Bakersfield from east
9	MS. WILSON: So I'll zoom out a bit farther, so you
10	can see that.
11	COMMISSIONER TURNER: Okay.
12	MS. WILSON: This scooped out whatever you all
13	like to call this, comes in, and there's other cities and
14	CDPs that are within the City of Bakersfield.
15	COMMISSIONER TURNER: I see.
16	MS. WILSON: So it would just be separating more of
17	the City of Bakersfield from this part that is more in
18	the center.
19	COMMISSIONER TURNER: Okay.
20	MS. WILSON: This is still all the City of
21	Bakersfield that goes around this outline that I'm
22	following.
23	CHAIR TOLEDO: Thank you. Commissioner Turner, did
24	you have a follow-up, or?
25	COMMISSIONER TURNER: No. I don't have a follow-up

1	right now.
2	CHAIR TOLEDO: Okay. Commissioner Andersen?
3	VICE CHAIR ANDERSEN: This is a follow-up: Just for
4	our general purposes, so we have an idea where we're
5	going with that. Could you just highlight that chunk and
6	see, you know, so what is the population there, what's
7	the CVAP in it? And you know, if you were pretending to
8	take it out, you'd have the differences.
9	MS. WILSON: Yes. And I would say I will
10	highlight that now, and I will say that most likely will
11	lead to including Shafter into this. It's not already in
12	there, but I will do that.
13	VICE CHAIR ANDERSEN: Oh, I see.
14	MS. WILSON: Show you what it would do to take this
15	out.
16	VICE CHAIR ANDERSEN: Yeah. Thank you.
17	CHAIR TOLEDO: So maybe we can we can look at the
18	population numbers now. And then once we have those
19	numbers we'll take a break for lunch. And once we have
20	those numbers, we'll be able to think through some of the
21	changes that it will give the Commission time to think
22	through some potential changes for this area.
23	VICE CHAIR ANDERSEN: And could you lower the box so
24	we can see what the CVAP is? Thank you.
25	CHAIR TOLEDO: Can we also look at the Kennedy,



	50
1	at the African American, and other CVAP? Can you just
2	read it off? It's a little hard to see.
3	MS. WILSON: Yes.
4	CHAIR TOLEDO: Thank you. For African American,
5	Asian, and Latino.
6	MS. WILSON: Yes. So Latino CVAP for West
7	Bakersfield with this highlighted chunk is 62.96 percent,
8	so that's with this chunk taken out. And then black CVAP
9	is 8.26 percent, then we have Asian CVAP at 4.21 percent,
10	Indigenous CVAP at 0.82 percent, and then white CVAP at
11	22.97 percent.
12	CHAIR TOLEDO: And deviation we still would
13	MS. WILSON: Deviation, it does we have an issue.
14	We have Tulare-Kern at 17.25, and West Bakersfield at
15	negative 15.27, and that's when I was talking about the
16	possibility of putting in that Shafter portion. That's
17	what's in there in the congressional version as well, but
18	that is something to look at.
19	CHAIR TOLEDO: So we're looking for about 80,000
20	population at this point; is that correct?
21	MS. WILSON: About, yes. And over the break I can
22	refine that into the specific blocks, and look at the
23	shapefiles as well to make sure that we have the correct
24	line, but this is a general area of that.
25	CHAIR TOLEDO: Appreciate your hard work on this.



1 Thank you.

2	Commissioner Andersen? And then Commissioner Sinay.
3	VICE CHAIR ANDERSEN: Thank you very much, Kennedy,
4	that's perfect. And in there, where you say you might
5	add Shafter, I'm assuming that that probably might not be
6	the entire city, or I don't know. But that's Smith
7	Corner, Mexican Colony, I'm assuming that is not part of
8	Shafter, but that is what you'd be adding?
9	MS. WILSON: I'll experiment with adding all of it,
10	or just this part. I can try to put all of Shafter in to
11	see what that would do as well, and still try to maintain
12	CVAP of around fifty-seven percent.
13	VICE CHAIR ANDERSEN: Right. I'm just thinking in
14	terms of that if we have overpopulation in this one,
15	maybe you could shift it up for the fifty to STANISFRES.
16	That's where I'm going with my thought thinking there.
17	Thank you.
18	CHAIR TOLEDO: Thank you. And Commissioner Sinay,
19	Commissioner Vazquez.
20	COMMISSIONER VAZQUEZ: Yeah. I just wanted to add
21	that I've done additional reading on that part of
22	Shafter, and community input as well. I think it's okay
23	to split that piece. It technically is part Shafter,
24	they pay city taxes to the City of Shafter, I believe,
25	but given the history of racial discrimination in that

www.escribers.net | 800-257-0885

e cribers

1	particular portion of the city, I'd be okay moving that
2	portion into a into the VRA district.
3	CHAIR TOLEDO: Thank you, Commissioner Vazquez.
4	Commissioner Sinay?
5	COMMISSIONER SINAY: So why are we doing all of this
6	if the VRA district it was over, and it feels like
7	we're going more over on the Latino CVAP?
8	CHAIR TOLEDO: We're working on creating compliant
9	district that meets all of our requirements.
10	Commissioner Yee, did you have additional feedback on
11	that?
12	COMMISSIONER YEE: Right. It's a matter of opinion,
13	but we have gotten input that even though it was at
14	fifty-seven, that even higher may be more desirable, and
15	so that's what we're trying to do.
16	CHAIR TOLEDO: So we are hearing from the community
17	groups that the VRA VRA district in this area would
18	be that Latinos would have a better opportunity to
19	elect the candidate of their choice if the CVAP were
20	higher. And we're exploring the possibility; there might
21	not be a way to do that, and balance for the COIs, and
22	all the other information that we've already
23	incorporated, but we're exploring at this point. Thank
24	you.
25	So with that, let's now give Kennedy some time to

1 work through some of these scenarios, and see if she's 2 able to get us to a district that meets all the 3 requirements as given through direction. And we will 4 come back at -- after the lunch break. 5 Thank you. So we are on recess for lunch. (Whereupon, a recess was held from 1:59 p.m. 6 7 until 2:45 p.m.) CHAIR TOLEDO: Welcome back to the California 8 9 Citizens Redistricting Commission. We are focused on 10 visualizations in the Central Valley at this point. We 11 do have a map that is presented. 12 And Kennedy, can you walk us through some of the 13 changes you were able to work through over the break? 14 MS. WILSON: I sure can. So let's start. Yeah. So 15 I'm going to put on the old lines just so you can see 16 what changes I made. Here's the information you gave me 17 in digging up the shapefiles that were sent in. I used 18 that COI testimony to refine the line here in 19 Bakersfield. And I'm going to turn on the old district 20 so you can see the differences. 21 So about in that same area that I had predicted, 22 plus a little bit more, so before it stretched out here, 23 did a loop around Olde Stockdale, went out into more 24 Western Bakersfield, there were some changes along this 25 line here as well, and a little bit above Bakersfield

53



	54
1	Country Club. And here in River Grove and Goodmanville,
2	it was out there and we refined that a little bit more,
3	and took it in.
4	And again, Shafter was not included before, but I
5	went ahead and put it all in there, because with it in
6	there I was able to balance Tulare-Kern to a 4.24, and
7	Bakersfield to a negative 2.27, and brought the CVAP to
8	61.1 percent, still including all of Shafter.
9	And I'll turn off the old lines, or I can switch
10	however you'd like, but this is what the new version
11	looks like. And let me just turn on the old version.
12	Again, it went further out here, so we kind of took that
13	off and pinched in around the sides here as well, and
14	then took in all of Shafter.
15	And we went from the 57.23 percent to now 61.1
16	percent Latino CVAP. And I balanced it here with a 4.24,
17	and a negative 2.27.
18	CHAIR TOLEDO: Thank you so much. Can we put the
19	heat map on? And also can we look at the CVAPs for the
20	other ethnicities as well, in addition to Latino?
21	MS. WILSON: Yes, one moment. So I have this in
22	would you like me to just put on the label, or read it
23	off of the pending changes window? What would you
24	prefer?
25	CHAIR TOLEDO: If you can read it off.

1	MS. WILSON: Yes. So again, for Latino CVAP we're
2	at 61.1 percent, black CVAP is 7.92 percent, Asian CVAP
3	is at 4.38 percent, Indigenous CVAP at 0.78 percent, and
4	white CVAP at 24.98 percent.
5	CHAIR TOLEDO: Thank you. Any comments from the
6	Commission? Commissioner Turner?
7	COMMISSIONER TURNER: Kennedy, what was the previous
8	black CVAP?
9	MS. WILSON: Let me pull that up; one moment. So
10	I'm just going in and changing those labels on all of
11	them so we can see.
12	MR. BECKER: It was 57.23, if memory serves.
13	COMMISSIONER TURNER: The black CVAP was?
14	MR. BECKER: Oh, no. Sorry, Latino, my fault.
15	MS. WILSON: So black CVAP was at 8.16 percent.
16	CHAIR TOLEDO: Did you say 3.16 percent?
17	MS. WILSON: 8-point
18	CHAIR TOLEDO: Oh, 8.16 percent.
19	MS. WILSON: Yeah.
20	COMMISSIONER TURNER: 8.16, and now it's 7-point
21	MS. WILSON: Yes, it dropped to 7-point one
22	moment, let me just turn this the right way. And now it
23	is at 7.92.
24	COMMISSIONER KENNEDY: Thank you. Do we know where
25	the drop came from?

1	MS. WILSON: I'm not entirely sure where the drop
2	came from, but I would assume, you know, just the areas
3	that we took out probably in Bakersfield here, we took
4	out a quite a large chunk here, and adding possibly
5	adding in Shafter; I'm not entirely sure. But those are
6	the changes that we made, that would affect that.
7	COMMISSIONER TURNER: Kennedy, I'm going to call
8	some cities out. The map is jumping around a little bit.
9	And then let me know if they're in or out. So some of
10	those areas were South was Benton, and I see that
11	Benton, Cottonwood, yeah, still there, La Cresta, and
12	I don't know where it is, then.
13	CHAIR TOLEDO: Commissioner Fernandez has her hand
14	up. I think you'll go after that
15	COMMISSIONER FERNANDEZ: My only comment was going
16	to be that it's possible that the number of black the
17	black population didn't go down, it's just that Latino
18	went up, so percentage wise, then the black percentage
19	goes down. Does that make sense? In my head it makes
20	sense, but it's hard to say, right; unless we actually
21	see the black heat map, which might be helpful.
22	CHAIR TOLEDO: So let's see the black CVAP. And in
23	the meantime let's hear from Commissioner Akutagawa.
24	COMMISSIONER AKUTAGAWA: Yeah. I was just going to
25	mention that I did read a comment in a couple there

1	was about three or four comments about Benton Park, and
2	about an area slightly north of Benton Park, has a I
3	guess a African American community. Sorry.
4	COMMISSIONER TURNER: And is La Cresta oh, sorry.
5	MS. WILSON: La Cresta is not split, it is in there.
6	COMMISSIONER TURNER: Oh. What's south of La
7	Cresta? What's that carve-out, that area in there?
8	MS. WILSON: Sorry, one second. I was zooming in
9	closer. I'm working on putting the black CVAP map up,
10	one moment.
11	CHAIR TOLEDO: Ms. Andersen or Commissioner
12	Andersen? Vice Chair Andersen.
13	VICE CHAIR ANDERSEN: Thanks, Chair. I'm just
14	wondering if because percentages are deceiving, if we
15	could just see the total number of the black population
16	and the differences, because it has a you know, if you
17	had a lot more people of just one race, the percentages
18	would obviously go down. And I don't know I that's
19	you know, in your total if it has the actual population
20	numbers, or only has percentages.
21	CHAIR TOLEDO: Commissioner Turner? And then
22	COMMISSIONER TURNER: Yeah. I was going to say it
23	looks like right underneath that line that's drawn there.
24	And I'm not sure, again, what that area is, but I do see
25	some black population there, right, again, south of La



Cresta. Oh, yeah, right there, that line maybe to the 1 2 west. 3 CHAIR TOLEDO: What communities are there, Kennedy? MS. WILSON: I'm not seeing any other cities. 4 5 There's La Cresta, East Bakersfield, by Hillcrest, Potomac Park, Casa Loma, Benton Park are all around it, 6 7 but this is the City of Bakersfield. COMMISSIONER TURNER: So --8 9 MS. WILSON: I can try adding that back in, if you would like. 10 11 COMMISSIONER TURNER: No. Just maybe -- Chair, may 12 I? 13 CHAIR TOLEDO: Uh-huh. 14 COMMISSIONER TURNER: At the -- right where the 15 carve -- let me see where this line goes. Maybe if we 16 just play with some of the census blocks there where the 17 black population is, to keep them --18 MS. WILSON: I can also work on something like that 19 offline as well. 20 COMMISSIONER TURNER: Yes, yeah, that would be 21 great. 22 CHAIR TOLEDO: Great. So with that, is the 23 Commission comfortable with this map as it looks at this 24 point, with changes to be made around the area that we're 25 looking at at this point, La Cresta area? Okay. So

58



1	let's move on to the next map, the next VRA map, so going
2	north.
3	VICE CHAIR ANDERSEN: Sorry, did Commissioner Yee
4	have a hand up?
5	CHAIR TOLEDO: Oh, sorry. Commissioner Yee?
6	COMMISSIONER YEE: Yeah, I was just wondering if we
7	might think about moving some population out of Tulare-
8	Kern. You know, 4.24 is okay, but a little high,
9	especially when we've got a negative 2.27 in West
10	Bakersfield. So I know we
11	CHAIR TOLEDO: Uh-huh.
12	COMMISSIONER YEE: I don't know, Kennedy, if there's
13	any particular neighborhoods, or parts that come to mind
14	easily that might move over and make sense.
15	MS. WILSON: I can take a look at that offline.
16	COMMISSIONER YEE: Sure. Thank you.
17	CHAIR TOLEDO: Thank you. All right, the next VRA
18	district? Any comments on this, any potential changes
19	here? Commissioner Andersen?
20	VICE CHAIR ANDERSEN: Excuse me. I believe we heard
21	that we should be in the City of Visalia, if there are
22	people population there excuse me which should
23	be added to Kings-Tulare, if someone else had that actual
24	input.
25	CHAIR TOLEDO: Any feedback from of the



1	Commission in terms of what parts of Visalia or
2	Kennedy, do you have any suggestions on what parts of
3	Visalia might be added to this district and not impact
4	the CVAP?
5	MS. WILSON: That is just as a reminder of what
6	we did last time, I can go ahead and point that out.
7	CHAIR TOLEDO: Thank you. Let's do that. Why don't
8	you go ahead and give us reminder of what you did last
9	time, where we're at now, and any potential opportunities
10	or challenges that might arise.
11	MS. WILSON: So Visalia was a city that you looked
12	at keeping whole, or what parts to cut out and how much
13	we could keep. But we saw I can go ahead and turn
14	that heat map on again as well, but a population that you
15	wanted to preserve here in this northeastern part in
16	Visalia and keeping it in the VRA district. And the rest
17	of Visalia did not match with that vision. And that is
18	why we chose to make it this way last time. Looking at
19	those and factoring that in.
20	CHAIR TOLEDO: I want to appreciate that
21	COMMISSIONER ANDERSON: Thank you.
22	CHAIR TOLEDO: that reminder. We have been
23	receiving community of input, telling us all sorts of
24	providing us with insightful information. And as we go
25	through this, we're really looking at this from a VRA


ecribers

	10
1	compliance standpoint. And if possible, we're also
2	keeping communities of interest whole.
3	With that in mind, any additional review? Or are we
4	for the most part comfortable with this district?
5	(Pause)
6	CHAIR TOLEDO: Hearing no comments, we have a
7	question from the court reporter and then from
8	Commissioner Yee.
9	Court reporter, do you have a question? Okay.
10	Commissioner Yee?
11	COMMISSIONER YEE: Yeah. I am comfortable with this
12	district. Just to confirm, Kings is Kings County is
13	whole here?
14	MS. WILSON: Correct. Kings County is whole.
15	COMMISSIONER YEE: Very good. Thank you.
16	CHAIR TOLEDO: Thank you. I am comfortable with
17	this district as well. Commissioner Andersen?
18	VICE CHAIR ANDERSEN: Just one thought. We do like
19	this, but remember how we were talking about West
20	Bakersfield is now at 61.1. And I believe we were trying
21	to get up to our area which is only at 50 Merced-
22	Fresno.
23	I don't know if playing with shifting a little bit
24	of population from West Bakersfield to Kings-Tulare to
25	have its CVAP to go up higher. And then ultimately



1	shifting that north. I don't know if that's something
2	that the Commission wants to explore? But I know that we
3	were looking for where we could increase the CVAP for the
4	Merced-Fresno.
5	CHAIR TOLEDO: Thank you. And Mr. Becker?
6	MR. BECKER: I just wanted to chime in, I think
7	that's a really good idea that Commissioner Andersen just
8	raised. The 50.94 percent is on the low end. So it's a,
9	you know, I can't say definitively it's to low right now.
10	But it's definitely on the low end. Whereas the Benito
11	district next to it is, I think, comfortably protecting
12	Latino voting rights consistent with the Voting Rights
13	Act. I think the Fresno district is likely and the
14	Kings-Tulare district currently are also likely in a
15	comfortable range of protecting Latino voting rights
16	under the Voting Rights Act.
17	CHAIR TOLEDO: Thank you. So the thought process is
18	to shift some population north at this point. Let's hear
19	from Commissioner Kennedy and then we'll go back to that
20	thought.
21	COMMISSIONER KENNEDY: Thank you, Chair. We are
22	receiving feedback in real time to what we're doing, so I
23	wanted to ask Kennedy if we could just zoom in a little
24	bit around Selma and Reedley to understand where the line
25	goes. Okay

1	MS. WILSON: Yes. So we have Reedley and Kingsburg
2	are part of Kings-Tulare. And then Selma and Parlier are
3	going north into the Fresno district.
4	COMMISSIONER KENNEDY: Okay. So we've just received
5	a recommendation to move Parlier into Kings-Tulare, and I
6	wondered what the impact of that would be. Thank you.
7	CHAIR TOLEDO: Kennedy, can you look at that area
8	and try to incorporate it and see what the impact would
9	be? It looks like Kennedy is frozen.
10	So while she's unfreezing, and I think she's
11	having some technical difficulties. Hi, Kennedy.
12	MS. WILSON: Hello. I am back. Onto share. Okay.
13	So last I heard was exploring Parlier back into Kings-
14	Tulare, but I didn't hear whatever else you had said to
15	me.
16	CHAIR TOLEDO: So if you could highlight that area
17	and so that we can consider the possibility of adding
18	it back?
19	MS. WILSON: I can do. One moment. So in doing so,
20	that is
21	CHAIR TOLEDO: She's freezing. Can you read out the
22	CVAPS?
23	COMMISSIONER FERNANDEZ: Okay. So it looks like
24	CHAIR TOLEDO: The deviations?
25	COMMISSIONER FERNANDEZ: by doing so, the Kings-



1	Tulare oh, are you back, Kennedy?
2	MS. WILSON: Yes.
3	COMMISSIONER FERNANDEZ: You froze up. I was
4	actually going to be Kennedy for, like, two seconds. I
5	was very excited. But you can be Kennedy.
6	MS. WILSON: My apologies. I don't know where we
7	left off, but I was going to say that Latino CVAP for
8	Kings-Tulare is at a 54.5. So it jumped about a percent.
9	Less than a percent. And then Fresno goes down to a
10	52.23 from a 53.13. And the deviations in Kings-Tulare
11	rises to a 5.26, which I was saying, puts it in a space
12	to give away population. And Fresno now goes to a
13	negative 1.6 percent deviation.
14	CHAIR TOLEDO: So Fresno would go down in Latino
15	CVAP. Director or Mr. Becker?
16	MR. BECKER: Kennedy, can you enlarge that box so we
17	can see the the other CVAPS in that district?
18	MS. WILSON: Yes. So for the black CVAP for the
19	Kings-Tulare, what's being added in is 3.01. And Fresno
20	is at a 7.86. And then for Asian CVAP for Kings Tulare
21	is a 4.21. Fresno is 11.29. Indigenous for Kings Tulare
22	is 1.33, Fresno 1.18. And this is all percents. My
23	apologies. And white CVAP is 35.48 for Kings Tulare,
24	percent. And then 26.74 percent for Fresno.
25	MR. BECKER: I'll just advise, I mean, this is



1	nearly a full percentage point drop of Latino CVAP in the
2	Fresno district. I'm not saying that this can't be done.
3	And this would pose a problem for sure. It just gets me
4	into it just gets into a little more of a gray area.
5	CHAIR TOLEDO: So let's hold off on this now until
6	we can find other solutions that may make it possible.
7	Commissioner Kennedy, Commissioner Fornaciari?
8	COMMISSIONER KENNEDY: Thank you, Chair. The other
9	part of the recommendation which I did not mention the
10	first time around was to move Riverdale and some of that
11	far western part into Merced-Fresno district. So I don't
12	know whether that would help or hurt. But the idea was
13	that that would at least help with the deviation, if not
14	with the CVAP as well. Thank you.
15	CHAIR TOLEDO: So let's put up the heat map on.
16	Because maybe the heat map might give us a hint as to
17	whether it will help or hurt. In the meantime, let's
18	if you could do that, Kennedy, that would be helpful.
19	And let's hear from Commissioner Fornaciari and we'll
20	come back to this in a second.
21	COMMISSIONER FORNACIARI: Yeah. Just kind of
22	generally, I was going to say, we need to move
23	population, sort of, at this point, west, probably. Try
24	to move population west to build up the CVAP in Merced-
25	Fresno.

1	CHAIR TOLEDO: Absolutely
2	COMMISSIONER FORNACIARI: And that was the kind
3	of consistent with the suggestion there, so.
4	CHAIR TOLEDO: Great, thank you. Okay, Commissioner
5	Kennedy, do you have direction on where to add population
6	to the west? I'm trying to remember what your direction
7	was.
8	COMMISSIONER KENNEDY: Well, it was to the
9	recommendation or suggestion was to move Riverdale from
10	Fresno to Merced-Fresno. And as far as a specific
11	location, you know, perhaps taking that line coming south
12	from Caruthers and just extending it straight down to the
13	Kings County line. I don't know the area specifically.
14	MS. WILSON: And adding that to Kings-Tulare or
15	Merced-Fresno?
16	COMMISSIONER KENNEDY: To Merced-Fresno.
17	MS. WILSON: Okay. I will oh, if, Chair, if that
18	is direction.
19	CHAIR TOLEDO: Let's highlight it and see what the
20	impact would be.
21	MS. WILSON: Okay. So there is a population of
22	5,519 people. The CVAP actually stays the same for
23	CHAIR TOLEDO: For both
24	MS. WILSON: For Merced-Fresno. But Fresno it goes
25	up to 53.15. And for Merced-Fresno, it stay at 50.94.



1 So for Fresno it goes up .02 percent. And then for 2 Merced-Fresno, it stays the same. 3 CHAIR TOLEDO: Okay. 4 MS. WILSON: And the -- but a change is the -- are 5 the deviations. So we go from 1.92 percent to a 0.86 percent in Fresno. 7 CHAIR TOLEDO: Okay. MS. WILSON: And then the deviation for Merced-8 9 Fresno goes from a 2.45 to 3.56. 10 CHAIR TOLEDO: Any concern with accepting this 11 change? Any opposition to it? 12 COMMISSIONER FORNACIARI: I don't think it helps. 13 CHAIR TOLEDO: Commissioner Fornaciari doesn't 14 believe it helps. Any other comments? All right, so 15 we'll not make the change at this point. 16 Commissioner Kennedy, did you have follow-up, or --Commissioner Fernandez, we'll go to you. 17 18 COMMISSIONER FERNANDEZ: Actually, I wanted to zoom 19 out a little bit because we needed -- I feel like we need 20 to go to the district east and then push -- because 21 that's the one that's over, I think, right? The Tulare-22 Kern? And I'm wondering if we have to push the 23 population that way. I'm not sure. 24 CHAIR TOLEDO: So I think you're right. I think we 25 need to push population towards the west. And it in a

67



	68
1	way
2	COMMISSIONER FERNANDEZ: Yes.
3	CHAIR TOLEDO: that also protects the the CVAP
4	set where they are, or increases them. Do we have any
5	specific direction around that? Commissioner Fornaciari,
6	I believe you were had brought this up a couple of
7	minutes ago.
8	COMMISSIONER FERNANDEZ: I'm sorry, Kennedy, can
9	you can you zoom into, like, that Visalia? Yeah,
10	thank you so much.
11	CHAIR TOLEDO: And I'm going to ask Mr. Becker to
12	also chime in here.
13	MR. BECKER: Yeah. I don't want to I was going
14	to ask to zoom out. But don't do that, because that
15	would be that would be more confused after you zoomed
16	in. But I think, I believe, if I'm mistaken the district
17	immediately to the east of Tulare-Kern is significantly
18	underpopulated, even beyond the legal limit, which
19	Tulare-Kern is still in. So before making any decisions
20	about Tulare-Kern, you probably want to zoom out and just
21	make sure I'm right about that, because that would be an
22	easier fix. And you're going to need to find some
23	population, I think it's the VVHD district. Yes. See
24	that, which is currently a minus 5 is it 5.37? Yeah.
25	MS. WILSON: Correct.

1	MR. BECKER: So that's a natural place where there
2	could be an exchange of population that could solve two
	problems that wouldn't impact the VRA areas.
4	CHAIR TOLEDO: Yeah. Commissioner Fornaciari?
5	COMMISSIONER FORNACIARI: That's the district
	they're in the middle of working on. And we, you know,
7	we talked about the swap within the two districts, and
8	Tehachapi and those cities were in those two districts
9	previously. So I would expect that those might go back.
10	And that would lower the Tulare-Kern and raise the VVHD.
11	CHAIR TOLEDO: That is my understanding as well.
12	All right, so let's go back to the Central Valley,
13	recognizing that if there is any need for additional
14	population, we will have to do refinements later. But I
15	do know that our line drawers are considering
16	those changes.
17	All right. So pushing population westward, any
18	thoughts on that, Commissioner Fornaciari, since you
19	brought it up last time?
20	COMMISSIONER FORNACIARI: Well, I was going to do
21	what Commissioner Kennedy suggested. But if you scroll
22	up towards Fresno
23	CHAIR TOLEDO: Uh-huh.
24	COMMISSIONER FORNACIARI: it seems like maybe
25	around West Park there might be some higher density,



1	maybe not, that might be a place to look to pull some
2	folks in.
3	CHAIR TOLEDO: And if we don't have specifics, we
4	can also give general direction
5	COMMISSIONER FORNACIARI: Yeah. That would probably
6	be better.
7	CHAIR TOLEDO: to the line drawers and have them
8	work on it afterwards. So if there's not specific and
9	this is why I'm looking for specific feedback from the
10	from the Commission. If there's not, we can give general
11	direction to the line drawers. They we're all pretty
12	much in consensus we want the districts to look like
13	this, for the most part, we're just making minor
14	refinements at this point to push population. Let's see,
15	I think we've heard from Commissioner Fernandez and
16	Kennedy. I'm a Commissioner Akutagawa and then Sinay.
17	COMMISSIONER FERNANDEZ: Wait, so not me?
18	CHAIR TOLEDO: Oh, I thought you were already heard.
19	So I think I believe Commissioner Fernandez had a
20	comment, and then we'll go to Akutagawa.
21	COMMISSIONER FERNANDEZ: Yeah, my comment was going
22	to be to give direction to the line drawer. But to
23	obviously be very cautious of that 50.04, to try to move
24	that up. And try to push the population from east to
25	west. That was going to be my but to maintain at



1	least the CVAP that we have now, the Latino CVAP in
2	Kings-Tulare and Fresno and then increase the one in
3	Merced-Fresno. Thank you.
4	CHAIR TOLEDO: Thank you. And I believe that's the
5	direction we'll move in, but let's hear from Akutagawa
6	and Sinay and Andersen.
7	COMMISSIONER AKUTAGAWA: Yeah. So I so just
8	going back to what Commissioner Kennedy had asked about,
9	about moving Parlier into the Kings-Tulare and moving
10	Riverdale into the Merced-Fresno. Can you must remind me
11	what, was the impact to the Latino CVAP again after you
12	did that?
13	CHAIR TOLEDO: The impact was
14	COMMISSIONER AKUTAGAWA: Did it change?
15	CHAIR TOLEDO: It did change. And that's the
16	what it changed in a manner that we did not want to
17	move in.
18	COMMISSIONER AKUTAGAWA: But would the
19	CHAIR TOLEDO: It reduced the CVAP.
20	COMMISSIONER AKUTAGAWA: but when I thought
21	when Riverdale was moved out it increased the CVAP?
22	CHAIR TOLEDO: Slightly.
23	COMMISSIONER AKUTAGAWA: Okay. The reason why I'm
24	asking is also because perhaps pushing that west, I know
25	the Merced-Fresno district is larger, I wanted to also



1	look at that San Benito area. And if we could also just
2	blow it up, I guess, or just zoom in. Not blow it up but
3	zoom in. Because that would mean moving, perhaps, some
4	of the Merced-Fresno district into San Benito.
5	And since San Benito is slightly under populated
6	there was some comments about, I think there was some
7	cities they felt should be included in that San Benito
8	district, and I'm not sure if that's reflected or not and
9	if that would also if that might reduce some of the
10	CVAP there but also help up the Merced-Fresno Latino CVAP
11	as well, too.
12	And then, separately, in that Fresno district that
13	we're talking about, I know that we got a lot of
14	testimony about the Punjabi community. They called it
15	the Central United community, and just I'm wondering
16	if making sure that they're also included in this
17	district will also help up the Latino CVAP in the sense
18	that there's a lot of, just, intermingling amongst all of
19	the different various communities in the Fresno area.
20	CHAIR TOLEDO: Thank you Commissioner Akutagawa.
21	Let's go to Commissioner Sinay.
22	COMMISSIONER SINAY. Well, first I wanted to follow
23	up on what Commissioner Akutagawa just said. We know,
24	you know, earlier we had heard from Commissioner Sadhwani
25	that she had thought for Stanislaus-Fresno that there

ecribers

1 would be that crossover voting for the black vote. But 2 do we know in this area, in this region, if there is 3 Asian crossover voting? Can our counsel let us know? 4 CHAIR TOLEDO: Mr. Becker, do you have any quidance 5 on crossover voting in this area? MR. BECKER: Yes. So what we found is, unlike in 6 7 Southern California, there is a degree of Asian cohesion with Latino voters. It is not as high and consistent as 8 9 black voters are cohesive with Latino voters in this area. But unlike Southern California where we see much 10 11 more cohesion between the Asian and white communities, 12 there is some Asian cohesion with Latino and black voters 13 in this area, according to our analysis. All that said, 14 I still -- I still think the Merced-Fresno district here 15 is on the lower end. It may not be significantly 16 possible to increase it. And that's just the way it 17 would be, given where populations happen to reside. But 18 I do think this is an area where, if possible, boosting 19 it a slight amount would likely create a -- slightly more 20 of a safety net for VRA compliance. 21 COMMISSIONER SINAY: Okay. 22 CHAIR TOLEDO: Do you have any guidance on where --23 or recommendations, having looked at this area so 24 carefully, that you might give to the Commission? 25 MR. BECKER: So I think there are two ways to do it.

73



1	Commissioner Andersen suggested one, which would be to
2	kind of move population Latino, shift some Latino
3	population up from I forget what it was called, the
4	West Bakersfield district into Kings-Tulare. And then
5	make a commensurate shift of population from Kings-Tulare
6	into Merced-Fresno with the goal of keeping Kings-Tulare
7	roughly where it is now and maybe boosting Merced-Fresno
8	a little bit.
9	Another possibility would be to try to try to add
10	some population from the Benito district.
11	CHAIR TOLEDO: Uh-hum.
12	MR. BECKER: Those seem to be the most likely
13	possibilities. Neither one is necessarily an easy fix
14	with these maps. But Benito is at a comfortable
15	percentage right now. West Bakersfield is at a
16	comfortable percentage right now. But Kings-Tulare and
17	Fresno are at percentages likely adequately protect the
18	Latino populations there.
19	CHAIR TOLEDO: Thank you. Commissioners Sinay,
20	Andersen, Fornaciari, Turner.
21	COMMISSIONER SINAY: So one of we've gotten
22	conflicting testimony about Old Fig Garden. And then
23	there's it gets complicated also because there is a
24	Fig Garden Loop. And so Old Fig Garden this is one of
25	the areas where we wanted to increase the CVAP for

www.escribers.net | 800-257-0885

ecribers

1	Latinos. And but I'd like to have a conversation
2	because Old Fig Garden is a traditionally black community
3	and therefore because there's crossover voting, that
4	should be okay. But we have heard from the Latino
5	community, asking to take Old Fig Garden out but making
6	sure that we have Fig Garden Loop in.
7	And then we've heard from the black community,
8	asking us to keep it in. And so I just I wanted to,
9	you know, this goes back to the question about the CVAP
10	and the crossover voting.
11	CHAIR TOLEDO: Thank you. And I think thank you.
12	I think our focus here is to really make sure that the
13	districts have the CVAPS necessary to ensure compliance
14	and to, as practicable and possible, we will certainly
15	try to keep all CVAPS identified together.
16	Commissioner Andersen?
17	VICE CHAIR ANDERSEN: Thank you, Chair. I had two
18	issues, and one was, we did a lot of input on Fresno in
19	terms of if we take that out, we'll increase the CVAP. I
20	believe that was well, that was exactly what
21	Commissioner Sinay was just saying, but I didn't know if
22	there was some others. And Kennedy, if you remember, or
23	people remember, similar to how we did the country clubs
24	down around Bakersfield. Was it were there any areas
25	around like that around in the Fresno area which would

ecribers

1	increase it, that also that might benefit Merced-Fresno?
2	That was one question.
3	CHAIR TOLEDO: Thank you. And thank you,
4	Commissioner Andersen. And we are looking to shift
5	population up, too, to get to prop up the district
6	that needs a little bit, if possible, additional CVAP.
7	Commissioner Fornaciari?
8	VICE CHAIR ANDERSEN: Wait, I'm sorry, because my
9	other question is, instead of going to San Benito, we do
10	have areas of Madera. And I know we were playing around
11	with that, with the population. I'm just wondering if
12	have the line drawers have already pursued, you know, in
13	that area. And, actually if you go out a little bit
14	further
15	CHAIR TOLEDO: My understanding
16	VICE CHAIR ANDERSEN: because you were saying
17	move population from the east-west, and see if that
18	increases anything.
19	CHAIR TOLEDO: My understanding is we have done some
20	visualizations with the Madera area. And so there have
21	been some but it's something that we should look at as
22	well. Commissioner Fornaciari?
23	COMMISSIONER FORNACIARI: Yeah. With regard to San
24	Benito, the if you could scroll over there for me,
25	Kennedy, please. The challenge with San Benito when it



1 comes to Merced-Fresno and this context is that the
2 population of San Benito is almost exclusively in
3 Hollister and to the west. So in order to pull adequate
4 population to bump the CVAP, you've got all this area in
5 the middle that's -- it's all white, because there's very
6 little population there. But that's going to be a heavy
7 lift, I think, to go in that direction.

And then, in regards to Commissioner Akutagawa's 8 9 question about feedback we got about including other cities, those other cities are down to the south --10 11 southwest of that district, around Greenfield, King City, 12 maybe a little further south. And I was going to ask 13 Kennedy to take a look at that to -- when we get there. 14 CHAIR TOLEDO: Great. Commissioner Turner, and then 15 we will look at potential opportunity -- a way and 16 hopefully come to a decision to try to get the population to where it needs to be. 17 18 COMMISSIONER TURNER: Yeah. There was direction a 19 minute ago when we went back to Bakersfield --20 CHAIR TOLEDO: Um-hum. 21 COMMISSIONER TUNER: -- to shift up. And I just 22 wanted to give some census block information that we

- 23 received through COI testimony that should not be
- 24 included in any VRA district. So when we're looking to
- 25 shift that, if we could -- I'm going to list off some

ecribers

1	areas to make sure that we do not include them in the VRA
2	district. And its 32.21, 32.12, 28.11, 28.22, 28.23,
3	28.18, 28.07, and 28.04. So we do not include those in
4	the VRA districts as we're looking to shift up.
5	Then I wanted to move back to the area with that Old
6	Fig Garden and the Fig Garden Loop and just ask you to
7	zoom in. Let me look at that, please, because there is
8	conflicting testimony there, as shared by Commissioner
9	Sinay. And trying see if anything so if you would
10	circle the difference of the Old Fig Garden Loop as
11	opposed to Old Fig Garden. Does any can we identify
12	that?
13	MS. WILSON: If it's okay to turn off the block
14	level, it might be easier to see underneath. So using
15	this layer, Old Fig Garden Loop is
16	COMMISSIONER TURNER: Oh, there it is.
17	MS. WILSON: slightly more. So circling Fig
18	Garden Loop and then Old Fig Garden here.
19	COMMISSIONER TURNER: Okay. Okay, so Fresno COIs of
20	Fig Garden Loop is split, it says okay, I see it. So
21	if there is a way we can at least keep Old Fig Garden
22	Loop together as we are trying to do our CVAP our VRA
23	districts, Old Fig Garden and that's north of Shaw up
24	to Bullard Avenue, and try to not have it paired with
25	Clovis. Maybe put it into yup, maybe Merced-Fresno



1	MS. WILSON: I was going to say, this here is
2	Bullard Avenue. So zoom in a little closer. Shaw is
3	right here and it goes up to Bullard Avenue.
4	COMMISSIONER TURNER: Okay.
5	MS. WILSON: So I'm not sure if there's a difference
6	between the base map that we have, but Shaw up to Bullard
7	is included here. It stops at Bullard, which is right
8	here. And then Shaw is this one that I'm circling.
9	COMMISSIONER TURNER: Okay, Bullard is good. And
10	then maybe include
11	MS. WILSON: Right above it there's that, like
12	what makes that loop is West Fig Garden Drive here. But
13	Bullard where it's cut where it looks cut
14	COMMISSIONER TURNER: I see.
15	MS. WILSON: in between that, it is this is
16	Bullard Ave West Bullard Avenue.
17	COMMISSIONER TURNER: Okay. And then the college
18	COI Okay. I got it. So West Park and college. And
19	then West Park is where?
20	MS. WILSON: West Park is further south, here.
21	COMMISSIONER TURNER: Okay. And we have that
22	included?
23	MS. WILSON: Yes.
24	COMMISSIONER TURNER: Okay. Okay, thank you.
25	CHAIR TOLEDO: Thank you. Commissioner Andersen?

1	VICE CHAIR ANDERSEN: Thank you. It's an idea. I
2	really appreciate all the stuff that we're all trying to
3	find out. Here's a different idea in terms of increasing
4	the CVAP. And it's actually over on the San Benito side
5	if we can kind of have a look. This is for the Merced-
6	Fresno I'm considering here.
7	CHAIR TOLEDO: It sounds like we have, at this
8	point, two options, right? It's the San Benito option
9	that you're exploring now and then
10	VICE CHAIR ANDERSEN: No, no, no. This is something
11	different.
12	CHAIR TOLEDO: Okay.
13	VICE CHAIR ANDERSEN: I'm saying just add portions
14	of the Merced-Fresno the western portion of Merced-
15	Fresno, which is basically white. Now, I don't know if
16	there's any population in it. If it's still all if
17	it's still in the terrain level, throw it into San Benito
18	county and see what that does. Basically take out white
19	population.
20	MS. WILSON: Sorry, was that direction to draw to
21	draw?
22	VICE CHAIR ANDERSEN: Yes.
23	MS. WILSON: Okay.
24	VICE CHAIR ANDERSEN: Yes. To actually shift the
25	county the line so it'd be on the county. Shift it

escribers

	81
1	into the area and you can see that it's sort of all
2	terrain. I don't know if there are any people in it.
3	But it might help it might be enough to help. Might
4	not have census blocks done that way, so.
5	CHAIR TOLEDO: Okay. Let's look at that, but
6	Commissioner Turner?
7	COMMISSIONER TURNER: It just looked like it was
8	cutting in too far, but I'll let's wait and see what
9	it looks like.
10	CHAIR TOLEDO: We can take a look. But in the mean
11	time we can have a conversation while that's happening.
12	Commissioner Fernandez?
13	COMMISSIONER FERNANDEZ: Yeah. Yeah, we'll look at
14	this. But my only concern is that this will potentially
15	then reduce the Latino CVAP in Benito. And I wouldn't
16	necessarily want to do that, because they keep saying we
17	need a higher percentage.
18	VICE CHAIR ANDERSEN: I was thinking we might be
19	able to grab Soledad.
20	CHAIR TOLEDO: Mr. Becker, do you have any
21	suggestions here?
22	MR. BECKER: I think the Benito district is has
23	some flexibility there. And I think this is a good idea
24	that's possibly worth exploring. Particularly since
25	Benito is slightly underpopulated and Merced-Fresno is



1 slightly overpopulated. 2 CHAIR TOLEDO: Great. Let's explore it. Any other 3 conversation --4 MS. WILSON: So now --CHAIR TOLEDO: Oh, sorry, Kennedy, go ahead. 5 MS. WILSON: Sorry, no. I was just going to ask if 6 7 I was going around the general direction, if you wanted it to go more south? I was just picking up the white 8 9 that was right across in Fresno, but wasn't sure. 10 VICE CHAIR ANDERSEN: Yeah. I was thinking in 11 Fresno, but also in that little bit in Merced. You know, 12 essentially try to stick with the areas that do not have 13 Latino voters -- or according to the CVAP. 14 MS. WILSON: So far this is only 258 people. 15 CHAIR TOLEDO: It's all mountains. 16 MR. BECKER: If I may, maybe that area just south of 17 the Merced-Fresno county line that -- right next -- yeah, that area there, maybe increase that a little bit. Got 18 19 it up to 351. 20 VICE CHAIR ANDERSEN: Or even going south on the 21 mountains -- exactly, in that area around Coalinga. 22 CHAIR TOLEDO: It's so few people that I'm not 23 seeing a change in CVAP -- in the --24 MR. BECKER: It was a good idea worth exploring, but 25 it's -- it seems to be having virtually no effect on the



1 overall percentages of either district.

2	CHAIR TOLEDO: Yeah. It doesn't seem that there's
3	enough population there, Commissioner Andersen, but thank
4	you for the idea. Any other I believe the other
5	idea the other option was to shift population up.
6	Because there really was only two. One from San Benito
7	into this area. The other is from the Bakersfield area
8	up.
9	MS. WILSON: And if that is or I'm not sure, was
10	that direction to me?
11	CHAIR TOLEDO: No. So that
12	MS. WILSON: Oh, okay.
13	CHAIR TOLEDO: those are the two concepts that we
14	had talked about. It's not direction at this point. But
15	it's the two areas where we might be able to shift
16	population up to the Merced-Fresno is it the Merced-
17	Fresno area that needs additional if possible, trying
18	to increase that CVAP.
19	So if any commissioner has any direct direct
20	guidance, direction for the line drawer. If not,
21	we'll we can give general direction and keep moving
22	forward. Mr. Becker?
23	MR. BECKER: Yeah. I just suggest I was going to
24	suggest some general direction here. I also want to make
25	clear, I'm not suggesting that 50.94 percent here is

83

e

cribers

1	is a big red flag. It's more of a it's more of an
2	area that if it's possible to improve would be good to
3	improve to get into a better position. So this might
4	get this is not an area where sirens are going off,
5	but it's an area where I appreciate all of the effort to
6	try to to try to improve the percentage.
7	CHAIR TOLEDO: Appreciate that. Commissioner Sinay
8	and then Commissioner Akutagawa.
9	COMMISSIONER SINAY: Going back to the Fig Loop
10	Fig Garden Loop. One of the recommendations to keep the
11	Fig Garden Loop all together was to go to use instead
12	of the that one road is to use the river, the I
13	think it's the Kings River? Where is the Kings River.
14	So it's still not going to the north of that. I know.
15	And what river is above it? Where it says the Consulate
16	of Mexico? Is there another is that a river, or is
17	that
18	MS. WILSON: That is here is the county line
19	COMMISSIONER SINAY: Okay. Okay, but the San Juan
20	River states but there's no river San Juan river up
21	there?
22	Ms. WILSON: Not that I am seeing.
23	COMMISSIONER SINAY: Okay.
24	CHAIR TOLEDO: Commissioner Turner, were you talking
25	about this general area as well, your comment?

1	COMMISSIONER TURNER: I was. I was Kennedy, if
2	we follow Bullard all the way across, what's in that
3	area? Is that an area we previously excluded?
4	MS. WILSON: Previously it was more so about keeping
5	populations. And so we kind of we rose to East
6	Bullard to keep more of the Hmong and Sikh Communities
7	together, because before it was just at Shaw. So that's
8	why those kind of rose and took up to East Bullard
9	because previously it was at Shaw. And it never did go
10	all the way across at East Bullard.
11	COMMISSIONER TURNER: Okay. So can we explore, can
12	we look and see what that helps?
13	CHAIR TOLEDO: Yeah. Let's explore and see if that
14	helps.
15	MS. WILSON: And I put the heat map back on as well,
16	and I will try that.
17	CHAIR TOLEDO: Commissioner Akutagawa, while we're
18	doing that, do you have any comments?
19	COMMISSIONER AKUTAGAWA: Yeah. I just wanted to ask
20	a question. I sorry, I'm just kind of, like, not
21	remembering everything again now. If we were to I
22	believe I thought I had heard from Mr. Becker than the
23	San Benito district number the CVAP was comfortable
24	enough and perhaps, I don't know if I'm putting words
25	into his mouth, that maybe it could go a little lower.



1	Or I'm just thinking that instead of Merced-Fresno going
2	west, or giving up, I guess population to San Benito,
3	what if we were to take some part of San Benito and put
4	it into Merced-Fresno? I know it's already
5	overpopulated, but to bring up the Latino CVAP. Would
6	that help?
7	And I can't remember if we already discussed that.
8	I think I'm there's been so much that now I just need
9	a reminder. Thank you.
10	CHAIR TOLEDO: I think we have. I think we have.
11	If you have any direct direction any direction on
12	that. Let's go to this and then we come back to that
13	after
14	MS. WILSON: So with this, it does raise the
15	deviation of Fresno and it drops the CVAP, going across
16	East Bullard. So we go from a 53.13 to a 52.04. And
17	we're above deviation.
18	COMMISSIONER TURNER: Thank you, Kennedy.
19	MS. WILSON: Um-hum.
20	CHAIR TOLEDO: Thanks for exploring that. We did
21	get feedback to Commissioner Sinay's comments. We did
22	get feedback that Old Fig Garden should not be in the VRA
23	district. And I just wanted to can you look at the
24	impact of having it out of the district, and then we can
25	talk about it.

	o /
1	MS. WILSON: Yes. And that is, again, from a
2	previous iteration
3	CHAIR TOLEDO: It is from a previous iteration.
4	MS. WILSON: but it does help to raise the CVAP.
5	I will put that up now.
6	CHAIR TOLEDO: And then while we're while we're
7	looking at that, let's have the conversation around
8	whether it makes sense to keep it or to explore other
9	options. Or to keep portions of it. I believe the
10	feedback we got was specific to some neighborhoods in the
11	Old Fig Garden.
12	MS. WILSON: So I slightly smoothed out the line and
13	put it in there. There's an addition of 5,577 for
14	Fresno. It puts the deviation at 0.79 percent. And it
15	raises the CVAP, but only slightly, from a 53.13 to a
16	53.52 percent.
17	CHAIR TOLEDO: Does and you're saying it doesn't
18	help with deviation either?
19	MS. WILSON: No. It does help to bring down the
20	deviation. We move from 1.92 percent to with this
21	change to 0.79 percent. However, it does bring the
22	Calaveras-Inyo to 5.11 percent.
23	CHAIR TOLEDO: Where we do need population at some
24	point, right? Because we're anyway
25	MS. WILSON: If you're planning to shift things,



1 moving them --2 CHAIR TOLEDO: If we're shifting population up, it 3 makes sense to, because the goal is to shift population 4 westward and upward. 5 Okay. Any other comments on here? Can we see the black CVAP in this area? And then we'll hear from 6 7 Commissioner Yee. MS. WILSON: Yes. So the percent black CVAP with 8 9 this selection here is 7.75 percent. 10 CHAIR TOLEDO: Does it go down or up with the 11 change? 12 MR. BECKER: That's a slight increase, if my memory serves. I think it was around 7.13 or so. Is that 13 14 right, Kennedy? 15 CHAIR TOLEDO: So taking it out increases the black 16 CVAP?, 17 MS. WILSON: One moment. 18 MR. BECKER: No. I'm seeing, actually 7.71. It's 19 about the same. 20 CHAIR TOLEDO: So it doesn't change the black CVAP, 21 but any -- can we see the black CVAP -- the heat map? 22 MS. WILSON: Yes. One moment, please. 23 CHAIR TOLEDO: And while we're waiting, let's hear 24 Commissioner Yee. Sorry, Commissioner Yee, I forgot. 25 COMMISSIONER YEE: No problem. I was just going to

88



1 say I like this change. I think we should go forward 2 with it. CHAIR TOLEDO: Okay. Thank you. This is the 3 4 African American CVAP, Kennedy? 5 MS. WILSON: No. One more -- one --CHAIR TOLEDO: Oh, okay. 6 7 MS. WILSON: One other second. Okay. Now it is up. 8 My apologies for that -- waiting. 9 CHAIR TOLEDO: That's great. And can you zoom them 10 in a little bit so we can all see the neighborhoods? 11 MS. WILSON: So we don't have a neighborhood layer 12 for this area as we do for, like, San Francisco and LA. 13 But I can also turn on the terrain if that would help as 14 well, to kind of see --15 CHAIR TOLEDO: Yeah. If you could do the terrain or 16 the -- so it looks like the African American community is 17 centered around the left -- the western portion of this 18 area. Is there any way to see where Shaw is? 19 MS. WILSON: So Shaw is the line that it is 20 currently going across the top is --21 CHAIR TOLEDO: Um-hum. 22 MS. WILSON: The line is Shaw. I have to switch the 23 layers to make sure it's just above each other so that 24 you can see them both. 25 CHAIR TOLEDO: Can you zoom in a little bit more so

89




<pre>1 we can see a little bit closer? Our screens are o: 2 eyes are not as good as they used to be.</pre>	-
2 eyes are not as good as they used to be.	
	211
3 MS. WILSON: Yes. I can continue to zoom in so ye	Ju
4 can see major streets; Ashland Avenue is right where r	ny
5 cursor is going across. And then Shaw is at the top.	
6 Those are two big street names that we've heard of.	50
7 here is Shaw again. And then Ashland, about two-third	ls
8 of the way down or one-third of the way down.	
9 CHAIR TOLEDO: And the black CVAP is or the bl	lack
10 CVAP, can you show us right there?	
11 MS. WILSON: Yes. So the way that the layers sta	ack
12 on top of each other, it's not transparent. So it doe	es
13 not show through. But actually, give me one more mome	ent
14 to try to so I changed the opacity, but it is hard	to
15 see the colors underneath of this. I can exit the	
16 selection as well.	
17 CHAIR TOLEDO: No. I can see it.	
18 MS. WILSON: Okay.	
19 CHAIR TOLEDO: I don't know if other commissione:	îs
20 can, but I can make it out barely, but any direction	on
21 on this or feedback, Commissioner Commissioners	2
22 Commissioner Yee, Andersen?	
23 COMMISSIONER YEE: Yeah. I don't know about the	
24 exact boundaries. I know we did receive testimony abo	out
25 removing Old Fig Garden from this district.	



1	
1	CHAIR TOLEDO: Thank you. Commissioner Andersen?
2	VICE CHAIR ANDERSEN: Thank you. I was actually
3	just a little bit over above this, take out a
4	little put a little section of the CALA-INYO into the
5	Merced-Fresno, so it wasn't exactly about the Old Fig.
6	CHAIR TOLEDO: Okay. So and we can explore that
7	after we decide what to do with let's figure out this
8	area. So at this point we're leaning towards taking out
9	Old Fig, and the question becomes, do we want to keep
10	some portions of split Old Fig, or are there any
11	splits that we want to do?
12	Overall, if we remember, moving this into moving
13	this out of this district would improve deviations and it
14	doesn't really change the CVAPs very much at all. Keeps
15	the CVAPs about the same. So that's we're probably
16	not talking about a well, given the large size of the
17	district, it's probably a sizable community, but not a
18	large impact on deviation. Commissioner Ahmad?
19	COMMISSIONER AHMAD: Thank you, Chair. I just
20	wanted to ask a clarifying question. Are we thinking
21	about moving this, if not for population or VRA-related
22	items, then is it for community of interest? Or am I
23	misunderstanding?
24	CHAIR TOLEDO: Oh, it's for deviation purposes.
25	Because it improves deviation and also moves population

	92
1	up, and it improves the CVAP as well.
2	COMMISSIONER AHMAD: So it would increase deviation
3	for CALA-INYO?
4	CHAIR TOLEDO: I believe it does impact increase
5	the Latino CVAP slightly.
6	COMMISSIONER AHMAD: Okay.
7	CHAIR TOLEDO: But Kennedy, can you please
8	MS. WILSON: Yeah. I was just going to say, as far
9	as moving population up, that is would be for the
10	eastern part. As far as what can be moved to Merced-
11	Fresno, this doesn't necessarily help that, because you
12	would want this to have a higher percentage of people so
13	that it could move over. So by lowering this deviation,
14	it doesn't help with the transferring of people over to
15	Merced-Fresno.
16	CHAIR TOLEDO: But it would we are looking to
17	transfer some population northward in the Inyo district.
18	MS. WILSON: And it would help that, yes. I just
19	wasn't sure what sorry, I wasn't sure what move
20	where you were going. So I just wanted to make that
21	clear about both of those.
22	CHAIR TOLEDO: Yeah. We're thinking of a couple
23	steps later. All right. Commissioner Akutagawa, and
24	then we'll go to Commissioner Fornaciari and Sinay and
25	then Andersen

	93
1	COMMISSIONER AKUTAGAWA: Yeah, I
2	CHAIR TOLEDO: Oh, okay.
3	COMMISSIONER AKUTAGAWA: I guess I'll just say
4	CHAIR TOLEDO: So Akutagawa and then Andersen.
5	COMMISSIONER AKUTAGAWA: I hear what you're saying
6	about trying to lower the deviation. But I also hear
7	well, I guess, I'm just wondering if that's the best
8	place to do it. We did get while, I think there was
9	COI testimony to remove it, there was also COI testimony
10	that there is a I guess, a black COI there in that
11	particular area. And I know that that's what you're
12	trying to look at. And I'm just wondering if removing it
13	is just not really going to make that much of a
14	difference. And if it's better to leave them there and
15	then to look elsewhere to move population and give us a
16	little bit more of that flexibility.
17	I think overall, it seems like everything was
18	incremental and based the request from the community
19	there was to be included in this district over the other
20	district.
21	CHAIR TOLEDO: That's correct. That's the decision
22	point here.
23	Commissioner Andersen?
24	VICE CHAIR ANDERSEN: Sorry. Yes. I believe that I
25	was still this I'm thinking of adding more Hispanic



1	people to the vote to the Merced-Fresno. And in
2	Fresno area, could you up just a little bit and then turn
3	on the turn off black CVAP and put on the Latino CVAP.
4	Because I believe that essentially quarter north of the
5	word Fresno, that section there does have a higher Latino
6	CVAP. But if we circled it, you would find out exactly
7	what it was. Because if it's less than 30, it's not
8	going to help us.
9	CHAIR TOLEDO: Thank you, Commissioner Andersen.
10	Let's hear from Commissioner Fornaciari as that comes up.
11	COMMISSIONER FORNACIARI: Yeah, a couple of things.
12	I think that the same thing caught my eye that caught
13	Commissioner Andersen's eye. That there seem to be a
14	couple little corners there that had pretty high L-CVAP.
15	I kind of feel like we're getting a little bogged down in
16	our progress in a detail, and that we can put this on the
17	list to kind of come back to, circle back to.
18	But I think we got to kind of finish up our VRAs and
19	keep this moving, because we got some districts up north
20	that definitely need to be fixed. And I think, actually,
21	you know, we'll get more clarity on our ability to make
22	this move, you know, once we get the other districts more
23	kind of settled in.
24	CHAIR TOLEDO: Commissioner Turner?
25	COMMISSIONER TURNER: Yeah, Chair, I was just going

1	to ask that we not accept Old Fig Garden change for now
2	so that we can move.
3	CHAIR TOLEDO: Okay. So we don't change we won't
4	accept this change for now. And then we will continue to
5	look at the change that Commissioner Andersen is
6	exploring, and then move to general direction to the line
7	drawers so we can continue to move forward.
8	VICE CHAIR ANDERSEN: If you want to try Kennedy,
9	if you just took that one square oh, well, let's talk
10	about that. I was actually talking about above the
11	above and to the left of Old Fig Garden.
12	Yeah. That little area right in there, which is
13	still the City of yeah. That little area right in
14	there. But it doesn't the coloration of it looks
15	like could you just outline that and see, it's tell us
16	what the CVAP is in that area. Doesn't look high enough
17	to give any help at all.
18	CHAIR TOLEDO: And at this point, since we're just
19	making refinements and adding little portions of the
20	of the area, we might want to just give general direction
21	so that Kennedy can work on this offline.
22	VICE CHAIR ANDERSEN: Yeah, that's I don't
23	believe that's worth exploring. Thank you, Kennedy.
24	CHAIR TOLEDO: So Commissioner Turner.
25	COMMISSIONER TURNER: Can you remind me, Chair,



1	where we're trying to move this?
2	CHAIR TOLEDO: We're thank you. So we're trying
3	to increase the CVAP for the Merced-Fresno area, as well
4	as push population to the west towards Merced-Fresno area
5	if possible. And up.
6	COMMISSIONER TURNER: Okay.
7	CHAIR TOLEDO: And so those are the two priorities
8	at this point.
9	COMMISSIONER TURNER: Thank you.
10	CHAIR TOLEDO: So if direction can be given, I'm
11	looking for direction for the line drawers. I believe
12	Commissioner Fernandez had given some direction in terms
13	of this area. And to prop up the if possible, to
14	explore to do some explorations of the to try to
15	get the CVAP up in the Merced-Fresno area.
16	COMMISSIONER FERNANDEZ: Right, Kennedy, do you
17	remember we started from the I can't even remember
18	on the east I don't want to say it's overpopulated,
19	but possible yeah, the Tulare-Kern and potentially
20	push to the west, one, with the goal of not decreasing
21	the CVAP in oh, you're moving it so fast in
22	Fresno
23	MS. WILSON: Sorry. I was trying to move that out
24	so you can see
25	COMMISSIONER FERNANDEZ: Oh, perfect.

www.escribers.net | 800-257-0885

ecribers

1	MS. WILSON: what's in Tulare.
2	COMMISSIONER FERNANDEZ: Thank you so much. I
3	appreciate that. Yeah. Trying to move some of that
4	population to the west while at the same time not
5	decreasing the Latino CVAP in the VRA districts. But
6	hopefully increasing the Latino CVAP in the Merced-Fresno
7	area.
8	CHAIR TOLEDO: Commissioner Andersen then Sinay.
9	And we're looking for general direction for Kennedy.
10	VICE CHAIR ANDERSEN: Yeah. My general direction on
11	the Merced-Fresno, again, is really trying to look at
12	decreasing the non-Latino CVAP areas. And that could be,
13	you know, from San Benito. It could also be, if you
14	go scoot out just a little bit or if the map will
15	let you do that. It could also be in the, you know,
16	Merced area, you know well, I guess it's a little bit
17	further north. Yes. If there's any population in there.
18	You know, where were kind of trying to add population to
19	create this district. If we can essentially take some of
20	the areas of anywhere in the Merced area within the
21	Merced-Fresno area that have very low in population, one;
22	and two, low Latino CVAP. And if so, trying to take
23	those out of the Merced-Fresno area, because that would
24	be our best bang for the buck, given how the Latino CVAP
25	around the area is just not very high.



1	CHAIR TOLEDO: Thank you, Commissioner Andersen.
2	And so what it's sounding like is, in terms of general
3	direction, I'll summarize and then we'll make sure that
4	I'm capturing correctly is that we're pretty
5	comfortable with this district as is. That we are, if
6	possible, and it is it looks it's looking
7	difficult if possible, we would be working to try
8	to giving Kennedy the ability to explore around the
9	edges of this district, whether it's adding or
10	subtracting populations, to get us to a CVAP that is a
11	little bit higher.
12	And with that, I'm going to go to Commissioner
13	Turner to see if she has additional input.
14	COMMISSIONER TURNER: Yeah. Again, to the COI
15	testimony and the support that we're getting currently,
16	I'll just kind of read it off, and for Kennedy to explore
17	later, not necessarily for now. But for the same area,
18	and I think we were trying it earlier, and that is to try
19	and put Parlier with Reedley, into the Kings-Tulare
20	district, and in the same token, move Riverdale and some
21	of western Fresno into the AD_MERCED to balance the
22	population and keep the western county rural areas.
23	And then, also, I don't see Terra Bella, but perhaps
24	that'll allow it to be kept whole. So that's just new
25	information that's coming in as well, that if it helps



1 with shifting that towards Merced. Yeah. That Fresno-2 Merced. CHAIR TOLEDO: So if it's possible to shift those 3 4 and maintain or increase the Latino CVAP and shift the 5 population towards Merced, to do that. 6 COMMISSIONER TURNER: Thank you. 7 CHAIR TOLEDO: So just want to make sure. Well, the 8 direction is to work around the edges and try to increase 9 that CVAP, as well as maintain the direction that 10 Commissioner Turner gave with regards to the specific 11 community of interest. 12 MS. WILSON: And I would like to note that Terra 13 Bella is whole. Just --14 CHAIR TURNER: Thank you. 15 MS. WILSON: -- I think it's right here. 16 CHAIR TOLEDO: Thank you. So is that sufficient 17 direction, Kennedy? We're pretty comfortable with this 18 district as is. It's just some refinements to try to 19 increase the Latino CVAP, if possible. 20 MS. WILSON: Yes. And so mostly working between 21 these three, and not going between this county line and 22 bringing it up, is what I'm hearing. 2.3 CHAIR TOLEDO: And the goal is to shift some population west, if possible, as well, right? Towards 24 25 districts that need deviation. Although, it looks

99




1	difficult to do. Challenging, in that other districts
2	are the communities where Latinos reside makes it
3	complex, because it potentially reduces the CVAP. All
4	right.
5	So with that, let's keep moving forward to the next
6	district. We've talked about Fresno-Merced.
7	MS. WILSON: So are you wanting to move to San
8	Benito, or north, more north in my area, in this
9	northern, inland area?
10	CHAIR TOLEDO: I'm looking to the Commission for
11	we can look at San Benito, if that's there's
12	significant COI input from the community.
13	So Kennedy, are you responsible for San Benito? Is
14	it somebody else?
15	MS. WILSON: I will switch. She's right here, and
16	we can there's no break time needed.
17	CHAIR TOLEDO: Oh, excellent. So why don't we do
18	that? Let's switch, and we'll go to San Benito, given
19	that that's also an area with Voter Rights implications.
20	Oh, it's Tamina.
21	UNIDENTIFIED SPEAKER: (Indiscernible).
22	CHAIR TOLEDO: And thank you so much, Kennedy.
23	You've been, as always, awesome.
24	MS. RAMOS ALON: Good afternoon, Commissioners.
25	CHAIR TOLEDO: Commissioner Fornaciari?



1 Good morning, or good afternoon. Feels like the 2 morning, still. Commissioner Fornaciari? 3 COMMISSIONER FORNACIARI: Yeah. Hi, Tamina. 4 5 Thanks. So I just want to comment on this district. I 6 7 think, in general, it looks good. It could use a little 8 population. Some of the feedback -- I mean, so it's kind 9 of a minor tweak, and I don't want to get down a rabbit 10 hole chasing this, I just want to throw it out for 11 general thoughts. We did get some feedback that the 12 Salinas Valley as a whole is a community of interest, and the folks that live in the Salinas Valley would like to 13 14 be part of the VRA districts around here. 15 And so you can see, if you go a little further 16 south, you have a number of small little towns there, San 17 Lucas, San Ardo, Lockwood was even brought up, could be 18 part of it. So I would -- I just offer that I'd be 19 interested in kind of exploring that, what the impact would be of doing that, maybe down to Bradley. 20 21 CHAIR TOLEDO: So can you give a specific direction 22 there? 2.3 Sure. Extend the southern COMMISSIONER FORNACIARI: 24 portion of the San Benito District down to the county 25 line, sort of following the river there. Not that far,

101



	102
1	not all the way to the coast. Just
2	CHAIR TOLEDO: And is it really focused around
3	the
4	COMMISSIONER FORNACIARI: Around that river.
5	CHAIR TOLEDO: Around the river. So around the
6	and it's capturing those communities with
7	COMMISSIONER FORNACIARI: Yeah.
8	CHAIR TOLEDO: the highest Latino CVAP?
9	COMMISSIONER FORNACIARI: Yeah. I'd just be curious
10	to see what it's doing with our CVAP. And what it's
11	going to do, I mean, part of my part of my concern
12	here is that you got the Monterey coast that's already
13	low, and we're going to make it lower. And so I wouldn't
14	want to make this move without everyone being comfortable
15	with it.
16	And where did the Latino CVAP go? It went down.
17	That's weird. That's kind of weird.
18	CHAIR TOLEDO: So the Latino CVAP goes down
19	COMMISSIONER FORNACIARI: Down.
20	CHAIR TOLEDO: to 55.98.
21	COMMISSIONER FORNACIARI: Down .1 percent.
22	CHAIR TOLEDO: Could we put the heat map on, Tamina?
23	Sorry to interrupt, Commissioner Fornaciari.
24	COMMISSIONER FORNACIARI: No, no. That's fine. I
25	mean, we'd have to we'd have to kind of extent that,



	103
1	obviously, to the county line to the east to make it
2	contiguous, but.
3	CHAIR TOLEDO: So we're talking about 3,000 people.
4	UNIDENTIFIED SPEAKER: (Indiscernible).
5	CHAIR TOLEDO: Well, the highlighted area is 3,000
6	people.
7	UNIDENTIFIED SPEAKER: (Indiscernible).
8	COMMISSIONER FORNACIARI: Yeah, but that's just a
9	few more people.
10	UNIDENTIFIED SPEAKER: (Indiscernible) curiosity
11	kills the cat.
12	COMMISSIONER FORNACIARI: Yeah. Also kills our
13	time. But yeah. If you can just kind of fill it in
14	quickly and rough it out. I don't know. I'm kind of,
15	sort of, on the fence here.
16	UNIDENTIFIED SPEAKER: (Indiscernible).
17	CHAIR TOLEDO: Would it make sense to add, and it's
18	probably not a lot of people either, the area to the
19	left? I keep worrying about taking population out of
20	the out of the neighboring district.
21	COMMISSIONER FORNACIARI: Yeah. So we're getting to
22	a point where it's getting uncomfortable, and we got to
23	figure out how to add population back to Monterey. We'd
24	have to get that from the north. I don't know if that
25	city

	104
1	CHAIR TOLEDO: Santa Cruz?
2	COMMISSIONER FORNACIARI: No. Let me get it real
3	quick. I don't know how much I don't know how much
4	value Prunedale is adding. Oh.
5	COMMISSIONER TURNER: I like this one. Thank you,
6	Tamina.
7	COMMISSIONER FORNACIARI: Yeah. That's really good.
8	MS. RAMOS ALON: This is just to show you how many
9	zero population blocks there are around here, and kind of
10	where the people reside, so you can see an area that may
11	look big only has five people. And that's why you're not
12	really getting the increase in the CVAP that you were
13	expecting.
14	COMMISSIONER FORNACIARI: Yeah. It wasn't really
15	about CVAP, it was just including these folks in the
16	district. But again, it's hurting the Monterey coast a
17	bit.
18	CHAIR TOLEDO: So given that we're not seeing any
19	increase I know that there's community of interest
20	community of interest testimony suggesting we add these
21	populations, but at this point, since it's not really
22	making a difference in the population, it could
23	potentially impact our population numbers.
24	Just wondering if this is a change that the
25	Commission is interested in continuing to pursue, or if



1	we are interested in moving on, or looking at other
2	alternatives?
3	So we'll go to Commissioner Akutagawa, and then
4	Commissioner Forniaciari after that.
5	COMMISSIONER AKUTAGAWA: Yeah. Can you zoom in on
6	Soledad? Is that included in the district, or not? This
7	might be just a small refinement, or a small change
8	that okay. No, they're included, so that's okay.
9	CHAIR TOLEDO: It looks like it is.
10	COMMISSIONER AKUTAGAWA: Thank you. Yeah. Yeah.
11	There was just some of the testimony seemed they
12	seemed really mad that Soledad was separated from them,
13	and given some of these small cities and separating them
14	from the bigger ones, it may seem like it would be an
15	easy fix, but no. This is okay. Thank you.
16	CHAIR TOLEDO: I think that may have been a
17	reference to the other maps, I think the congressional
18	and State Senate, or congressional, I believe.
19	Commissioner Fornaciari?
20	COMMISSIONER FORNACIARI: Yeah. Maybe this is
21	something we can think about, because Monterey is so
22	negative already, maybe this is something we can think
23	about with regard to the congressional district when we
24	get there.
25	CHAIR TOLEDO: Yeah. It may be something we can do

1	in the State Senate map, which is bigger, or the
2	congressional map. It doesn't look like it's possible at
3	this point, although we can keep thinking about this in
4	our minds and try to look at different options as we do
5	our homework. So we can come back to this in refinement,
6	because it is it would be refinement. We're talking
7	about not too many people. But at this point, it doesn't
8	look like it's making an impact. Perhaps, once we shift
9	population down to Monterey, it may be possible to do
10	this.
11	So Commissioner Akutagawa and Andersen, if you're
12	okay with this, we will
13	VICE CHAIR ANDERSEN: Actually, I just had a quick
14	question about the, was all of Soledad in, and it
15	didn't it actually looked like there was more that was
16	not in, if we zoomed in, or was that the river?
17	CHAIR TOLEDO: I think it's the river.
18	But Tamina, can you also
19	VICE CHAIR ANDERSEN: Could you go just a little
20	closer, please?
21	CHAIR TOLEDO: put on the Latino CVAP so we
22	can the heat map to see if there's any population we
23	missed?
24	VICE CHAIR ANDERSEN: Yeah. Okay. The only area
25	MS. RAMOS ALON: That's the river.



1 VICE CHAIR ANDERSEN: Okay. Thank you. It is the 2 river.

3	The only area I would think is I don't know if
4	that would help at all, but at least would be I
5	believe it's around Greenfield, this little bit the
6	next town south, if any of that population would help.
7	It doesn't have a whole lot of population, but in the
8	little city, it sort of does. Oh, it's fourteen people.
9	Oh. So it's just a thought for later. Thank you.
10	CHAIR TOLEDO: Okay. So it would need refinement.
11	Okay. So it looks like we're comfortable with this
12	district. And we're going to take a look at the State
13	Senate maps and the congressional maps and see if we can
14	address these keep these communities whole in those
15	maps, where we have more ability to do so, because these
16	are districts that aren't quite so big.
17	So let's keep moving north. Okay. So we're
18	entering Merced-Stanislaus.
19	MS. RAMOS ALON: Okay. Well, that would be back to
20	Kennedy. We're just going to switch chairs again. One
21	second, please.
22	CHAIR TOLEDO: Thank you for thank you for the
23	help, Tamina.
24	MS. WILSON: Hello.
25	CHAIR TOLEDO: And welcome back, Kennedy. All



	108
1	right. So let's see. So we've talked about Merced-
2	Fresno.
3	MS. WILSON: Okay.
4	CHAIR TOLEDO: And we've given direction on that.
5	Can we go to the next district in the Central
6	Valley?
7	MS. WILSON: Yes. Next district would be Stanislas.
8	And again, from last time, we were tinkering with the
9	border, and previously, Stanislas was split into three.
10	We cut that down to two. This keeps Modesto down to
11	Turlock and the west side of it together, and then,
12	Hughson up to and then Salida, Del Rio, Riverbank,
13	Oakdale, up to Knights Ferry, and Valley Home are pushed
14	out of this district.
15	And that's just a general overview that I don't know
16	if I was supposed to give, but that's what is in this
17	district here.
18	CHAIR TOLEDO: I appreciate the overview. And our
19	break is going to be in two minutes, but in the meantime,
20	I would like Commissioners to think about these are areas
21	where we've received significant public input around,
22	especially the Modesto area, and so as we break for 15
23	minutes, if you can come back with your thoughts and
24	specific direction in this area.
25	It's not a VRA area, so we have a little bit more

1	discretion, but it is important that we get this area
2	right for the public and the communities that are in this
3	community.
4	So we'll be back in 15 minutes, and we'll be looking
5	at the Stanislas District. Thank you. So 4:30.
6	(Whereupon, a recess was held from 4:14 p.m.
7	until 4:30 p.m.)
8	CHAIR TOLEDO: Welcome back to the California
9	Citizens Redistricting Commission. We are continuing on
10	our visualizations for the Central Valley. We are now
11	focused on the Stanislas region, with a particular focus
12	on the Modesto area.
13	So any general direction here from the Commission?
14	What I do look and what stands out a little bit
15	here is that the deviation is the deviation numbers
16	stand out.
17	Commissioner Fernandez, and then we'll go to
18	Commissioner Turner, and then Fornaciari.
19	COMMISSIONER FERNANDEZ: Thank you, Chair.
20	On the Central Valley, it's hard for me to discuss
21	this piece until we get that whole ECA portion done,
22	because it could impact what this looks like. Remember,
23	we talked about that? About maybe looking at that? So
24	that was kind of what my focus was more on, the Sierras.
25	CHAIR TOLEDO: Thank you. Okay.



1	And then, Commissioner Turner?
2	COMMISSIONER TURNER: And that may be a good idea
3	thank you, Chair because we've received a lot of
4	testimony about this area, particularly as it relates to
5	Modesto, so I'd be willing to look at ECA first because I
6	think it's absolutely going to have a ripple impact if we
7	really start to consider making some of the changes that
8	would perhaps include moving Tracy into Stanislas area,
9	in with Modesto and some of that area, so it would be
10	some of that type of architectural change.
11	CHAIR TOLEDO: Thank you.
12	Commissioner Fornaciari?
13	COMMISSIONER FORNACIARI: So I think we've gotten
14	pretty good feedback from Stanislas on this particular
15	district for Assembly. The negative feedback we've
16	gotten is really focused on the congressional district
17	going up into the hills. I'm pretty comfortable with
18	this, but we do, I think, need to go back and revisit
19	that ECA district and get that finalized before we can
20	continue north, because that's certainly going to impact,
21	I mean, the areas that
22	CHAIR TOLEDO: Sure.
23	COMMISSIONER FORNACIARI: we have to work here in
24	the valley are still in the finalizing far north in the
25	Sacramento area, but the ECA is going to definitely



	111
1	impact that.
2	CHAIR TOLEDO: Okay. So I'm hearing what seems to
3	be a consensus on moving on to the ECA.
4	Akutagawa, then Fernandez.
5	COMMISSIONER AKUTAGAWA: Yeah. Can we just see
6	the just the larger area? I'm just trying to get a
7	context for this, too.
8	CHAIR TOLEDO: Absolutely. Can we get this zoom
9	out?
10	And then, Commissioner Fernandez.
11	COMMISSIONER FERNANDEZ: And I apologize. It's not
12	actually called the ECA on this one. I was looking for
13	the name of it. Is it the CALA-INYO? Yeah. Is that the
14	one?
15	UNIDENTIFIED SPEAKER: Hold on.
16	COMMISSIONER FERNANDEZ: Yeah. It's ECA in the
17	other maps. Yes. It's the CALA-INYO.
18	UNIDENTIFIED SPEAKER: Okay.
19	MS. MAC DONALD: Hello. Apologies. Kennedy just
20	got booted out of the internet, and we reconnecting.
21	CHAIR TOLEDO: Thank you.
22	MS. MAC DONALD: So just one moment, please.
23	CHAIR TOLEDO: We'll be going to that region. It's
24	in more of the Sierra region, the mountainous areas.
25	So while we're waiting, just some discussion in



1	terms of the general direction. We really do need
2	general direction, or rather, specific direction on how
3	to move and how to deal with this area.
4	Commissioner Fernandez?
5	COMMISSIONER FERNANDEZ: Yes. Thank you, Chair.
6	And so how I was looking, I was looking at the terrain,
7	so if at some point, we can also look at the terrain.
8	And I was thinking more of this, if fellow Commissioners
9	are in agreement, the CALA-INYO would be more of a
10	mountainous, Sierra-type district, and my recommendation
11	was to move from south to north, so from Inyo going up.
12	So that was going to be my focus.
13	CHAIR TOLEDO: So if we're thinking about a anchor,
14	what would be your anchor?
15	COMMISSIONER FERNANDEZ: So my anchor would probably
16	be Inyo, in part, and then, if we're building a mountain-
17	type district, some of the counties would be divided
18	because some of them have the mountains, like Tulare, and
19	Fresno, and Madera, most of Mariposa is mountain, so some
20	of these counties will be split based on those ranges.
21	CHAIR TOLEDO: Okay. So we have the terrain layer
22	here.
23	And so what I'm hearing from you, Commissioner
24	Fernandez, is that we would get we would have Inyo
25	County in this district, Mono County, and go up as much

1	as we can? Is that what you're suggesting, or can you
2	please clarify?
3	COMMISSIONER FERNANDEZ: So what I was suggesting,
4	because if we go up that way, we're going to go into
5	Oregon, I think, or Washington, to try to get that
6	population, so we're actually going to have to go into
7	you see Tulare's got the mountains and Fresno, Madera,
8	Mariposa, I was that would be my suggestion, but of
9	course, I would definitely welcome other opinions.
10	CHAIR TOLEDO: So now that we have Kennedy back on,
11	can we look at the district as it is right now? It's
12	difficult with the terrain layer. Can you show us what
13	the district looks like now? So the district
14	MS. WILSON: So I can tell you that oh, sorry
15	CHAIR TOLEDO: It's all right.
16	MS. WILSON: I could just go over the counties.
17	We have Inyo, Mono, Alpine, and then, we do not have
18	Amador. It's cut between Amador and Calaveras.
19	Calaveras is a part of it, Tuolumne, Mariposa, and then,
20	parts of Madera right up there's Chowchilla, Fairmead,
21	Madera, Parkwood that it kind of cuts off of, and then,
22	we have this northeastern part of Fresno and Clovis, as
23	well, and Fresno.
24	CHAIR TOLEDO: So Commissioner Fernandez, your
25	direction would be?

ecribers www.escribers.net | 800-257-0885

	114
1	COMMISSIONER FERNANDEZ: We would wait. Hold on.
2	CHAIR TOLEDO: Because I do see the mountainous
3	areas are already in this district.
4	COMMISSIONER FERNANDEZ: Some
5	MS. WILSON: The one not in this district that she
6	mentioned
7	COMMISSIONER FERNANDEZ: Was Tulare, huh?
8	MS. WILSON: is Tulare. However, there's not
9	very much population, because that's all, again, this is
10	where the Sequoia National Park, Sequoia Forests are, so
11	that there's not very many people.
12	COMMISSIONER FERNANDEZ: Right. But like, I I'm
13	sorry. I need to see the boundaries again. It just
14	isn't as clear. I have my other map at home,
15	unfortunately, that has all of my notes. But I think,
16	right now, I think some of the borders that we have, like
17	in Fresno, Madera, Mariposa, may need to be moved
18	CHAIR TOLEDO: Okay.
19	COMMISSIONER FERNANDEZ: towards the mountains.
20	That's what I mean, in terms of refinements.
21	CHAIR TOLEDO: Thank you.
22	Commissioner Sinay?
23	COMMISSIONER SINAY: No, I'm good. Sorry.
24	CHAIR TOLEDO: Okay. Commissioner Kennedy?
25	COMMISSIONER KENNEDY: Thank you, Chair. The



1	testimony that's been most helpful and persuasive to me
2	is the testimony from various persons that has said,
3	essentially, divide along the crest. On the eastern side
4	of the crest, go fairly far north, and yeah, eventually,
5	you're going to hit a road that a major road that
6	crosses the mountains to be able to pick up population.
7	So no, we're not going to go all the way to the Oregon
8	border, we're going to go far enough to hit a major road
9	to cross the mountains and pick up the population.
10	So and then, everything to the west of the crest is
11	separate from that. Just as far as ease of
12	transportation, as well as, I think, a different set of
13	concerns, generally, so. Thank you.
14	CHAIR TOLEDO: Thank you.
15	Commissioner Turner?
16	COMMISSIONER TURNER: Absolutely. I'd love to see
17	that visualized, and see what that does. Exactly what
18	Commissioner Kennedy just described, based on the desire
19	to separate the mountainous communities from kind of
20	flatlands, and so if we could and I would perhaps
21	leave the southern border alone. Inyo, Tulare, we're
22	already worked that through, but starting at the
23	crestline, where that divides in Fresno, and cut up,
24	straight up from there.
25	CHAIR TOLEDO: Thank you.



1 COMMISSIONER TURNER: Well, not straight, but follow 2 the terrain. 3 CHAIR TOLEDO: All right. So we have direction from 4 Commissioner Kennedy. 5 Kennedy, if you can start looking at that? In the meantime, we'll take input from Commissioner 6 7 Fornaciari and Commissioner Andersen. 8 MS. WILSON: I'm not too sure --9 COMMISSIONER AKUTAGAWA: I'm also in the queue. 10 CHAIR TOLEDO: Oh, and then Commissioner Akutagawa 11 as well. Sorry about that. 12 Kennedy, you were saying? 13 MS. WILSON: I'm not too sure about what the 14 direction was. 15 CHAIR TOLEDO: Okay. So let's get Commissioner 16 Kennedy to give the direction, and --MS. WILSON: And if I may make another point? 17 18 CHAIR TOLEDO: Okay. Absolutely. 19 MS. WILSON: Is just that we have this district 20 built here, so before making it what it needs to be, I 21 have to add these portions to that district, and then 22 continue shifting things around. So it would have to 23 start with moving these counties into another district, 24 and then maybe moving some out to get to what he was 25 saying. Just so that you understood the process of --



1	CHAIR TOLEDO: Yes. And so I do understand that
2	you'll need to shift population first and then in
3	order to be able to go back.
4	Commissioner Kennedy, do you want to give the
5	direction?
6	COMMISSIONER KENNEDY: I'll make a recommendation.
7	CHAIR TOLEDO: How about you make a recommendation
8	and then we'll see if we all agree? We'll make the
9	recommendation and then we'll get comments from the
10	Commissioners.
11	COMMISSIONER KENNEDY: Right. My recommendation is
12	that we start with Inyo County, Mono County, Alpine
13	County, we continue going north to the east of the crest,
14	until we hit, kind of, the Tahoe region, which connects
15	west towards population, and that is where we drop down
16	to get the population that we need to fill that out as a
17	district. We're not going to go past I'd say we're
18	not going to go past Plumas in any case. There's no need
19	to.
20	And then things to the west of the crest, that would
21	essentially be a separate district or joined with Valley
22	districts.
23	CHAIR TOLEDO: Which would be which would be
24	difficult, because many of those are VRA Districts,
25	right? So but possibly, there might be a separate



	118
1	district
2	COMMISSIONER KENNEDY: Yeah. Yeah.
3	CHAIR TOLEDO: Okay.
4	COMMISSIONER KENNEDY: Thank you.
5	CHAIR TOLEDO: And I think let's go to Commissioner
6	Akutagawa, Fornaciari, Andersen, Fernandez, and
7	specifically, any comments on this suggestion.
8	COMMISSIONER AKUTAGAWA: Yeah. So I want to just
9	say that I think what I'm hearing Commission Kennedy say,
10	reading through some of the COI testimonies, there's kind
11	of mixed results, but at the very least, there seems to
12	be this kind of east-west divide from the crest of the
13	Sierras, and that those to the east would prefer to be
14	with more of the eastern sides, and then, those to the
15	west and the foothills would rather be with the Valley
16	floor, is just some of the general themes that just
17	based on what I just quickly skimmed through again,
18	there's new ones coming in.
19	And so I think there's not going to be a whole lot
20	of population. I think that's the question where,
21	perhaps it's more general direction to give to I don't
22	know if it's Kennedy again. I apologize. I'm not sure
23	who's doing the mapping right now, but general direction
24	to say, if possible, use the crest going east and add to
25	this district going further north.



1	I know that there's some people that are not happy
2	about going too far north because of the distance, but in
3	more sparsely populated areas, these might be the best
4	ways possible to keep some communities of interest, even
5	if they're further apart. Thank you.
6	COMMISSIONER TURNER: Thank you.
7	Commissioner Fornaciari?
8	COMMISSIONER FORNACIARI: So if I can kind of
9	paraphrase, it looks like what we're going is putting
10	33,387 people up into what is currently ECA, all on the
11	east side of the ridge of the Sierras, and then CALA-
12	INYO, which is the foothills, or the west side of the
13	peak, down to the foothills, and down to the Valley, is
14	going to be a little negative, and we can probably put
15	Amador to the south and come out about right.
16	CHAIR TOLEDO: Okay.
17	COMMISSIONER FORNACIARI: Okay? So I mean, I guess
18	this seems like a reasonable approach to me. Just want
19	to make sure I understood it.
20	CHAIR TOLEDO: And thank you for providing the
21	clarification.
22	Commissioner Andersen?
23	VICE CHAIR ANDERSEN: Okay. Well, thank you,
24	Commissioner Fornaciari, for saying that. It is a very
25	small group.

1	In terms of where the first road is that goes over
2	the hill, it's actually 120 at Tuolumne, up the back side
3	of into Yosemite. And that is kind of what they were
4	talking about, because it's Mono, and they basically
5	share the back side of Yosemite.
6	Anyway, if we do this, though, what I'd like to
7	I'd almost like to start, yes, we know we want Inyo, but
8	if we start at the north and kind of work that out, I
9	think it's going to work out for a lot of things. The
10	issue here is, is CALA-INYO, there's the Mono's part
11	of the Fresno, there's the Mount Yoruba part of Madera,
12	and there's a little tiny bit of (indiscernible) and
13	Mariposa, and then, you're already in the foothills. So
14	unless you want to try to add that stuff to STANIS-SSAC,
15	to create another district there, you've lost the
16	mountainous area.
17	Because remember, these are areas that they are
18	saying, we're completely different than the Central
19	Valley. Our farming is different, it's the Gold Country,
20	that sort of thing. And to create another district here,
21	I don't believe Amador have I don't have the number
22	right in front of me, but it doesn't have enough to
23	completely change that. So I understand where we're sort
24	of going from. I'd almost rather start at the north, and
25	work it out through the Assembly to (indiscernible)



1 follow, and come on down the side.

2	CHAIR TOLEDO: Um-hum. Commissioner Fernandez?
3	COMMISSIONER FERNANDEZ: Yeah. This was very
4	different than what I was looking I was looking more
5	at the entire not east-west, just all of it, in terms
6	of the mountainous areas. But if this is the way you
7	want to go, I guess we can go that way. It just
8	doesn't I don't know. I think I'm getting tired now.
9	CHAIR TOLEDO: Thank you, Commissioner Fernandez.
10	Commissioner Yee?
11	COMMISSIONER YEE: Yeah. We keep talking about the
12	crest, and the east side of the mountains, and the west
13	side of the mountains. Is that the county lines there?
14	I don't know, and I don't remember my geography lesson
15	well enough. I mean, the eastern parts of thank
16	you Tuolumne, Mariposa, and Madera, so forth, they're
17	mountainous, but on the west side of the mountains, which
18	we had some testimony the other day that that was fine.
19	It's the crest. So is that the crest? I mean, it kind
20	of looks like it right now, looking at this, more or
21	less, in which case, I like Commissioner Fornaciari's
22	proposal.
23	CHAIR TOLEDO: Commissioner Turner?
24	COMMISSIONER TURNER: Yeah. I put my hand up just
25	to be in the queue in case I wanted to say something

www.escribers.net | 800-257-0885

e

cribers

1	different, but I actually like the way this is, and
2	perhaps, to start adding in population across the crest
3	to see where it is and how far it needs to go.
4	CHAIR TOLEDO: Commissioner Fornaciari, is that your
5	direction, or was that your recommendation, rather?
6	COMMISSIONER FORNACIARI: Well, technically, this is
7	Commissioner Kennedy's direction, and I just paraphrased
8	it.
9	CHAIR TOLEDO: Well, it's the Commissioner's
10	direction?
11	COMMISSIONER FORNACIARI: So here's the challenge,
12	Commissioner Fernandez, is we have a pocket of population
13	in Fresno, and a pocket of population there in the bottom
14	of Madera County that has no place to go, right? I mean,
15	unless we can figure out a different place to put them.
16	They have to go somewhere. And there's very little folks
17	in the foothills, so I mean, for me, this is kind of a
18	compromise, where we get the east side of the hills going
19	north in the direction they want to go. I know the folks
20	in the foothills aren't well, some of them are, some
21	of them aren't. We've heard some testimony where the
22	folks in the foothills like to come down to the Valley,
23	but I mean, unless we can think of another way to deal
24	with that population in Fresno and Madera County, I'm not
25	sure there's another answer.

1	CHAIR TOLEDO: Yeah. Commissioner Fernandez, can
2	you respond?
3	COMMISSIONER FERNANDEZ: I'm not necessarily
4	responding to any of that, I just feel that we're being
5	inconsistent in terms of, we're going to go along the
6	crest, and then once we get to El Dorado, Placer,
7	whatever, it doesn't matter. Right? We're going to take
8	the whole county. So I was trying to be consistent in
9	terms of defining a mountain area, so that's I was
10	just trying to be consistent. That's kind of analytical
11	way of thinking, but if this is the way the majority want
12	to go, we'll go along for the ride.
13	CHAIR TOLEDO: So let's since Commissioner
14	Kennedy made the initial recommendation, I'd like to hear
15	his thoughts on that, and then come back to the queue.
16	COMMISSIONER KENNEDY: Thank you, Chair. The idea
17	has never been necessarily to stick with entire counties.
18	I mean, colleagues will recall that I've been saying for
19	a long time that Placer County is, in many ways, two
20	counties. You have a mountain area, which is, I think,
21	Supervisorial District 5, essentially, and you have
22	Sacramento suburbs.
23	And yes, I understand that eastern Placer County has
24	a relationship with western Placer County, but it also,
25	to me, makes sense to, once you get to Alpine, to go



1	ahead and extend that area that we're talking about up
2	through Truckee, and then look at compensating for
3	population on the other side of the ridge.
4	You have one area along the Nevada border,
5	essentially from what is that Floriston, northeast
6	of Truckee, all the way down the Nevada border, and then
7	we have another district on the western side of the ridge
8	going all the way down, and keeping as many of the
9	foothill communities as possible together on that side of
10	the ridge, but I'm not proposing that we necessarily
11	maintain counties or necessarily split them. We need to
12	do what we need to do to make this work. Thank you.
13	CHAIR TOLEDO: Commissioner Fornaciari, was that
14	your vision as well?
15	COMMISSIONER FORNACIARI: Well, I took a quick look
16	yesterday. I'm kind of questioning my capability in
17	QGIS
18	CHAIR TOLEDO: Me, too.
19	COMMISSIONER FORNACIARI: since I was so far off
20	in the CVAP on San Benito, but my quick, kind of, look,
21	if we just took the mountainous regions of all these
22	counties, we would literally go to the Oregon border to
23	get enough population to make this work.
24	CHAIR TOLEDO: Okay.
25	COMMISSIONER FORNACIARI: And then, that, I mean,



1	then the outcome would be a complete revision of the rest
2	of our map.
3	CHAIR TOLEDO: Okay. So let's go to the queue and
4	see if there's other thoughts in the queue and then come
5	back. Oh, Commissioner Kennedy wants to clarify.
6	COMMISSIONER KENNEDY: Thank you, Chair. Again, I'm
7	not advocating going any farther north than that existing
8	northern line of ECA, just northeast of Truckee. If we
9	get that far and we don't have enough population yet,
10	we'd take a left turn, and head towards the population.
11	CHAIR TOLEDO: Okay. I think I understand the
12	recommendation from Commissioner Kennedy. It's slightly
13	different than the recommendation from Commissioner
14	Fornaciari, and we'll figure out which direction to move
15	in.
16	Commissioner Akutagawa, and Commissioner Andersen.
17	COMMISSIONER AKUTAGAWA: Yeah. I'll offer some,
18	hopefully, some additional clarification.
19	So is it possible to look at can you show the, I
20	guess, the highway lines along this eastern corridor?
21	Because some of the COI testimony that I have read
22	through previously, and just skimming again through
23	what's come in more recently, and refreshing my memory
24	about this, the main corridor is the, I believe it's the
25	395.

1	And there's one COI testimony that I want to point
2	out. It notes that the only passes that are accessible
3	for crossing the Central Sierras for much of the year is
4	US 50 and I-80, which, I believe, is up in that area
5	where Commissioner Kennedy is talking about making that
6	kind of left turn. This particular COI testimony also
7	mentions that in, specifically, the eastern ridge of the
8	Sierra Nevadas in Nevada County, Placer County, and El
9	Dorado Counties including the Lake Tahoe Basin and
10	Truckee, could be part of this particular district, and I
11	think that may also alleviate some of the concern that
12	Commissioner Fornaciari is talking about.
13	And what it does do is, it enables not only those
14	who share a particular type of interest, in terms of
15	recreation and mountain, and frankly, I mean, it's not
16	well-populated because people very specifically want a
17	certain type of lifestyle experience living in some of
18	these communities. And also, it's not too different than
19	those who are asking for a specifically coastal district
20	in various parts of the state, so I'd like to just offer
21	that as direction to look at.
22	And as, I think, Commissioner Kennedy had noted,
23	looking to see, at least, if we can go to the eastern
24	ridge of, in this case, it would be Amador, Calaveras, El
25	Dorado, Placer, and Nevada Counties, and then seeing how

1	much more we need to go to pick up population, trying to
2	keep in mind as close to possible the kind of COIs that
3	would share similar interests with parts of, at least the
4	northern part of this Central Sierra area.
5	CHAIR TOLEDO: Thank you.
6	COMMISSIONER AKUTAGAWA: Thank you.
7	CHAIR TOLEDO: And I think that's in alignment with
8	Commissioner Kennedy's recommendation. There is, also,
9	the concern about the Fresno population that needs a
10	home, and so there is some populations in the south that
11	would need a home, and we'd have to make sure that it
12	gets covered.
13	Commissioner Andersen?
14	VICE CHAIR ANDERSEN: Yes. (Indiscernible)
15	people
16	CHAIR TOLEDO: Are you in support of this idea, or a
17	slightly different, or what's your thoughts?
18	VICE CHAIR ANDERSEN: Well, there are two different
19	things going on here. We're talking about, essentially,
20	a COI interest which is based on highways. The eastern
21	ridge, up 395, down through Tahoe and El Dorado.
22	But what most of the people in the area are their
23	issue is, it's the mountains. It's the fire districts
24	they share. It's the water districts that they all are
25	concerned with. It's recreational use of mountains as



1	opposed to, let's just say, logging use of mountains.
2	And that is throughout the area.
3	Now, Mono and Inyo definitely have other issues, but
4	they also know they have no people. And so they've
5	thrown out several different ideas of combinations they
6	can be in together, which is in the mountain area.
7	And we did hear, absolutely, several people say,
8	let's just go up the ridge, but again, this is 33,000
9	people. If you just go straight up the ridge, I mean,
10	you're El Dorado has 200,000, and I can't remember
11	what Placer has. I mean, you'd have to take those
12	counties and stuff. You can kind of get there, but it's
13	a backwards way of getting there.
14	When I think we I think we're kind of sort of
15	stuck with Fresno, because this portion of Fresno,
16	because I don't see how we can get away from it and
17	connect it to anywhere. But let's not then make
18	separate it out twice, I believe, because you're this
19	whole area needs mountain people who can look after those
20	particular issues. And remember, the fire went rip-
21	roaring through Amador and El Dorado
22	CHAIR TOLEDO: So if you have any specific direction
23	on that? We're all in agreement with what you're saying.
24	VICE CHAIR ANDERSEN: Well, we're saying two
25	different things, so that's why I wanted



CHAIR TOLEDO: Oh, okay.

2	VICE CHAIR ANDERSEN: to make sure. Now, if we
3	are in agreement, then I think we have to kind of go with
4	what Commissioner Fornaciari said. It's not I don't
5	like it, but then, what do we do with Fresno and Madera?
6	I think we kind of, sort of, have to do that, almost.
7	CHAIR TOLEDO: So let's check in with Commissioner
8	Fornaciari and see where he is at this point.
9	COMMISSIONER FORNACIARI: Yeah. So a couple things.
10	I mean, if we simply made this if we simply move the
11	red up into ECA and Amador to CALA-INYO, we'd be about a
12	wash in population, and that is going to also, in a lot
13	of ways, define what we do further north, and what we're
14	able to do in Sacramento. So I just wanted to lay that
15	out there. I guess that's all I have at this point.
16	CHAIR TOLEDO: Do you have a recommendation, in
17	terms of a path forward?
18	COMMISSIONER FORNACIARI: Well, I think we could
19	I mean, I think we can make this, if this is the general
20	consensus of the Commission, I think we can make this
21	move. I just, recognizing that it's going to impact what
22	happens up north, and I'm not sure what that looks like,
23	because we just have to play that out.
24	CHAIR TOLEDO: Commissioner Turner?
25	COMMISSIONER TURNER: For the portion of CALA-


1	INYO, it's not a VRA area. For the portion of Fresno
2	that was left can we zoom in is there a possibility
3	that we because it looked like that other side went
4	almost all the way into Fresno. Okay. So that's, then,
5	Clovis? Where's the line?
6	CHAIR TOLEDO: Yeah, it's Clovis. Clovis, Fort
7	Washington.
8	COMMISSIONER TURNER: Okay. What I was trying to
9	see if we took Fresno and moved it, but it goes further
10	than what I'd want to okay. That's the pocket.
11	CHAIR TOLEDO: And it would impact the CVAPs in the
12	neighboring VRA districts.
13	Commissioner Fornaciari? Okay. You're not the
14	queue anymore?
15	Commissioner Kennedy.
16	COMMISSIONER KENNEDY: So at least to try to move
17	things forward at this point, if we can zoom the map back
18	out, what I would be looking at is, we extend Inyo, Mono,
19	Alpine, and then, kind of along the crest, or as close to
20	the crest as we can, to take in that little portion of
21	ECA that is right under where it says ECA, that we not go
22	any farther north than that. What is the population in
23	that? We look at how far west we might have to go in
24	Placer, and then, Amador, El Dorado, or most of El
25	Dorado, most of Placer would go into would replace



1	we'd basically be doing a switch, with those areas
2	replacing Inyo, Mono, Alpine, and the Lake Tahoe area.
3	CHAIR TOLEDO: Okay. That sounds like we have a
4	consensus to move forward with this exploration, so I'd
5	like to explore this, Kennedy. If you could take that
6	recommendation and highlight those areas?
7	MS. WILSON: So I just went forward to doing that,
8	and I'm not sure if everyone was able to see the
9	deviations while that was up there, but CALA-INYO, this
10	portion of Fresno, it's at a negative 2.78, so it's still
11	in acceptable ranges. Obviously, I'm not sure if it's
12	where you want it to be, but it's not creating a bubble
13	or anything. It's in the range that it should be, and
14	then this is at a 4.45.
15	So getting rid of all of that will definitely be
16	a it'll be a lot of what's making up the population
17	already, and maybe a better way I mean, I don't know.
18	We can do whatever you want, but I think that we would
19	end up expanding pretty far as it is, and maybe taking
20	some out first, if you want to lower it to around zero,
21	but it's still in the deviation, and I think taking all
22	of that out, it's going to be a lot that you have to take
23	out. It'd be (indiscernible)
24	CHAIR TOLEDO: And maybe we don't have it all out.
25	And so do you have any concrete direction on this,



	132
1	Commissioner Kennedy?
2	COMMISSIONER KENNEDY: I think Commissioner Andersen
3	has
4	CHAIR TOLEDO: Okay.
5	COMMISSIONER KENNEDY: or she can correct me if
6	I'm wrong. If Amador and Calaveras want to be together,
7	and I think I just saw the population of Amador, it seems
8	like moving Amador from ECA to CALA-INYO might be a
9	reasonable measure.
10	CHAIR TOLEDO: So with that, I'm going to ask
11	Commissioner Andersen to take over for a couple minutes
12	while I take a break, and move this forward. It would be
13	great to get to a consensus on where to move this
14	district forward, and I think we're getting there. I
15	think it's coming along.
16	Commissioner Andersen?
17	VICE CHAIR ANDERSEN: Okay. I'm sorry. Am I
18	speaking as this or as taking over as chair?
19	CHAIR TOLEDO: You are.
20	COMMISSIONER FERNANDEZ: As chair.
21	VICE CHAIR ANDERSEN: Okay. Right. So well, okay.
22	I will speak on this. Basically, yes, Amador is 36,000,
23	and I believe you said Alpine, Mono, and Inyo are about
24	33,000, so you'd switch those out. But you still also
25	have Sacramento in here. Folsom and parts of Sacramento,



	133
1	I think Arcade, are now up with Lake Tahoe for population
2	here, which I am not sure anyone was considering here.
3	But let's hear from other Commissioners, please.
4	Oh, sorry.
5	COMMISSIONER FERNANDEZ: You're the chair,
6	Commissioner Andersen.
7	VICE CHAIR ANDERSEN: Yes. I'm sorry about that.
8	Commissioner Sinay, please. Oh, no. She's passing
9	right now.
10	Commissioner Fornaciari?
11	COMMISSIONER FORNACIARI: Yeah. I was just going to
12	say this swap would even it out, but yeah, I mean, that's
13	kind of the thing. The population driving this whole
14	thing is all really in Sacramento County. A little bit
15	in this, what's this, next to Cameron Park, it's El
16	Dorado Hills, I think? Is that right, Alicia? The pink
17	thing? So the population center that is anchoring that
18	whole district is in Sacramento. So is that the outcome
19	that we were looking for with this change? I guess
20	that's the question I want to lay out to the Commission.
21	VICE CHAIR ANDERSEN: Yeah. On that one, is this
22	let's get some head shakes. Is this yes, this is what
23	we're thinking, or no, this is not what we're thinking?
24	Okay. I can see some yeses and not let's see. I'm
25	seeing okay.

	1 JA
1	Let's go with, who is a yes on this? One, two,
2	three. I'm seeing three hands; is that correct?
3	So how many on the nos? Ah. I'm getting four
4	fingers from Alicia. Sorry, from Commissioner Fernandez.
5	COMMISSIONER FERNANDEZ: I have four votes.
6	VICE CHAIR ANDERSEN: Oh. Four votes from
7	Commissioner Fernandez. So how many on the no on this?
8	One
9	MR. BECKER: Chair, maybe one option is to see if
10	the line drawers can explore this, and you can come back
11	with whether they work or not. I don't know if that
12	would help move things along.
13	VICE CHAIR ANDERSEN: Thank you for that, Chief
14	Counsel.
15	Kennedy, have we explored this before?
16	MS. WILSON: I'm not entirely sure of the direction,
17	what you would like to explore.
18	As far as these being pushed out this way, that also
19	comes from keeping Elk Grove and Sacramento and that kind
20	of thing, was pushing population north and pushing it to
21	the west, and so that is how these cities or CDPs in
22	Sacramento County were pushed out west, and that's
23	because before, it was a little too much farther in, so
24	we started to push the line out, and that was a part of
25	the direction that we had last time.



1	And I also wasn't sure if that Amador direction was
2	something that I was supposed to implement or not. The
3	changes are up here. Deviation goes from negative 2.78
4	to a 4.63 positive, and ECA is at a negative .96.
5	VICE CHAIR ANDERSEN: Okay.
6	MR. BECKER: Chair, I think you have some hands as
7	well.
8	VICE CHAIR ANDERSEN: Oh. Thank you very much.
9	Commissioner Fernandez?
10	COMMISSIONER FERNANDEZ: Obviously, I'm not
11	supportive of this zero percent.
12	And because what I started out as a concept of a
13	mountains, I don't know if any of you have been to
14	Sacramento, but we have no mountains. There are no
15	mountains in Sacramento, and now, we are pushing part of
16	Sacramento into this mountainous so Amador-Calaveras,
17	they would be more appropriate to be with that other
18	with the mountainous districts, and potentially, if
19	Kennedy can zoom out, some of the counties further north.
20	But then again, now you've got this huge district
21	for an Assembly. I realize for Senate and congressional,
22	we're going to have huge, but and when I say huge, I'm
23	talking about miles. I remember comments from reading
24	some input about individuals upset that they had to drive
25	30 miles, and we're talking about probably 400-plus miles

1	here from one end to the other. Again, very few actually
2	ever visit their assembly people, but still.
3	So anyway, that's and even Tuolumne. Tuolumne
4	could theoretically go into this mountainous again,
5	not highly populated, but I am opposed to having
6	communities that are not mountainous in this district.
7	And the whole purpose of the district, I believe, is what
8	we agreed to, would be a mountainous-type, which have
9	similar communities of interest with the forest
10	management, and water, and ecological issues.
11	So again, I would not want to have the Sacramento
12	area in there, and then go further north. But also, as I
13	mentioned, some of those counties, Amador, Calaveras,
14	Tuolumne, maybe Mariposa, they may be more appropriate to
15	be in that district. Thanks.
16	VICE CHAIR ANDERSEN: Thank you.
17	Commissioner Akutagawa?
18	COMMISSIONER AKUTAGAWA: Yeah. I am
19	uncomfortable I know I said do that left turn,
20	affirming what Commissioner Kennedy had suggested, but I
21	am uncomfortable with including the more suburban areas
22	of Sacramento. I agree with what Commissioner Fernandez
23	just said.
24	I also want to note, it looks like, from the
25	visualization, or what we're seeing currently right now,



1	that some of the crestline of the Sierras is not
2	included, and that the cuts are all at the county lines,
3	and I'm wondering how much of a difference I don't
4	think it'll make that much of a difference. I went back
5	to the October 27th and November 2nd visualizations for
6	this area, and what I saw was that it did include Amador,
7	Calaveras, Tuolumne, Mariposa, and the Yosemite part of
8	Madera.
9	And so in the case, I believe it was Mariposa and
10	Madera, at the very least, and it looks like part of
11	Calaveras and part of Tuolumne, it was cut. The county
12	was cut, and it got that ECA district to just about under
13	2 percent, minus 2 percent, roughly, deviation, and that
14	included the counties all the way up to Nevada.
15	I think we can also I believe we can go up even
16	into Sierra to make sure that Truckee is also included
17	with that Lake Tahoe area, and then that might get us the
18	kind of population. In the visualization that we saw, I
19	believe, also, El Dorado and Placer was also cut so that
20	the more suburban areas, and therefore, the more, I
21	guess, bedroom communities of Sacramento were not
22	included in this district.
23	And so perhaps it's either going back to a previous
24	visualization and starting there and doing the tweaks,
25	that might make it easier. I'm happy to give that as a

1	general direction to Kennedy to start from, and looking
2	at just ensuring that we're including the mountainous
3	regions, the crestlines going east.
4	VICE CHAIR ANDERSEN: So okay. To summarize that,
5	basically, you're saying, go Inyo, Mono, Alpine, just the
6	crest essentially, the crest of El Dorado, crest of
7	Placer, up to Tahoe?
8	COMMISSIONER AKUTAGAWA: No, I'm also saying let's
9	include Inyo, Mono, the crestlines, like let's say, from
10	Yosemite going east, and so we'll split Madera, split
11	Mariposa from the crestline, split actually, I may be
12	wrong. I think Yosemite is in Tuolumne. My apologies.
13	So split Tuolumne, split
14	VICE CHAIR ANDERSEN: Tuolumne, that essentially is
15	the crestline. The county line is the crestline around
16	Tuolumne. And then, it's yeah you would basically
17	kind of continue a little bit up through Alpine kind of
18	in that direction, so
19	COMMISSIONER AKUTAGAWA: Where is the 395 on this?
20	MS. WILSON: 395 follows in it starts at the
21	corner between Alpine and Mono. Let me zoom in a bit
22	closer. So I'm circling where it kind of comes in from
23	Nevada, and then goes through Mono, kind of coming to the
24	county line, and it goes here, not so much in the middle
25	of these counties, but more towards the ridgeline, I'm



1	assuming is what that geography is.
2	COMMISSIONER AKUTAGAWA: Oh, okay. So actually, it
3	looks like we may already be following the 395.
4	MS. WILSON: Yeah. The 395
5	VICE CHAIR ANDERSEN: Yes, we are. Yes, we are.
6	COMMISSIONER AKUTAGAWA: Okay.
7	VICE CHAIR ANDERSEN: Okay. Thank you, Commissioner
8	Akutagawa.
9	Commissioner Kennedy, do you want to sort of clean
10	this up a little bit? Because we basically fifteen
11	minutes, and then we're going to public comment.
12	COMMISSIONER KENNEDY: Yeah. I think we're getting
13	confused here. All we've done so far is essentially
14	switch Inyo, Mono, and Alpine for Amador. So we did have
15	Calaveras to Fresno, plus Alpine, Mono, and Inyo, and
16	we're just moving Inyo, Mono, and Alpine into the ECA,
17	and Amador from ECA to CALA-INYO.
18	The issue of Sacramento suburbs going out to Tahoe,
19	that was always there. That's not something that we just
20	created. That's been there. And I don't see that
21	necessarily as all that unnatural, given what I've heard
22	about people from Sacramento going out to Lake Tahoe.
23	If we want to try to find a way to trim that closer
24	to the Nevada border, I'm okay with trying it, but it
25	seems like we are at least within acceptable bounds at



1	this point, and all we've done is exchanged Amador on the
2	one hand for Alpine, Mono, and Inyo on the other. And
3	people in Inyo and Mono realize that they're never going
4	to be the dominant force in this district, but I think
5	they will feel that they have more in common with people
6	in this district than they had in the district that
7	they're currently in. So that's where my thinking is on
8	this. Thank you.
9	VICE CHAIR ANDERSEN: Okay. Commissioner Sinay, and
10	then we'll just do a quick through this.
11	Commissioner Sinay?
12	Commissioner Fornaciari?
13	COMMISSIONER FORNACIARI: I mean, basically, are
14	people from Inyo, Mono, and Alpine County going to have a
15	representative in Fresno or in Sacramento? That's the
16	choice we're making right now. There's just not enough
17	people to make a district.
18	And kind of to Commissioner Akutagawa's point, the
19	main difference here between the 27th is those VRA
20	districts is driving everything we're doing now. And we
21	didn't have those VRA districts. And Fresno was totally
22	in a Valley district, as was the parts of Madera County
23	that are now not in a Valley district. So that's the big
24	change that is being driven by the VRA.
25	VICE CHAIR ANDERSEN: Thank you. And we did also

www.escribers.net | 800-257-0885

	141
1	make changes after we did the VRAs, up through which
2	has created that other district.
3	Commissioner Ahmad?
4	COMMISSIONER AHMAD: Thank you. What Commissioner
5	Kennedy said makes a lot of sense to me, based off of our
6	criteria, as well as COI testimony I've read. Thanks.
7	VICE CHAIR ANDERSEN: Thank you.
8	Commissioner Fernandez?
9	COMMISSIONER FERNANDEZ: Yes. And I realize what
10	Commissioner Kennedy said. I also remember what I said
11	when we adopted these draft maps, where this was one area
12	that I wanted to revisit because of the Sacramento
13	communities were in with the mountains, and then also the
14	vineyards. So I realize it's an easy swap. I'm still
15	not happy with it, just as I wasn't happy with it on
16	November 10th.
17	VICE CHAIR ANDERSEN: Okay.
18	COMMISSIONER FERNANDEZ: And I just feel we're
19	mixing very different communities at this point, and
20	VICE CHAIR ANDERSEN: Thank you.
21	COMMISSIONER FERNANDEZ: that's why I was
22	offering some of the other mountainous communities, or
23	counties.
24	VICE CHAIR ANDERSEN: Thank you, Commissioner
25	Fernandez.

Commissioner Turner?

2 COMMISSIONER TURNER: Thank you, Vice Chair. I just 3 wanted to understand the step two from Commissioner 4 Fernandez for the -- going back, remembering what you 5 were initially trying to accomplish.

I do see, and I'm in support of the current swap. 6 7 That seems just like a swap, but you are indicating there 8 are other areas up at the top. I mean, I'm wondering, is 9 that another discussion that we can have and what's prohibitive about this for that, if we can do that? 10 11 I know. Too much this for that. So I like the 12 swap. The swap is good for me, and I hear -- what I'm 13 hearing and reading in what you'd said, and maybe I just 14 would like you to reiterate, is that there are concerns 15 about mixing communities, and land use, and the people 16 that's there further up north, that you weren't 17 comfortable with before that may impact this or may not, 18 but I'm trying to understand the other part that you're 19 concerned about. 20 COMMISSIONER FERNANDEZ: The part I'm concerned 21 about right now? 22 COMMISSIONER TURNER: Well, so the --23 COMMISSIONER FERNANDEZ: Sorry. I guess --24 COMMISSIONER TURNER: -- Amador is a swap with those 25 other areas. But you just indicated that there are other



1	places in Sacramento further north that's mixed in with
2	the mountainous communities, and I wanted to have you
3	talk a little bit more about that to see how it's
4	impacted by Amador.
5	COMMISSIONER FERNANDEZ: I'd have to I'd have to
6	have Kennedy zoom in to
7	COMMISSIONER TURNER: Yeah.
8	COMMISSIONER FERNANDEZ: West Placer. Wait.
9	Where are we? Yeah.
10	COMMISSIONER ANDERSEN: Yeah. Okay. If you just
11	give it a just a very short on this, because I want to
12	wrap this up so we can move forward.
13	COMMISSIONER FERNANDEZ: Right. And we can discuss
14	it later, that's fine, after the public comment, if we
15	want to. What I'm saying is so November 10th, we did
16	what we did to try to get the drafts out there, which
17	is I completely understand that part of it.
18	But as you get Kennedy, could you move a little
19	bit just move it a little bit yeah move it the
20	other way. Sorry. It was going to be my down, your up.
21	I wasn't sure which way we were going with this.
22	But I would say, probably the borders of Sacramento
23	County, those are more of what you would call your
24	flatlanders, because somebody liked to give it that term.
25	And as we move up north, you have your Auburn, your



1	Newcastle, those communities are more with the mountains,
2	does that make sense?
3	But they're also it can be something where you're
4	swapping. We're going to have to go in and swap, but I'm
5	just saying, at this point, how it looks, I would
6	recommend moving the Folsom, Rancho, all of those areas
7	would go in, possible, with Roseville, and then the other
8	communities, which are more in the mountains, and that
9	includes, also, Placerville and Cameron Park.
10	Although they're somewhat attached, that's where you
11	start going up the grade. And then that's where you've
12	got Auburn, and Newcastle, those areas as well. Go up
13	the grade. So what I'm trying to keep together would be
14	those that are what you would call the Valley versus
15	those that actually start going into the mountains.
16	Does that answer your question, Commissioner Turner?
17	COMMISSIONER TURNER: So with the swap with Amador,
18	if that did not occur, what you would be saying is to
19	continue up north and grab more of El Dorado instead of
20	Amador?
21	COMMISSIONER FERNANDEZ: So what I'm saying was I
22	wasn't excited about the current map to begin with,
23	regardless of it being Amador or whatever, because I
24	still have the issue with the Valley communities being
25	lumped in with the mountainous areas, so regardless of

1Amador in or out. Does that make sense?2COMMISSIONER TURNER: Um-hum.3COMMISSIONER FERNANDEZ: It was just knowing that we4were going to have to come back and rework it.5COMMISSIONER TURNER: Okay.6COMMISSIONER FERNANDEZ: Right? So it's being7reworked a different way that I had envisioned.8COMMISSIONER TURNER: Ah. Okay.9COMMISSIONER FERNANDEZ: Yeah.10VICE CHAIR ANDERSEN: Yeah. Thank you. Thank you.11And I just want to just I'm going to do a quick12summary here. I believe we've sort of made a change that13is not it's an idea. It has a lot of areas that still14need to be worked out.15At this point, and I want to hear from other what16I would be suggesting is that we leave this, and17tomorrow, we actually start on, realizing we still have18this Fresno issue, but actually start sort of sorting out19things possibly from the north, and then we could lock20those in, and understand where we can and cannot make our21changes in the whole rest of the map, because we did do a22lot of changes in this area and said we're all going to23come back to it.24And so I don't believe there are enough people who25are really excited about this to lock this in, but I'm		
3COMMISSIONER FERNANDEZ: It was just knowing that we4were going to have to come back and rework it.5COMMISSIONER TURNER: Okay.6COMMISSIONER FERNANDEZ: Right? So it's being7reworked a different way that I had envisioned.8COMMISSIONER TURNER: Ah. Okay.9COMMISSIONER FERNANDEZ: Yeah.10VICE CHAIR ANDERSEN: Yeah. Thank you. Thank you.11And I just want to just I'm going to do a quick12summary here. I believe we've sort of made a change that13is not it's an idea. It has a lot of areas that still14need to be worked out.15At this point, and I want to hear from other what16I would be suggesting is that we leave this, and17tomorrow, we actually start on, realizing we still have18this Fresno issue, but actually start sort of sorting out19those in, and understand where we can and cannot make our21changes in the whole rest of the map, because we did do a22lot of changes in this area and said we're all going to23come back to it.24And so I don't believe there are enough people who	1	Amador in or out. Does that make sense?
<pre>4 were going to have to come back and rework it. 5 COMMISSIONER TURNER: Okay. 6 COMMISSIONER FERNANDEZ: Right? So it's being 7 reworked a different way that I had envisioned. 8 COMMISSIONER TURNER: Ah. Okay. 9 COMMISSIONER TURNER: Ah. Okay. 9 COMMISSIONER FERNANDEZ: Yeah. 10 VICE CHAIR ANDERSEN: Yeah. Thank you. Thank you. 11 And I just want to just I'm going to do a quick 12 summary here. I believe we've sort of made a change that 13 is not it's an idea. It has a lot of areas that still 14 need to be worked out. 15 At this point, and I want to hear from other what 16 I would be suggesting is that we leave this, and 17 tomorrow, we actually start on, realizing we still have 18 this Fresno issue, but actually start sort of sorting out 19 things possibly from the north, and then we could lock 20 those in, and understand where we can and cannot make our 21 changes in the whole rest of the map, because we did do a 22 lot of changes in this area and said we're all going to 23 come back to it. 24 And so I don't believe there are enough people who</pre>	2	COMMISSIONER TURNER: Um-hum.
 COMMISSIONER TURNER: Okay. COMMISSIONER FERNANDEZ: Right? So it's being reworked a different way that I had envisioned. COMMISSIONER TURNER: Ah. Okay. COMMISSIONER FERNANDEZ: Yeah. VICE CHAIR ANDERSEN: Yeah. Thank you. Thank you. And I just want to just I'm going to do a quick summary here. I believe we've sort of made a change that is not it's an idea. It has a lot of areas that still need to be worked out. At this point, and I want to hear from other what I would be suggesting is that we leave this, and tomorrow, we actually start on, realizing we still have this Fresno issue, but actually start sort of sorting out things possibly from the north, and then we could lock those in, and understand where we can and cannot make our changes in the whole rest of the map, because we did do a lot of changes in this area and said we're all going to come back to it. 	3	COMMISSIONER FERNANDEZ: It was just knowing that we
6 COMMISSIONER FERNANDEZ: Right? So it's being 7 reworked a different way that I had envisioned. 8 COMMISSIONER TURNER: Ah. Okay. 9 COMMISSIONER FERNANDEZ: Yeah. 10 VICE CHAIR ANDERSEN: Yeah. Thank you. Thank you. 11 And I just want to just I'm going to do a quick 12 summary here. I believe we've sort of made a change that 13 is not it's an idea. It has a lot of areas that still 14 need to be worked out. 15 At this point, and I want to hear from other what 16 I would be suggesting is that we leave this, and 17 tomorrow, we actually start on, realizing we still have 18 this Fresno issue, but actually start sort of sorting out 19 things possibly from the north, and then we could lock 20 those in, and understand where we can and cannot make our 21 changes in the whole rest of the map, because we did do a 22 lot of changes in this area and said we're all going to 23 come back to it. 24 And so I don't believe there are enough people who	4	were going to have to come back and rework it.
reworked a different way that I had envisioned. COMMISSIONER TURNER: Ah. Okay. COMMISSIONER FERNANDEZ: Yeah. VICE CHAIR ANDERSEN: Yeah. Thank you. Thank you. And I just want to just I'm going to do a quick summary here. I believe we've sort of made a change that is not it's an idea. It has a lot of areas that still need to be worked out. At this point, and I want to hear from other what I would be suggesting is that we leave this, and tomorrow, we actually start on, realizing we still have this Fresno issue, but actually start sort of sorting out things possibly from the north, and then we could lock those in, and understand where we can and cannot make our changes in the whole rest of the map, because we did do a lot of changes in this area and said we're all going to come back to it. And so I don't believe there are enough people who	5	COMMISSIONER TURNER: Okay.
 COMMISSIONER TURNER: Ah. Okay. COMMISSIONER FERNANDEZ: Yeah. VICE CHAIR ANDERSEN: Yeah. Thank you. Thank you. And I just want to just I'm going to do a quick summary here. I believe we've sort of made a change that is not it's an idea. It has a lot of areas that still need to be worked out. At this point, and I want to hear from other what I would be suggesting is that we leave this, and tomorrow, we actually start on, realizing we still have this Fresno issue, but actually start sort of sorting out those in, and understand where we can and cannot make our changes in the whole rest of the map, because we did do a lot of changes in this area and said we're all going to come back to it. And so I don't believe there are enough people who 	6	COMMISSIONER FERNANDEZ: Right? So it's being
 COMMISSIONER FERNANDEZ: Yeah. VICE CHAIR ANDERSEN: Yeah. Thank you. Thank you. And I just want to just I'm going to do a quick summary here. I believe we've sort of made a change that is not it's an idea. It has a lot of areas that still need to be worked out. At this point, and I want to hear from other what I would be suggesting is that we leave this, and tomorrow, we actually start on, realizing we still have this Fresno issue, but actually start sort of sorting out things possibly from the north, and then we could lock those in, and understand where we can and cannot make our changes in the whole rest of the map, because we did do a lot of changes in this area and said we're all going to come back to it. And so I don't believe there are enough people who 	7	reworked a different way that I had envisioned.
10 VICE CHAIR ANDERSEN: Yeah. Thank you. Thank you. 11 And I just want to just I'm going to do a quick 12 summary here. I believe we've sort of made a change that 13 is not it's an idea. It has a lot of areas that still 14 need to be worked out. 15 At this point, and I want to hear from other what 16 I would be suggesting is that we leave this, and 17 tomorrow, we actually start on, realizing we still have 18 this Fresno issue, but actually start sort of sorting out 19 things possibly from the north, and then we could lock 20 those in, and understand where we can and cannot make our 21 changes in the whole rest of the map, because we did do a 22 lot of changes in this area and said we're all going to 23 come back to it. 24 And so I don't believe there are enough people who	8	COMMISSIONER TURNER: Ah. Okay.
And I just want to just I'm going to do a quick summary here. I believe we've sort of made a change that is not it's an idea. It has a lot of areas that still need to be worked out. At this point, and I want to hear from other what I would be suggesting is that we leave this, and tomorrow, we actually start on, realizing we still have this Fresno issue, but actually start sort of sorting out things possibly from the north, and then we could lock those in, and understand where we can and cannot make our changes in the whole rest of the map, because we did do a lot of changes in this area and said we're all going to come back to it. And so I don't believe there are enough people who	9	COMMISSIONER FERNANDEZ: Yeah.
<pre>112 summary here. I believe we've sort of made a change that 113 is not it's an idea. It has a lot of areas that still 114 need to be worked out. 115 At this point, and I want to hear from other what 116 I would be suggesting is that we leave this, and 117 tomorrow, we actually start on, realizing we still have 118 this Fresno issue, but actually start sort of sorting out 119 things possibly from the north, and then we could lock 120 those in, and understand where we can and cannot make our 121 changes in the whole rest of the map, because we did do a 122 lot of changes in this area and said we're all going to 123 come back to it. 124 And so I don't believe there are enough people who</pre>	10	VICE CHAIR ANDERSEN: Yeah. Thank you. Thank you.
13 is not it's an idea. It has a lot of areas that still 14 need to be worked out. 15 At this point, and I want to hear from other what 16 I would be suggesting is that we leave this, and 17 tomorrow, we actually start on, realizing we still have 18 this Fresno issue, but actually start sort of sorting out 19 things possibly from the north, and then we could lock 20 those in, and understand where we can and cannot make our 21 changes in the whole rest of the map, because we did do a 22 lot of changes in this area and said we're all going to 23 come back to it. 24 And so I don't believe there are enough people who	11	And I just want to just I'm going to do a quick
14 need to be worked out. 15 At this point, and I want to hear from other what 16 I would be suggesting is that we leave this, and 17 tomorrow, we actually start on, realizing we still have 18 this Fresno issue, but actually start sort of sorting out 19 things possibly from the north, and then we could lock 20 those in, and understand where we can and cannot make our 21 changes in the whole rest of the map, because we did do a 22 lot of changes in this area and said we're all going to 23 come back to it. 24 And so I don't believe there are enough people who	12	summary here. I believe we've sort of made a change that
15At this point, and I want to hear from other what16I would be suggesting is that we leave this, and17tomorrow, we actually start on, realizing we still have18this Fresno issue, but actually start sort of sorting out19things possibly from the north, and then we could lock20those in, and understand where we can and cannot make our21changes in the whole rest of the map, because we did do a22lot of changes in this area and said we're all going to23come back to it.24And so I don't believe there are enough people who	13	is not it's an idea. It has a lot of areas that still
16 I would be suggesting is that we leave this, and 17 tomorrow, we actually start on, realizing we still have 18 this Fresno issue, but actually start sort of sorting out 19 things possibly from the north, and then we could lock 20 those in, and understand where we can and cannot make our 21 changes in the whole rest of the map, because we did do a 22 lot of changes in this area and said we're all going to 23 come back to it. 24 And so I don't believe there are enough people who	14	need to be worked out.
17 tomorrow, we actually start on, realizing we still have 18 this Fresno issue, but actually start sort of sorting out 19 things possibly from the north, and then we could lock 20 those in, and understand where we can and cannot make our 21 changes in the whole rest of the map, because we did do a 22 lot of changes in this area and said we're all going to 23 come back to it. 24 And so I don't believe there are enough people who	15	At this point, and I want to hear from other what
18 this Fresno issue, but actually start sort of sorting out 19 things possibly from the north, and then we could lock 20 those in, and understand where we can and cannot make our 21 changes in the whole rest of the map, because we did do a 22 lot of changes in this area and said we're all going to 23 come back to it. 24 And so I don't believe there are enough people who	16	I would be suggesting is that we leave this, and
19 things possibly from the north, and then we could lock 20 those in, and understand where we can and cannot make our 21 changes in the whole rest of the map, because we did do a 22 lot of changes in this area and said we're all going to 23 come back to it. 24 And so I don't believe there are enough people who	17	tomorrow, we actually start on, realizing we still have
20 those in, and understand where we can and cannot make our 21 changes in the whole rest of the map, because we did do a 22 lot of changes in this area and said we're all going to 23 come back to it. 24 And so I don't believe there are enough people who	18	this Fresno issue, but actually start sort of sorting out
21 changes in the whole rest of the map, because we did do a 22 lot of changes in this area and said we're all going to 23 come back to it. 24 And so I don't believe there are enough people who	19	things possibly from the north, and then we could lock
22 lot of changes in this area and said we're all going to 23 come back to it. 24 And so I don't believe there are enough people who	20	those in, and understand where we can and cannot make our
<pre>23 come back to it. 24 And so I don't believe there are enough people who</pre>	21	changes in the whole rest of the map, because we did do a
And so I don't believe there are enough people who	22	lot of changes in this area and said we're all going to
	23	come back to it.
25 are really excited about this to lock this in, but I'm	24	And so I don't believe there are enough people who
	25	are really excited about this to lock this in, but I'm

1	that's what I'm sort of proposing that's what we sort of
2	might do for this evening, but I want to hear from
3	Commissioner Akutagawa and Commissioner Kennedy.
4	COMMISSIONER AKUTAGAWA: Yeah. Thank you.
5	I do have a question, I think probably along the
6	lines of what Commissioner Fernandez was saying. I think
7	Commissioner Fornaciari had a good point. He said the
8	eastern the Sierras, these mountain communities, I
9	mean, part of why they've been really advocating for a
10	district that would just be the mountain communities is
11	that they feel like, ultimately, if they're paired with a
12	larger city, that's where their elected official comes
13	from, and regardless of whether they see them or not, the
14	general sense that I've received from their testimony has
15	been that they when an elected official is based in a
16	larger city, they just feel like they're completely
17	ignored, and that that person, said elected
18	representative, just focuses on the issues of the larger
19	cities.
20	So with that in mind, what I'm hearing from
21	Commissioner Fernandez is trying to limit it to the
22	mountain areas. Is it that bad that we would go further
23	up? I mean, I know I'm contradicting my earlier
24	statement about going up and then turning left, but
25	maybe, kind of along the lines of what Commissioner



1	Fornaciari was saying earlier about just going up to the
2	Oregon border, is that a bad thing? Is that something
3	that anybody or everybody would be uncomfortable with?
4	In doing so, would that then it would mean
5	restructuring the far north areas. I believe we're
6	already looking at some because of the Siskiyou and
7	trying to keep some of the tribal nations together, but
8	in doing so, would that enable us to put somewhat more
9	like communities together, versus putting what seems like
10	right now very suburban, urban communities with more
11	mountainous communities?
12	VICE CHAIR ANDERSEN: Thank you. I believe that is
13	an issue which we are discussing, but we can't have that
14	long discussion right now.
15	And so Commissioner Kennedy, I'm going to give
16	everyone, let's say, like, a minute or two here.
17	COMMISSIONER KENNEDY: Thank you, Chair. I'm
18	perfectly happy to take another look at metropolitan
19	Sacramento. I think we need to. I think that might
20	actually be the better starting point tomorrow, is let's
21	work out metropolitan Sacramento. It's a large
22	population center. We know there are diverse communities
23	in the area. We are trying to respect communities of
24	interest to the extent of our ability, while not
25	violating higher priorities. But I think that would be a



	140
1	good place to start, and I agree. We need to do some
2	work there. Thank you.
3	VICE CHAIR ANDERSEN: Thank you.
4	Commissioner Turner?
5	COMMISSIONER TURNER: Yeah. Thank you. I wanted to
6	say there is a lot of draw and a lot desirous of being in
7	a mountainous area that has very few people around, but
8	our first criteria is equal populations, so you have to
9	know that you're either going to have to deal with a
10	large district with lots of travel, or you're going to be
11	dominated by a closer, more populous area, and you may
12	not have representation.
13	It's going to come I don't know how you do it
14	differently. It's either going to be like communities
15	that will be large geography, or you're going to be
16	paired with a closer community that has more people in
17	it, and so we'll have to make a choice. It's one or the
18	other.
19	VICE CHAIR ANDERSEN: Thank you.
20	Commissioner Taylor?
21	COMMISSIONER TAYLOR: Yes. Sort of to piggyback on
22	what Commissioner Turner just said, we have to fall back
23	on our criteria. And I know I've been wanting to be
24	appreciative of criteria number 5, compactness, because I
25	believe that leads itself to accessibility.



1Communities of interest is criteria number 4, and so2I had to I might be leaning towards Commissioner3Kennedy's suggestion, in that this like community might4outweigh the compactness of what I would like, but I have5to recognize what the criteria is laying out for us.6VICE CHAIR ANDERSEN: Thank you.7I'm sorry. Commissioner Yee had his hand up. Am I8not seeing it?9COMMISSIONER YEE: I put it down. Thank you.10VICE CHAIR ANDERSEN: Oh, okay. All right. Well, I11think we have a lot of things to think about this12evening, and come back kind of with, maybe bright ideas,13bushy-tailed, bright ideas, and at this point, I believe14it's oh, Commissioner Akutagawa. Sorry. I thought15I'd seen (indiscernible).16COMMISSIONER AKUTAGAWA: Chair, could we just give17general direction to Kennedy, given the discussion, and18perhaps come back to us with maybe some options?19VICE CHAIR ANDERSEN: I'm sorry. For continuing20COMMISSIONER AKUTAGAWA: For this21VICE CHAIR ANDERSEN: (indiscernible)?22COMMISSIONER AKUTAGAWA: Yes.		
Kennedy's suggestion, in that this like community might outweigh the compactness of what I would like, but I have to recognize what the criteria is laying out for us. VICE CHAIR ANDERSEN: Thank you. I'm sorry. Commissioner Yee had his hand up. Am I not seeing it? COMMISSIONER YEE: I put it down. Thank you. VICE CHAIR ANDERSEN: Oh, okay. All right. Well, I think we have a lot of things to think about this evening, and come back kind of with, maybe bright ideas, bushy-tailed, bright ideas, and at this point, I believe it's oh, Commissioner Akutagawa. Sorry. I thought I'd seen (indiscernible). COMMISSIONER AKUTAGAWA: Chair, could we just give general direction to Kennedy, given the discussion, and perhaps come back to us with maybe some options? VICE CHAIR ANDERSEN: I'm sorry. For continuing COMMISSIONER AKUTAGAWA: For this VICE CHAIR ANDERSEN: (indiscernible)?	1	Communities of interest is criteria number 4, and so
 outweigh the compactness of what I would like, but I have to recognize what the criteria is laying out for us. VICE CHAIR ANDERSEN: Thank you. I'm sorry. Commissioner Yee had his hand up. Am I not seeing it? COMMISSIONER YEE: I put it down. Thank you. VICE CHAIR ANDERSEN: Oh, okay. All right. Well, I think we have a lot of things to think about this evening, and come back kind of with, maybe bright ideas, bushy-tailed, bright ideas, and at this point, I believe it's oh, Commissioner Akutagawa. Sorry. I thought I'd seen (indiscernible). COMMISSIONER AKUTAGAWA: Chair, could we just give general direction to Kennedy, given the discussion, and perhaps come back to us with maybe some options? VICE CHAIR ANDERSEN: I'm sorry. For continuing COMMISSIONER AKUTAGAWA: For this VICE CHAIR ANDERSEN: (indiscernible)? 	2	I had to I might be leaning towards Commissioner
 to recognize what the criteria is laying out for us. VICE CHAIR ANDERSEN: Thank you. I'm sorry. Commissioner Yee had his hand up. Am I not seeing it? COMMISSIONER YEE: I put it down. Thank you. VICE CHAIR ANDERSEN: Oh, okay. All right. Well, I think we have a lot of things to think about this evening, and come back kind of with, maybe bright ideas, bushy-tailed, bright ideas, and at this point, I believe it's oh, Commissioner Akutagawa. Sorry. I thought I'd seen (indiscernible). COMMISSIONER AKUTAGAWA: Chair, could we just give general direction to Kennedy, given the discussion, and perhaps come back to us with maybe some options? VICE CHAIR ANDERSEN: I'm sorry. For continuing COMMISSIONER AKUTAGAWA: For this VICE CHAIR ANDERSEN: (indiscernible)? 	3	Kennedy's suggestion, in that this like community might
 VICE CHAIR ANDERSEN: Thank you. I'm sorry. Commissioner Yee had his hand up. Am I not seeing it? COMMISSIONER YEE: I put it down. Thank you. VICE CHAIR ANDERSEN: Oh, okay. All right. Well, I think we have a lot of things to think about this evening, and come back kind of with, maybe bright ideas, bushy-tailed, bright ideas, and at this point, I believe it's oh, Commissioner Akutagawa. Sorry. I thought I'd seen (indiscernible). COMMISSIONER AKUTAGAWA: Chair, could we just give general direction to Kennedy, given the discussion, and perhaps come back to us with maybe some options? VICE CHAIR ANDERSEN: I'm sorry. For continuing COMMISSIONER AKUTAGAWA: For this VICE CHAIR ANDERSEN: (indiscernible)? 	4	outweigh the compactness of what I would like, but I have
7 I'm sorry. Commissioner Yee had his hand up. Am I 8 not seeing it? 9 COMMISSIONER YEE: I put it down. Thank you. 10 VICE CHAIR ANDERSEN: Oh, okay. All right. Well, I 11 think we have a lot of things to think about this 12 evening, and come back kind of with, maybe bright ideas, 13 bushy-tailed, bright ideas, and at this point, I believe 14 it's oh, Commissioner Akutagawa. Sorry. I thought 15 I'd seen (indiscernible). 16 COMMISSIONER AKUTAGAWA: Chair, could we just give 17 general direction to Kennedy, given the discussion, and 18 perhaps come back to us with maybe some options? 19 VICE CHAIR ANDERSEN: I'm sorry. For continuing 20 COMMISSIONER AKUTAGAWA: For this 21 VICE CHAIR ANDERSEN: (indiscernible)?	5	to recognize what the criteria is laying out for us.
<pre>8 not seeing it? 9 COMMISSIONER YEE: I put it down. Thank you. 10 VICE CHAIR ANDERSEN: Oh, okay. All right. Well, I 11 think we have a lot of things to think about this 12 evening, and come back kind of with, maybe bright ideas, 13 bushy-tailed, bright ideas, and at this point, I believe 14 it's oh, Commissioner Akutagawa. Sorry. I thought 15 I'd seen (indiscernible). 16 COMMISSIONER AKUTAGAWA: Chair, could we just give 17 general direction to Kennedy, given the discussion, and 18 perhaps come back to us with maybe some options? 19 VICE CHAIR ANDERSEN: I'm sorry. For continuing 20 COMMISSIONER AKUTAGAWA: For this 21 VICE CHAIR ANDERSEN: (indiscernible)?</pre>	6	VICE CHAIR ANDERSEN: Thank you.
 9 COMMISSIONER YEE: I put it down. Thank you. 10 VICE CHAIR ANDERSEN: Oh, okay. All right. Well, I 11 think we have a lot of things to think about this 12 evening, and come back kind of with, maybe bright ideas, 13 bushy-tailed, bright ideas, and at this point, I believe 14 it's oh, Commissioner Akutagawa. Sorry. I thought 15 I'd seen (indiscernible). 16 COMMISSIONER AKUTAGAWA: Chair, could we just give 17 general direction to Kennedy, given the discussion, and 18 perhaps come back to us with maybe some options? 19 VICE CHAIR ANDERSEN: I'm sorry. For continuing 20 COMMISSIONER AKUTAGAWA: For this 21 VICE CHAIR ANDERSEN: (indiscernible)? 	7	I'm sorry. Commissioner Yee had his hand up. Am I
 10 VICE CHAIR ANDERSEN: Oh, okay. All right. Well, I 11 think we have a lot of things to think about this 12 evening, and come back kind of with, maybe bright ideas, 13 bushy-tailed, bright ideas, and at this point, I believe 14 it's oh, Commissioner Akutagawa. Sorry. I thought 15 I'd seen (indiscernible). 16 COMMISSIONER AKUTAGAWA: Chair, could we just give 17 general direction to Kennedy, given the discussion, and 18 perhaps come back to us with maybe some options? 19 VICE CHAIR ANDERSEN: I'm sorry. For continuing 20 COMMISSIONER AKUTAGAWA: For this 21 VICE CHAIR ANDERSEN: (indiscernible)? 	8	not seeing it?
11 think we have a lot of things to think about this 12 evening, and come back kind of with, maybe bright ideas, 13 bushy-tailed, bright ideas, and at this point, I believe 14 it's oh, Commissioner Akutagawa. Sorry. I thought 15 I'd seen (indiscernible). 16 COMMISSIONER AKUTAGAWA: Chair, could we just give 17 general direction to Kennedy, given the discussion, and 18 perhaps come back to us with maybe some options? 19 VICE CHAIR ANDERSEN: I'm sorry. For continuing 20 COMMISSIONER AKUTAGAWA: For this 21 VICE CHAIR ANDERSEN: (indiscernible)?	9	COMMISSIONER YEE: I put it down. Thank you.
<pre>12 evening, and come back kind of with, maybe bright ideas, 13 bushy-tailed, bright ideas, and at this point, I believe 14 it's oh, Commissioner Akutagawa. Sorry. I thought 15 I'd seen (indiscernible). 16 COMMISSIONER AKUTAGAWA: Chair, could we just give 17 general direction to Kennedy, given the discussion, and 18 perhaps come back to us with maybe some options? 19 VICE CHAIR ANDERSEN: I'm sorry. For continuing 20 COMMISSIONER AKUTAGAWA: For this 21 VICE CHAIR ANDERSEN: (indiscernible)?</pre>	10	VICE CHAIR ANDERSEN: Oh, okay. All right. Well, I
bushy-tailed, bright ideas, and at this point, I believe it's oh, Commissioner Akutagawa. Sorry. I thought I'd seen (indiscernible). COMMISSIONER AKUTAGAWA: Chair, could we just give general direction to Kennedy, given the discussion, and perhaps come back to us with maybe some options? VICE CHAIR ANDERSEN: I'm sorry. For continuing COMMISSIONER AKUTAGAWA: For this VICE CHAIR ANDERSEN: (indiscernible)?	11	think we have a lot of things to think about this
<pre>14 it's oh, Commissioner Akutagawa. Sorry. I thought 15 I'd seen (indiscernible). 16 COMMISSIONER AKUTAGAWA: Chair, could we just give 17 general direction to Kennedy, given the discussion, and 18 perhaps come back to us with maybe some options? 19 VICE CHAIR ANDERSEN: I'm sorry. For continuing 20 COMMISSIONER AKUTAGAWA: For this 21 VICE CHAIR ANDERSEN: (indiscernible)?</pre>	12	evening, and come back kind of with, maybe bright ideas,
15 I'd seen (indiscernible). 16 COMMISSIONER AKUTAGAWA: Chair, could we just give 17 general direction to Kennedy, given the discussion, and 18 perhaps come back to us with maybe some options? 19 VICE CHAIR ANDERSEN: I'm sorry. For continuing 20 COMMISSIONER AKUTAGAWA: For this 21 VICE CHAIR ANDERSEN: (indiscernible)?	13	bushy-tailed, bright ideas, and at this point, I believe
16 COMMISSIONER AKUTAGAWA: Chair, could we just give 17 general direction to Kennedy, given the discussion, and 18 perhaps come back to us with maybe some options? 19 VICE CHAIR ANDERSEN: I'm sorry. For continuing 20 COMMISSIONER AKUTAGAWA: For this 21 VICE CHAIR ANDERSEN: (indiscernible)?	14	it's oh, Commissioner Akutagawa. Sorry. I thought
<pre>17 general direction to Kennedy, given the discussion, and 18 perhaps come back to us with maybe some options? 19 VICE CHAIR ANDERSEN: I'm sorry. For continuing 20 COMMISSIONER AKUTAGAWA: For this 21 VICE CHAIR ANDERSEN: (indiscernible)?</pre>	15	I'd seen (indiscernible).
<pre>18 perhaps come back to us with maybe some options? 19 VICE CHAIR ANDERSEN: I'm sorry. For continuing 20 COMMISSIONER AKUTAGAWA: For this 21 VICE CHAIR ANDERSEN: (indiscernible)?</pre>	16	COMMISSIONER AKUTAGAWA: Chair, could we just give
<pre>19 VICE CHAIR ANDERSEN: I'm sorry. For continuing 20 COMMISSIONER AKUTAGAWA: For this 21 VICE CHAIR ANDERSEN: (indiscernible)?</pre>	17	general direction to Kennedy, given the discussion, and
20 COMMISSIONER AKUTAGAWA: For this 21 VICE CHAIR ANDERSEN: (indiscernible)?	18	perhaps come back to us with maybe some options?
21 VICE CHAIR ANDERSEN: (indiscernible)?	19	VICE CHAIR ANDERSEN: I'm sorry. For continuing
	20	COMMISSIONER AKUTAGAWA: For this
22 COMMISSIONER AKUTAGAWA: Yes.	21	VICE CHAIR ANDERSEN: (indiscernible)?
	22	COMMISSIONER AKUTAGAWA: Yes.
23 VICE CHAIR ANDERSEN: For a mountainous area, or	23	VICE CHAIR ANDERSEN: For a mountainous area, or
24 COMMISSIONER AKUTAGAWA: Yes. Yes.	24	COMMISSIONER AKUTAGAWA: Yes. Yes.
25 VICE CHAIR ANDERSEN: Okay. But not including	25	VICE CHAIR ANDERSEN: Okay. But not including



1 anything in CALA-INYO?

2	COMMISSIONER AKUTAGAWA: Well, I mean, there's two
3	proposals, right? Keeping it completely mountainous and
4	how far up does that need to go, and then what would that
5	do, and then the other ones that we're discussing, trying
6	to, I guess taking in more of the, I guess, the suburban
7	Sacramento areas.
8	VICE CHAIR ANDERSEN: Okay. Sorry. I'm going to
9	jump to I'll be back with you in a minute,
10	Commissioner Ahmad.
11	Kennedy?
12	MS. MAC DONALD: Hello, this is Karin, actually,
13	Chair Andersen. Thank you so much.
14	VICE CHAIR ANDERSEN: Thank you.
15	MS. MAC DONALD: I just wanted to let you know, so
16	the idea, generally, was that if you give direction to
17	come back with something, that the mappers would have the
18	next day to work them out, so there is limited work that
19	can be done if you want to go back to Kennedy's area
20	tomorrow morning, but she can, of course, try to
21	implement some of the direction that you have already
22	given. So just wanted to let you know that.
23	And then, also, since you today was supposed to
24	be the Northern California day, and you did take some of
25	that time, quite some time, to work on Southern

1	California, continuing to work tomorrow on this is
2	probably actually keeping you on the schedule, but just
3	moving things around a little bit, but also
4	CHAIR TOLEDO: The schedule for tomorrow is the
5	schedule for tomorrow is to go back to LA.
6	MS. MAC DONALD: Right. That's what it was, but
7	today was supposed to all be Northern California, and I
8	just wanted to say that, if you would like for Jaime and
9	Sivan to come back tomorrow afternoon, perhaps, that's
10	totally possible. So just let us know what you decide to
11	do so we can schedule accordingly. Thank you.
12	VICE CHAIR ANDERSEN: Thank you. We might end up,
13	actually hitting LA and just doing it in reverse. Maybe
14	LA in the morning, and this one in the afternoon, but
15	we'll let you know.
16	Now Commissioner Ahmad, you had your hand up?
17	COMMISSIONER AHMAD: Yeah. I think I just want to
18	be careful on the task that we send our line drawers on,
19	considering that there are two kind of diverging points
20	on the table right now, and the impacts and the ripple
21	effect that would have on the neighboring districts.
22	I just, I'm thinking about if I were to go home and
23	map this, I would be a little confused as to where
24	changes could be made in neighboring districts that would
25	be acceptable to the Commission, and where it create more



	152
1	work for us, and we would all have to backtrack.
2	So I don't know if I'm comfortable sending them on a
3	specific mission at this point, given that the Commission
4	has not landed on a very clear direction at this point
5	regarding this area.
6	VICE CHAIR ANDERSEN: Thank you for that.
7	And Kennedy, do you also want to ask about talk
8	about that?
9	MS. WILSON: I'm sorry. I (indiscernible) my hand.
10	VICE CHAIR ANDERSEN: That's all right.
11	Commissioner Yee?
12	COMMISSIONER YEE: I just wanted to mention the idea
13	of going all the way north to the Oregon border doesn't
14	really help because there's just not population there,
15	and there's not a ridgeline there, either, so. I mean, I
16	would love for that to work, but I don't think that's an
17	option.
18	VICE CHAIR ANDERSEN: Yeah. Oh, Commissioner
19	Fornaciari? I don't see it.
20	COMMISSIONER FORNACIARI: I think there is I
21	think there is a way to do that that's reasonable, within
22	kind of the design of the districts as we have them now,
23	but we can explore that on Friday, I guess.
24	VICE CHAIR ANDERSEN: When we come back to this.
25	Great. Okay.

1	With that, what I would like, actually, Kennedy to
2	do, which I think might help, is if you could just give
3	us, even just examples, even snapshots or something, of
4	what we have done in this area, because I think some of
5	these, we might go, oh, yeah, you did that in this case,
6	like the 27th, or the 2nd, or the 7th, if that's an easy
7	thing to show us.
8	But otherwise, I agree that I think it's a little
9	confusing in terms of something for you to go back with,
10	or how do you feel? Did you get direction?
11	MS. WILSON: I have yeah I have the 27th, the
12	7th, and the November 7th, November 2nd November
13	2nd and 10/27, I have those loaded in my map currently.
14	VICE CHAIR ANDERSEN: Okay. Great. So then we
15	might have a look at that. I don't know if that's if
16	you might be able to think, do those help us in what
17	we're talking about, or not for tomorrow. And you also
18	have some assignments in let's see. You don't
19	MS. WILSON: In the yes. In the
20	VICE CHAIR ANDERSEN: You do.
21	MS. WILSON: I do, in the Fresno area, which I
22	was playing around with, and did find that if I don't
23	know how the Commission would feel about it, but I could
24	show it tomorrow, of moving West Park in here and
25	bringing this up to 51 and this staying at 53.



1VICE CHAIR ANDERSEN: Okay. Great. All right.2Thank you. I think we'll I think we'll be doing that.3At this point let's see.4Kristian, could we go ahead we're going to go5ahead to public comment, and could you go ahead and read6the instructions, please?7MR. MANOFF: Sure thing, Chair.8FUBLIC COMMENT MODERATOR: Sure, Chair.9VICE CHAIR ANDERSEN: Yes, Katy?10FUBLIC COMMENT MODERATOR: Here I am.11VICE CHAIR ANDERSEN: Great. Thank you.12FUBLIC COMMENT MODERATOR: You're welcome.13In order to maximize transparency and public14participation in our process, the Commissioners will be15taking public comment by phone. To call in, dial the16telephone number provided on the livestream feed. It is17877-853-5247.18When prompted to enter the meeting ID number19provided on the livestream feed, it is 88465429407 for20this meeting. When prompted to enter a participant ID,21simply press the pound key. Once you have dialed in, you22will be placed in a queue. To indicate you wish to23comment, please press star 9. This will raise your hand24for the moderator.25When it is your turn to speak, you will hear a		154
3At this point let's see.4Kristian, could we go ahead we're going to go5ahead to public comment, and could you go ahead and read6the instructions, please?7MR. MANOFF: Sure thing, Chair.8PUBLIC COMMENT MODERATOR: Sure, Chair.9VICE CHAIR ANDERSEN: Yes, Katy?10PUBLIC COMMENT MODERATOR: Here I am.11VICE CHAIR ANDERSEN: Great. Thank you.12PUBLIC COMMENT MODERATOR: You're welcome.13In order to maximize transparency and public14participation in our process, the Commissioners will be15taking public comment by phone. To call in, dial the16telephone number provided on the livestream feed. It is17877-853-5247.18When prompted to enter the meeting ID number19provided on the livestream feed, it is 88465429407 for20this meeting. When prompted to enter a participant ID,21simply press the pound key. Once you have dialed in, you22will be placed in a queue. To indicate you wish to23comment, please press star 9. This will raise your hand24for the moderator.	1	VICE CHAIR ANDERSEN: Okay. Great. All right.
 Kristian, could we go ahead we're going to go ahead to public comment, and could you go ahead and read the instructions, please? MR. MANOFF: Sure thing, Chair. PUBLIC COMMENT MODERATOR: Sure, Chair. VICE CHAIR ANDERSEN: Yes, Katy? PUBLIC COMMENT MODERATOR: Here I am. VICE CHAIR ANDERSEN: Great. Thank you. PUBLIC COMMENT MODERATOR: You're welcome. In order to maximize transparency and public participation in our process, the Commissioners will be taking public comment by phone. To call in, dial the telephone number provided on the livestream feed. It is 877-853-5247. When prompted to enter the meeting ID number provided on the livestream feed, it is 88465429407 for this meeting. When prompted to enter a participant ID, simply press the pound key. Once you have dialed in, you will be placed in a queue. To indicate you wish to comment, please press star 9. This will raise your hand for the moderator. 	2	Thank you. I think we'll I think we'll be doing that.
<pre>5 ahead to public comment, and could you go ahead and read 6 the instructions, please? 7 MR. MANOFF: Sure thing, Chair. 8 PUBLIC COMMENT MODERATOR: Sure, Chair. 9 VICE CHAIR ANDERSEN: Yes, Katy? 10 PUBLIC COMMENT MODERATOR: Here I am. 11 VICE CHAIR ANDERSEN: Great. Thank you. 12 PUBLIC COMMENT MODERATOR: You're welcome. 13 In order to maximize transparency and public 14 participation in our process, the Commissioners will be 15 taking public comment by phone. To call in, dial the 16 telephone number provided on the livestream feed. It is 17 877-853-5247. 18 When prompted to enter the meeting ID number 19 provided on the livestream feed, it is 88465429407 for 20 this meeting. When prompted to enter a participant ID, 21 simply press the pound key. Once you have dialed in, you 22 will be placed in a queue. To indicate you wish to 23 comment, please press star 9. This will raise your hand 24 for the moderator.</pre>	3	At this point let's see.
 the instructions, please? MR. MANOFF: Sure thing, Chair. FUBLIC COMMENT MODERATOR: Sure, Chair. VICE CHAIR ANDERSEN: Yes, Katy? FUBLIC COMMENT MODERATOR: Here I am. VICE CHAIR ANDERSEN: Great. Thank you. FUBLIC COMMENT MODERATOR: You're welcome. In order to maximize transparency and public participation in our process, the Commissioners will be taking public comment by phone. To call in, dial the telephone number provided on the livestream feed. It is 877-853-5247. When prompted to enter the meeting ID number provided on the livestream feed, it is 88465429407 for this meeting. When prompted to enter a participant ID, simply press the pound key. Once you have dialed in, you will be placed in a queue. To indicate you wish to comment, please press star 9. This will raise your hand for the moderator. 	4	Kristian, could we go ahead we're going to go
 MR. MANOFF: Sure thing, Chair. PUBLIC COMMENT MODERATOR: Sure, Chair. VICE CHAIR ANDERSEN: Yes, Katy? PUBLIC COMMENT MODERATOR: Here I am. VICE CHAIR ANDERSEN: Great. Thank you. PUBLIC COMMENT MODERATOR: You're welcome. In order to maximize transparency and public participation in our process, the Commissioners will be taking public comment by phone. To call in, dial the telephone number provided on the livestream feed. It is 877-853-5247. When prompted to enter the meeting ID number provided on the livestream feed, it is 88465429407 for this meeting. When prompted to enter a participant ID, simply press the pound key. Once you have dialed in, you will be placed in a queue. To indicate you wish to comment, please press star 9. This will raise your hand for the moderator. 	5	ahead to public comment, and could you go ahead and read
 PUBLIC COMMENT MODERATOR: Sure, Chair. VICE CHAIR ANDERSEN: Yes, Katy? PUBLIC COMMENT MODERATOR: Here I am. VICE CHAIR ANDERSEN: Great. Thank you. PUBLIC COMMENT MODERATOR: You're welcome. In order to maximize transparency and public participation in our process, the Commissioners will be taking public comment by phone. To call in, dial the telephone number provided on the livestream feed. It is 877-853-5247. When prompted to enter the meeting ID number provided on the livestream feed, it is 88465429407 for this meeting. When prompted to enter a participant ID, simply press the pound key. Once you have dialed in, you will be placed in a queue. To indicate you wish to comment, please press star 9. This will raise your hand for the moderator. 	6	the instructions, please?
 9 VICE CHAIR ANDERSEN: Yes, Katy? 10 PUBLIC COMMENT MODERATOR: Here I am. 11 VICE CHAIR ANDERSEN: Great. Thank you. 12 PUBLIC COMMENT MODERATOR: You're welcome. 13 In order to maximize transparency and public 14 participation in our process, the Commissioners will be 15 taking public comment by phone. To call in, dial the 16 telephone number provided on the livestream feed. It is 17 877-853-5247. 18 When prompted to enter the meeting ID number 19 provided on the livestream feed, it is 88465429407 for 20 this meeting. When prompted to enter a participant ID, 21 simply press the pound key. Once you have dialed in, you 22 will be placed in a queue. To indicate you wish to 23 comment, please press star 9. This will raise your hand 24 for the moderator. 	7	MR. MANOFF: Sure thing, Chair.
10FUBLIC COMMENT MODERATOR: Here I am.11VICE CHAIR ANDERSEN: Great. Thank you.12FUBLIC COMMENT MODERATOR: You're welcome.13In order to maximize transparency and public14participation in our process, the Commissioners will be15taking public comment by phone. To call in, dial the16telephone number provided on the livestream feed. It is17877-853-5247.18When prompted to enter the meeting ID number19provided on the livestream feed, it is 88465429407 for20this meeting. When prompted to enter a participant ID,21simply press the pound key. Once you have dialed in, you22will be placed in a queue. To indicate you wish to23comment, please press star 9. This will raise your hand24for the moderator.	8	PUBLIC COMMENT MODERATOR: Sure, Chair.
 11 VICE CHAIR ANDERSEN: Great. Thank you. 12 PUBLIC COMMENT MODERATOR: You're welcome. 13 In order to maximize transparency and public 14 participation in our process, the Commissioners will be 15 taking public comment by phone. To call in, dial the 16 telephone number provided on the livestream feed. It is 17 877-853-5247. 18 When prompted to enter the meeting ID number 19 provided on the livestream feed, it is 88465429407 for 20 this meeting. When prompted to enter a participant ID, 21 simply press the pound key. Once you have dialed in, you 22 will be placed in a queue. To indicate you wish to 23 comment, please press star 9. This will raise your hand 24 for the moderator. 	9	VICE CHAIR ANDERSEN: Yes, Katy?
12PUBLIC COMMENT MODERATOR: You're welcome.13In order to maximize transparency and public14participation in our process, the Commissioners will be15taking public comment by phone. To call in, dial the16telephone number provided on the livestream feed. It is17877-853-5247.18When prompted to enter the meeting ID number19provided on the livestream feed, it is 88465429407 for20this meeting. When prompted to enter a participant ID,21simply press the pound key. Once you have dialed in, you22will be placed in a queue. To indicate you wish to23comment, please press star 9. This will raise your hand24for the moderator.	10	PUBLIC COMMENT MODERATOR: Here I am.
In order to maximize transparency and public participation in our process, the Commissioners will be taking public comment by phone. To call in, dial the telephone number provided on the livestream feed. It is 877-853-5247. When prompted to enter the meeting ID number provided on the livestream feed, it is 88465429407 for this meeting. When prompted to enter a participant ID, simply press the pound key. Once you have dialed in, you will be placed in a queue. To indicate you wish to comment, please press star 9. This will raise your hand for the moderator.	11	VICE CHAIR ANDERSEN: Great. Thank you.
<pre>14 participation in our process, the Commissioners will be 15 taking public comment by phone. To call in, dial the 16 telephone number provided on the livestream feed. It is 17 877-853-5247. 18 When prompted to enter the meeting ID number 19 provided on the livestream feed, it is 88465429407 for 20 this meeting. When prompted to enter a participant ID, 21 simply press the pound key. Once you have dialed in, you 22 will be placed in a queue. To indicate you wish to 23 comment, please press star 9. This will raise your hand 24 for the moderator.</pre>	12	PUBLIC COMMENT MODERATOR: You're welcome.
15 taking public comment by phone. To call in, dial the 16 telephone number provided on the livestream feed. It is 17 877-853-5247. 18 When prompted to enter the meeting ID number 19 provided on the livestream feed, it is 88465429407 for 20 this meeting. When prompted to enter a participant ID, 21 simply press the pound key. Once you have dialed in, you 22 will be placed in a queue. To indicate you wish to 23 comment, please press star 9. This will raise your hand 24 for the moderator.	13	In order to maximize transparency and public
16 telephone number provided on the livestream feed. It is 17 877-853-5247. 18 When prompted to enter the meeting ID number 19 provided on the livestream feed, it is 88465429407 for 20 this meeting. When prompted to enter a participant ID, 21 simply press the pound key. Once you have dialed in, you 22 will be placed in a queue. To indicate you wish to 23 comment, please press star 9. This will raise your hand 24 for the moderator.	14	participation in our process, the Commissioners will be
 17 877-853-5247. 18 When prompted to enter the meeting ID number 19 provided on the livestream feed, it is 88465429407 for 20 this meeting. When prompted to enter a participant ID, 21 simply press the pound key. Once you have dialed in, you 22 will be placed in a queue. To indicate you wish to 23 comment, please press star 9. This will raise your hand 24 for the moderator. 	15	taking public comment by phone. To call in, dial the
18 When prompted to enter the meeting ID number 19 provided on the livestream feed, it is 88465429407 for 20 this meeting. When prompted to enter a participant ID, 21 simply press the pound key. Once you have dialed in, you 22 will be placed in a queue. To indicate you wish to 23 comment, please press star 9. This will raise your hand 24 for the moderator.	16	telephone number provided on the livestream feed. It is
19 provided on the livestream feed, it is 88465429407 for 20 this meeting. When prompted to enter a participant ID, 21 simply press the pound key. Once you have dialed in, you 22 will be placed in a queue. To indicate you wish to 23 comment, please press star 9. This will raise your hand 24 for the moderator.	17	877-853-5247.
this meeting. When prompted to enter a participant ID, simply press the pound key. Once you have dialed in, you will be placed in a queue. To indicate you wish to comment, please press star 9. This will raise your hand for the moderator.	18	When prompted to enter the meeting ID number
<pre>21 simply press the pound key. Once you have dialed in, you 22 will be placed in a queue. To indicate you wish to 23 comment, please press star 9. This will raise your hand 24 for the moderator.</pre>	19	provided on the livestream feed, it is 88465429407 for
<pre>22 will be placed in a queue. To indicate you wish to 23 comment, please press star 9. This will raise your hand 24 for the moderator.</pre>	20	this meeting. When prompted to enter a participant ID,
<pre>23 comment, please press star 9. This will raise your hand 24 for the moderator.</pre>	21	simply press the pound key. Once you have dialed in, you
24 for the moderator.	22	will be placed in a queue. To indicate you wish to
	23	comment, please press star 9. This will raise your hand
25 When it is your turn to speak, you will hear a	24	for the moderator.
	25	When it is your turn to speak, you will hear a

1	message that says, the host would like you to talk, and
2	to press star 6 to speak. If you would like to give your
3	name, please state and spell it for the record. You are
4	not required to provide your name to give public comment.
5	Please make sure to mute your computer or livestream
6	audio to prevent any feedback or distortion during your
7	call. Once you are waiting in the queue, be alert for
8	when it is your turn to speak, and again, please turn
9	down the livestream volume.
10	There will be a two-minute public comment period,
11	with warnings at thirty seconds at fifteen seconds
12	remaining.
13	And we'll be starting out this evening with caller
14	0203. And up next after that will be caller 2232.
15	Caller 0203, if you will please follow the prompts
16	to unmute by pressing star six. The floor is yours.
17	MS. VALENCIA: Hi. Good evening. My name is Maria
18	Stella Valencia (ph.). I am a Santa Ana resident and a
19	community organizer with Orange County Congregation
20	Community Organization. OCCCO works with congregations
21	and community leaders across the county on the issues of
22	housing, immigration, and education.
23	I'm very concerned about yesterday's discussion
24	about Orange County and breaking up communities of
25	interest. I would like to highlight the importance in



1	minimizing the cuts within the City of Fullerton. It is
2	important to keep communities of interest intact,
3	specifically, with South Fullerton and West Anaheim.
4	Some of the similarities between these two communities
5	are that there is a dense population of Latinx, low
6	income, immigrant, mixed status communities.
7	A lot of the struggle that they share is that
8	they're rent-burdened. You know, they do tend to work a
9	lot of low-income jobs, and this is an opportunity for
10	the Commission, at the Assembly level, to create a VRA
11	district with these two communities, and also being able
12	to create another VRA district with with centering in
13	the City of Santa Ana. Again, the same community of
14	interest that they have and keeping in mind that these
15	are communities that are rent-burdened.
16	And there are numerous maps that have been submitted
17	by the community that have shown the
18	MR. MANOFF: Thirty seconds.
19	MS. VALENCIA: Commission that they can comply
20	with federal Voting Rights Act in Los Angeles and Orange
21	County and keeping communities of interest whole. So
22	please use these as road maps to achieve this balance.
23	Don't break up our communities unnecessarily.
24	MR. MANOFF: Fifteen.
25	MS. VALENCIA: Thank you so much for your time and

www.escribers.net | 800-257-0885

1 attention. 2 PUBLIC COMMENT MODERATOR: Thank you so much. All right. Now we will have caller 2232. And then 3 4 up next after that will be caller 4109. 5 Caller 2232, if you'll please follow the prompts to unmute by pressing star 6. The floor is yours. 6 7 MS. ASATO: Okay. Can you hear me? PUBLIC COMMENT MODERATOR: We sure can. 8 9 MS. ASATO: Awesome. My name is Kayla Asato. I am 10 with Orange County Environmental Justice, and I kind of 11 want to mention the exact same community that was 12 mentioned in the previous call. 13 Communities of interest in Orange County for Orange 14 County Environmental Justice are environmentally justice-15 impacted communities, like there are in Santa Ana, like 16 there are in Anaheim and Fullerton. And a lot of times, 17 these incomes are low income. They're Latinx. They're 18 rent-burdened. They are impacted by police brutality. 19 They want a lot of things, and we need to keep them 20 together. 21 So there are VRA districts centered around Santa Ana 22 at every level, including Assembly, and we are very 2.3 thankful for that. We also wanted to note that the 24 Commission has the opportunity to create, at the Assembly 25 level, create a VRA district in Santa Ana, and an

157



adjacent Latinx influenced-district centered around South
 Fullerton and West Anaheim.

3	The current district layout is mildly okay. I think
4	there could be a few tweaks to it. The areas of West
5	Anaheim that are being centered are very thankful
6	like, we're very thankful for that, but we think that we
7	could alter lines just a little bit. So thank you very
8	much. Just wanted to point that out, and keep our
9	communities together, alter the
10	MR. MANOFF: Thirty seconds.
11	MS. ASATO: things a little bit for to
12	maximize the community interest. And thank you very
13	much. Have a great rest of your night.
14	PUBLIC COMMENT MODERATOR: Thank you so much.
15	And right now, we will have caller 4109. And up
16	next after that will be caller 5056.
17	Caller 4109, if you'll please follow the prompts to
18	unmute. The floor is yours.
19	UNIDENTIFIED FEMALE SPEAKER: Hi. This is Margaret
20	(ph.) (indiscernible), and I'm a little bit frustrated,
21	because I spent a lot of time and effort into figuring
22	out some suggestion, which I know that you've been
23	deluged with public input, but please, please, look at my
24	PDF that I sent in. It's in the airtable under ID number
25	29343.

www.escribers.net | 800-257-0885

cribers

<pre>2 with the mountains. I was I've just be 3 figuring out congressional districts, but 3</pre>	I was able to
3 figuring out congressional districts, but 3	
	you look on
4 figure to and you'll see it on if	2
5 page 3 of the PDF that I sent in, it I	was able to
6 create two mountain districts, and these as	re
7 congressional districts, and so certainly,	you could
8 figure out Assembly districts that would we	ork much better
9 for communities of interest, but I was able	e to draw a
10 congressional district with zero deviation	that included
11 Mono, and Inyo, and Alpine, part of El Dora	ado County, all
12 of Placer, and all of Nevada County, and the	hen, also, the
13 City most of the City of Folsom, and Sad	cramento to
14 make a Congressional District, and then I	was able to
15 make a separate mountain district that inc.	luded the rest
16 of El Dorado, all the other mountainous, re	ural
17 MR. MANOFF: Thirty seconds.	
18 UNIDENTIFIED FEMALE SPEAKER: count	ties down
19 through to the Fresno area, dipping into the	he Valley to
20 take some of the rural areas.	
21 So I encourage you to please look at	that. I have a
22 lot of other suggestions in there about how	w you can draw
23 some of the Central Valley districts better	r, and and
24 also, take some of the other community of a	interest
25 keeping problems that you seem to be unnece	essarily

	160
1	creating.
2	PUBLIC COMMENT MODERATOR: Thank you so much.
3	And right now, we will have caller 5056. And then
4	up next after that will be caller 5314.
5	Caller 5056, please follow the prompts to unmute by
6	pressing star 6. The floor is yours.
7	MS. CHANG: Good evening. My name is Susan Chang
8	(ph.), and I'll be commenting on the draft maps in Orange
9	County, specifically, the Irvine, Costa Mesa, and Tustin
10	area.
11	Today I wanted to comment on the communities of
12	interest in Irvine, Costa Mesa, and Tustin. Irvine and
13	its surrounding areas have changed and grown so much in
14	the past decade. I wanted to emphasize that it's so
15	important that we keep the communities of interest there
16	together because of the common challenges that immigrant
17	communities face, such as access to affordable housing,
18	transportation, and environmental justice. These parts
19	of Orange County should be drawn together, especially
20	keeping Irvine whole, and with Costa Mesa and Tustin.
21	While the congressional map generally looks good in
22	Orange County, the division of Irvine and splitting of
23	Irvine, Costa Mesa, and Tustin COI are major concerns.
24	It's extremely important that we keep disproportionately
25	immigrant communities whole and together, especially as



1	one of the fastest growing major cities in the state.
2	At the Assembly level, I thank you all for keeping
3	Irvine, Costa Mesa, and Tustin whole and drawn together
4	in this district. Please keep this disproportionately
5	immigrant district together. It would be great if the
6	other maps could reflect something like the Assembly map.
7	Numerous maps submitted by the community in LA and
8	Orange County have shown that it's possible to comply
9	with the federal Voting Rights Act and keep our
10	communities of interest whole. Please use these maps as
11	a road map to achieve the balance. Thank you for your
12	time, and have a nice night.
13	PUBLIC COMMENT MODERATOR: Thank you so much. And
14	now we will have caller five
15	VICE CHAIR ANDERSEN: Katy?
16	PUBLIC COMMENT MODERATOR: Yes.
17	VICE CHAIR ANDERSEN: May I break one just one
18	minute. For the public, we really appreciate all your
19	comments, all your input. I just want to make sure
20	everyone knows the lines will close at 6 p.m., so if you
21	do want to call and get in line, please do so now. The
22	lines will be closing at 6 p.m. If you're in the line,
23	if you're in the queue by then, we will listen to you.
24	Thank you very much.
25	PUBLIC COMMENT MODERATOR: Thank you, Chair. And

1	right now we will have caller 5314. And up next after
2	that will be caller 3321. Caller 5314, if you'll please
3	follow the prompts to unmute by pressing star 6. The
4	floor is yours.
5	MS. WILSON: Hi. Thank you so much, Commission, for
6	hearing me. My name is Stephanie Wilson (ph.), and I'm a
7	resident of Simi Valley. For the second year in a row,
8	Simi Valley was subjected to power shutoffs on
9	Thanksgiving Day. We realize that these are really
10	important to save lives and to save property during a
11	fire zone. We share this fire zone with Santa Clarita,
12	and we appreciate the fact that Santa Clarita has the
13	same representatives that we do. It is important for us
14	that this fire zone be maintained. I don't have to tell
15	you how disruptive it is, especially on Thanksgiving, to
16	have your power shutoff. And when it's it's
17	efficiently handled, we know it's going to come back on
18	in a in a reasonable time, and we know that it's being
19	turned off at the correct time.
20	Our neighbors in Santa Clarita also have their power
21	shutoff due to the wildfire concerns for the past two
22	years just like we did. This is one of the biggest
23	issues facing both of our cities. Our power is shut off
24	all the time here. We realize it's important, we like it
25	to be efficient, we need a representative who will focus
	N Contraction of the second seco

1	on this issue and also focus on the shared values that we
2	have between Simi and Santa Clarita. So we would like to
3	keep Simi Valley and Santa Clarita together in the same
4	legislative and congressional maps.
5	MR. MANOFF: Thirty seconds.
6	MS. WOLSON: Thank you so much for hearing me.
7	PUBLIC COMMENT MODERATOR: Thank you so much. And
8	right now we will have caller 3321. And up next after
9	that will be caller 4199. Caller 3321, if you'll please
10	follow the prompts to unmute by pressing star 6. The
11	floor is yours.
12	MS. CHADQUIN: Hello. My name is Ana Chadquin
13	(ph.). I am with Latina Health Access in Santa Ana.
14	Latina Health Access has been proudly working alongside
15	community residents for over twenty-seven to improve the
16	social determinants of health in our city. I appreciate
17	all your long hours you and the line drawers have put
18	into balancing so many diverse communities of interest
19	throughout the state.
20	Santa Ana is primarily composed of low-income and
21	mixed immigration status Latinx families. They are
22	extremely hard-working families with many employed in
23	essential jobs that are unfortunately often overlooked
24	and underpaid, yet they share a very strong sense of
25	community. The city includes numerous communities of



1 interest including immigrants, low-income families, 2 families without medical insurance, mixed immigration 3 status who share the same needs for equitable and 4 affordable housing and need for social services and 5 resources. I also want to note that there are VRA districts 6 7 centered around Santa Ana at every level including the 8 Assembly level. Once again, the Commission has the 9 opportunity at the Assembly level to create a VRA 10 district in Santa Ana and an adjacent Latinx-influenced 11 district centered around South Fullerton and West Anaheim who will share the similar -- who share similar 12 13 communities of interest of Santa Ana and numerous 14 community interest and concerns. 15 All in all, I want to point out that numerous maps 16 have been submitted by the community have shown that the 17 Commission can comply with federal Voting Rights Act in 18 Los Angeles and in Orange County and keep our communities 19 of interest as whole. Please use those maps as a roadmap 20 to achieve this balance. Thank you for your time and 21 have a great night. 22 PUBLIC COMMENT MODERATOR: Thank you so much. And 23 right now we will have caller 4199. And up next after 24 that will be caller 0969. Caller 4199, if you'll please 25 follow the prompts to unmute by pressing star 6.



	165
1	MS. ALEXAWITZ: Hello.
2	PUBLIC COMMENT MODERATOR: The floor is yours.
3	MS. ALEXAWITZ: Hi. Can you hear me? Hi. Can
4	you
5	PUBLIC COMMENT MODERATOR: We sure can.
6	MS. ALEXAWITZ: hear me?
7	PUBLIC COMMENT MODERATOR: Yes, we can.
8	MS. ALEXAWITZ: Thanks. Thanks so much for
9	considering my comments. My name is Katie Alexawitz
10	(ph.). I'm a Simi Valley resident and business owner.
11	My concern is that Simi Valley is a very unique city in
12	Ventura County and it's extremely different from and
13	should not be in the same district with Thousand Oaks,
14	Westlake Village, Calabasas, or Malibu.
15	First of all, Simi Valley and Santa Clarita total
16	sales per capita was similar at \$13 to \$15,000, but on
17	the other hand, total sales per capita was \$22 to \$25,000
18	in Thousand Oaks and Calabasas, and almost \$36,000 in
19	Westlake Village, so well over double. But more
20	importantly, Simi and Santa Clarita are also way, way
21	more diverse than T.O., Malibu, Westlake, and Calabasas,
22	which means we deserve similar representation in our
23	districts.
24	Simi's Hispanic population is twenty-six percent.
25	Santa Clarita's Hispanic population is thirty-five

1	percent. On the other hand, Hispanic population is only
2	nineteen percent in Thousand Oaks and only nine percent
3	in Calabasas, Malibu, and Westlake. So those are just a
4	couple of the very many key differences that distinguish
5	Simi from those more sorry from those more, like,
6	rich and coastal cities, and I think that explains why
7	Simi should not be in the same district as those as
8	those cities but actually should share a district with
9	Santa Clarita. I really appreciate you taking this into
10	consideration. I know you're doing your best and I don't
11	envy your position, but we really appreciate it. So
12	thank you so much.
13	PUBLIC COMMENT MODERATOR: Thank you so much. And
14	right now we will have caller 0969. And up next after
15	that will be caller 2567. Caller 0969, if you'll please
16	follow the prompts to unmute by pressing star 6. The
17	floor is yours.
18	MR. KASKLA: Hello. Can you hear me?
19	PUBLIC COMMENT MODERATOR: We sure can.
20	MR. KASKLA: Okay. Great. My name is Taavi,
21	spelled T-A-A-V-I. I am calling on behalf of United
22	Domestic Workers, the in-home supportive services union.
23	A significant number of our members belong to the Latinx
24	communities of Santa Ana, West Anaheim, and South
25	Fullerton. For this reason, UDW encourages the

Commission to use these areas to create a VRA district to
 empower our Latinx voters. UDW members need proper
 representation because a lot of Latinx families depend on
 the (indiscernible) program for income and, most
 importantly, for keeping loved ones at home where they
 receive quality care.

7 Numerous draft maps that the community's already 8 submitted to the Commission recognize the importance of 9 creating a Latinx VRA district in Santa Ana, West 10 Anaheim, and South Fullerton. UDW highly encourages the 11 Commission to use such maps when creating Assembly and 12 other districts. Please keep these Latinx communities of 13 interest together. Thank you for your time and thank you 14 for what you are doing.

15 PUBLIC COMMENT MODERATOR: Thank you so much. And 16 right now we have caller 2567. And up next after that 17 will be caller 9290. 2567, if you'll please follow the 18 prompts to unmute by pressing star 6. The floor is 19 yours.

20 UNIDENTIFIED SPEAKER: Good evening. I live in the 21 city of Senora in the Sierras. I have heard numerous 22 callers asking for the Sierras to be kept separate from 23 the Central Valley, specifically Stanislaus County and 24 the current ECA congressional district. I strongly 25 disagree with these callers.

www.escribers.net | 800-257-0885

cribers

1	As a resident of the Sierras, my community has a
2	strong relationship with the Central Valley and
3	Stanislaus County. We do our grocery shopping there. We
4	have medical appointments there. Essential services we
5	rely on are based in Stanislaus. Many of our residents'
6	jobs are also based in the Valley. Residents in the
7	Central Valley also travel and vacation in our Sierras.
8	There is a clear connection between the Sierras and
9	Stanislaus County and Central Valley as a whole. I
10	strongly support the current congressional draft map and
11	ask for the Sierras to stay with Stanislaus County.
12	Thank you.
13	PUBLIC COMMENT MODERATOR: Thank you so much. And
14	right now we will have caller 9290. And up next after
15	that will be caller 8488. 9290, if you'll please follow
16	the prompts to unmute by pressing star 6. The floor is
17	yours.
18	MS. ORR: Hi. My name is Adria Orr, and I'm calling
19	from Advancing Justice Asian Law Caucus on behalf of the
20	AAPI and AMEMSA State Redistricting Collaborative.
21	During your discussion of the Fresno area earlier today,
22	I was disappointed to note the Punjabi Sikh community of
23	interest straddling Highway 99 in West Fresno which
24	represents the largest Punjabi Sikh communities in this
25	area is one of the fastest growing in the country



1	continues to be cut into three different districts.
2	There were many members of the Punjabi Sikh who
3	called in last week to raise this issue, and our
4	Collaborative also submitted a letter yesterday morning
5	with written feedback as well as a map with proposed
6	lines aimed at keeping this community as whole as
7	possible. We know there are many competing interests in
8	this area, including VRA considerations, but we believe
9	it's possible to reduce the negative impact on this
10	community while respecting those other interests.
11	We have two recommendation to this end. One is
12	moving the portion of the boundary that follows Shields
13	Avenue slightly south to Quinton Avenue. And two is for
14	the boundary east of Highway 99, recommend keeping it
15	along the railroad until it hits Herndon Avenue rather
16	than cutting through small neighborhood streets. These
17	changes are demonstrated in our submitted map. Thank you
18	for all of your time and effort in this process as it
19	continues.
20	PUBLIC COMMENT MODERATOR: Thank you so much. And
21	right now we will have caller 8488. And up next after
22	that will be caller 4795. Caller 8488
23	VICE CHAIR ANDERSEN: One one minute. One
24	minute, please, Katy.
25	PUBLIC COMMENT MODERATOR: Hold on one moment.



1	VICE CHAIR ANDERSON: It is it is five minutes to
2	6, so the lines will be closing at 6. If you wanted to
3	call in and make a comment, please call in now. Thank
4	you.
5	PUBLIC COMMENT MODERATOR: Thank you, Chair. Caller
6	8488, if you'll please follow the prompts to unmute by
7	pressing star 6. The floor is yours.
8	UNIDENTIFIED MALE SPEAKER: Hello, Commissioners.
9	My name is Ethan (ph.), and I have been a resident of
10	Huntington Beach for eighteen years. And I'm calling to
11	express my disagreement with Commissioner Sadhwani, and I
12	think it is a sentiment shared with most of Orange
13	County.
14	We do not see LA and Orange County border as fluid,
15	and I worry about your continued idea that there's some
16	sort of interconnectedness with these two cities and
17	counties. We do not see it the way that's the way
18	Orange County could be connected with LA. And I believe
19	that the Commissioner said that they would that they
20	should start in LA and see how that ripples into Orange
21	County. And I don't think that is a fair way to approach
22	the Orange County congressional districts. I know that
23	you have so many things to consider, but I hope you can
24	revisit the way that you're looking at the Orange County
25	congressional districts and keep these cities together.



1 Thank you for your time.

<pre>3 right now we will have caller 4795. If you'll please 4 follow the prompts to unmute by pressing star 6. And one 5 more time, caller ope. The floor is yours. 6 MR. HUDGENS: Hi. Thank you very much. This is 7 Terry Hudgens (ph.). I'm in Huntington Beach, and I've 8 been coming to Huntington Beach since 1957, and I became 9 a resident fifteen years ago, and I have a couple of 10 comments about the map that contains or or 11 incorporates Irvine into a district with our cities here 12 to the north, and I do not agree with that from a social 13 and cultural and developmental standpoint. 14 I see a much more logical approach to be the 15 inclusion of Huntington Beach, Seal Beach, Fountain 16 Valley, and Westminster, which has been the fact for the 17 many years, and it has really developed over the last 18 ten. I would point out that there's a strong affinity 19 between the the beach cities. Recently, most of us 20 went through the oil spill, and it particularly 21 significant to see the congressional delegation, the 22 local legislators, and cities and so forth, and emergency 23 personnel work together to take care of mutual of the 24 mutual impacts that resulted on the beach cities that 25 would not obviously include anything if Irvine were</pre>	2	PUBLIC COMMENT MODERATOR: Thank you so much. And
<pre>5 more time, caller ope. The floor is yours. 6 MR. HUDGENS: Hi. Thank you very much. This is 7 Terry Hudgens (ph.). I'm in Huntington Beach, and I've 8 been coming to Huntington Beach since 1957, and I became 9 a resident fifteen years ago, and I have a couple of 10 comments about the map that contains or or 11 incorporates Irvine into a district with our cities here 12 to the north, and I do not agree with that from a social 13 and cultural and developmental standpoint. 14 I see a much more logical approach to be the 15 inclusion of Huntington Beach, Seal Beach, Fountain 16 Valley, and Westminster, which has been the fact for the 17 many years, and it has really developed over the last 18 ten. I would point out that there's a strong affinity 19 between the the beach cities. Recently, most of us 20 went through the oil spill, and it particularly 21 significant to see the congressional delegation, the 22 local legislators, and cities and so forth, and emergency 23 personnel work together to take care of mutual of the 24 mutual impacts that resulted on the beach cities that</pre>	3	right now we will have caller 4795. If you'll please
6 MR. HUDGENS: Hi. Thank you very much. This is 7 Terry Hudgens (ph.). I'm in Huntington Beach, and I've 8 been coming to Huntington Beach since 1957, and I became 9 a resident fifteen years ago, and I have a couple of 10 comments about the map that contains or or 11 incorporates Irvine into a district with our cities here 12 to the north, and I do not agree with that from a social 13 and cultural and developmental standpoint. 14 I see a much more logical approach to be the 15 inclusion of Huntington Beach, Seal Beach, Fountain 16 Valley, and Westminster, which has been the fact for the 17 many years, and it has really developed over the last 18 ten. I would point out that there's a strong affinity 19 between the the beach cities. Recently, most of us 20 went through the oil spill, and it particularly 21 significant to see the congressional delegation, the 22 local legislators, and cities and so forth, and emergency 23 personnel work together to take care of mutual of the 24 mutual impacts that resulted on the beach cities that	4	follow the prompts to unmute by pressing star 6. And one
7 Terry Hudgens (ph.). I'm in Huntington Beach, and I've 8 been coming to Huntington Beach since 1957, and I became 9 a resident fifteen years ago, and I have a couple of 10 comments about the map that contains or or 11 incorporates Irvine into a district with our cities here 12 to the north, and I do not agree with that from a social 13 and cultural and developmental standpoint. 14 I see a much more logical approach to be the 15 inclusion of Huntington Beach, Seal Beach, Fountain 16 Valley, and Westminster, which has been the fact for the 17 many years, and it has really developed over the last 18 ten. I would point out that there's a strong affinity 19 between the the beach cities. Recently, most of us 20 went through the oil spill, and it particularly 21 significant to see the congressional delegation, the 22 local legislators, and cities and so forth, and emergency 23 personnel work together to take care of mutual of the 24 mutual impacts that resulted on the beach cities that	5	more time, caller ope. The floor is yours.
been coming to Huntington Beach since 1957, and I became a resident fifteen years ago, and I have a couple of comments about the map that contains or or incorporates Irvine into a district with our cities here to the north, and I do not agree with that from a social and cultural and developmental standpoint. I I see a much more logical approach to be the inclusion of Huntington Beach, Seal Beach, Fountain Valley, and Westminster, which has been the fact for the many years, and it has really developed over the last ten. I would point out that there's a strong affinity between the the beach cities. Recently, most of us went through the oil spill, and it particularly significant to see the congressional delegation, the local legislators, and cities and so forth, and emergency personnel work together to take care of mutual of the mutual impacts that resulted on the beach cities that	6	MR. HUDGENS: Hi. Thank you very much. This is
9 a resident fifteen years ago, and I have a couple of 10 comments about the map that contains or or 11 incorporates Irvine into a district with our cities here 12 to the north, and I do not agree with that from a social 13 and cultural and developmental standpoint. 14 I see a much more logical approach to be the 15 inclusion of Huntington Beach, Seal Beach, Fountain 16 Valley, and Westminster, which has been the fact for the 17 many years, and it has really developed over the last 18 ten. I would point out that there's a strong affinity 19 between the the beach cities. Recently, most of us 20 went through the oil spill, and it particularly 21 significant to see the congressional delegation, the 22 local legislators, and cities and so forth, and emergency 23 personnel work together to take care of mutual of the 24 mutual impacts that resulted on the beach cities that	7	Terry Hudgens (ph.). I'm in Huntington Beach, and I've
<pre>10 comments about the map that contains or or 11 incorporates Irvine into a district with our cities here 12 to the north, and I do not agree with that from a social 13 and cultural and developmental standpoint. 14 I see a much more logical approach to be the 15 inclusion of Huntington Beach, Seal Beach, Fountain 16 Valley, and Westminster, which has been the fact for the 17 many years, and it has really developed over the last 18 ten. I would point out that there's a strong affinity 19 between the the beach cities. Recently, most of us 20 went through the oil spill, and it particularly 21 significant to see the congressional delegation, the 22 local legislators, and cities and so forth, and emergency 23 personnel work together to take care of mutual of the 24 mutual impacts that resulted on the beach cities that</pre>	8	been coming to Huntington Beach since 1957, and I became
11 incorporates Irvine into a district with our cities here 12 to the north, and I do not agree with that from a social 13 and cultural and developmental standpoint. 14 I see a much more logical approach to be the 15 inclusion of Huntington Beach, Seal Beach, Fountain 16 Valley, and Westminster, which has been the fact for the 17 many years, and it has really developed over the last 18 ten. I would point out that there's a strong affinity 19 between the the beach cities. Recently, most of us 20 went through the oil spill, and it particularly 21 significant to see the congressional delegation, the 22 local legislators, and cities and so forth, and emergency 23 personnel work together to take care of mutual of the 24 mutual impacts that resulted on the beach cities that	9	a resident fifteen years ago, and I have a couple of
to the north, and I do not agree with that from a social and cultural and developmental standpoint. I see a much more logical approach to be the inclusion of Huntington Beach, Seal Beach, Fountain Valley, and Westminster, which has been the fact for the many years, and it has really developed over the last ten. I would point out that there's a strong affinity between the the beach cities. Recently, most of us went through the oil spill, and it particularly significant to see the congressional delegation, the local legislators, and cities and so forth, and emergency personnel work together to take care of mutual of the mutual impacts that resulted on the beach cities that	10	comments about the map that contains or or
and cultural and developmental standpoint. I see a much more logical approach to be the inclusion of Huntington Beach, Seal Beach, Fountain Valley, and Westminster, which has been the fact for the many years, and it has really developed over the last ten. I would point out that there's a strong affinity between the the beach cities. Recently, most of us went through the oil spill, and it particularly significant to see the congressional delegation, the local legislators, and cities and so forth, and emergency personnel work together to take care of mutual of the mutual impacts that resulted on the beach cities that	11	incorporates Irvine into a district with our cities here
I see a much more logical approach to be the inclusion of Huntington Beach, Seal Beach, Fountain Valley, and Westminster, which has been the fact for the many years, and it has really developed over the last ten. I would point out that there's a strong affinity between the the beach cities. Recently, most of us went through the oil spill, and it particularly significant to see the congressional delegation, the local legislators, and cities and so forth, and emergency personnel work together to take care of mutual of the mutual impacts that resulted on the beach cities that	12	to the north, and I do not agree with that from a social
15 inclusion of Huntington Beach, Seal Beach, Fountain 16 Valley, and Westminster, which has been the fact for the 17 many years, and it has really developed over the last 18 ten. I would point out that there's a strong affinity 19 between the the beach cities. Recently, most of us 20 went through the oil spill, and it particularly 21 significant to see the congressional delegation, the 10cal legislators, and cities and so forth, and emergency 23 personnel work together to take care of mutual of the 24 mutual impacts that resulted on the beach cities that	13	and cultural and developmental standpoint.
Valley, and Westminster, which has been the fact for the many years, and it has really developed over the last ten. I would point out that there's a strong affinity between the the beach cities. Recently, most of us went through the oil spill, and it particularly significant to see the congressional delegation, the local legislators, and cities and so forth, and emergency personnel work together to take care of mutual of the mutual impacts that resulted on the beach cities that	14	I see a much more logical approach to be the
17 many years, and it has really developed over the last 18 ten. I would point out that there's a strong affinity 19 between the the beach cities. Recently, most of us 20 went through the oil spill, and it particularly 21 significant to see the congressional delegation, the 22 local legislators, and cities and so forth, and emergency 23 personnel work together to take care of mutual of the 24 mutual impacts that resulted on the beach cities that	15	inclusion of Huntington Beach, Seal Beach, Fountain
18 ten. I would point out that there's a strong affinity 19 between the the beach cities. Recently, most of us 20 went through the oil spill, and it particularly 21 significant to see the congressional delegation, the 22 local legislators, and cities and so forth, and emergency 23 personnel work together to take care of mutual of the 24 mutual impacts that resulted on the beach cities that	16	Valley, and Westminster, which has been the fact for the
19 between the the beach cities. Recently, most of us 20 went through the oil spill, and it particularly 21 significant to see the congressional delegation, the 22 local legislators, and cities and so forth, and emergency 23 personnel work together to take care of mutual of the 24 mutual impacts that resulted on the beach cities that	17	many years, and it has really developed over the last
20 went through the oil spill, and it particularly 21 significant to see the congressional delegation, the 22 local legislators, and cities and so forth, and emergency 23 personnel work together to take care of mutual of the 24 mutual impacts that resulted on the beach cities that	18	ten. I would point out that there's a strong affinity
<pre>21 significant to see the congressional delegation, the 22 local legislators, and cities and so forth, and emergency 23 personnel work together to take care of mutual of the 24 mutual impacts that resulted on the beach cities that</pre>	19	between the the beach cities. Recently, most of us
22 local legislators, and cities and so forth, and emergency 23 personnel work together to take care of mutual of the 24 mutual impacts that resulted on the beach cities that	20	went through the oil spill, and it particularly
23 personnel work together to take care of mutual of the 24 mutual impacts that resulted on the beach cities that	21	significant to see the congressional delegation, the
24 mutual impacts that resulted on the beach cities that	22	local legislators, and cities and so forth, and emergency
	23	personnel work together to take care of mutual of the
25 would not obviously include anything if Irvine were	24	mutual impacts that resulted on the beach cities that
	25	would not obviously include anything if Irvine were



1 were part of this district. So -- so --2 MR. MANOFF: Thirty seconds. 3 MR. HUDGENS: -- from a state beach perspective and 4 a local beach perspective, Sunset and Huntington and 5 Newport have some real con -- congruity. MR. MANOFF: Fifteen. 6 7 MR. HUDGENS: Secondly, I would point out that the Asian community has also moved into Huntington Beach and 8 9 become integral through Fountain Valley and Westminster. 10 So I appreciate you allowing me to comment. 11 PUBLIC COMMENT MODERATOR: Thank you so much. And 12 Chair, I believe at this time we are up against a break. 13 VICE CHAIR ANDERSEN: Yes. Thank you, Katy. And 14 I -- I just want to tell all the callers in line, the 15 lines are closing I think just about now. But if you are 16 in line, we will get to you. Just, you know, follow 17 the -- follow the wonderful prompts that our amazing 18 video people are giving -- giving you, and we will have 19 to take a break right now. It's a required fifteen-20 minute break, so we will be back at 6:15. Thank you. 21 (Whereupon, a recess was held from 5:59 p.m. 22 until 6:15 p.m.) 23 VICE CHAIR ANDERSEN: Thank you and welcome back, 24 California, to the Citizens Redistricting Commission. We 25 are in public comment right now, and we'll be -- if

172



1	you're in the queue, we'll be we'll stay until we hear
2	everyone. Thank you so much for calling in. Katy, could
3	you please take over?
4	PUBLIC COMMENT MODERATOR: I will. Thank you so
5	much, Chair. All right. Now we will have caller 2072.
6	And then up next after that will be caller 5137. I'd
7	also like to remind all those that have called in, by
8	pressing star 9, it helps manage the queue. It will
9	raise your hand, so please press star 9 to raise your
10	hand if you have not done so already. Caller 2072, if
11	you will please follow the prompts to unmute by pressing
12	star 6. The floor is yours.
13	MS. CRUZ: Hello Commissioners and public. Thank
14	you so much for allowing us this opportunity to speak.
15	My name is Lourdes Cruz (ph.) and I am the proud product
16	of the Fullerton College community and I also am the
17	proud product of Cal State Fullerton where I received a
18	master's. And the reason why today I'm here speaking to
19	all of you is because my understanding is that there is
20	talks about splitting Fullerton.
21	And as somebody who who attended Cal State
22	Fullerton and Fullerton Community College and someone who
23	taught at the Fullerton College level as well, I am a
24	little bit puzzled and concerned the that there is
25	talks about the possibility of separating that city



1	because, one, is a small city, and then also because when
2	you talk about Santa Ana and Fullerton, you as I'm
3	sure you're aware with the data Santa Ana already has
4	a community college district, that there are about three
5	colleges in that district.
6	And north Orange County community that has Fullerton
7	College already has their their community colleges.
8	So I am here today to please ask you to reconsider and I
9	support strongly a VRA district anchor in Santa Ana, and
10	I'm also asking you to please draw a second and separate
11	district anchor in Fullerton
12	MR. MANOFF: Thirty seconds.
13	MS. CRUZ: and with Anaheim because those
14	communities are different. Thank you so much for your
15	time and please do not split up Fullerton.
16	PUBLIC COMMENT MODERATOR: Thank you so much. And
17	right now we will have caller 5137. And up next after
18	that will be caller 9099. Or I apologize. 9009. Caller
19	5137, if you'll please follow the prompts to unmute by
20	pressing star 6. The floor is yours.
21	UNIDENTIFIED SPEAKER: Good afternoon. Can you hear
22	me?
23	PUBLIC COMMENT MODERATOR: We sure can.
24	UNIDENTIFIED SPEAKER: All right. Thank you. Good
25	evening, Commissioners and staff. My name is (audio

interference) and I am from Fullerton, a thirty-five year
resident. I've worked with different organizations, and
I'm also part of the district that was suggested that
gets cut out of Fullerton to be part of a different
legislative district, what what's currently AD55.
I'm calling in to strongly oppose some of the
changes that were suggested in north Orange County today.
Fullerton is not a big city. It makes up less than a
third of our Assembly district. Not one of the community
groups suggested even a single split in the City of
Fullerton at all. And and yesterday, you and
yesterday, I believe you suggested splitting it into
three different three different districts. That
that in itself makes no sense to anyone who lives here.
It doesn't really make any sense to anyone.
The congressional that was pro that was approved,
or that's being approved, has Fullerton all together in
the same congressional district and I would hope that you
keep Fullerton all all together in in one Assembly
district. I do support a sec drawing a second and
separate district anchored by the bulk of Fullerton and
West Anaheim. Please don't split up Fullerton in the
ways that you've already discussed. As someone who does
live in that part of the district, I would literally be
cut off from the rest of my city

MR. MANOFF: Thirty seconds.

Ŧ	M. MANOFF. INTERY Seconds.
2	UNIDENTIFIED SPEAKER: if the current map as
3	proposed is is kept. So I would please ask
4	Commissioners and staff to please keep the City of
5	Fullerton all together. Thank you.
6	PUBLIC COMMENT MODERATOR: Thank you so much. And
7	right now we will have caller 9009. And then up next
8	after that will be caller 3979. Caller 9009, if you'll
9	please follow the prompts to unmute by pressing star 6.
10	And caller 9009, one more time, if you'll please
11	follow the prompts to unmute by pressing star 6. And
12	caller 9009, there appears to be some type of
13	connectivity issue for you at the moment. I do have you
14	down as a retry. Ope. There you are. The floor is
15	yours.
16	MR. CARROLL: Oh hi. I apologize. Thank you so
17	much. First, I just want to thank the Redistricting
18	Commission. Really appreciate all your work. I'm an
19	Irvine City Council member. My name is Mike Carroll. I
20	know a little bit about the detail regarding public
21	comments, and this is obviously very, you know, detailed
22	as far as getting all this information. But I just
23	wanted to put in this information for your all's perusal.
24	At our last meeting, the City Council passed a
25	resolution in support of keeping Irvine, our city of

176

www.escribers.net | 800-257-0885

ecribers

1 310,000 residents, as one united city. In this
2 resolution, our City Council stated unequivocally our
3 desire to keep Irvine whole in the creation of
4 congressional and other districts to protect the
5 interests unique to the great city that I am privileged
6 enough to help represent.

7 At Monday's Commission meeting, one of our Commissioners on your Commission mentioned the idea of 8 9 anchor cities as a focal point for districts, and the 10 Irvine City Council and I one hundred percent supported 11 Irvine being an anchor city for a completely inland 12 district that is separated from our good friends on the 13 coast. Our issues and our needs are distinctly different 14 from those of our coastal cities, and I believe that is 15 of significant importance that we keep the two separate 16 for the betterment of our constituents. And on behalf of 17 the whole of the Irvine City Council I'd like to thank 18 you for all the hard work that you've done so far. I ---19 again, as a council member, I cannot imagine -- I know 20 personally what it means to --21 MR. MANOFF: Thirty seconds. 22 MR. CARROLL: -- to take in all public comments on 23 hot issues, and this is very -- you're at that -- you

24 know, basically at the go time, and I can truly empathize

25 with everything you're going through, and I just thank

www.escribers.net | 800-257-0885

cribers

1	you for your service, appreciate your
2	MR. MANOFF: Fifteen seconds.
3	MR. CARROLL: consideration of my testimony today
4	on behalf of the City of Irvine. Thank you very much.
5	Thank you.
6	PUBLIC COMMENT MODERATOR: Thank you so much. And
7	right now we will have caller 3979. And up next after
8	that will be caller 2990. Caller 3979, if you'll please
9	follow the prompts to unmute by pressing star 6.
10	MS. FIFITA: Hi.
11	PUBLIC COMMENT MODERATOR: The floor is yours.
12	MS. FIFITA: My name is hi. My name is Melenaite
13	Fifita. I am with Pacific Islander Health Partnership.
14	I am a Tongan patient navigator, and I want to make a
15	comment on the draft maps in Orange County. To emphasize
16	the importance of keeping communities of interest
17	together for VRA compliance purposes, there are prominent
18	Tongan and (indiscernible) to the Santa Ana with members
19	who are underserved and medically uninsured. And I've
20	navigated Pacific Islander patients to the Serve the
21	People Community Clinic in Santa Ana where there are VRA
22	districts centered around Santa Ana at every level
23	including the Assembly.
24	And the Commission has the opportunity at the at
25	the Assembly level to create a VRA district in Santa Ana



and an adjacent Latinx-influenced district centered around South Fullerton and West Anaheim. Our nonprofit is based in Garden Grove and serving Pacific Islanders that are low income and live in multi-generational households in West Garden Grove, Westminster, West Santa Ana, and north Fountain Valley.

7 The majority of our community are service workers, own small businesses, and earn low-income wages as 8 9 compared to the beach coast communities. The beach coast 10 communities like Seal Beach and Huntington Beach, they do 11 not face the same challenges that my community 12 experiences. Numerous maps submitted by the community 13 have shown that the Commission can comply with the 14 federal Voting Rights Act in Los Angeles and in Orange 15 Counties and keep our communities of interest whole. 16 Please use those maps as a roadmap to achieve this 17 balance. Do not break up our communities. I'd like to 18 thank the Commission for the --19 MR. MANOFF: Twenty seconds. MS. FIFITA: -- opportunity to speak and all your 20 21 hard work. Thank you. 22 PUBLIC COMMENT MODERATOR: Thank you so much. And 23 right now we will have caller 2990. And up next after 24 that will be caller 0565. Caller 2990, please follow the 25 prompts to unmute by pressing star 6. The floor is



www.escribers.net | 800-257-0885

cribers

1 yours.

2	MR. CREFFIELD: Thank you. Good evening,
3	Commissioners. My name is Mark Creffield, and I'm
4	calling from the Greater High Desert Chamber of Commerce.
5	In addition to serving as the CEO of the Chamber, I was
6	also an appointed redistricting commissioner for San
7	Bernardino County. As a commissioner myself, I firmly
8	understand that tough decisions need to be made as you
9	come closer to your deadline.
10	Unfortunately, I was incredibly frustrated to watch
11	your draw an Assembly VRA district encompassing Los
12	Angeles County communities of Palmdale and Lancaster with
13	San Bernardino County communities of Victorville and
14	Hesperia. As someone who understands VRA consideration,
15	VRA districts need to be compact and adjacent. There is
16	no major transit corridor to drive across this proposed
17	district. It would make just as much sense to draw the
18	Antelope Valley with the Los Angeles County San Gabriel
19	Valley as this proposal to draw a VRA Assembly district
20	with Antelope Valley in San Bernardino County.
21	Moreover, as we are two days away from the
22	Commissioner's goal to complete Assembly districts, I am
23	appalled that we are suddenly adding a VRA district at
24	the eleventh hour. How is this a transparent process for
25	the public and business community if we are suddenly



1	making significant architectural changes at the last
2	minute? Thank you for your time.
3	PUBLIC COMMENT MODERATOR: Thank you so much. And
4	right now we will have caller 0565. And up next after
5	that will be caller 6321. Caller 0565, if you'll please
6	follow the prompts to unmute by pressing star 6. The
7	floor is yours.
8	MS. JONES: Yes. Hi. Can you hear me?
9	PUBLIC COMMENT MODERATOR: We sure can.
10	MS. JONES: Hi. Good evening. My name is Jennifer
11	Jones, and I am a resident of Simi Valley. And the
12	reason I'm calling in is, first off, thank you,
13	Commissioners, for all of your hard work and listening to
14	the public comments for the past several months. And I
15	do appreciate all of your service in regards to this. It
16	must be a difficult job.
17	With that being said, I would like to keep Simi
18	Valley whole and Santa Clarita whole, and I would like to
19	keep them in the current Assembly and congressional
20	districts. Both Sim Valley and Santa Clarita, we share
21	first responder resources for fires since we are prone to
22	wildfires due to the Santa Ana winds. We have the same
23	geographics. Both cities are surrounded by mountains.
24	The house median prices are pretty much the same. We
25	have a high Hispanic population. Santa Clarita has a



1 high Hispanic population.

2	And most recently actually last year and this
3	year due to the Santa Ana winds, both Simi Valley and
4	Santa Clarita were subjected to the public safety power
5	shutoff. And well, you know, it it was very
6	unfortunate that it happened on Thanksgiving Day, and
7	that just seems to be something that looks like it's
8	going to be continually happening, and we really
9	appreciate our current Assemblywoman who is actively
10	listening to the residents and trying to find some sort
11	of resolution to this so it does not happen on holidays
12	so our
13	MR. MANOFF: Ten seconds.
14	MS. JONES: food doesn't spoil. So thank you
15	very much for taking time out of your evening to listen
16	to my comment, and I hope you had a wonderful holiday.
17	PUBLIC COMMENT MODERATOR: Thank you so much. And
18	right now we will have caller 6321. And then up next
19	after that will be caller 6988. Caller 6321, if you'll
20	please follow the prompts to unmute by pressing star 6.
21	The floor is yours.
22	UNIDENTIFIED SPEAKER: Hello. Can you guys hear me
23	okay?
24	PUBLIC COMMENT MODERATOR: We sure can.
25	UNIDENTIFIED SPEAKER: All right. Good evening. I

1 live in the Angel and Kemp area in Calaveras County. 2 I've heard numerous calls asking for these areas to be kept separate from the Central Valley, specifically 3 4 Stanislaus County in the current ECA congressional draft. 5 I strongly disagree with these callers. As a resident of the Sierras, my community has a strong 6 7 relationship with the Central Valley and Stanislaus County. We do our grocery shopping there. We have 8 9 medical appointments there. Essential services we rely 10 on are based in Stanislaus County. Many of our residents 11 jobs are also based in the -- are also based in the 12 Valley. Residents in the Central Valley also travel and 13 vacation I our Sierras. There is a clear and strong 14 connection between the Sierras and Stanislaus County and 15 the Central Valley as a whole. I strongly support the 16 current congressional draft map and ask for the Sierras 17 to stay with Stanislaus County. Thank you for your --18 thank you for your time. 19 PUBLIC COMMENT MODERATOR: Thank you so much. And 20 right now we will have caller 6988. And up next after 21 that will be caller 5944. Caller 6988, if you'll please 22 follow the prompts to unmute by pressing star 6. The 2.3 floor is yours. 24 MR. KAZEE: Can you hear me? 25 PUBLIC COMMENT MODERATOR: We sure can.



www.escribers.net | 800-257-0885

cribers

1	MR. KAZEE: All right. Thank you for taking this
2	call in. Appreciate all the work done by the
3	Commissioners. My name Facil Kazee (ph.). I'm a
4	resident of Fullerton, and my comment is in regards to
5	the redistricting proposal for north Orange County
6	including the City of Fullerton.
7	It seems like a proposal or a number of proposals
8	are suggesting dividing the city into two or three
9	different Assembly districts and just wanted to make a
10	point that it doesn't make sense on a number of levels.
11	One, it compromises the representational integrity of our
12	city, it's small businesses, it's underserved
13	communities, and and logistically and practically, it
14	would make representational advocacy very difficult for
15	the for the City of Fullerton and for the residents of
16	Fullerton.
17	I'm a physician in this community. I I treat
18	people from across this area specifically within this
19	the city where St. Jude Hospital is one of our large
20	institutions. I'm part of charitable service groups that
21	work through with nonprofits, including the local
22	Rotary Club. I've had a chance to be on a commission
23	serving Fullerton residents, and all that really takes a
24	strong representation and access to our representatives
25	which will be diluted and compromised if the city's



1	divided into as many districts as it's been proposed.
2	So I hope you can take that into account, and and
3	listen to the number of voices that have been represented
4	here in terms of maintaining our integrity. And I
5	appreciate, again, all the work you're doing, and it's an
6	arduous task.
7	MR. MANOFF: Thirty seconds.
8	MR. KAZEE: So I appreciate it and thank you for
9	comments.
10	PUBLIC COMMENT MODERATOR: Thank you so much. And
11	right now we have caller 5944. And then up next after
12	that will be caller 7173. Caller 5944, if you'll please
13	follow the prompts to unmute by pressing star 6. The
14	floor is yours.
15	And one more time, caller with the last four digits
16	5944, if you'll please follow the prompts to unmute by
17	pressing star 6. I do apologize, caller 5944. You
18	appear to have some type of connectivity issue at the
19	moment. We will come back to you. Caller 7173, if
20	you'll please follow the prompts to unmute by pressing
21	star 6. The floor is yours.
22	MR. TIFFANY: Good evening. My name is Bob Tiffany,
23	and I'm a longtime resident of Hollister in San Benito
24	County of the Central Coast area. I'm also an elected
25	member of the San Benito County Board of Supervisors.

1	I just wanted to say how important it is that San
2	Benito County remains connected with Salinas,
3	Watsonville, and Gilroy as it currently is in the Benito
4	map draft. Earlier today, I heard briefly the idea
5	kicked around of moving San Benito County into the
6	Central Valley. This would have a huge negative impact
7	on our community.
8	First, San Benito County is geographically connected
9	to the Salinas Valley and Central Coast whereas there is
10	a major mountain range between San Benito County and the
11	Central Valley. Furthermore, and most importantly, all
12	of our community interests in San Benito County,
13	especially in terms of Latino populations, agriculture
14	and farm workers, housing, and transport
15	transportation are shared with the Salinas Valley area.
16	So I strongly urge you to keep Benito Assembly district
17	draft map as it currently is with the entirety of San
18	Benito County remaining connected to the Salinas,
19	Watsonville, and Gilroy areas. Thank you for your time
20	and consideration.
21	PUBLIC COMMENT MODERATOR: Thank you so much. And
22	right now we have caller 6722. And up next after that
23	will be caller 0706. Caller 6722, if you'll please
24	follow the prompts to unmute by pressing star 6. The
25	floor

1	UNIDENTIFIED SPEAKER: Hello.
2	PUBLIC COMMENT MODERATOR: is yours.
3	UNIDENTIFIED SPEAKER: Hi. Can you hear me okay?
4	PUBLIC COMMENT MODERATOR: We sure can.
5	UNIDENTIFIED SPEAKER: Perfect. Commission, thank
6	you so much. I'm going to go ahead and keep this short
7	and sweet. I want to thank you for your work once again,
8	and I am calling because I want to urge you to keep
9	working to make better, more effective Latino VRA
10	Assembly districts in the Central Valley, specifically in
11	the Fresno/Madera/Merced area.
12	In Fresno, I know you have heard conflicting input
13	on the neighborhoods of Old Fig Garden and Sunnyside.
14	These county islands should not be included with the
15	southside Fresno Latino VRA districts. Including these
16	areas is what it is hurting your Latino CVAP in the
17	Fresno draft. Consider joining cities of Chowcilla and
18	Madera with southside City of Fresno plus Sanger, Fowler,
19	Selma, Parlier basically following along Highway 99 and
20	taking in the southeast part of Fresno County. Also just
21	a helpful little hint of mine, it's [Par-lee-er], not
22	[Par-lee-aye]. Unfortunately, it doesn't have that
23	French sound like some have been pronouncing it.
24	Continuing forward, the Merced/Fresno Latino VRA
25	district needs to increase Latino CVAP but do not cross



1	over into San Benito County for the Assembly. There are
2	more than enough Latinos in the Central Valley to create
3	four strong Latino Assembly VAR (sic) seats. These are
4	complicated puzzle pieces but keep working to get it
5	right. Thank you so much for your time.
6	PUBLIC COMMENT MODERATOR: Thank you so much. And
7	right now we will have caller 0706. And up next after
8	that will be caller 1986. Caller 0706, if you'll please
9	follow the prompts to unmute by pressing star 6. The
10	floor is yours.
11	MS. OAKS: Thank you. Good evening. My name
12	Jennifer Oaks (ph.), and I just wanted to reiterate some
13	of the things said by an earlier caller regarding
14	confining portions of the High Desert in southern
15	California with the community of Palmdale. I was born,
16	raised, and lived in the San Bernardino County High
17	Desert, and I wanted to say I was really disturbed to see
18	the Commission today use our High Desert as a population
19	base for an Antelope Valley seat.
20	Our community is completely different from Antelope
21	Valley. We don't share any real connection at all.
22	There's no major transit corridor, and in the map you
23	drew today from Palmdale to Hesperia, I'm not even sure
24	how you'd get from one end of the proposed district to
25	the other without driving outside of the district. It



1	really does not make a lot of sense at all. It would
2	almost be just as easy a drive from Palmdale to the San
3	Gabriel Valley through the forest as it would be driving
4	across the High Desert.
5	I'm also concerned about the lack of transparency
6	the Commission showed. We are almost a year into this
7	process, and at the last minute, you start completely
8	carving up my community. Please look at other options to
9	keep our San Bernardino County High Desert whole and not
10	just meet behind closed doors and make these dramatic
11	changes. Thank you.
12	PUBLIC COMMENT MODERATOR: Thank you so much. And
13	right now we will have caller 1986. And up next after
14	that will be caller 4521. Caller 1986, if you'll please
15	follow the prompts to unmute by pressing star 6. The
16	floor is yours.
17	UNIDENTIFIED FEMALE SPEAKER: Good evening,
18	Commissioners. My name is Alissa (ph.). I'd like to
19	talk about the FRESNOTULARE congressional district. The
20	City of Fresno does not belong in the FRESNOTULARE
21	congressional district draft. As a resident of rural
22	Fresno County, I understand how different the city's
23	urban population is from the rest of the district's rural
24	communities.
25	The City of Fresno should be included in a district



1	like STANFRESNO where will share representation from the
2	Fresno County Board of Supervisors and Fresno County City
3	Council and not disrupt the FRESNOTULARE district's rural
4	communities of interest. Instead, the FRESNOTULARE
5	district should include more of rural Kings or Tulare
6	County which are far more similar to the rural
7	communities in Fresno County like mine. Thank you for
8	your time.
9	PUBLIC COMMENT MODERATOR: Thank you so much. And
10	right now we have call I apologize. I didn't know she
11	was done. All right. Now we have caller 4521. And up
12	next after that will be caller 3580. Caller 4521, if
13	you'll please follow the prompts to unmute by pressing
14	star 6. The floor is yours.
15	MS. ALLEN: Hi. Good evening. This is Deborah
16	Allen with the City of Rancho Cucamonga, and I would like
17	to respectfully request to please not split the City of
18	Rancho Cucamonga into multiple districts. Rancho
19	Cucamonga has a strong sense of identity and has
20	historically been mostly in all one Senate, one Assembly,
21	and one congressional district.
22	The proposed congressional, State Assembly, and
23	Senate district maps unnecessarily split Rancho Cucamonga
24	and our community into different neighborhoods,
25	diminishing our community power and our opportunity for

www.escribers.net | 800-257-0885

ecribers

1	strong representation. Thank you for your consideration
2	for this request and have a nice evening.
3	PUBLIC COMMENT MODERATOR: Thank you so much. And
4	right now we will have caller 3580. And up next after
5	that will be caller 3739. Caller 3580, if you'll please
6	follow the prompts to unmute by pressing star 6. The
7	floor is yours.
8	MR. FELCHIER: Hi. First of all, I just wanted to
9	say I'm really sorry if my voice is messed up. I got my
10	booster shot last week, and so I have a flu. So I'm
11	sorry my voice is going to be all messed up. Anyway, my
12	name is Larry Felchier (ph.), and I live in Simi Valley,
13	and I want to thank you guys so much for all the work
14	that you're doing, all the Commissioners here.
15	In the current mapping that you have with Simi
16	Valley, you've placed us with Agoura, Thousand Oaks, and
17	Calabasas, and Malibu, and we really have nothing to do
18	with those uber-wealthy areas. As you know, Simi Valley
19	is a very working-class family, and we're very much
20	aligned with Santa Clarita. And as we have stated
21	beforehand, some of the other people, that we have the
22	same shared power grid. We have the same shared forest.
23	Many of the people that we have here that work in Simi
24	Valley travel up to Antelope Valley to the aerospace.
25	There's a very strong connection that we have.



1	We have a very diverse community with a lot of
2	Latinos here, which we would not have if the new lines
3	were drawn including Calabasas, Thousand Oaks, and
4	Agoura. And we really have nothing in common with, you
5	know, like, the Kardashians of Calabasas or the uber-
6	wealthy you know, the rocks stars and stuff that live
7	in in the the areas out there.
8	So I just would like to specifically request that
9	you keep Simi Valley, Moorpark, and Santa Clarita
10	together and and draw it up so that so we can keep
11	the same VRA district which is majority Latino and has
12	the proper representation that we currently have. And it
13	would just be a shame that Simi Valley, being at the very
14	end of Ventura County, to be batted around as it always
15	is, especially with so much change that's gone on with
16	this COVID the last two years, to have one more change
17	for both our kids and our elderly parents. So thank you
18	very much. I do appreciate you hearing all of our
19	competing
20	MR. MANOFF: That was two minutes.
21	PUBLIC COMMENT MODERATOR: Thank you so much. And
22	right now we will have caller 3739. And up next after
23	that will be caller 6511. Caller 3739, if you'll please
24	follow the prompts to unmute by pressing star 6. The
25	floor is yours.

1	UNIDENTIFIED SPEAKER: Hello, Commission. Thank you
2	for your work. I'm calling in about the Fresno area
3	Assembly draft maps, specifically Fresno and Calaveras-
4	Inyo drafts. I want you I want to urge you to keep
5	working to make strong Latino VRA Assembly districts in
6	the Central Valley, specifically in the Fresno area. It
7	seems like a big issue is the community of interest input
8	that is almost working against your Latino VRA
9	obligations.
10	I think you can keep the AAPI community together and
11	whole, but instead of adding them to the South Fresno
12	district, you should explore adding them to the
13	Calaveras-Inyo district. It's not perfect but it is a
14	compromise that keeps communities whole. If you work on
15	switching around some of these communities and
16	neighborhoods in the City of Fresno, I bet you could make
17	the Calaveras-Inyo district smaller so that it is just
18	North Fresno, Clovis, and eastern Fresno County all the
19	while respecting AIPI (sic) communities. Plus, the South
20	Fresno district would have a solid Latino CVA CVAP of
21	working class and rural Latinos. Thank you for your hard
22	work.
23	PUBLIC COMMENT MODERATOR: Thank you so much. And
24	right now we will have caller 6511. And up next after
25	that will be caller 6472. Caller 6511, if you'll please

1	follow the prompts to unmute by pressing star 6. The
2	floor is yours.
3	UNIDENTIFIED SPEAKER: Good evening, Commissioners.
4	I am calling from the San Fernando Valley, and very
5	simply, I'm requesting that you please keep the Valley
6	together when crafting the legislative districts. In
7	fact, you could make the San Fernando Valley into a
8	couple of majority Latino VRA districts to represent the
9	community fairly.
10	My community just wants you all to be focused on
11	this critical matter because we have unique needs here in
12	Los Angeles and we need our representatives to be a
13	hundred percent invested in the San Fernando community
14	proper (audio interference) Valley. So please listen to
15	all the callers asking for this and keep the San Fernando
16	Valley together while making it into two majority Latino
17	VRA districts, a huge community of interest in the State
18	of California. And I thank you all for your time and
19	work on this matter.
20	PUBLIC COMMENT MODERATOR: Thank you so much. And
21	right now we will have caller 6472. And up next after
22	that will be caller 6188. Caller 6472, if you'll please
23	follow the prompts ope. The floor is yours.
24	UNIDENTIFIED MALE SPEAKER: Yeah. Hi. Thank you,
25	Commissioners, first and foremost. Oh yeah. Thank you



<pre>1 so much for all your work on kind of this Herculean t 2 So again, I wanted to thank you for for all that 3 you're doing there in drawing these lines. 4 My name is Jesse (ph.). I am born and raised in 5 West Anaheim, went to Cal State Fullerton, live in 6 Anaheim, have a young son in Anaheim, clearly have ro</pre>	
<pre>3 you're doing there in drawing these lines. 4 My name is Jesse (ph.). I am born and raised in 5 West Anaheim, went to Cal State Fullerton, live in</pre>	
4 My name is Jesse (ph.). I am born and raised in 5 West Anaheim, went to Cal State Fullerton, live in	
5 West Anaheim, went to Cal State Fullerton, live in	
	ots
6 Anaheim, have a young son in Anaheim, clearly have ro	ots
7 to this community and is dedicated to this community.	
8 I'm calling just to kind of reiterate what a lot of o	ther
9 speakers kind of from this area discuss, and that is	
10 really trying to keep as much of Fullerton together a	nd
11 joining Fullerton with West Anaheim as its own Assemb	ly
12 district and then Santa Ana as its own.	
13 Considering these are major population centers,	they
14 rightfully kind of deserve their own, and they would	
15 still be kind of Voting Rights Act district compliant	
16 So then with that, just to reiterate one more time, w	e'd
17 like to have I think it's best to have an Assembly	
18 district with West Anaheim kind of supplemented by	
19 Fullerton and Santa Ana as its own. But thank you so	
20 much for your time and have a great evening.	
21 PUBLIC COMMENT MODERATOR: Thank you so much. A	nd
22 right now we will have caller 6188. And up next afte	r
23 that will be caller 0282. Caller 6188, if you'll ple	ase
24 follow the prompts to unmute by pressing star 6.	
25 UNIDENTIFIED MALE SPEAKER: Hello?	



1	PUBLIC COMMENT MODERATOR: The floor is yours.
2	UNIDENTIFIED MALE SPEAKER: Can you guys hear me?
3	PUBLIC COMMENT MODERATOR: We sure can.
4	UNIDENTIFIED MALE SPEAKER: Thank you. All right.
5	Hi. I'm Brad (ph.). I was raised in Long Beach, and I
6	know you it's been a long night for you guys so I'll
7	just make it quick. I just wanted to share my concerns
8	that part of LA County being washed out by Orange County
9	in the congressional map proposal would kind of drown out
10	the the voices of people of concerns of people in
11	Long Beach. And I I think it's best for both
12	communities if we kept it kept them separate in terms
13	of districting. I thank you guys for what you're doing
14	and have a good night.
15	PUBLIC COMMENT MODERATOR: Thank you so much. And
16	right now we will have caller 0282. And up next after
17	that will be caller 8224. Caller 0282, if you'll please
18	follow the prompts to unmute by pressing star 6. The
19	floor is yours.
20	UNIDENTIFIED SPEAKER: Hello, Commissioners. I'm a
21	resident of Los Angeles County, and I'm concerned that
22	our southern county cities are being washed out in Orange
23	County. Orange County and LA have different ways of
24	live, and it would be a shame to combine our counties in
25	the next decade of congressional maps. There are just



	197
1	too many differences between our communities to justify
2	making places like Long Beach and with Long Long
3	Beach and with Huntington Beach. Thank you for the
4	consideration.
5	PUBLIC COMMENT MODERATOR: Thank you so much. And
6	right now we will have caller 8224. And up next after
7	that will be caller 1031. Caller 8224, if you'll please
8	follow the prompts to unmute by pressing star 6. The
9	floor is yours.
10	UNIDENTIFIED FEMALE SPEAKER: Hi. Can you hear me?
11	PUBLIC COMMENT MODERATOR: We sure can. The
12	floor
13	UNIDENTIFIED FEMALE SPEAKER: Okay.
14	PUBLIC COMMENT MODERATOR: is yours.
15	UNIDENTIFIED FEMALE SPEAKER: Okay. Thank you.
16	Hello, Commissioner. My name is Stephanie (ph.). I'm a
17	longtime resident in Orange County. I'm calling to thank
18	you for what you are doing. I appreciate all your hard
19	work. If you have not heard the recent County Board of
20	Supervisor redistrict map that were approved last week on
21	November 22nd by the Orange County Board of Supervisor
22	that (indiscernible) belong to Westminster, Midway City,
23	(indiscernible) Los Alamitos , portion of (indiscernible)
24	and Huntington Beach. The County had accessed through
25	the social service program (indiscernible) in the county



and the area of (indiscernible) or not. 1 2 This clearly confirmed that the County acknowledged that Huntington Beach does, in fact, belong with Little 3 4 Saigon where they share social service, governmental and 5 healthcare service, and especially education. (Indiscernible) on the Senate map so use that map as a 6 7 guide when you draw the line for Assembly and congressional map in (indiscernible) Huntington Beach. 8 9 Thank you all for listening and happy holiday. Thank you 10 so much. 11 PUBLIC COMMENT MODERATOR: Thank you so much. And 12 right now we will have caller 1031. And up next after 13 that will be caller 4725. Caller 1031, if you'll please 14 follow the prompts to unmute by pressing star 6. The 15 floor is yours. 16 UNIDENTIFIED FEMALE SPEAKER: Good evening, 17 Commissioners. My name is Angela, and I am calling from 18 Lake Arrowhead, which is an unincorporated mountain 19 community in the San Bernardino County National Forest. 20 First of all, I want to thank the Commission for their 21 hard work to ensure that our community is represented in 22 the State Assembly. 2.3 Furthermore, my family and I have lived in Lake 24 Arrowhead for about five years, and I am concerned that 25 we are currently being drawn into a district whose



1	population is in Pasadena, California. I just looked at
2	Google Maps, and it is two hours one way and seventy-two
3	miles to the population center of the Assembly district
4	we have been drawn into.
5	I am requesting the Commission to include Lake
6	Arrowhead with the San Bernardino County High Desert
7	communities of Hesperia, Oak Hills, and Apple Valley. We
8	share similar small-town values, educational needs, rural
9	living, and other (indiscernible) located in San
10	Bernardino Co County. Sorry. Thank you for allowing
11	me to speak on behalf of including Lake Arrowhead with
12	the San Bernardino County High Desert.
13	PUBLIC COMMENT MODERATOR: Thank you so much. And
14	right now we will have caller 4725. And up next after
15	that will be caller 0526. I'd like to ask the public if
16	they could please be sure to speak at a steady pace and
17	take time with county and city names and numbers. It
18	helps our interpreters.
19	Right now, we have caller 4725. If you'll please
20	follow the prompts to unmute by pressing star 6. And one
21	more time, caller with the last four digits, 4725, if
22	you'll please follow the prompts to unmute by pressing
23	star 6. I do apologize, caller ope. There you are.
24	UNIDENTIFIED FEMALE SPEAKER: Hello?
25	PUBLIC COMMENT MODERATOR: The floor is yours.



1	Hello.

2	UNIDENTIFIED FEMALE SPEAKER: Oh. Hi. I'm Morgan,
3	and I'm a Los Angeles resident. I'm concerned that
4	there's talk of combining Long Beach and Orange County
5	into one congressional district. I think that these two
6	districts have pretty different cultures, and I think it
7	would harm Long Beach to combine with Orange County. I
8	believe that the poor city of Long Beach would be greatly
9	harmed by having to weigh the competing interests of the
10	OC cities. And yeah. That's all I wanted to say. Thank
11	you.
12	PUBLIC COMMENT MODERATOR: Thank you so much. And
13	right now we have caller 0526. And then up next after
14	that will be caller 2893. Caller 0526, if you'll please
15	follow the prompts to unmute by pressing star 6. The
16	floor is yours.
17	UNIDENTIFIED MALE SPEAKER: Hello?
18	PUBLIC COMMENT MODERATOR: Hello.
19	UNIDENTIFIED MALE SPEAKER: Hi. My name's Jonathan
20	and I'm from LA County. And I just wanted to say that,
21	like, to be honest, the only things that Long Beach and
22	Seal Beach have in common is the word beach in their name
23	because our community in LA County is reliant on the Port
24	of Long Beach for economic stability. So separating it
25	from the rest of the county in the congressional map



1	hurts us here in LA because this port fuels tens of
2	thousands of jobs in LA, and if it gets taken away in the
3	proposed maps, it'll only add another layer of
4	bureaucracy to keep our area economical afloat. So
5	please keep LA County and Orange County apart. Thank
6	you.
7	PUBLIC COMMENT MODERATOR: Thank you so much. And
8	right now we will have caller 2893. And up next after
9	that will be caller 3889. Caller 2893, if you'll please
10	follow the prompts to unmute by pressing star 6.
11	Caller 2893, if you'll please follow the prompts to
12	unmute by pressing star 6, the floor is yours.
13	UNIDENTIFIED MALE SPEAKER: Hello. Hello. My name
14	is Harry. I live in Fullerton. I've lived here for
15	twenty-two years, and I thank you for this time. I
16	want to ask you not to split Fullerton up into different
17	Assembly districts.
18	We in Fullerton are a very diverse community, but we
19	have common problems. We share the same crumbling roads,
20	the same crumbling water system. We depend on state
21	funding for our solutions to homelessness for our shelter
22	in Fullerton, for preservation of our our library, and
23	for open space in Fullerton in Coyote Hills, and we work
24	together on this. And we we depend on on the
25	same same funding for for these problems. And I

1	want to say I've lived in San Diego County, in L.A.
2	County, and when I moved here twenty years ago, I found
3	out that there's such a thing as North County. When
4	you're north of the 91, you're in in North County.
5	And it's different than than being
6	MR. MANOFF: Thirty seconds.
7	UNIDENTIFIED MALE SPEAKER: south of
8	(indiscernible). We should remain together so that we
9	can work together with our representatives.
10	MR. MANOFF: Fifteen.
11	UNIDENTIFIED MALE SPEAKER: Thank you. Bye-bye.
12	PUBLIC COMMENT MODERATOR: Thank you so much. And
13	right now we will have caller 3889. And up next after
14	that will be caller 1007. Caller 3889, if you'll please
15	follow the prompts to unmute by pressing star 6. The
16	floor is yours.
17	UNIDENTIFIED SPEAKER: Hi. I'm calling about the
18	neighborhoods of Acton and Agua Dolce. I just wanted to
19	say that that we are part of the Santa Clarita Valley,
20	not the Antelope Valley. For many of us here, we shop,
21	work, go to the doctor here in Santa Clarita. We would
22	like to be, and if you could please put us, in the same
23	districts as Santa Clarita Valley. Thank you.
24	PUBLIC COMMENT MODERATOR: Thank you so much. And
25	right now we will have caller 1007. And then up next



	203
1	after that will be caller 5590. Caller 1007, if you'll
2	please follow the prompts to unmute by pressing star 6.
3	The floor is yours. Ope. Caller one ope. There you
4	are again.
5	UNIDENTIFIED MALE SPEAKER: Hi.
6	PUBLIC COMMENT MODERATOR: The floor is yours.
7	Hello.
8	UNIDENTIFIED MALE SPEAKER: My name is hi. My
9	name's Chris, and I'm a resident of Newport Beach. I
10	have an issue with linking up together with Irvine. Our
11	communities are completely different. There's no reason
12	to bring the coastal districts of Orange County and
13	connect us together with the inland areas of Orange
14	County. Coastal Orange County has an economy based
15	around tourism, and our economy's not connected to that
16	of Irvine. Our needs on the coast would be washed away
17	if we get connected to Irvine. Please considered
18	separating Irvine away from the coastal Orange County
19	district.
20	PUBLIC COMMENT MODERATOR: Thank you so much. And
21	right now we will have caller 5590. And then up next
22	after that will be a retry of caller 5944. Caller 5590,
23	if you'll please follow the prompts to unmute by pressing
24	star 6. The floor is yours.
25	MR. KRIZ: Okay. Hello. My name is Father Dennis



1 Kriz. I'm pastor here at St. Philip Benizi Church in 2 southwest Fullerton. Please keep Fullerton intact. Dividing this city into three Assembly districts would 3 4 deprive the city of effective representation in the 5 California Assembly and create a new layer of confusion when trying to coordinate projects between the city and 6 7 now various Assembly members, each representing parts of various other cities as well. 8

9 Assembly members will not necessarily want to 10 support projects that claw outside their districts, and 11 yet the city -- with a city like Fullerton, for instance, 12 will not necessarily be able to locate projects within 13 supportive Assembly members' boundaries. As it is, 14 Orange County is already infamous for the crazy whack-a-15 mole game in which county government and its constituent 16 thirty-five cities each blame each other for inaction. 17 Now, you -- you'll now add this new layer of 18 institutional confusion where a city like Fullerton is 19 represented by three Assembly members but each of those 20 represent -- Assembly members represents several other 21 cities as well. This guarantees a mess that will --22 where everyone will suffer. Even south -- South 23 Fullerton's Latinx residents as the district will now be 24 attached, you know, to a district, you know, dominated by 25 Santa Ana and it's concerns there. Please keep Fullerton

www.escribers.net | 800-257-0885

cribers

1 intact. Thank you.

2	PUBLIC COMMENT MODERATOR: Thank you so much. And
3	right now we will be retrying caller 5944. And then up
4	next after that will be caller 0045. Caller 5944, if
5	you'll please follow the prompts to unmute by pressing
6	star 6. The floor is yours.

7 UNIDENTIFIED SPEAKER: Thank you, Commissioners. Α 8 little break from Orange County here. I just want to 9 talk about the Assembly lines and the VRA district in Bakersfield you guys drew earlier today, just wanted to 10 11 comment the lines you guys did were spot on, pretty much 12 perfect job moving the country club sort of areas out of 13 that VRA district. I hope next week when you guys dig 14 into the congressional seats that you guys match that --15 that same stuff and take those same communities out of 16 the VRA district that -- that's connected to Kings. 17 Also, full disclosure, I'm not from Mono or Inyo, 18 however, I did work there for a very long time, and I'd 19 just like to say the City of Ridgecrest in eastern Kern 20 is very much in the consciousness of that -- that entire 21 There's about 25,000 people there. They actually area. 22 share a community college system together, and there is

23 a -- I forget the name of the mass transit system, but 24 there's a bus system that runs all the way up to Mammoth

25 lakes from Ridgecrest. They do a lot of recreating

1	together and whatnot. So maybe a solution to that
2	problem, give you guys a little bit of wiggle room up to
3	the north that you guys, you know, put Ridgecrest in
4	(indiscernible). So good night. Thank you.
5	PUBLIC COMMENT MODERATOR: Thank you so much. And
6	right now we will have caller 0045. And up next after
7	that will be caller 5138. Caller 0045, if you'll please
8	follow the prompts to unmute by pressing star 6.
9	MR. MENDOZA: Yes.
10	PUBLIC COMMENT MODERATOR: The floor is yours.
11	MR. MENDOZA: Yes. Yes, Commissioner. My name is
12	John Mendoza (ph.). I live here in the City of Pomona in
13	the 35th Congressional District and 20th Central
14	Senate District. And I'm just asking you to, please,
15	keep us, some of the cities that are in the Santa Ana
16	watershed above Prado Dam that extend up to the north
17	hills to the foothills and also inside the Chino Basin
18	cities which include Pomona, Chino, Chino Hills, Ontario,
19	Montclair, those cities all in one district.
20	We have a severe water crisis and it fragments it
21	when we don't have elected officials that are zeroed in
22	on a particular region, you know, dealing with that water
23	issues. That goes up and down the State of California.
24	So I just wanted to put that forward. Recently,
25	Riverside County came under pro protest because they



1	only decided to have one Latino district. I don't I
2	don't know how Chino Hills is going to fit into that if
3	they get shifted over there into the Riverside County.
4	And another issue is that here in Los Angeles with
5	your redistricting process, people are are are
6	saying are are are crafting lines that say let's
7	go fifty miles within from the ocean inland so that, you
8	know, people that have don't have a voice with the
9	ocean could have, you know, a voice. Well, when you
10	start crafting lines, you know, and you put
11	MR. MANOFF: Thirty seconds.
12	MR. MENDOZA: you put these you put these in
13	front of the people, then they the lines, you know,
14	you you fail to start dealing with the the problems
15	in your regions, like, which is going up and down the
16	state with the watersheds, with the the mountain
17	people, and so forth. So
18	MR. MANOFF: Fifteen seconds.
19	MR. MENDOZA: I just wanted to share those
20	comments. Thank you.
21	PUBLIC COMMENT MODERATOR: Thank you so much. And
22	right now we have caller 5138. And then up next after
23	that will be caller 0682. Caller 5138, if you'll please
24	follow the prompts to unmute by pressing star 6. The
25	floor is yours.

www.escribers.net | 800-257-0885

1	UNIDENTIFIED SPEAKER: Good evening, Commissioners.
2	I will not burden you with the congressional discussions
3	on Assembly day, but I I'm sure you guys are all
4	tired, and God bless all of you for your hard work.
5	I'm calling in on, again, San Joaquin on Stanislaus
6	line. I know you kind of worked your way around the San
7	Joaquin district today and the and that you guys took
8	a hard look at the Stanislaus lines. I just wanted to
9	call in because I heard one Commissioner earlier say
10	there was all this testimony on the Assembly and the
11	Senate lines and then, I think, Commissioner Fornicari
12	Fornaciari, you know, caught it that, you know,
13	everything you're hearing out of the Central Valley is
14	is is you know, negative or otherwise, is is the
15	congressional lines.
16	We're we're all very happy with these three seats
17	in particular that are touching San Joaquin and
18	Stanislaus County. Pretty happy with the Senate lines.
19	You know, I mean, I don't anybody got everything they
20	wanted, but everybody got something and it it's common
21	sense. It's contiguous, so we just strongly encourage
22	you, those of us that live on the east side of those
23	counties, to to to keep keep it intact as as
24	much as you can.
25	We all understand that some changes are going to



have to happen and -- and you guys got some stuff that you got to work out, but in the northern part of the Central Valley, you know, the -- the complaints are few for the state lines. We understand you guys got work to do congressionally there, but one doesn't necessarily have to affect the other and -- and I just want be a caller again tonight that says --

MR. MANOFF: Thirty seconds.

8

9 UNIDENTIFIED SPEAKER: -- you guys have done a great 10 job of hearing everybody in the Central Valley, in the 11 northern Central Valley, especially on the state lines. 12 So best of luck the rest of the way and happy holidays. 13 PUBLIC COMMENT MODERATOR: Thank you so much. And 14 right now we will have caller 0682. And then up next 15 after that will be caller 7592. Caller 0682, if you'll 16 please follow the prompts to unmute by pressing star 6. 17 The floor is yours.

18 Hello, Commissioners, I'm UNIDENTIFIED SPEAKER: 19 calling in regards to AD draft ANTELOPE and CD draft 20 AVSCV. I'm a nearly lifelong resident of Palmdale. I 21 understand the immense responsibility that you have, but 22 what happened today to the Antelope Valley's Assembly 23 draft is wrong, and I hope it's not telling of what's to 24 come for our congressional draft based on how often we 25 seem to have the wrench thrown at us. For years,



1	Palmdale and Lancaster have begged to be united. We are
2	quite possibly the most similar cities in California. I,
3	along with a majority of our citizens, am begging you to
4	keep the Antelope Valley completed united.
5	Regarding our congressional draft, please just leave
6	it alone. It is exactly what the Antelope Valley and
7	Santa Clarita Valley have been asking for nearly a
8	decade. A large majority of public comments have been in
9	support of the draft, and I agree. Many of the people
10	who keep calling in from Simi Valley are only asking to
11	be kept with Santa Clarita, in part, due to political
12	grievances that the current congressman has made very
13	public. Simi Valley sits in a different county and is
14	fifteen miles from Santa Clarita.
15	Also, contrary to what a previous caller said, they
16	are, in fact, very different as far as demographics
17	speak. Why should we allow Simi Valley as a
18	gerrymandered enclave of AVSCV? They deserve no special
19	treatment yet continue to get it. Simi Valley drowns out
20	the voices of BIPOC in the Antelope Valley, and it's not
21	fair. They are an outlier in every way, including from
22	our Santa Clarita Valley brothers and sisters.
23	Please stop allowing Simi Valley, a wealthy, white,
24	Ventura County community, to to dictate the the
25	issues of black, indigenous, and people of color in north



1	LA County. It's downright racist and we've put up with
2	it for too long. No more. Thank you, Commissioners, and
3	thank you, interpreter, for your hard work and happy
4	holidays.
5	PUBLIC COMMENT MODERATOR: Thank you so much. And
6	right now we will have caller 7592. And up next after
7	that will be caller 8571. Caller 7592, if you'll please
8	follow the prompts to unmute by pressing star 6. The
9	floor is yours. And one more time, caller 7592, if
10	you'll please follow the prompts to unmute by pressing
11	star 6. The floor is yours.
12	UNIDENTIFIED SPEAKER: Good evening, everybody. The
13	draft State Assembly and congressional districts for
14	Santa Clara County should be improved. In regards to
15	State Assembly redistricting, the Golden Triangle area of
16	San Jose's divided between two districts. While West
17	Valley communities Campbell and Saratoga are in the South
18	Peninsula district, West Valley communities Los Gatos and
19	Monte Sereno are in another district.
20	The Franklin-McKinney school district area is is
21	split between two districts. It should be completely in
22	the ALUMROCK district. The ALUMROCK district, however,
23	should not include the Rose Garden neighborhoods. It
24	should, however, include the Latinx-majority Gardner
25	neighborhood. I should mention that there is a multi-



1	group proposal for the ALUMROCK district, however, I
2	cannot support this particular proposal, in part, because
3	it splits the various neighborhoods of San Jose. It'll
4	also split the Franklin-McKinley School District area.
5	I hope to send my proposals as far as State Assembly
6	and congressional for Santa Clara County, hopefully, in
7	the next day or two. And in regards to congressional
8	districting for Alhambra, Monterrey Park, North El Monte,
9	Rosemead, and South San Gabriel, one possibility would be
10	for these communities to be in CD 210. In exchange,
11	areas that are in the Kern CD 210 could be transferred to
12	the CD, I believe, it's CORINA (ph.) district, but
13	I'll I'll try to send the the info in writing
14	MR. MANOFF: Thirty seconds.
15	UNIDENTIFIED SPEAKER: within the next day or
16	two. Thank you so much and have a good evening.
17	PUBLIC COMMENT MODERATOR: Thank you so much. And
18	right now we will have caller 8571. And up next after
19	that will be caller 9835. Caller 8571, if you'll please
20	follow the prompts to unmute by pressing star 6. The
21	floor is yours.
22	MR. BOWMAN: Commissioners, my name is Chris Bowman
23	(ph.). Can you hear me?
24	PUBLIC COMMENT MODERATOR: We sure can.
25	MR. BOWMAN: Hello? Okay. Great.



PUBLIC COMMENT MODERATOR: Yes. Hello.

2 MR. BOWMAN: I served in the same capacity that you did in 1995 in San Francisco when we drew the district 3 4 lines for supervisorial districts which have been in 5 place since 2000, so I don't envy your task. I've been looking through the public comment section, over 32,000 6 7 individual public comments. That's a lot to go through. 8 I submitted a twenty-three district -- Assembly 9 district plan which covers thirty-four counties from 10 north of San Joaquin and Tuolumne County all the way to 11 the Oregon border. And the twenty-three districts are 12 completely contained within those thirty-four counties 13 with the exception of the eastern communities of Contra 14 Costa County which are next to San Joaquin County. You can -- at 32167, that's the comment number on your 15 16 website. 17 Unfortunately, I was not able to get the maps. I 18 submitted the maps on the 24th through the statewide 19 database but was not able to wed my comments with the 20 maps, so hopefully, the staff will be able to let you see 21 It addresses a number of the issues that the plan. 22 you've been dealing with and wrestling with, including 2.3 the issue about what to do with Tahoe and --24 MR. MANOFF: Thirty seconds. 25 MR. BOWMAN: -- and the central Sierra. You can

213

cribers

1	add in my district, you there's enough room to add
2	Inyo and Mono to it. I don't know why you would want to
3	do it because the highway's the overpass or rather
4	the
5	MR. MANOFF: Fifteen seconds.
6	MR. BOWMAN: pass is closed sometimes six to
7	eight months. But please take a look at my plan. It's
8	32167. Ask the staff to show you the maps. I think
9	you'll like what you see. Thank you very much.
10	PUBLIC COMMENT MODERATOR: Thank you so much. And
11	right now we have caller 9835. And up next after that
12	will be caller 3018. Caller 9835, if you'll please
13	follow the prompts to unmute by pressing star 6. The
14	floor is yours.
15	UNIDENTIFIED SPEAKER: Hi. Thank you for taking my
16	call and thank you for the work you're doing. I
17	apologize for any ambient noise. I'm fighting my commute
18	on the 5 South right now, as I'm sure many people are. I
19	wanted to call I know we're working on Assembly lines
20	this week, but ahead of congressional lines next week,
21	which I think is is the plan, I wanted to talk about
22	Orange County and the City of Irvine.
23	Irvine's the second largest city in the county and
24	it all the various neighborhoods are all very similar
25	to each other unlike some other cities it's size. I'm



1	asking the Commission to consider keeping Irvine
2	contiguous in the congressional lines instead of
3	splitting it up amongst multiple lines. That's all I've
4	got. Thank you so much. I hope you guys have a great
5	evening.
6	PUBLIC COMMENT MODERATOR: Thank you so much. And
7	right now we've got three caller 3018. And up next
8	after that will be caller 2003. Caller 3018, if you'll
9	please follow the prompts to unmute by pressing star 6.
10	And one more time, caller 3018, if you'll please
11	follow the prompts to unmute by pressing star 6. I do
12	apologize, caller 3018. There appears to be some type of
13	connectivity issue for you at the moment, but I will come
14	back to you.
15	And right now, we'll go to caller 2003. And up next
16	after that will be call-in user 1. Caller 2003, if
17	you'll please follow the prompts to unmute by pressing
18	star 6.
19	UNIDENTIFIED FEMALE SPEAKER: Good evening.
20	PUBLIC COMMENT MODERATOR: The floor is yours.
21	UNIDENTIFIED FEMALE SPEAKER: Thank you. Good
22	evening, Commissioner and public. My name is Sarissa
23	(ph.), and I live in the San Fernando Valley. I'm
24	disappointed to see that we still don't have our own
25	respective VRA districts here in San Fernando. Numerous



1 people have called to ask for us -- our own pair of 2 majority Latino VRA districts to equitably represent our 3 community here. We need you to focus on this matter and 4 not jeopardize our community of interest. 5 Other groups like VICA have called in the past to ask you all to make these districts for us and keep the 6 7 San Fernando Valley together when making these maps. Ιt makes sense for us, and I know I'm not the only one who 8 9 feels this way. Commissioners, please listen to all of 10 the Latinos speaking to you when we ask you to create 11 these VRA districts for the Valley. Thank you for your 12 time and have a wonderful evening. 13 PUBLIC COMMENT MODERATOR: Thank you so much. And right now we will have caller -- call-in user 1. And up 14 15 next after that will be caller 3422. Call-in user 1, if 16 you'll please follow the prompts to unmute by pressing 17 star 6. The floor is yours. 18 MS. ZALIS: Hi, Commissioners. My name is Kelly 19 Zalis (ph.). I'm from Newberry Springs, which is in the 20 San Bernardino County High Desert. I just want to say 21 that I was really frustrated today watching you guys 22 split up the High Desert. I'm concerned that this a 23 pattern, and it really seems like you have consistently 24 been using rural areas in our county as population grabs 25 for Los Angeles County, areas like Alta Loma, Lake

www.escribers.net | 800-257-0885

cribers

1 Arrowhead, Wrightwood, and now the High Desert are being 2 drawn into Los Angeles districts that we have to drive 3 outside the district to get the population bases. 4 I just want to respectfully remind the Commissioner 5 that you are not the LA County Redistricting Commission. You are supposed to work for the whole state, and our 6 7 region is one of the fastest growing in the state. Our 8 voices should be growing and not be sacrificed for LA 9 County. Please work to give the Inland Empire and rural 10 counties like mine a voice and thank you for your work. 11 PUBLIC COMMENT MODERATOR: Thank you so much. And 12 right now we will have caller 3422. And up next after that will be caller 6058. I'd like to invite those that 13 14 have called in and not spoke this evening to please press 15 star 9 to raise your hand in case you wish to give 16 comment. And now we'll got to caller 3422. If you'll 17 please follow the prompts to unmute by pressing star 6. 18 The floor is yours. 19 UNIDENTIFIED SPEAKER: Hi. Good evening. Can you 20 hear me? 21 PUBLIC COMMENT MODERATOR: We sure can. 22 UNIDENTIFIED SPEAKER: Perfect. Good evening. Ι 23 definitely have -- have been listening in to the conversation. I was listening the conversation around 24 25 the Coachella Valley last night. Here's the deal. You

www.escribers.net | 800-257-0885

cribers

1	are drawing an artificial line splitting the Latino
2	community. You are artificially splitting Indio, which
3	is sixty-nine percent Latino, from Thousand Palms and
4	Cathedral City, which are fifty-nine percent Latino.
5	You are artificially deciding the community
6	protected under the Voting Rights Act should have their
7	vote diluted. You're artificially deciding which cities
8	are part of the Latino community versus listening to the
9	Latino community itself. You are artificially deciding
10	the rights of the wealthy and that they should be placed
11	ahead of those of the of the vulnerable. The whole
12	point of the VRA is to give those communities like mine
13	the strongest opportunity to vote in those who represent
14	our interests. Do not lose sight of the course. Thank
15	you.
16	PUBLIC COMMENT MODERATOR: Thank you so much. And
17	right now we will have caller 6058. And up next after
18	that will be caller 3018 as a retry. Caller 6058, if
19	you'll please follow the prompts to unmute by pressing
20	star 6, the floor is yours.
21	UNIDENTIFIED SPEAKER: Hello? Yes. I live in the
22	City of Cypress for over twenty-five years, and I'm
23	speaking on behalf of many residents of Cypress. The
24	City of Cypress has a strong connection with the cities
25	of Los Alamitos, Seal Beach, Rossmoor, and we are like

sister cities where we share many common interests, we shop at each other's cities, attend each other's festivals and churches, sports activities. The cities re so intertwined we don't know where one -- one ends and the other one starts. Los Alamitos cross over with Cypress or many Cypress kids go to Los Alamitos school and vice versa.

So I'm asking if you to please keep the City of 8 9 Cypress together with its sister cities and community of 10 interest, Los Alamitos, Seal Beach, Rossmoor, as well as 11 Huntington Beach. I'm also requesting the Commissioners 12 to please not break the county line between Orange and LA 13 County and keep Long Beach and Orange County separate. 14 They are way too different and one has nothing in common with each other, and they don't belong in the same 15 16 district. Mingling them together will -- will be 17 detrimental to Orange County and Long Beach. Thank you. 18 PUBLIC COMMENT MODERATOR: Thank you so much. And 19 right now we will have caller four -- oh, I apologize. 20 We have caller 3018 mas a retry. And up next after that 21 will be caller 4379. Caller 3018, if you'll please 22 follow the prompts to unmute by pressing star 6. The 23 floor is yours. 24 UNIDENTIFIED SPEAKER: Thank you. Good evening,



www.escribers.net | 800-257-0885

cribers

Thank you, all, for let me speak on the

25

Commissioners.

1 issue of San Fernando Valley's VRA districts. I've heard 2 numerous people and groups call in before asking you all to give the San Fernando Valley two majority Latino 3 4 Assembly districts and I'm still waiting to see them. 5 What am I missing? I don't understand why the Antelope Valley's 6 7 Assembly districts have been rearranged, for example, while the San Fernando Valley still does not have 8 9 equitable representation for Latinos. Latinos here are a 10 huge community of interest and we long to see proper 11 representation. Please listen us and keep the San 12 Fernando Valley whole while creating two VRA districts 13 like the one that (indiscernible) brought forth to you 14 Thank you, Commissioners, for your time and please all. 15 do this for the Valley. 16 PUBLIC COMMENT MODERATOR: Thank you so much. And 17 right now we will have caller 4379. And up next after 18 that will be caller 5552. Caller 4379, if you'll please 19 follow the prompts to unmute by pressing star 6. The 20 floor is yours. 21 UNIDENTIFIED SPEAKER: Hi. I'm a resident of LA 22 County, and I am concerned that the Commission will try 23 to link more of our county with our neighbors to the 24 south in Orange County. I've lived in LA for years, and 25 I can tell you that our lifestyles differ tremendously,



1	so please keep Long Beach with the rest of LA and out of
2	OC. Thank you.
3	PUBLIC COMMENT MODERATOR: Thank you so much. And
4	right now we will have caller 5552. And up next after
5	that will be caller 3241. Caller 5552, if you'll please
6	follow the prompts to unmute by pressing star 6. The
7	floor is yours.
8	UNIDENTIFIED MALE SPEAKER: Hello. Good evening.
9	My name is Griffin (ph.) and I am calling in regards
10	requesting that we keep Irvine whole and separated from
11	the coastal region of Orange County. Irvine is better
12	suited to stay in the inland part of Orange County as it
13	has very different needs than places like Newport Beach.
14	The economies are not connected at all. These connect
15	these communities should be able to keep their autonomy.
16	Combining them together will put both regions at a
17	disservice. Thank you for listening and have a nice
18	night.
19	PUBLIC COMMENT MODERATOR: Thank you so much. And
20	right now we will have caller 3241. And up next after
21	that will be caller 5410. Caller 3241, if you'll please
22	follow the prompts to unmute by pressing star 6. The
23	floor is yours.
24	UNIDENTIFIED SPEAKER: Hi there. I I've
25	called I've been listening to this Commission for a

while now today, and I'm hearing the same thing that I'm concerned about is that Orange County might be looped in with Long Beach in the coastal district and that doesn't make any sense. And then we've seen consensus so far of people calling from Long Beach worried that OC would drown out their voices when we're concerned about the exact opposite happening.

So with that consensus, you know these communities 8 9 are completely incompatible to be looped in together, and 10 so keeping LA and Orange County separate is the best 11 decision you can make because it just makes sense, you 12 know? Why loop in two areas that have almost nothing in 13 common together? So that's -- that's what I wanted to 14 say is that these communities are incompatible and 15 there's just mutual consensus on both sides of the aisle, 16 LA and Orange, on this issue.

PUBLIC COMMENT MODERATOR: Thank you so much. And right now we will have caller 5410. And up next after that will be caller 2931. Caller 5410, if you'll please follow the prompts to unmute by pressing star 6. The floor is yours.

22 UNIDENTIFIED SPEAKER: Hi. I was just calling to --23 just as a reminder to point out to the Commissioners that 24 the negative comments you've been hearing about 25 Stanislaus County and -- and the Modesto area tonight



1	are they're really focused on the congressional map,
2	and these negative comments are not focused on tonight's
3	focus, which is the State Assembly and and the Senate
4	maps.
5	The you know, really, the Assembly maps are
6	are fine just the way they are. You guys have listened
7	to us. You've heard the people of Stanislaus and San
8	Joaquin, and you've heard our needs and our request
9	for for the Assembly maps, and the lines that you have
10	currently, they they provide us with the appropriate
11	representation for our community. And I know that you
12	guys have worked really hard on these maps, and and
13	you I really feel like you've done a great job.
14	So please keep the map you have and leave Stanislaus
15	and and San Joaquin Assembly drafts just the way they
16	are. I really feel that, you know, we often get
17	overlooked here in the Central Valley, but with these
18	State Assembly maps, they actually make me feel like our
19	community has actually been heard and and that means a
20	lot. So I just wanted to thank you all for for your
21	hard work and your late nights and thank you for hearing
22	me out.
23	PUBLIC COMMENT MODERATOR: Thank you so much. And
24	right now we will have caller 2931. And up next after
25	that will be caller 9805. Caller 2931, if you'll please

1	follow the prompts to unmute by pressing star 6. The
2	floor is yours.
3	UNIDENTIFIED SPEAKER: Hello, Commissioner. I
4	haven't called before and I have new information that I
5	want to share. I want to bring to your attention on
6	Orange County (indiscernible) article yesterday that
7	talking about redistrict and have (indiscernible) from
8	residential the suggestion from the community.
9	(Indiscernible) article (indiscernible) up Little Saigon
10	do (indiscernible) Huntington Beach to be considered part
11	of their community.
12	You have done this with the Senator district but not
13	the Assembly and congressional. We are asking again
14	again, we are asking to you to include in either on at
15	least half of north Huntington Beach, entire city of
16	Huntington Beach into our community. For Assembly,
17	remove (indiscernible) and (indiscernible) Euclid Street
18	and up on part of Huntington Beach if part up north
19	(indiscernible) Avenue and Huntington Beach
20	(indiscernible) and up on a part of Huntington Beach
21	(indiscernible) Avenue and Huntington Beach. Little
22	Saigon need to include following city: Huntington Beach,
23	Westminster, Midway City, Los Alamitos, Rossmoor, Seal
24	Beach, and part of Garden Grove. Thank you for all your
25	time helping with giving Little Saigon two



	225
1	representatives for the next decade and thank you for
2	your hard work on congressional and have a good night.
3	Thank you.
4	PUBLIC COMMENT MODERATOR: Thank you so much. And
5	right now we will have caller 90 9805. And up next
6	after that will be caller 5816. Caller 9805, if you'll
7	please follow the prompts to unmute by pressing star 6.
8	The floor is yours.
9	MR. DODVAN: Good evening. Can you hear me?
10	PUBLIC COMMENT MODERATOR: We sure can.
11	MR. DODVAN: Thank you very much, Commissioner,
12	again, for taking my call. My name is Bobat Dodvan
13	(ph.). I live in Woodland Hills, California for last
14	thirty-seven years. That is in San Fernando Valley. I
15	would like to ask to please consider the proposal
16	submitted by the Valley Industry and Commerce
17	Association, VICA, for Congress.
18	Right now, my own congressional district has Santa
19	Monica in it. That is just amazing. That's way on the
20	other side of the mountain. That should not be there.
21	The VICA map puts Santa Monica back into coastline
22	district and Venice. Also, it puts ninety-two percent of
23	the population of my district the Malibu, San Fernando
24	district, North Mulholland Drive in San Fernando Valley.
25	It keeps also the Northridge together and also unites



West Hollywood with the West Side council -- council of
 the government.

The VICA plan, that is again Valley Industry and 3 4 Commerce Association plan, is a balanced shift that 5 solves the remaining problem of our full district all at once. I would like to thank you again, and I would like 6 7 to ask of you to check out the VICA plan. Thank you. 8 PUBLIC COMMENT MODERATOR: Thank you so much. And 9 right now we will have caller 5816. And up next after 10 that will be caller 8037. And those are my last two 11 hands for the evening. For those that have not spoke 12 this evening, if you please press star 9, this will raise 13 your hand indicating you wish to give comment. Everyone 14 will get a chance to speak but it makes it a little 15 easier to manage. Please press star 9 if you wish to 16 give comment and have not spoke. Caller 5816, if you'll 17 please follow the prompts to unmute by pressing star 6. 18 The floor is yours. 19 UNIDENTIFIED MALE SPEAKER: Thank you. And thank 20 you, Commissioners. My name is JT. I'm a resident of 21 Laguna Niguel and I have been for about twenty years. Ι 22 lived in Orange County for the last thirty-five years.

23 I'm calling to voice my displeasure of having Irvine

24 added to our current district and express my agreement

25 with the Councilman from Irvine in that the Irvine has



1	little in common with the Orange Coney Orange County
2	coast cities and would dilute the issues of both those
3	communities.
4	I've had the privilege of helping underprivileged
5	families and seniors throughout Orange County through a
6	couple of program, volunteer programs, and I've seen the
7	services that that they provide, and firsthand,
8	they're extremely different. The needs of the coastal
9	and the needs of the inland communities are markedly
10	different.
11	There's also been testimony throughout this
12	Commission and this hearing about keeping Irvine whole.
13	I'm in complete agreement with keeping Irvine whole. The
14	only that is accessible is if Irvine is made the focal
15	city of in the district that does not involve those
16	coastal cities. The coastal cities have common issues,
17	common problems, common habitats of interest, and we
18	would like to keep those respected and considered when
19	when redistricting.
20	MR. MANOFF: Thirty seconds.
21	UNIDENTIFIED MALE SPEAKER: So thank you very much
22	and please keep the the coastal cities in together.
23	Thank you. Bye.
24	PUBLIC COMMENT MODERATOR: Thank you so much. And
25	right now we will have caller 8037. And up next after



1	that will be caller 6789. Caller 8037, if you'll please
2	follow the prompts to unmute by pressing star 6. The
3	floor is yours.
4	UNIDENTIFIED SPEAKER: Hi. I'm calling about the
5	SEALBREA district and the coastal Orange County district.
6	At one point, the Commission discussed how it was
7	important to keep these districts compact yet the
8	SEALBREA district is quite the opposite. I think it
9	would make sense to build an actually compact district
10	that includes Seal Beach, Los Alamitos, Rossmoor, Little
11	Saigon, and Huntington Beach. There's really no reason
12	to separate these neighboring cities and keeping them
13	keeping them together would really better empower the
14	Vietnamese voters in these cities. I think the
15	Commission should focus on this change in the next map.
16	Thank you.
17	PUBLIC COMMENT MODERATOR: Thank you so much. And
18	right now we will have caller 6789. And up next after
19	that will be caller 0247. Caller 6789, if you'll please
20	follow the prompts to unmute by pressing star 6. The
21	floor is yours.
22	MR. TRAN: Good evening, Commissioners. My name is
23	Vincent Tran. I'm a resident of Palm Valley, and I'm
24	part of VietRISE, a nonprofit organization based in
25	Garden Grove. So we implore you to keep West Santa Ana

1	west of the Santa Ana River with the neighboring Little
2	Saigon cities of Westminster, Garden Grove, and Fountain
3	Valley in both the congressional and State draft maps
4	similar to the layout of the Assembly draft map.
5	There's a large concentration of Vietnamese living
6	is West Santa Ana for a predominantly mobile home
7	residents, seniors, and low income. The large
8	concentration of mobile homes within West Santa Ana
9	should be keep together with Westminster and Garden Grove
10	which also has a large concentration of mobile home parks
11	that are predominantly occupied by Vietnamese residents,
12	and the fac fracturing of these communities into
13	different districts would further weaken their voices and
14	potentially result in the displacement of low-income
15	senior Vietnamese refugee residents.
16	In addition, keeping these cities together also
17	respects the historical growth of Little Saigon whose
18	origin lies in, you know, West Santa Ana and later moved
19	onto Garden Grove and Westminster and Fountain Valley.
20	West Santa Ana continues to be an important gathering
21	place for the Vietnamese community due to a large
22	concentration of Vietnamese churches and temples, many of
23	which were built in the early stages of the development
24	of Little Saigon, and and over the past few months
25	there have been many maps

1

MR. MANOFF: Thirty seconds.

-	
2	MR. TRAN: submitted by the community which shows
3	the Commission can comply with the federal Voting Rights
4	Act in Los Angeles and Orange County while also keeping
5	our communities of interest whole. So please use this
6	map as a roadmap to achieving the balance.
7	MR. MANOFF: Fifteen.
8	MR. TRAN: One last thing to note is, you know, we
9	don't have any common shared interest with Huntington
10	Beach and Newport Beach and Seal Beach, so please keep
11	Little Saigon separate from those coastal cities. Thank
12	you.
13	PUBLIC COMMENT MODERATOR: Thank you so much. And
14	right now we will have caller 0247. And up next after
15	that will be caller 3434. Caller 0247, if you'll please
16	follow the prompts to unmute by pressing star 6. The
17	floor is yours.
18	MR. DE LEON: Hello. Good evening. My name is
19	Manny De Leon. I'm a resident of Irvine, a UC alumni,
20	and a community organizer with the Orange County Asian
21	Pacific Islander Community Alliance, OCAPICA for short,
22	an organization based in Orange County dedicated to
23	centering and uplifting the needs of the AAPI community
24	in Irvine. I'm also personally organizing with the
25	overlooked but significant population of Filipino-

230

ecribers

1 Americans in and around Irvine.

2	I'm here tonight to comment on yesterday's
3	discussion about breaking up communities of interest in
4	Orange County. Irvine is one of the fastest growing
5	cities in the state which has been fueled by ongoing
6	growth by its immigrant communities. With a growing
7	number of Asian American Pacific Islander and AMEMSA
8	residents, the City of Irvine has similar communities to
9	the City of Tustin and also how to an emerging low-income
10	population with needs similar to those of the Latinx
11	communities in Costa Mesa.
12	And the proposed draft Assembly map addresses and
13	respects these communities of interest and we ask to
14	please not break them up. Numerous maps submitted by the
15	community have demonstrated that the Commission can
16	comply with the federal Voting Rights Act in Los Angeles
17	and Orange Counties while keep key communities of
18	interest like Irvine and Costa Mesa together. Please
19	consider integrating the aspects of the of the
20	submitted maps to comply with the VRA with centering the
21	voices and needs of our communities. Again, thank you so
22	much for all the work you've done and good night.
23	PUBLIC COMMENT MODERATOR: Thank you so much. And
24	right now we're going to caller 3434. And then up next
25	after that will be caller 4852. Caller 3434, if you'll



1	please follow the prompts to unmute by pressing star 6.
2	The floor is yours.
3	UNIDENTIFIED MALE SPEAKER: Hello, ma'am. Can you
4	hear me?
5	PUBLIC PUBLIC COMMENT MODERATOR: We sure can.
6	UNIDENTIFIED MALE SPEAKER: Yes. Okay. Thank you.
7	So hello. How okay. So my name is Gino. I live in
8	Simi Valley, and I'm calling you to please keep Simi
9	Valley in the same district as Santa Clarita when making
10	these next legislative maps. A lot of people have called
11	asking for us not to be with Santa Clarita because we're
12	in separate counties. I even heard a previous caller
13	talk about how it was white people controlling
14	indigenous, black, and Hispanic communities when, in
15	fact, that is not true.
16	Simi Valley actually has a very diverse community,
17	way might way more diverse than any of the other
18	communities in Ventura County and way more similar to the
19	demographics of Palmdale, Lancaster, and Santa Clarita.
20	Simi Valley actually has a twenty-eight percent Hispanic
21	population compared to other cities like Calabasas which
22	only has eight percent Hispanic population. So what he
23	said is just flat-out wrong and Simi Valley deserves to
24	be with the other diverse groups in the Antelope Valley
25	and Santa Clarita region.

	255
1	Also, we don't have a lot of in common with
2	Agoura Hills, Calabasas, and Malibu. Even though those
3	happen to be in LA County, it doesn't make sense because
4	they're on that we we aren't near them. We're on
5	the outskirts of the City
6	MR. MANOFF: Thirty seconds.
7	UNIDENTIFIED MALE SPEAKER: of Los Angeles, and
8	we are not one of these coastal communities. So my case
9	to you is to please keep Simi Valley and Santa Clarita in
10	the same district and not to put us with these other
11	communities on the coastline. Thank you.
12	PUBLIC COMMENT MODERATOR: Thank you so much. And
13	at this time, I'd like to give caller 4852 an opportunity
14	to speak. Please follow the prompts to unmute by
15	pressing star 6. The floor is yours.
16	UNIDENTIFIED SPEAKER: Hi, Commissioners. I'm I
17	live in north San Fernando Valley, and I'm the president
18	of Global Punjabi Forum, and I am part of the large Sikh
19	community in San Fernando Valley. We have four Gurdwara
20	and one temple here. The San Fernando Valley should be
21	majority Valley district. You have mostly done that
22	already, so I wish to say thank you. In fact, you draw
23	three good majority Valley district.
24	One district contains Burbank and Glendale. One
25	district contain east Valley, east San Fernando Valley.

1	And the third district contain Valley west and some San
2	Fernando Valley. And if you can correct one thing,
3	please do not put Santa Monica in San Fernando Valley
4	with the San Fernando Valley. Santa Monica by the ocean
5	should be district with the ocean community. The San
6	Fernando Valley sorry Valley Industry Industry and
7	Commercial Association has a plan to contain Santa Monica
8	with the coast
9	MR. MANOFF: Thirty seconds.
10	UNIDENTIFIED SPEAKER: and keep (indiscernible)
11	with the San Fernando Valley. Please keep San Fernando
12	Valley from the separate from the Santa Monica
13	completely separate. This is very
14	MR. MANOFF: Fifteen.
15	UNIDENTIFIED SPEAKER: important. Thank you.
16	Thank you much, please. Thank you.
17	PUBLIC COMMENT MODERATOR: Thank you so much. And
18	Chair, at this time, that was our last caller.
19	CHAIR TOLEDO: Thank you so much, Katy, for
20	PUBLIC COMMENT MODERATOR: You're welcome.
21	CHAIR TOLEDO: for everything you do, and
22	Kristian and all staff, and the public, of course, for
23	keeping us for providing the the feedback and the
24	guidance that you have provided, the testimony.
25	We will continue tomorrow at 11 a.m. We'll be



	233
1	continuing on in our visualizations and moving moving
2	north. I we will have some visualizations back from
3	our line drawers, and we are focused we will be
4	looking at those and reviewing those as we continue to
5	move on through our maps. So we will look forward to
6	seeing you all tomorrow, 11:00. And thank you and have a
7	good evening.
8	(Whereupon, the Review Public Input/Line
9	Drawing Meeting meeting adjourned at 7:41 p.m.)
10	
11	
12	
13	
14	
15	
16	
17	
18	
19	
20	
21	
22	
23	
24	
25	

	236
1	CERTIFICATE OF REPORTER
2	
3	I do hereby certify that the testimony in the
4	foregoing hearing was taken at the time and place therein
5	stated; that the testimony of said witnesses were
6	reported by me, a certified electronic court reporter and
7	a disinterested person, and was under my supervision
8	thereafter transcribed into typewriting.
9	And I further certify that I am not of counsel or
10	attorney for either or any of the parties to said hearing
11	nor in any way interested in the outcome of the cause
12	named in said caption.
13	IN WITNESS WHEREOF, I have hereunto set my hand this
14	19th day of December, 2021.
15	
16	
17	
18	Claudin Metayer
19	CLAUDINE METOYER, Court Reporter
20	
21	
22	
23	
24	
25	
	escribers

	237
1	CERTIFICATE OF TRANSCRIBER
2	
3	I do hereby certify that the testimony in the
4	foregoing hearing was taken at the time and place therein
5	stated; that the testimony of said witnesses were
6	transcribed by me, a certified transcriber and a
7	disinterested person, and was under my supervision
8	thereafter transcribed into typewriting.
9	And I further certify that I am not of counsel or
10	attorney for either or any of the parties to said hearing
11	nor in any way interested in the outcome of the cause
12	named in said caption.
13	I certify that the foregoing is a correct
14	transcript, to the best of my ability, from the
15	electronic sound recording of the proceedings in the
16	above-entitled matter.
17	
18	
19	December 19, 2021
20	TRACI FINE, CDLT-169
21	
22	
23	
24	
25	
	ecribers
	www.escribers.net 800-257-0885