STATE OF CLIFORNIA

1

CITIZENS REDISTRICTING COMMISSION (CRC)

In the matter of:

REVIEW VISUALIZATIONS/LINE DRAWER DIRECTION MEETING

Southern California

MONDAY, DECEMBER 6, 2021

1:02 p.m.

Reported by:

Peter Petty

APPEARANCES

<u>Commissioners</u> Pedro Toledo, Chair Jane Andersen, Vice Chair Isra Ahmad, Commissioner Linda Akutagawa, Commissioner Alicia Fernandez, Commissioner Neal Fornaciari, Commissioner J. Kennedy, Commissioner Antonio Le Mons, Commissioner Sara Sadhwani, Commissioner Patricia Sinay, Commissioner Derric Taylor, Commissioner Trena Turner, Commissioner Angela Vazquez, Commissioner Russell Yee, Commissioner

Staff

Alvaro Hernandez, Executive Director Ravindar Singh, Administrative Assistant Anthony Pane, Chief Counsel Fredy Ceja, Communications Director Marcy Kaplan, Outreach Manager

<u>Technical Contractors</u> Kristian Manoff, AV Technical Director/Comment Moderator

Line Drawing Team

Karin Mac Donald, Statewide Database Jaime Clark, Line Drawing Team Andrew Drechsler, Q2 Data Research, LLC Sivan Tratt, HaystaqDNA Kennedy Wilson, Q2 Data & Research, LLC Tamina Ramos Alon, Line Drawing Team

VRA Counsel Strumwasseer & Woocher Salvador Perez, VRA Counsel Dale Larson, VRA Counsel David Becker, VRA Counsel

ALSO PRESENT:

<u>Public Comment</u> Nancy Stephanie Walton, Rockridge District Association Thomas Sanchez Eunice Song, KAC Stuart Waldman, VICA



Victor Florez Ruben Perez Nico Nagel Linora C. Chris Kim Ben Marta Medina Ryan Elyssa [Unintelligible to Reporter] Rodriguez Shannon Roth Amara Mike Carroll, City of Irvine Michael Valare Douglas Jones Jesse Marquez Vito Triglia Alex Valendres Amy Jester Susan Smith Don Robin McDonald Tam Jones Kimberly Rashad A Molly Cohen Chris Isaac Vanessa Vo Patrick Miller [Unintelligible to reporter] Ramirez [Unintelligible to reporter] Moreno [Unintelligible to reporter] Gutierrez Edward Barsamian Claudia [Unintelligible to reporter] Ryan John [Unintelligible to reporter] James Woodson, Black Census and Redistricting Hub Rami Ibrahim, PANA Chito Tony Maldonado Renee Christine Nimmers, Black Census and Redistricting Hub Steve Sheldon Yung Tran Randy Nicholson Rondi Werner, Glendale Homeowners Coordinating Council



Dr. Irving Liebowitz Natalie Barbara George Hung Wei, City of Cupertino Unai Montes Jeanine Erikat Andrew David Brewer Dr. Sabrina Sanders Eric Swanson, Hesperia Unified School District Jean Nevon Watson Chris Karen Diaz, CHIRLA Meghan O'Reilly-Green Rahmo Abdi, PANA Pedro Navarro Cruz

	5
INDEX	
	PAGE
Call to Order and Roll Call	4
Public Comment	9
Refinement Discussion	147

1	<u>PROCEEDINGS</u>
2	1:02 p.m. CHAIR TOLEDO: Welcome to the California Citizens
3 4	Redistricting Commission. We are finalizing our maps for
5	the Assembly. Very exciting. We are we have some
6	refinements to look at for various reasons of the state.
0	They should posted all proposals should be posted up
	by now. We will be also looking at next steps, after we
8	finalize the Assembly. And then so I'll be checking
9	in with Commissioner Andersen will be leading that
10	discussion. And with that, let's go to roll call.
11	MR. SINGH: Thank you, Chair.
12	Commissioner Turner.
13	COMMISSIONER TURNER: Here.
14	MR. SINGH: Commissioner Vazquez.
15	COMMISSIONER VAZQUEZ: Here.
16	MR. SINGH: Commissioner Yee.
17	COMMISSIONER YEE: Here.
18	MR. SINGH: Commissioner Ahmad.
19	COMMISSIONER AHMAD: Here.
20	MR. SINGH: Commissioner Akutagawa.
21	COMMISSIONER AKUTAGAWA: Here.
22	MR. SINGH: Commissioner Andersen.
23	VICE CHAIR ANDERSEN: Here.
24	MR. SINGH: Commissioner Fernandez.
25	



1	COMMISSIONER FERNANDEZ: Presente.
2	MR. SINGH: Commissioner Fornaciari.
3	COMMISSIONER FORNACIARI: Here.
4	MR. SINGH: Commissioner Kennedy.
5	COMMISSIONER KENNEDY: Here.
6	MR. SINGH: Commissioner Le Mons.
7	COMMISSIONER LE MONS: Here.
8	MR. SINGH: Commissioner Sadhwani.
9	COMMISSIONER SADHWANI: Here.
10	MR. SINGH: Commissioner Sinay.
11	COMMISSIONER SINAY: Aqui.
12	MR. SINGH: Commissioner Taylor.
13	COMMISSIONER TAYLOR: Aqui.
14	MR. SINGH: And Commissioner Toledo.
15	CHAIR TOLEDO: And I am here, as well.
16	MR. SINGH: Roll call is complete, Chair.
17	CHAIR TOLEDO: And we have a quorum. Thank you.
18	With that, we're going to begin by just checking in
19	with our next chair. So after I after we complete the
20	Assembly, we're going to move forward with the
21	Congressional maps, is my understanding. And so I want
22	to check in with Commissioner Andersen to as she and
23	Vice Chair Kennedy will be leading the next phase. And
24	then also, so we can have a discussion about where we're
25	headed.

Commissioner Andersen.

2	VICE CHAIR ANDERSEN: Thank you, Chair. And yes,
3	I'll be I'll be the chair starting tomorrow and for
4	the rest of the week. And so today is Assembly.
5	Tomorrow we jump into Congressional. And tomorrow we'll
6	actually give you the full, sort of how the week's going
7	to lay out. But basically, there'll be a summary
8	tomorrow of what's going on and we will then jump into
9	the entire Southern California. So we'll review what's
10	going to happen and you'll get all the details at that
11	point. So please keep on tuning in.
12	Anything else you want to say, Commissioner Kennedy?
13	COMMISSIONER KENNEDY: No.
14	VICE CHAIR ANDERSEN: Okay, great. So thank you
15	very much, Chair. That's just a very short and we'll
16	jump into everything tomorrow.
17	CHAIR TOLEDO: Thank you. And I do know that, I
18	think, the final maps committee is also working on a plan
19	and with with the chair and that was part of the
20	discussion that maybe we'll have tomorrow, Commissioner
21	Andersen, or as you work through your process.
22	VICE CHAIR ANDERSEN: Yeah. It yeah. It won't
23	be necessarily a full, you know, blown presentation. But
24	there'll be some changes and things. So we'll give the
25	whole sort of rundown and what happens on try to give



www.escribers.net | 800-257-0885

you an idea of what's going to happen each day, realizing that's -- depending on how things move, the timing of it, it might either move up or move back. But we'll give the whole rundown this next week. But we will start in the South and then move progressively North.

6 CHAIR TOLEDO: Thank you Commissioner Andersen. 7 So with that, I did hear from Commissioners and from 8 the public that, as that we -- that we would like to hear 9 more public comment. So I am going to open up the lines 10 for thirty minutes and we are going to hear public 11 comment from the public on our maps before we hit the 12 road and start working on our iterations -- or rather, 13 refinements for the iterations and hopefully, that will 14 help to give us some additional feedback on these maps. 15 We did receive over -- actually, hundreds and hundreds of 16 written testimony over the last couple of days -- over 17 the weekend. Those have been posted on the Airtable. 18 Commissioners have been reading them all weekend and it's 19 a lot. It's a lot of feedback from all over California. 20 We appreciate it; keep it coming; we will continue to see 21 I know staff is posting it as quickly as they it. 22 possibly can onto the Airtable. But we also want to hear 23 people throughout public testimony form. So we are going 24 to pen the lines for thirty minutes.




Kristian, and let's start hearing public comment.

25

www.escribers.net | 800-257-0885

1	PUBLIC COMMENT MODERATOR: So we will just to
2	clarify, Chair. We will be taking calls until what time,
3	please?
4	CHAIR TOLEDO: We're we're going to be closing
5	the lines in thirty minutes, so the people can get into
6	the queue in the next thirty minutes can will be
7	heard.
8	PUBLIC COMMENT MODERATOR: At what time would you
9	like me to close the lines, please?
10	CHAIR TOLEDO: Okay, 1:37.
11	PUBLIC COMMENT MODERATOR: At 1:37, we will close
12	the lines. Understood.
13	CHAIR TOLEDO: Thank you.
14	So we're giving the public an opportunity to provide
15	public comment on our iterations that we made public
16	yesterday and that we worked through on Saturday. And
17	with that, we will we want to hear from California and
18	hear what they have to say. Also, if if there's any
19	public comment on our schedule for the next couple of
20	weeks, that would be appreciated. As well as, I have
21	been seeing quite a bit of com public comment coming
22	in from community groups asking for to be able to
23	provide comment on the schedule, as well.
24	PUBLIC COMMENT MODERATOR: Just a moment, I will get
25	ready for public comment here. Stand by.



1	In order to maximize transparency and public
2	participation in our process, the Commissioners will be
3	taking public comment by phone. To call in, dial the
4	telephone number provided on the livestream feed. It is
5	877-853-5247. When prompted, enter the meeting ID number
6	provided on the livestream feed. It is 884-6542-9407 for
7	this meeting. When prompted to enter a participant ID,
8	simply press pound.

9 Once you've dialed in, you'll be placed in a queue. 10 To indicate that you wish to comment, please press star 11 nine. This will raise your hand for the moderator. When 12 it's your turn to speak, you'll hear a message that says, "The host would like you to talk; press star six to 13 14 speak". If you'd like to give your name, please state 15 and spell it for the record. You are not required to 16 provide your name to give public comment. Please make 17 sure to mute your computer or livestream audio to prevent 18 any feedback or distortion during your call. Once you're 19 waiting in the queue, be alert for when it is your turn 20 to speak and again, please turn down the livestream 21 volume.

And just double-checking, Chair, are we doing one and a half minutes for public comment? CHAIR TOLEDO: We're doing one and a half minutes,

25 yes.

cnper

1	PUBLIC COMMENT MODERATOR: Thank you.
2	We have a plethora of public who would like to
3	comment. We will be enforcing a one-and-a-half minute
4	time limit, with a warning at thirty seconds and fifteen
5	seconds remaining.
6	Up first, we've got caller 0569, and after that will
7	be caller 7952.
8	Caller 0569, please follow the prompts to unmute by
9	pressing star six. Go ahead.
10	UNIDENTIFIED FEMALE SPEAKER: Hi, thank you. Hi,
11	Commissioners. I am extremely my name is Nancy, and
12	I'm extremely upset to see the Assembly map for Santa
13	Clarita. It makes absolutely no sense. Santa Clarita is
14	the third largest city in the county and it deals with
15	issues distinctly different from the City of Los Angeles,
16	like wild fires and public safety power shutoff. Santa
17	Clarita is surrounded by national forest and it should be
18	in an Assembly district with its neighboring communities,
19	and those who share similar characteristics. Putting
20	Santa Clarita with a white affluent area in this of
21	the City of Los Angeles I believe to be will delete
22	the unique concerns and be and we would be ignored,
23	because they will be focused on a wealthier neighborhood
24	that is almost over an hour away. Please put Santa
25	Clarita in its own Assembly district with its neighbor,



1	and not put Santa Clarita with a wealthy the
2	wealthiest neighborhood of of Los Angeles that will
3	drown out our voices.
4	In addition, I want to add that there doing this
5	will cause an influx of crime, fires, and chaos with the
6	current Assembly map. We can't be properly represented
7	against a large, independent
8	PUBLIC COMMENT MODERATOR: Thirty seconds.
9	UNIDENTIFIED FEMALE SPEAKER: municipality of Los
10	Angeles. The families, businesses, and residents here
11	will suf will suffer with this map and I only hope
12	that you understand that you guys would be the ones to
13	live with this for making this decision. Thank you so
14	much.
15	PUBLIC COMMENT MODERATOR: Up next, we've got caller
16	7925, and after that will be caller 1965.
17	Caller 7925, if you could please follow the prompts
18	to unmute. Go ahead.
19	UNIDENTIFIED MALE SPEAKER: Hi, good afternoon. My
20	name's Ulysses (ph.) and I'm calling today to ask the
21	members of the California Redistricting Commission to
22	please protect the voices of our Latino families in
23	California by restoring the two Latino communities in Los
24	Angeles representing, in particular, the communities of
25	East Los Angeles and Boyle Heights. (Indiscernible) with



www.escribers.net | 800-257-0885

1	the latest maps of iteration there's it would,
2	essentially, suppress the voices of communities that have
3	fought for so long to make sure that the voices of the
4	families that are within those communities have been
5	heard. I believe that restoring those two
6	(indiscernible) those two Latino (indiscernible) would
7	be an insult to the Latino leaders who have fought for so
8	many years to overcome historic gerrymandering efforts
9	that were guided by racist principles to ensure that the
10	voices of these families were not represented in our
11	branches of government, preventing Latino families from
12	making their voices heard on important issues that impact
13	their quality of life, such as environmental justice;
14	access to affordable, sustainable housing; and access to
15	quality education. The Latino
16	PUBLIC COMMENT MODERATOR: Thirty seconds.
17	UNIDENTIFIED MALE SPEAKER: community deserves
18	representation to be in place and we ask you, the
19	Commission, to have the power today to help preserve
20	those voices and help empower those families whose voices
21	need to be heard in Sacramento. And I thank you for your
22	time.
23	PUBLIC COMMENT MODERATOR: Up next, we've got caller
24	1965, and after that will be caller 0141.
25	Caller 1965, please follow the prompts. One more

 time. Caller with the last four digits 1965, if you could please unmute. Go ahead. MS. WALTON: Great. Am I unmuted? PUBLIC COMMENT MODERATOR: You are. Go ahead, the floor is yours. MS. WALTON: Can you hear me, folks? Great, fantastic. Hello, Commissioners. My name is Stephanie Walton and I've been a resident of Oakland's Rockridge neighborhood for seventeen years. I proudly serve as the president of the Rockridge District Association. We
MS. WALTON: Great. Am I unmuted? PUBLIC COMMENT MODERATOR: You are. Go ahead, the floor is yours. MS. WALTON: Can you hear me, folks? Great, fantastic. Hello, Commissioners. My name is Stephanie Walton and I've been a resident of Oakland's Rockridge neighborhood for seventeen years. I proudly serve as the
 PUBLIC COMMENT MODERATOR: You are. Go ahead, the floor is yours. MS. WALTON: Can you hear me, folks? Great, fantastic. Hello, Commissioners. My name is Stephanie Walton and I've been a resident of Oakland's Rockridge neighborhood for seventeen years. I proudly serve as the
5 floor is yours. 6 MS. WALTON: Can you hear me, folks? Great, 7 fantastic. Hello, Commissioners. My name is Stephanie 8 Walton and I've been a resident of Oakland's Rockridge 9 neighborhood for seventeen years. I proudly serve as the
6 MS. WALTON: Can you hear me, folks? Great, 7 fantastic. Hello, Commissioners. My name is Stephanie 8 Walton and I've been a resident of Oakland's Rockridge 9 neighborhood for seventeen years. I proudly serve as the
7 fantastic. Hello, Commissioners. My name is Stephanie 8 Walton and I've been a resident of Oakland's Rockridge 9 neighborhood for seventeen years. I proudly serve as the
8 Walton and I've been a resident of Oakland's Rockridge 9 neighborhood for seventeen years. I proudly serve as the
9 neighborhood for seventeen years. I proudly serve as the
10 president of the Rockridge District Association. We
11 represent and advocate for the small business owners in
12 our district. Unfortunately, in your adjustment for a
13 COI in Emeryville, you split another COI, the Rockridge
14 neighborhood.
15 Rockridge has deep economic connections from our
16 retail district along College Avenue. Rockridge has its
17 very own media market, the Rockridge News, which is hand-
18 delivered to 5,500 homes in our designated neighborhood
19 boundary. Rockridge shares transportation, via the
20 Rockridge BART station, plus bike lanes and bus lines
21 that stretch to Berkeley. Rockridge residents associate
22 themselves as North Oaklanders, meaning our preference
23 would be to stay with the following neighborhoods:
24 Piedmont Avenue, Temescal, Golden Gate, Longfellow,
25 Bushrod, and Santa Fe. These neighborhoods are nestled



1	between Emeryville and Piedmont, and along the Berkeley
2	border. Most importantly, we want to stay unified as
3	North Oakland and we appreciate you taking our request
4	into consideration.
5	PUBLIC COMMENT MODERATOR: Thirty seconds.
6	MS. WALTON: Thank you so much.
7	PUBLIC COMMENT MODERATOR: Up next, we've got caller
8	0141, and after that will be caller 3241.
9	Caller 0141, please follow the prompts. Go ahead.
10	MR. SANCHEZ: Good morning. My name is Thomas
11	Sanchez, and I am a concerned resident from North
12	Hollywood. My community has been continually been split
13	for years and it was looking like the Commission was
14	going to unify us in one district. The Commission gave
15	directions to do that and it was ignored. The North
16	Hollywood community is made up of three LA city council
17	neighborhoods, NoHo West, Hollywood sorry NoHo
18	West, North Hollywood, NoHo Northeast, and NoHo North M-
19	C. We have asked to be put in Toluca Lake and you split
20	our community to a CVAP that serves the community being
21	put with Toluca Lake. We should be with other
22	communities, like Van Nuys and Sun Valley, and I ask that
23	you please unite us and all of our community.
24	Just a note of caution to please be wary of the
25	group VICA that purports to speak for the San Fernando

escribers

1	Valley. It is a collection of corporate businesses and
2	it does not represent the will of our voices and
3	marginalizes the immigrant communities. Their maps are
4	made with no public input and no community engagement.
5	They do not represent the valley.
6	Please use the November draft maps as a base for
7	refinement and don't use the current utilization
8	visualizations which irrevocably wreck the valley and our
9	community ties. Thank you for your time.
10	PUBLIC COMMENT MODERATOR: Thank you. Up next,
11	we've got caller 3241, and after that will be caller
12	2711.
13	Caller 3241, if you could please follow those
14	prompts. Go ahead.
15	UNIDENTIFIED SPEAKER: Can you hear me?
16	PUBLIC COMMENT MODERATOR: We can hear you.
17	UNIDENTIFIED SPEAKER: Hi, there. I'm just calling
18	in on the Congressional maps for Orange County,
19	especially the coastline. It doesn't make any sense to
20	split Orange County's beautiful Cities of LA or San
21	Diego, because none of those communities have anything in
22	common with Orange County. Because LA and Orange County
23	are like two different worlds when it comes to how those
24	communities are operating and how their economies and
25	tourism go. And the same thing with San Diego. I mean,



1	San Diego's not even right there at the border. There's
2	Camp Pendleton and then the San Diego the next San
3	Diego city after San Clemente. So keeping Orange County
4	together, especially the beach cities, and keeping inland
5	cities, because I mean, what does an inland city have in
6	common with a beach city? And so we just want the beach
7	cities to stay together. Thank you for your time.
8	PUBLIC COMMENT MODERATOR: Thank you. And up next,
9	we've got caller 2711. After that will be caller 4201.
10	Caller 2711, the time has come to press star six.
11	Go ahead.
12	MS. SONG: Good afternoon, Commissioners. My name
13	is Eunice Song, and I'm the executive director of the
14	Korean American Coalition - Los Angeles. It's a
15	nonprofit organization in the heart of Koreatown that has
16	advocated for civic and civil rights interests of the
17	Korean American community since 1983. KAC is a member of
18	the Koreatown redistricting task force, as well as a
19	member of the Asian Pacific Policy and Planning Council,
20	which is part of the AAPI and AMEMSA redistricting
21	collaborative.
22	Currently, Koreatown, Lost Angeles, is not kept
23	whole but rather, we are split at every single state
24	level of redistricting. Please unify Koreatown, as
25	referred to in the shape file previously submitted by the

ecribers

1	AAPI and AMEMSA state redistricting collaborative. The
2	COI of Koreatown needs to be kept whole and the community
3	has overwhelmingly supported this, as evidenced by nearly
4	5,000 signatures to unify Koreatown. Even Los Angeles
5	city redistricting has recognized Koreatown, and the
6	council will vote to finalize it this week. We request
7	the same at all state levels.
8	Koreatown is made up of, predominantly, of renters,
9	while the neighboring areas are homeowners, and residents
10	have shared socio and economic
11	PUBLIC COMMENT MODERATOR: Thirty seconds.
12	MS. SONG: characteristics, and have cultural
13	similarities. They go to the same churches, schools, and
14	same shopping centers, and restaurants. Importantly, the
15	AAPI community of the area share policy concerns.
16	Koreatown deserves a single elected official
17	PUBLIC COMMENT MODERATOR: Fifteen.
18	UNIDENTIFIED SPEAKER: as it traditionally has at
19	all state levels. As one of the densest neighborhoods,
20	it does not want its political voice diluted. Please
21	protect our COI by keeping Koreatown whole. Thank you.
22	PUBLIC COMMENT MODERATOR: Thank you. Up next,
23	we've got caller 4201, and after that will be caller
24	3447.
25	Caller 4201, please follow the prompts. Go ahead.

www.escribers.net | 800-257-0885

1	MR. WALDMAN: Hi. Stuart Waldman from VICA,
2	representing all of the San Fernando Valley, except that
3	one guy, I guess. We'd like to suggest some changes,
4	which we've submitted. Woodland Hills and Tarzana are
5	
	part of the Ventura Boulevard Specific Plan and should be
6	in the same district as Encino, Sherman Oaks, and Studio
7	City. So we'd like to see that part moved into the South
8	SFB district. Granada Hills North and South neighborhood
9	councils have a lot in common with Porter Ranch and
10	Chatsworth. We'd like to see those moved into the SFSCV
11	district. Someone in Tujunga neighborhood council is
12	split. We'd like to see united in the East San Fernando
13	Valley district. As well as for population purposes,
14	you'd need to take some population from NoHo and put that
15	in the East SFV. And then, I'm not sure about the
16	iteration in T-1, because it says that it's
17	Congressional, but I think it's Assembly, and I don't
18	know what the population is. But we'd like to see more
19	of Glendale in one district and we thought that you could
20	add another 40,000 Glendale residents into GLENLA.
21	PUBLIC COMMENT MODERATOR: Thirty seconds.
22	MR. WALDMAN: I'm not sure if that's the case (audio
23	interference). But these small changes are consistent
24	with previous maps that you've drawn and serve the valley
25	well. And you know, they're minor and just a I think,



1	a four-district change that would serve people well. So
2	you don't have the weirdness
3	PUBLIC COMMENT MODERATOR: Ten seconds.
4	MR. WALDMAN: that was going on in the current
5	iteration. Thank you.
6	PUBLIC COMMENT MODERATOR: Thank you. Up next,
7	we've got caller 3447, and after that will be caller
8	9157.
9	3447, if you could please follow the prompts. Go
10	ahead.
11	MR. FLORES: Good afternoon. Thank you all for your
12	service to California. My name is Victor Flores. I'm a
13	long-term native resident of Oakland. And just looking
14	at the new iterations of the map, it is concerning to see
15	North Oakland being added into the what is currently
16	the Assembly district 18. For those of you that are not
17	familiar with Rockridge, Temescal, Golden Gate, all of
18	the North Oakland neighborhoods have far more in common
19	with Berkeley. For example, Rockridge is very similar to
20	Claremont and Elmwood in social and economic interests,
21	while the rest of the Northern Oakland neighborhoods are
22	similar to South Berkeley. In fact, there is a long-term
23	tradition of BIPOC folks living in North Oakland and
24	South Berkley, so you have, essentially, one large
25	geographic area with inter-connected families and social



1	networks. You also have transit corridors that run along
2	those neighborhoods that are inter-connected, as well as
3	USC Berkeley students that either live as under-graduates
4	or graduates
5	PUBLIC COMMENT MODERATOR: Thirty seconds.
6	MR. FLORES: in these neighborhoods and remain
7	there. I think Oakland has done is doing good work to
8	build housing and a strong regional economy, so it makes
9	sense to have multiple Assembly members that can take a
10	holistic approach to legislation. So please don't box us
11	in and
12	PUBLIC COMMENT MODERATOR: Ten seconds.
13	MR. FLORES: take away our voice. Thank you.
14	PUBLIC COMMENT MODERATOR: Thank you. Up next,
15	we've got caller 9157, and after that will be caller
16	5825.
17	Caller 9157, if you could please follow the prompts.
18	Go ahead.
19	MR. PEREZ: Thank you, Commissioners, for your
20	service. My name is Ruben Perez, and I am a delegate for
21	the 56th Assembly district. And as a resident of the
22	Coachella Valley, I urge you not to divide our
23	vulnerable, under-served Latino communities. The areas
24	of Desert Hot Springs and Cathedral City belong together
25	with Indio, Coachella and the unincorporated areas



1	further East all the way down to the Imperial Valley. In
2	addition to our natural geographical connection, we share
3	the same community demographics, as well as the economy,
4	access to jobs, housing, schools, and other essential
5	resources. It makes no sense to pair us with areas of
6	the mountain, which with no geographical or cultural
7	connection; or La Quinta, which is entirely different.
8	Please correct this mistake and give our communities our
9	best chance to thrive.
10	Thank you for your work and consideration of
11	community input.
12	PUBLIC COMMENT MODERATOR: Thank you. Up next,
13	we've got caller 5825, and after that will be caller
14	1486.
15	Caller 5825, the time has come to press star six.
16	Go ahead.
17	MR. NAGLE: Hi, my name is Nico Nagle. I'm a
18	resident of Oakland, calling in to just quickly comment
19	on the latest map. I think, as other folks have said, it
20	doesn't really seem to make a whole ton of sense. First
21	of all, in the North Berkeley area, it's breaking up a
22	major COI and you know, it makes those areas of North
23	Oakland. As I said before, have a lot more in common
24	with South Berkeley and Emeryville.
25	In the Southern part of the district, there's also a



1	breaking up of San Leandro. That's a major community
2	that you know, one relies heavily on having their
3	voice together. They rely on things like
4	transportation
5	PUBLIC COMMENT MODERATOR: Thirty seconds.
6	MR. NAGLE: in the area. And the current
7	drafts or the most the latest draft seems like it
8	would really dilute those voices in those communities
9	communities of color down there, as well. So you know,
10	basically but I would urge you to look back on this
11	and
12	PUBLIC COMMENT MODERATOR: Ten seconds.
13	MR. NAGLE: as long as you divide Oakland that
14	keeps North Oakland COI and San Leandro together. Thank
15	you.
16	PUBLIC COMMENT MODERATOR: Thank you. Up next,
17	we've got caller 1486, and after that will be caller
18	9503.
19	Caller 1486, if you could please follow the prompts.
20	One more time for caller 1486. If you could please press
21	star six to unmute. We are ready for your public input.
22	Go ahead. One more time, caller 1486. Please press star
23	six. Go ahead.
24	UNIDENTIFIED FEMALE SPEAKER: Good afternoon. Thank
25	you to the Commission for all your hard work. My name is
	alaribar

1	Leanora C. (ph.). I was born in Rockridge and I'm a
2	long-time resident. I'm urging you to refer to comment
3	33192 that provides a specific geography of the Rockridge
4	boundaries. I'm a signer on that letter, but the
5	comments I'm going to make right now are strictly my own,
6	as a resident.
7	Rockridge and our communities of interest should not
8	be split. Our economic ties, we have a thriving retail
9	district, we have a BART station and many bus lines. We
10	have a community newspaper published monthly, so we have
11	a major media well, minor media outlet, but a media
12	outlet in the neighborhood. We're delivered to 5,500
13	homes and that's about 11,000 people. Our preference is
14	for you to go back to draft map 10, the of November
15	10th. It keeps our neighborhood whole and it also
16	maintains our
17	PUBLIC COMMENT MODERATOR: Thirty seconds.
18	UNIDENTIFIED FEMALE SPEAKER: connections with
19	our vicinities. The neighborhoods Temescal, Elmwood,
20	Piedmont Avenue on. So we ask you, please, to go back
21	and consider that map again and keep Rockridge whole
22	PUBLIC COMMENT MODERATOR: Fifteen.
23	UNIDENTIFIED FEMALE SPEAKER: as a community of
24	interest.
25	PUBLIC COMMENT MODERATOR: Thank you. Up next,

ecribers

1	we've got caller 9503, and after that will be caller
2	7331.
3	Caller 9503, please press star six. Go ahead.
4	UNIDENTIFIED MALE SPEAKER: Good afternoon,
5	Commissioners. My name is Chris, that's spelled
6	C-H-R-I-S, and I live in the garden neighborhood of Santa
7	Rosa. I'm also a new dad, so you may hear my little guy
8	in the background. But thank you for your ongoing
9	efforts for applying the Assembly district boundaries in
10	Sonoma County. I'd especially like to applaud
11	Commissioner Neal for his thoughtfulness about our
12	beloved Santa Rosa.
13	Unfortunately, Plan F has a problematic split, which
14	I hope can change. Highway 12 provides a clear and
15	appealing shape but unfortunately, using it as a dividing
16	line creates two highly problematic splits of the city.
17	First, Santa Rosa is still recovering from the
18	devastating Tubbs Fire. These fire risks have not gone
19	away and the communities need unified representation.
20	However, they're currently split in Plan F. The risks
21	are most acute in areas East of Highway 101 and on both
22	sides of Highway 12 East of Farmers Lane. Please keep
23	the following together: the areas located just below
24	Spring Lake and Howard Park, and the many senior living
25	communities above Annadel State Park. Fire risks in



1	these portions of Santa Rosa are shared with
2	communities
3	PUBLIC COMMENT MODERATOR: Thirty seconds.
4	UNIDENTIFIED MALE SPEAKER: to the North, so
5	please connect the areas I've just shared, with an end
6	coast district to the North. I urge you to look at the
7	map submitted by commenter 33047, which shows the exact
8	wildfire risk I'm speaking about.
9	Second, the Latino and POC communities of Santa Rosa
10	are most
11	PUBLIC COMMENT MODERATOR: Fifteen.
12	UNIDENTIFIED MALE SPEAKER: heavily concentrated
13	in the areas West of Highway 101. Unfortunately, Plan F
14	divides this diverse area and will, thus, dilute our
15	voting power by pairing us with these areas East of
16	Highway 101, which are significantly less diverse. If
17	Santa Rosa must be split, please use the fire risk and
18	cultural
19	PUBLIC COMMENT MODERATOR: Thank you. And I'd like
20	to thank everybody for speaking at a steady pace, and
21	taking your time with county names, city names, and
22	numbers.
23	Up next, we've got caller 7331, and after that will
24	be caller 5107.
25	Caller 7331, if you could please follow those

1 prompts. Go ahead.

2	UNIDENTIFIED FEMALE SPEAKER: Hi, this is Kim (ph.).
3	And I've actually called before about Santa Monica, and I
4	just want to thank you guys so much for your service to
5	California. Much appreciated.
6	So right now, in the Congressional district, Santa
7	Monica has been put together with Poway. So I'm calling
8	to urge you to please, please put us back with Venice in
9	the coastal district. So last week, the Santa Monica
10	city council voted unanimously to please put us back with
11	Venice in the coastal district.
12	I think I just heard Stuart Waldman just called in
13	and I'm urging you to look at his VICA map that offer a
14	sound solution that fixes this and actually, a bunch of
15	other things. I, you know, it puts West Hollywood back
16	together, it puts the valley people back in the valley.
17	Please know that Santa Monica agrees with these VICA
18	maps. I can absolutely email those to you guys, if you
19	want to see them, because I'm sure you're very busy with
20	other things.
21	So however you decide to do it
22	PUBLIC COMMENT MODERATOR: Thirty seconds.
23	UNIDENTIFIED FEMALE SPEAKER: it's cool, but I'm
24	urging you, please, please, please just put Santa Monica
25	back with Venice in the coastal district. Have a great

28

1	day, guys. Thanks.
2	PUBLIC COMMENT MODERATOR: Thank you. Up next,
3	we've got caller 5107, and after that will be caller
4	6250.
5	Caller 5107, if you could please follow the prompts.
6	Go ahead.
7	UNIDENTIFIED FEMALE SPEAKER: Hello. Thank you for
8	the opportunity to give some feedback. I've been living
9	in Laguna Beach and Newport for many years. There's a
10	lot of synergy amongst the beach cities. The problems
11	and issues are mostly the same. I've lived in Orange
12	County a long, long time and I had offices in Irvine, so
13	I'm familiar with the commute from Laguna Beach to
14	Irvine, and from Newport to Irvine.
15	It's a varied residential and commercial lifestyle
16	of inland versus on the beach would be difficult for one
17	supervisor to handle. The coastal Commission makes a lot
18	of the decisions on housing and commerce on the beach
19	cities, while the issues in Irvine are far different and
20	have no such restrictions. The traffic, the parking, the
21	policing, even the types of commerce differ. When
22	there's, like, some part of the mammal rescue center in
23	Laguna Beach, and when there's, like, rescues, all the
24	cities kind of work together with the beach cities. They
25	understand the beach issues. Our coastal towns



1 PUBLIC COMMENT MODERATOR: Thirty seconds. 2 UNIDENTIFIED FEMALE SPEAKER: -- often they do not 3 understand what goes on inland, nor have any involvement 4 with the issues that the inland communities have. То 5 have one supervisor handle the same issues makes sense. 6 To ask a supervisor to deal with an inland --7 PUBLIC COMMENT MODERATOR: Fifteen. 8 UNIDENTIFIED FEMALE SPEAKER: -- Irvine versus beach 9 makes zero sense. The communities inland are vastly 10 different. 11 Anyway, thank you so much for giving me a minute and 12 have a good day. 13 PUBLIC COMMENT MODERATOR: Thank you. Up next, 14 we've got caller 6250, and after that will be caller 15 5181. 16 Caller 6250, if you could please follow the prompts. 17 One more time, caller with the last four digits 6250, you 18 can unmute by pressing star six, please. 19 Again, caller with the last four digits 6250, if you 20 could please press star six to unmute your phone. Go 21 ahead. 22 UNIDENTIFIED MALE SPEAKER: Hi. Can you hear me 23 okay? 24 PUBLIC COMMENT MODERATOR: We sure can. Go ahead. 25 UNIDENTIFIED MALE SPEAKER: Great, thanks. My name

30



1	is Ben (ph.). I actually called in a few nights ago and
2	being a little bit long-winded, I wound up taking too
3	much time and got cut off. So I wanted to just call back
4	and sort of finish what I was saying, which was, at the
5	time, I was mentioning that I thought that the draft
6	Congressional maps, which at the which seem to have
7	split West Hollywood into two different Congressional
8	districts. It really didn't make sense to me as a Los
9	Angeles resident and long-time West Hollywood resident.
10	And it seemed like doing so really sort of harms the
11	political voice of a particularly, you know, under-
12	represented community that has, you know, its own
13	identity in the City of West Hollywood. And as a result,
14	I just wanted to kind of add my voice to what seems like
15	a growing chorus of
16	PUBLIC COMMENT MODERATOR: Thirty seconds.
17	UNIDENTIFIED MALE SPEAKER: opinions that would
18	support keeping West Hollywood together, using solutions,
19	such as the one that's been put forth in the VICA maps.
20	And so was just hoping you guys would please
21	PUBLIC COMMENT MODERATOR: Fifteen.
22	UNIDENTIFIED MALE SPEAKER: consider that, and
23	wanted to get back in. Thank you so much.
24	PUBLIC COMMENT MODERATOR: Thank you. Up next,
25	we've got caller 5181, and after that will be caller



1 3270.

2 Caller 5181, if you could please follow the prompts.3 Go ahead.

UNIDENTIFIED MALE SPEAKER: Hello, Commissioners. 4 5 This may run to you as conventional wisdom, but the City 6 of Santa Clarita is actually a majority minority city. 7 It's the third largest city in the County of LA, and it 8 deserves to anchor its own Assembly district with 9 neighboring communities like Acton and Agua Dulce, 10 instead of diluting our power by including us with 11 overwhelmingly white and affluent areas of the City of 12 Los Angeles like West Hills and Woodland Hills and 13 Chatsworth. 14

Please protect our communities of interest by including us with our neighbors, and Woodland Hills with their neighbors. Thank you.

PUBLIC COMMENT MODERATOR: Thank you. Up next, we've got caller 3270, and after that will be caller 6628.

Caller 3270, if you could please -- oh, just a moment, my bad. All right. Let's try this again. Caller 3270, if you could please follow the prompts to unmute by pressing star six. Go ahead. MS. MEDINA: Hello. My name is Martha Medina. I'm

25 | part of the Latino community member from Van Nuys and I'm



1 really concerned about these recent maps. I have nothing in common with the communities of San Fernando and 2 3 Granada Hills. We do most of our shopping, as a family 4 and community, within the Victor -- Victory Boulevard 5 corridor, and our dining. And that's where we do a lot 6 of our shopping. 7 I urge the Commission to revert to the draft maps of 8 central San Fernando Valley and put our shared communities, like Balboa -- like Balboa, Valley Glen, and 9 10 all of North Hollywood, and Toluca Lake, which connects 11 our community. We are not a wealthy or well-connected 12 community, and we ask that you listen to our voices in 13 the community of San Fernando. I have talked to many of 14 my neighbors from other valley communities and we're 15 shocked and surprised by these maps. 16 PUBLIC COMMENT MODERATOR: Thirty seconds. 17 MS. MEDINA: We feel like the politicians are 18 gerrymandering, not the maps that are good -- we want the 19 maps that are good for our community. San Fernando is a 20 very diverse community with large Latino and Filipino and 21 Armenian communities, and all these communities --22 PUBLIC COMMENT MODERATOR: Fifteen seconds. 23 MS. MEDINA: -- are split. This area needs our 24 attention. And the last-minute nature of these maps has 25 thrown our community into disarray. Please remedy this



1	and use the draft that was created in November as a base
2	for those fixes.
3	PUBLIC COMMENT MODERATOR: Thank you. Up next,
4	we've got caller 6628, and after that will be caller
5	5277.
6	Caller 6628, if you could please follow the prompts.
7	Go ahead.
8	UNIDENTIFIED FEMALE SPEAKER: Good afternoon,
9	Commissioners. While we thank you for keeping our
10	Imperial Valley whole, I am deeply concerned about
11	dividing us from our strongly linked neighboring
12	Coachella Valley Latino communities. We have a natural,
13	well-built connection to the Coachella Valley communities
14	of Mecca, Thermal, Coachella, Indio, Cathedral City, and
15	Desert Hot Springs. Our priorities align and we share
16	the same culture, economic opportunities, and other vital
17	demographics. I would like to respectfully ask that you
18	please keep Imperial Valley together with these
19	communities we resemble, instead of forcing us together
20	with areas up in the mountain that are both
21	geographically and culturally remote from us.
22	The proposed map would further disenfranchise us in
23	one of California's most vulnerable, under-served areas.
24	Please, do not make this mistake. We urge you not to
25	separate Desert Hot Springs and Cathedral City from the



other Coachella Valley Latino communities. 1 2 PUBLIC COMMENT MODERATOR: Thirty seconds. 3 UNIDENTIFIED FEMALE SPEAKER: And we ask that you 4 please keep our Imperial Valley together with them. 5 Thank you. 6 PUBLIC COMMENT MODERATOR: Thank you. And again, to 7 those who have called in, if you could please press star 8 nine. This will raise your hand and get you into the 9 queue. 10 Up next, we've got caller 5277, and after that will be caller 0815. 11 12 Caller 5277, if you could please follow the prompts 13 by pressing star six. Go ahead. 14 UNIDENTIFIED MALE SPEAKER: Hello, Commissioners. 15 My name is Brian (ph.) and I'm currently residing in the 16 Santa Clarita region. I don't think San Fernando Valley 17 and cities like Encino and Hidden Hills should be 18 together. Those places are almost an hour away and the 19 residents of Santa Clarita would have to drive to 20 another -- other Assembly districts to even get to the 21 Southern part of that district. Instead, I would 22 recommend that Simi Valley and Santa Clarita should be in 23 the same district, so we can protect our rural and sparse 24 communities from wildfires and power shut-offs. 25 So yeah, Commissioners, I would recommend you put



1	Simi Valley with Santa Clarita, not only for the
2	protection of wild from wildfires, but also the
3	aerospace industry. Our economies are interlinked. And
4	yeah, thank you for your time, Commissioners, and have a
5	great day.
6	PUBLIC COMMENT MODERATOR: Thank you. And we do
7	have quite a few callers; we see your hands. Thank you
8	for your patience, everybody. We will get to everybody.
9	Up next, we've got caller 0815, and after that will
10	be caller 9835.
11	Caller 0815, if you could please follow the prompts
12	to unmute. Go ahead.
13	UNIDENTIFIED FEMALE SPEAKER: Are you able to hear
14	me?
15	PUBLIC COMMENT MODERATOR: We can hear you. The
16	floor is yours.
17	UNIDENTIFIED FEMALE SPEAKER: Perfect. My name's
18	Alyssa (ph.) and I come from an immigrant family of dairy
19	workers from Portugal, and we live on a dairy East of
20	Oakdale. I wanted to take a moment of your time and ask
21	you to please go with the suggested plan from Friday.
22	That would remove Vineyard from South Sacramento to the
23	Stanislaus Assembly map plan. I agree with the public
24	comments that I've read from people who live in the
25	Vineyard. They deserve to be put with their neighbors in



1 Elk Grove. I also agree with the public comments that I 2 have read from people who live in Folsom. They deserve 3 to be kept together, as well.

4 We should be kept together with our neighbors who we 5 share so much with, just over the county lines to our 6 East. I ask that you go with the plan that would draw us 7 in stretch of West Amador and Calaveras Counties, to be 8 included with South Sacramento to the Stanislaus Assembly 9 map. This would be a near perfect compromise that would 10 make most common sense to those who live here, and also 11 the people live in the Vineyard and Folsom happy. We 12 have far more in common with the West edges of the 13 foothills than we do with either Vineyard or Folsom. Βy 14 doing this, you keep all the communities of interest 15 together --16 PUBLIC COMMENT MODERATOR: Thirty seconds. 17 UNIDENTIFIED FEMALE SPEAKER: -- as well as the --18 as well as the farming and ranching immigrant populations 19 together, who live in-between the lakes and the East

20 central valley. We should be considered -- we should be 21 considered a combined community of interest. Thank you 22 for your time.

23 PUBLIC COMMENT MODERATOR: Thank you. Up next, 24 we've got caller 9835, and after that will be caller 25 3889.

cribers

1	Caller 9835, you know what to do. Go ahead.
2	UNIDENTIFIED MALE SPEAKER: Hi. I am calling about
3	the SCV iteration and the South SSV iteration. Putting
4	any portion of the San Fernando valley in with the Santa
5	Clarita district is less than ideal. But if it needs to
6	be done, then it should be the portions of the San
7	Fernando valley that actually have similar interests with
8	the Santa Clarita. I think the Sunland-Tujunga area is a
9	better match with Santa Clarita than are places like
10	Woodland Hills and Hidden Hills. The two areas are
11	connected by the 210 freeway, but the existing iteration
12	doesn't actually have any sort of transportation corridor
13	connecting Woodland Hills and Santa Clarita, for example.
14	You can do a population swap within the SCV district
15	and then have South SSV district, putting some of Tujunga
16	in with the SCV map. Then putting Woodland Hills in with
17	the rest of the 101 corridor in the South SSV map. This
18	makes both districts more compact, it reinforces
19	transportation corridors, and it protects communities of
20	interest. It would also not impact the rest of the map
21	in any way. It's a simple swap in two districts and it
22	just makes sense. Thanks.
23	PUBLIC COMMENT MODERATOR: Thank you. Up next,
24	we've got caller 3889, and after that will be caller
25	8174.

ecribers

Caller 388 -- caller 3889, go ahead.

1

2	UNIDENTIFIED MALE SPEAKER: Hi. I'm calling about
3	the Santa Clarita Valley and South San Fernando Valley
4	iterations. Since Santa Clarita Valley has so much of
5	the Angeles National Forest, I think it would make
6	perfect sense to add Sunland and Tujunga into the Santa
7	Clarita valley map. And then to add an equal number of
8	population from Woodland Hills into the South San
9	Fernando Valley district. The simple population swap, I
10	think, strengthens the 101 corridor community of
11	interest, and it also strengthens the wildfire-risk
12	community of interest between Sunland and Tujunga and
13	also Santa Clarita Valley. I think, again, this makes
14	both districts more compact, protects communities of
15	interest, and I think it would be a viable solution.
16	Thanks so much.
17	PUBLIC COMMENT MODERATOR: Thank you. Up next,
18	we've got caller 8174, and after that will be caller
19	1886.
20	Caller 8174. Go ahead.
21	MS. RODRIGUEZ: Hi. My name is Sonja Rodriguez
22	(ph.) and I work for Coalition for Humane Immigrant
23	Rights, CHIRLA. I want to express my gratitude to the
24	Commission and the staff for creating opportunities for
25	public engagement for our residents in California. Today

ecribers

www.escribers.net | 800-257-0885

39

1	I will be speaking about state Assembly iterations for
2	12/6/21 in San Fernando Valley. We want to underscore
3	the importance of low-income immigrant communities in the
4	San Fernando Valley around Pacoima.
5	We appreciate the Commission's efforts to create two
6	federal Voting Rights Acts districts at the Assembly
7	level in San Fernando. We love ADESV, that is no longer
8	with Santa Clarita. This map better represents the
9	communities in East San Fernando Valley who will now have
10	a better opportunity to elect candidates of choice.
11	In order to try to respect as many neighborhood
12	council boundaries, we suggest adding more of Pacoima
13	into AD_CENTRALSSC. This can be done by adding from Glen
14	Oaks Boulevard South to the San Fernando Boulevard, and
15	East San Fernando towards Oxford Street.
16	PUBLIC COMMENT MODERATOR: Thirty seconds.
17	MS. RODRIGUEZ: This will strengthen the voice of
18	the communities of interest in Pacoima, as they share
19	many things in common with Panorama (indiscernible).
20	Additionally, for Orange County map ADNOC, please
21	consider moving Fullerton dividing line back up to
22	Chapman.
23	PUBLIC COMMENT MODERATOR: Fifteen.
24	MS. RODRIGUEZ: (Indiscernible) any further South
25	than West Commonwealth Avenue, because this area is

escribers

1	experiencing environmental hazards across the line from
2	Chapman South into (indiscernible).
3	Thank you for your consideration and all the hard
4	work. Again, thank you for receiving input.
5	PUBLIC COMMENT MODERATOR: Thank you. Up next,
6	we've got caller 1886, and after that will be caller
7	9287.
8	Caller 1886. Go ahead.
9	MS. ROTH: Thank you, Commissioners. My name is
10	Shannon Roth (ph.), a San Pedro resident and coastal San
11	Pedro neighborhood council board member. I'm concerned
12	with the new iterations. On the previous map, San Pedro
13	was in one district, now we are divided into two separate
14	districts. San Pedro is a port community. We would like
15	to keep San Pedro in one district as we previously were,
16	for the best interest of our port community. Please take
17	this recommendation into consideration. And thank you
18	for your work.
19	PUBLIC COMMENT MODERATOR: Thank you. Up next,
20	we've got caller 9287, and after that will be 9009.
21	Caller 9287. Go ahead.
22	UNIDENTIFIED MALE SPEAKER: Hi, thank you. My name
23	is Omar (ph.) and I'm calling from the bay area. And
24	first of all, I'd like to say thank you to the
25	Commissioners for all the work that they've done. I know

ecribers

it's a difficult job having to balance all of the various 1 2 needs. 3 But I'm calling about the proposed Assembly maps in 4 the most recent iteration, because they divide Redwood 5 City. And I think it's vital to keep the city unified 6 and to keep it all in one district. 7 But I'm also calling to say that I support the 8 comments that have come in from some of the community members in Redwood City proposing alternative lines. 9 10 Because if the city does need to be divided, then it 11 should be along the lines that the community has come 12 together about. On top of that, Redwood City is a 13 majority minority city, and so dividing it really puts 14 all those communities at odds and takes away all of the 15 influence that they have worked hard to have within their 16 own county. So I hope that the Commission looks into 17 those and thank you. 18 PUBLIC COMMENT MODERATOR: Thank you. Up next, 19 we've got caller 9009, and after that will be caller 20 3761. 21 Caller 9009. Go ahead. 22 MR. CARROLL: Hi. Can you hear me okay? 23 PUBLIC COMMENT MODERATOR: We can. 24 MR. CARROLL: Oh, great. Thank you so much. Hey, 25 Commissioners, my name is Mike Carroll. I'm a member the

ecribers

www.escribers.net | 800-257-0885

42

1 Irvine City Council.

2	First, Commissioners, I'd like to thank you for your
3	service. I know exactly what you're going through with
4	these important deliberations, and I know very well what
5	it means to consider the amount of public comment
6	testimony that you're considering. I know it feels like
7	a thankless job and you're unable to meet and address the
8	views that are being stated here today, no question. I
9	am actually here to thank you. You're performing
10	critical, critical work for a state that would,
11	basically, be the fifth largest economy in the world. So
12	in many ways, it's really not a state.
13	Recently, our city council in Irvine passed a
14	resolution in full support, keeping as one united city,
15	Irvine, when it comes to state and federal electoral
16	districts. We are really happy that the Commission has
17	left our city my city whole and inland, and no
18	merged it with our neighbors at the coast, particularly,
19	with the state Assembly district that has recently been
20	published. We're grateful for that and many
21	Commissioners, especially Linda, your Commissioner
22	colleague who resides in Orange County, California, here
23	with us, who specifically for the importance of a coastal
24	Assembly district
25	PUBLIC COMMENT MODERATOR: Twenty seconds.

ecribers

1	MR. CARROLL: and a district that kept the City
2	of Irvine whole and not severed as a community. Irvine
3	is the third largest city and the sixth largest county in
4	the United States
5	PUBLIC COMMENT MODERATOR: Ten seconds.
6	MR. CARROLL: and we really appreciate your help
7	in keeping our community together for the benefit of
8	PUBLIC COMMENT MODERATOR: Thank you. Up next,
9	we've got caller 3761, and after that will be caller
10	6065.
11	Caller 3761. Go ahead.
12	MR. VILORIA: Yes, hi. My name is Michael Viloria.
13	I'm a long-time resident of Sonoma County. And I'm
14	calling about the Santa Rosa area in the Assembly
15	district region up here. So the split for Santa Rosa is
16	what I'm calling about. I believe it can be done better
17	to represent communities affected by fires, that I
18	believe are have been reference in the map that's
19	submission number 33047. A minor adjustment that I
20	support would be a proposed division to the proposed
21	division along Highway 12. That some of the areas
22	they around the edges should be in the North coast
23	district. And that area of communities on both sides of
24	Highway 12 have common interests, including the risks
25	that are also been mentioned in public input we've



again, referred to as --1 2 PUBLIC COMMENT MODERATOR: Thirty seconds. 3 MR. VILORIA: -- ID 33047. Thank you. I appreciate 4 the Commissioners' work. 5 PUBLIC COMMENT MODERATOR: Thank you. And again, we 6 do have a plethora of callers. We appreciate your 7 patience. We will get to your comments. If you have 8 called in to give public comment and you can hear the sound of my voice, you are in the right place. If you 9 10 could please press star nine, that'll get you into the 11 queue. 12 Up next, we've got caller 6065, and after that will 13 be caller 6082. 14 Caller 6065. Oops, I did it again. All right. 15 Caller 6065. Let's try this again. There you go. 16 MR. JONES: Yes. Thank you, Commissioners. This is 17 Douglas Jones. I'm a long-time resident of about thirty 18 years of the City of San Leandro in the East Bay. San 19 Leandro in the -- in this century has been buffeted back 20 and forth on the legislative maps, you know, between the 21 districts North and South. The current formulation of 22 the maps of Senate district 9 and Assembly district 18 23 have San Leandro as the southmost city in each of those 24 legislative districts. In my mind, that makes the most 25 sense and provides some stability.

45



We do have concerns that San Leandro looks like it
may be placed as the northernmost City of the legislative
districts to the South. It's just really important that
we not get buffeted back and forth like this from decade-
to-decade. In this way, it dovetails with the concern
that you've heard from a number of residents of North
Oakland, that they don't wish to be moved into a new set
of legislative districts, as well; particularly, the
Assembly district. So we would ask that there be a
reconsideration of
PUBLIC COMMENT MODERATOR: Ten seconds.
MR. JONES: the layout of the legislative maps
here, and particularly, on Assembly district 18,
maintaining San Leandro in within the
PUBLIC COMMENT MODERATOR: Thank you. Up next,
we've got caller 0682, and after that will be caller
0177.
Caller 0682. Go ahead.
UNIDENTIFIED MALE SPEAKER: Hello, Commissioners.
As a resident of the Antelope Valley, I'm upset that we
were separated in the latest iteration of the Assembly
maps. With that being said, as a Latino, I have to
support it because we deserve representation in the
Antelope Valley and Victor Valley. If this is what it
takes for us to have an Assembly member who supports our



1 values and interests, then I'm happy that, at least, some
2 of us will get to enjoy that.

3 I would like to say, given your schedule the next 4 few days, that we in the Antelope Valley support your 5 current draft of ABSDV. When I hear people speaking 6 publicly about the district, it's always about Santa 7 Clarita, our sister community; or Simi Valley, a wealthy 8 Ventura County community; but what about us? Why are we 9 always the ones who are ignored and on the chopping 10 block? We are a military and defense community that has 11 been separated in order to appease people in Simi Valley 12 for a decade. We're the home of Lockheed, Northrop, 13 Boeing, and a large hospitality industry that services 14 defense contractors. Why is this always forgotten? 15 Putting Simi Valley --16 PUBLIC COMMENT MODERATOR: Thirty seconds. 17 UNIDENTIFIED MALE SPEAKER: -- with us would mean 18 separating the Antelope Valley yet again. Simi Valley 19 doesn't belong with us. They are not a majority minority 20 community like the Antelope Valley and Santa Clarita 21 Valley are. Your map drafts and visualizations haven't 22 really --23 PUBLIC COMMENT MODERATOR: Fifteen. 24 UNIDENTIFIED MALE SPEAKER: -- changed much the last 25 two months. I'm really hoping that you don't change them



<pre>1 at the last minute. Please leave them the way they are. 2 They're cut perfectly along the North LA County line. 3 Thank you so much for your hard work and happy holidays. 4 PUBLIC COMMENT MODERATOR: Thank you. Up next, 5 we've got caller 0177, and after that will be caller 6 9747. 7 Caller 0177. Go ahead. 8 MR. MARQUEZ: Hello. My name is Jesse Marquez 9 (ph.). I am a seventy-year-old resident of Los Angeles 10 Latino community of Wilmington. And our family has over 11 fifty registered voters in fifteen different cities in</pre>
Thank you so much for your hard work and happy holidays. PUBLIC COMMENT MODERATOR: Thank you. Up next, we've got caller 0177, and after that will be caller 9747. Caller 0177. Go ahead. MR. MARQUEZ: Hello. My name is Jesse Marquez (ph.). I am a seventy-year-old resident of Los Angeles Latino community of Wilmington. And our family has over fifty registered voters in fifteen different cities in
4 PUBLIC COMMENT MODERATOR: Thank you. Up next, 5 we've got caller 0177, and after that will be caller 6 9747. 7 Caller 0177. Go ahead. 8 MR. MARQUEZ: Hello. My name is Jesse Marquez 9 (ph.). I am a seventy-year-old resident of Los Angeles 10 Latino community of Wilmington. And our family has over 11 fifty registered voters in fifteen different cities in
<pre>5 we've got caller 0177, and after that will be caller 6 9747. 7 Caller 0177. Go ahead. 8 MR. MARQUEZ: Hello. My name is Jesse Marquez 9 (ph.). I am a seventy-year-old resident of Los Angeles 10 Latino community of Wilmington. And our family has over 11 fifty registered voters in fifteen different cities in</pre>
 6 9747. 7 Caller 0177. Go ahead. 8 MR. MARQUEZ: Hello. My name is Jesse Marquez 9 (ph.). I am a seventy-year-old resident of Los Angeles 10 Latino community of Wilmington. And our family has over 11 fifty registered voters in fifteen different cities in
 7 Caller 0177. Go ahead. 8 MR. MARQUEZ: Hello. My name is Jesse Marquez 9 (ph.). I am a seventy-year-old resident of Los Angeles 10 Latino community of Wilmington. And our family has over 11 fifty registered voters in fifteen different cities in
8 MR. MARQUEZ: Hello. My name is Jesse Marquez 9 (ph.). I am a seventy-year-old resident of Los Angeles 10 Latino community of Wilmington. And our family has over 11 fifty registered voters in fifteen different cities in
<pre>9 (ph.). I am a seventy-year-old resident of Los Angeles 10 Latino community of Wilmington. And our family has over 11 fifty registered voters in fifteen different cities in</pre>
10 Latino community of Wilmington. And our family has over 11 fifty registered voters in fifteen different cities in
11 fifty registered voters in fifteen different cities in
12 California. I submitted my public comments on Saturday
13 and I do not see my comments posted on your website.
14 I do not support any proposed district change if it
15 eliminates an existing district located in a majority
16 environmental justice disadvantaged low-income community
17 of color or ethnic minority community in Los Angeles
18 County. We have fought for decades to have Latino social
19 equity representation in our legislatures. Assembly
20 district 58 is one of those examples.
21 We also do not support any district change if it
22 eliminates an existing representative who is an ethnic
23 minority who is Latino, Asian, Black, Native American,
24 or Pacific Islander. A good example is also
25 Congressional district 33 in our area. And I thank you



1 for this time.

2	PUBLIC COMMENT MODERATOR: Thank you. Up next,
3	we've got caller 9747, and after that will be 1874.
4	9747. Go ahead.
5	MR. MARQUEZ: Oh. Thank you for moving Florence-
6	Graham into the LA 110 LA map. Although changes are
7	not perfect, we thank you for listening to the community.
8	Very important, but we think there is a need for one
9	cleanup in this area.
10	As you have heard, the mayor of Huntington Park and
11	countless other community members from Walnut Park, we
12	want, like the RR3 (ph.) communities, to remain together.
13	By moving Walnut Park and Huntington Park, even if it's
14	only a part of Huntington Park, together with Florence-
15	Graham in the 110 corridor map. Please see the Latino
16	equality representation map that was submitted today, as
17	this map
18	PUBLIC COMMENT MODERATOR: Thirty seconds.
19	MR. MARQUEZ: will accomplish our request. These
20	minor changes will help to have a unit unified voice
21	for our community. Thank you.
22	PUBLIC COMMENT MODERATOR: Thank you. Up next,
23	we've got caller 1874, and after that will be 1960.
24	Caller 1874. The floor is yours.
25	MR. TRIGLIA: Hello. I'm calling from northeast Los

49

1	Angeles. My name is Vito Triglia. And I'm concerned
2	that the proposed Assembly district N10 (ph.) will shrink
3	the voice of immigrant families in Sacramento. Immigrant
4	families face unique challenges and need their interests
5	protected and I think that the proposed map from ID
6	number 29056 would do that. I support the map from ID
7	number 29056, because it complies with the Voting Rights
8	Act by ensuring that there's two Assembly districts that
9	exceed fifty percent Latino voting-age population,
10	instead of shrinking them into one. Thank you for your
11	work.
12	PUBLIC COMMENT MODERATOR: Thank you. Up next,
13	we've got caller 1960, and after that will be caller
14	1528.
15	Caller 1960. Go ahead.
16	MR. MELENDREZ: Hello. My name is Alex Melendrez.
17	I'm a member of the San Mateo County Latinx Dems. I'm
18	in located in Assembly district 22. I'm asking (audio
19	interference) that Omar mentioned earlier, I would ask
20	that you would include (audio interference) city whole
21	(audio interference) in order for the Latino population
22	of Brentwood City to have proper representation. As a
23	Mexican American, myself, the importance of a voice for
24	the Latinx community is pretty big. And Brentwood City
25	has been home to the largest concentra one of the



<pre>1 largest concentrations of Latinos in San Mateo County. 2 Proper representation for our growing community requires 3 representation and for the community to be whole. So I 4 thank you for your service and consideration. 5 FUBLIC COMMENT MODERATOR: Thank you. Up next, 6 we've got caller 1528, and after that will be caller 7 5410. 8 Caller 1528. Go ahead. 9 UNIDENTIFIED FEMALE SPEAKER: Hello. I am calling 10 to speak on northwest Los Angeles. I am a community 11 health worker at clinic. I'm a community health worker 12 at (indiscernible) located in Boyle Heights. Thank you,</pre>
<pre>3 representation and for the community to be whole. So I 4 thank you for your service and consideration. 5 PUBLIC COMMENT MODERATOR: Thank you. Up next, 6 we've got caller 1528, and after that will be caller 7 5410. 8 Caller 1528. Go ahead. 9 UNIDENTIFIED FEMALE SPEAKER: Hello. I am calling 10 to speak on northwest Los Angeles. I am a community 11 health worker at clinic. I'm a community health worker 12 at (indiscernible) located in Boyle Heights. Thank you,</pre>
4 thank you for your service and consideration. 5 PUBLIC COMMENT MODERATOR: Thank you. Up next, 6 we've got caller 1528, and after that will be caller 7 5410. 8 Caller 1528. Go ahead. 9 UNIDENTIFIED FEMALE SPEAKER: Hello. I am calling 10 to speak on northwest Los Angeles. I am a community 11 health worker at clinic. I'm a community health worker 12 at (indiscernible) located in Boyle Heights. Thank you,
5 PUBLIC COMMENT MODERATOR: Thank you. Up next, 6 we've got caller 1528, and after that will be caller 7 5410. 8 Caller 1528. Go ahead. 9 UNIDENTIFIED FEMALE SPEAKER: Hello. I am calling 10 to speak on northwest Los Angeles. I am a community 11 health worker at clinic. I'm a community health worker 12 at (indiscernible) located in Boyle Heights. Thank you,
<pre>6 we've got caller 1528, and after that will be caller 7 5410. 8 Caller 1528. Go ahead. 9 UNIDENTIFIED FEMALE SPEAKER: Hello. I am calling 10 to speak on northwest Los Angeles. I am a community 11 health worker at clinic. I'm a community health worker 12 at (indiscernible) located in Boyle Heights. Thank you,</pre>
 5410. Caller 1528. Go ahead. UNIDENTIFIED FEMALE SPEAKER: Hello. I am calling to speak on northwest Los Angeles. I am a community health worker at clinic. I'm a community health worker at (indiscernible) located in Boyle Heights. Thank you,
 8 Caller 1528. Go ahead. 9 UNIDENTIFIED FEMALE SPEAKER: Hello. I am calling 10 to speak on northwest Los Angeles. I am a community 11 health worker at clinic. I'm a community health worker 12 at (indiscernible) located in Boyle Heights. Thank you,
9 UNIDENTIFIED FEMALE SPEAKER: Hello. I am calling 10 to speak on northwest Los Angeles. I am a community 11 health worker at clinic. I'm a community health worker 12 at (indiscernible) located in Boyle Heights. Thank you,
10 to speak on northwest Los Angeles. I am a community 11 health worker at clinic. I'm a community health worker 12 at (indiscernible) located in Boyle Heights. Thank you,
11 health worker at clinic. I'm a community health worker 12 at (indiscernible) located in Boyle Heights. Thank you,
12 at (indiscernible) located in Boyle Heights. Thank you,
13 Commissioners, for all your hard work.
14 I am calling to urge the Commission that you protect
15 the voices of our Latino families in California, by
16 ensuring that two Latino seats in Los Angeles
17 representing, is Los Angeles and Boyle Heights. What you
18 have done with the latest map (indiscernible) is suppress
19 the voices of our communities that have fought for too
20 long to have its voice heard. I, once again, voice my
21 support to keep two Assembly district 51 and 53 of
22 representing central Los Angeles and East Los Angeles.
23 Thank you.
24 PUBLIC COMMENT MODERATOR: Thank you. Up next,
25 we've got caller 5410, and after that will be caller

1 5276.

2	Caller 5410, please follow the prompt. Go ahead.
3	UNIDENTIFIED SPEAKER: Hi, thank you. So I'm an
4	educator who has lived in Eastern Stanislaus County for
5	over ten years now. And before you take a vote to
6	complete the State Assembly maps, I really want to urge
7	you guys to just consider making a change. Because I've
8	heard that you're trying to figure out what to do with
9	Vineyard, and I agree that it should be with the
10	Sacramento area. I also agree that it wouldn't be fair
11	to the people who live in Folsom to be put in a district
12	with those of us who live in the East valley, because
13	we're with the agriculture and rural areas. I'd like
14	to ask that you go with the compromised plan that would
15	combine the lake country to the immediate East of
16	Stanislaus and San Joaquin Counties. And that would
17	still allow you to keep the higher elevations whole.
18	PUBLIC COMMENT MODERATOR: Thirty seconds.
19	UNIDENTIFIED SPEAKER: While I live in Eastern
20	Stanislaus, I have many friends who live in the mountains
21	and I agree that the higher elevations should be kept
22	together. My friends who live in El Portal and Mariposa
23	and Sonora, they all have a common interest.
24	PUBLIC COMMENT MODERATOR: Fifteen.
25	UNIDENTIFIED FEMALE SPEAKER: But my family and



1	friends, who live in San Pedro, Lake McClure, they also
2	are separate combined interest that's closer to Eastern
3	Stanislaus County. We even have students from those
4	towns here in Eastern Stanislaus County. So please
5	consider this change.
6	PUBLIC COMMENT MODERATOR: Thank you. Up next,
7	we've got caller 5276, and after that will be caller
8	1634.
9	Caller 5276.
10	UNIDENTIFIED MALE SPEAKER: Hello. Can you hear me?
11	PUBLIC COMMENT MODERATOR: We sure can. Go ahead.
12	UNIDENTIFIED MALE SPEAKER: Thank you so much
13	Commissioners. I want to, once again, by thanking you
14	for all the hard work you have done in drawing the
15	(indiscernible) and trying to create an equitable
16	distribution of them. To that point, as a resident of
17	Coachella Valley, I am deeply concerned about the divide
18	of our Coachella Valley Latino communities. It would be
19	a mistake to split Desert Hot Springs and the City of
20	Cathedral City from away from Indio and Coachella, as
21	many of these communities share a strong bond.
22	These areas belong together and we are entire we
23	are entirely different from La Quinta and the mountain
24	areas to the West that are proposed in the current
25	Assembly maps. Please do not prejudice and



disenfranchise our under-served areas. This would undo 1 2 years of concentrated efforts throughout the region. 3 Please keep our Latino communities together in Coachella 4 Valley and give us our best shot at equitable representation. Thank you. 5 6 PUBLIC COMMENT MODERATOR: Thank you. Up next, 7 we've got caller 1634, and after that will be caller 8 8984. Caller 1634. Go ahead. 9 10 MS. RODRIGUEZ: Hi. My name is Rocio Rodriguez, and 11 I'm a resident of Sonoma County. I did use to live in 12 Santa Rosa and no longer live there, but I do want to 13 give a comment as to a neighborhood where I did use to 14 live, very close to Howard Park and Spring Lake. There 15 have been already several other comments around this. 16 I do want to state that I was a Commissioner for the 17 advisory district committees for Sonoma County and have 18 had many conversations and deliberation around even the 19 equity -- the question of equity around drawing lines off 20 of highways. Because of our racial inequities and the 21 reasonings behind why some highways have been built. So 22 using Highway 12 is already questionable for me, but in 23 the interest of, what I understand, is where you are in 24 your decision-making and how tough it is to draw these 25 lines, especially down to streets. I just want to voice



1	support for the comment for 33 I'll say it slower
2	33047, with putting Howard Park and Spring Lake
3	PUBLIC COMMENT MODERATOR: Thirty seconds.
4	MS. RODRIGUEZ: with the North coast area. And
5	that is for the same reasons that others posed, as well,
6	of disaster response and disaster preparedness that
7	happens in these areas of interest or communities of
8	interest. Thank you.
9	PUBLIC COMMENT MODERATOR: Thank you. Up next,
10	we've got caller 8984, and after that will be caller
11	9975.
12	Caller 8984. Oops, let's try this one more time.
13	Caller 8984. There you go.
14	MS. JESTER: Hi, thanks so much. And thanks to the
15	Commissioners for your commitment to the redistricting
16	process. My name is Amy Jester, and I work with the
17	Humboldt Area Foundation and Wildlife Risk Community
18	Foundation, which serve Del Mar, Humboldt, and Trinity
19	Counties. And we regularly partner with the Karuk Tribe
20	and the Yurok Tribe. Particularly, it looks like the
21	Assembly map was redrawn to address some of the things
22	I'm going to talk about here. But just wanted to
23	reiterate the importance of my comments specific to the
24	Congressional map and the Senate map, as well. And I'm
25	commenting on the North coast area and the far northwest



1 region of California.

2	So I'm calling today to support the plea from the
3	Yurok Tribe, which is the largest in the State of
4	California, to ensure that its entire territory remain in
5	District 2, as opposed to dividing it into two
6	Congressional districts
7	PUBLIC COMMENT MODERATOR: Thirty seconds.
8	MS. JESTER: which as what the map the
9	draft map entails. Dividing ancestral territory of the
10	Yurok reservation will harm the relationship between
11	further harm the relationship between
12	PUBLIC COMMENT MODERATOR: Fifteen seconds.
13	MS. JESTER: tribes and the State of California.
14	And would be an affront to the Voting Rights Act, as well
15	as the various criteria that the Committee has set before
16	it. We also encourage the committee to
17	PUBLIC COMMENT MODERATOR: Up next, we've got caller
18	9975, and after that will be caller 1212.
19	Caller 9975. Go ahead.
20	MS. SMITH: Good afternoon. My name is Susan Smith.
21	I'm a Fullerton resident and a retired educator in the
22	Fullerton district. I just want to begin by thanking the
23	Commissioners for the attention being paid to Fullerton,
24	and all the extra time I know you guys are putting in on
25	our behalf.

56

e cribers

I have recently submitted to you a proposal, number 1 2 34032, and just want to thank you for considering 3 possible ways to help unite, rather than divide our 4 community. Thank you, again, for our time and consideration of this issue. 5 6 PUBLIC COMMENT MODERATOR: Thank you. Up next is 7 caller 1212, and after that will be caller 7477. 8 Caller 1212, please follow the prompts. Go ahead. MR. BARTZ: Good afternoon, Commissioners. This is 9 10 Don Bartz, in Phelan Pinion Hills Community Services 11 District. Our organization, as well as Phelan Chamber 12 and several community members have sent you multiple 13 letters and emails concerning our community. We feel 14 strongly that putting in our community in districts with 15 Los Angeles County would cause us to be left behind. We 16 know this from history. Although we have stated in our 17 letters, even though we are on the county border 18 boundary, we feel we cannot be further apart from 19 Antelope Valley or Los Angeles County. 20 We think this way for several reasons. Primarily, 21 because our residents also do not travel to Antelope 22 Valley for any essential services, which is why there is 23 no major transit corridor linking the San Bernardino 24 County High Desert area to Antelope Valley. There are no 25 cooperative agreements between local governments or



www.escribers.net | 800-257-0885

57

1	corroboration to solve needs, because our needs are
2	different. We work with agencies in San Bernardino
3	County for public safety, public health, and education
4	issues. Given that you're obligated to look at the
5	community of interest testimony and the respective county
6	lines for districts not under Voting Rights Act
7	consideration, I would ask that you listen to the voices
8	from our area who have been asking to keep separate from
9	LA and Kern County, and the voices from Antelope
10	Valley
11	PUBLIC COMMENT MODERATOR: Twenty seconds.
12	MR. BARTZ: who have said they would be with
13	Santa Clarita. This could be done with the non-VRA
14	Assembly seat, as well as in Congress and the Senate.
15	Thank you very much.
16	PUBLIC COMMENT MODERATOR: Thank you. Up next,
17	we've got caller 7477, and after that will be caller
18	9387.
19	Caller 7477. Go ahead.
20	MS. MCDONALD: Hi, good afternoon. My name is Robin
21	McDonald and I live in the community of interest of
22	Rockridge, within the City of Oakland. I'd like to speak
23	in favor of the draft map which keeps the community
24	intact within a single Assembly district. I refer to the
25	comment number 33192, of which I am a signatory for

ecribers

1 details. My comments today are my own.

2	Rockridge is a distinct community defined by its own
3	BART station and transit hub, its College Avenue retail
4	district, and its pedestrian-friendly state. My sense of
5	identity is reinforced by the Rockridge Community
6	Planning Council, which has been active for over forty
7	years and distributes a community newsletter by hand to
8	over 5,500 homes. We also would prefer to be in the same
9	district as our neighboring and similar communities of
10	Elmwood, Piedmont Avenue, and Temescal. Keeping
11	Rockridge intact will allow for the most effective
12	representation of our community of interest. Thank you.
13	PUBLIC COMMENT MODERATOR: Thank you. Up next,
14	we've got caller 9387, and after that will be caller
15	0515.
16	Caller 9387. Go ahead.
17	UNIDENTIFIED MALE SPEAKER: Can you hear me?
18	PUBLIC COMMENT MODERATOR: We sure can. The floor
19	is yours.
20	UNIDENTIFIED MALE SPEAKER: Santa Clarita Valley in
21	the South San Fernando Valley looks like an afterthought
22	drawn from leftovers of the two Voting Rights district in
23	the San Fernando Valley. These Voting Rights seats must
24	exist, but South Santa Cruz but Santa Clarita Valley
25	and South San Fernando Valley needs more of your



1	attention. Assembly district South San Fernando Valley
2	map ought to include more communities in the South San
3	Fernando Valley to include more territory in the more
4	territory and less territory that is not. Woodland
5	Hills, Sherman Oaks, Encino, and Hidden Hills belong
6	together. They are the South Fernan South San
7	Fernando Valley. The 101 goes straight to the heart of
8	these communities, so please put them back together and
9	take out take them out of the district that includes
10	Santa Clarita.
11	Frankly, combining any portion of the San Fernando
12	Valley with Santa Clarita is far from ideal, and there
13	has been ample testimony along these lines. However, if
14	the Commission feels compelled to do it, the similar
15	Sunland-Tujunga areas much better
16	PUBLIC COMMENT MODERATOR: Thirty seconds.
17	UNIDENTIFIED MALE SPEAKER: is a much better
18	match with Santa Clarita than are areas like Woodland or
19	Hidden Hills. Sunland-Tujunga is tied to Santa Clarita
20	by the 210 freeway, so if there is a natural
21	transportation corridor
22	PUBLIC COMMENT MODERATOR: Fifteen.
23	UNIDENTIFIED MALE SPEAKER: there is no there
24	is no transportation corridor from the Santa Clarita to
25	Woodland Hills or Hidden Hills.

ecribers

1	In fact, there is no freeway or even combinations of
2	freeway connecting these communities. That would
3	discourage visits from the Assembly member.
4	Like Sunland-Tujunga, Santa Clarita has
5	(disconnected).
6	PUBLIC COMMENT MODERATOR: Thank you. Up next,
7	we've got caller 0515, and after that will be caller
8	3859.
9	Caller 0515. Whoa, go ahead.
10	UNIDENTIFIED FEMALE SPEAKER: Hi. First of all,
11	thank you for the opportunity to express my opinion here.
12	I live in Grand Terrace. The CTJRC map places my city
13	with the four set of communities of interest that have a
14	very different set of needs to be addressed at the state
15	level. Of particular concern to me is that the map
16	ignores the fact that everything about our city its
17	police, fire protection, school districts, health care
18	are served by governing bodies in San Bernardino County,
19	not Riverside County where we have been placed. The
20	needs of the San Bernardino governing bodies present to
21	the state a quite different set of needs from those by
22	Riverside, Moreno Valley, Corona, (indiscernible), et
23	cetera. Also, our school district serves three
24	communities; Colton, Bloomington, and Grand Terrace. The
25	map splits the state representation we can expect for our

ecribers

1	school district. This is neither helpful for our
2	students or wise
3	PUBLIC COMMENT MODERATOR: Thirty seconds.
4	UNIDENTIFIED FEMALE SPEAKER: for the effective
5	administration of our school district. Putting Grand
6	Terrace in a different county, splitting our school
7	districts, will not work well as representation for our
8	community. Thank you.
9	PUBLIC COMMENT MODERATOR: Thank you. And as a
10	reminder to those who have called in, please mute your
11	livestream audio. This will prevent echo during your
12	call. And another reminder for those who have called in,
13	if you have not yet done so, please press star nine to
14	get in the queue. This will raise your hand.
15	Up next, we've got caller 3859, and after that will
16	be caller 1001.
17	Caller 3859. Go ahead.
18	MS. JONES: Hello. I'm Pam Jones from the Belle
19	Haven neighborhood of Menlo Park, and a resident for over
20	forty-eight years. We are in Southern San Mateo County,
21	bordering Santa Clara County, and next door to Redwood
22	City. You've separated our community of Belle Haven from
23	the rest of our city. Please keep Menlo Park whole.
24	Don't separate our community from the rest of the city.
25	It's also important to keep communities of interest



1	unincorporated North Fair Oaks, City of East Palo Alto
2	with all of Menlo Park. These communities share common
3	historical interest with the Belle Haven neighborhood
4	grocery stores, churches, health care to name a few
5	shared interests. Note that the map proposed by Veronica
6	Eskamsey (ph.) keeps Menlo Park whole in the South county
7	district. Also, the Assembly district map draft map
8	of 11/10/21, as well as the Congressional district map,
9	keep all of these communities together, and particularly
10	important, is keeping Menlo Park together.
11	Thank you for your commitment to drawing the
12	lines
13	PUBLIC COMMENT MODERATOR: Thirty seconds.
14	MS. JONES: for California.
15	PUBLIC COMMENT MODERATOR: Thank you. Up next,
16	we've got caller 1001, and after that will be caller
17	1681.
18	Caller 1001.
19	UNIDENTIFIED MALE SPEAKER: Hello, can you hear me?
20	PUBLIC COMMENT MODERATOR: We sure can. Go ahead.
21	UNIDENTIFIED MALE SPEAKER: All right. Thank you,
22	Commissioners for your time today and for taking public
23	comments. And I hope you'll take a citizen's word as a
24	primary source of consideration.
25	As a life-long resident of the Coachella Valley and

ecribers

1	someone whose entire immediate lives in the Coachella
2	Valley and as Latino, the separation of Eastern Coachella
3	Valley communities all the way to Imperial, from the
4	extremely similar Desert Springs and Cathedral City is
5	deeply concerning. We share the same community
6	demographics, as well as economy, access to jobs,
7	housing, schools, and other essential resources. It
8	makes no sense to pair Eastern Coachella Valley areas
9	with areas of the mountains with no geographical or
10	cultural connection, or La Quinta, which is entirely
11	different.
12	Please correct this mistake and give our communities
13	our best chance to thrive. Thank you for your work and
14	consideration of community input. Please do not
15	disenfranchise our under-served area further. This would
16	undo years of concentrated efforts to uplift our own
17	region. Thank you.
18	PUBLIC COMMENT MODERATOR: Thank you. Up next,
19	we've got caller 1681, and after that will be caller
20	4199.
21	Caller 1681. Go ahead. Caller 1681, can you hear
22	me? We cannot hear you. Could you please double-check
23	to see
24	UNIDENTIFIED FEMALE SPEAKER: Bueno.
25	PUBLIC COMMENT MODERATOR: Hey.

www.escribers.net | 800-257-0885

ecribers

1 UNIDENTIFIED SPEAKER: Yes. 2 PUBLIC COMMENT MODERATOR: We can hear you. Yes, go 3 ahead. (In Spanish, not translated). 4 UNIDENTIFIED SPEAKER: (In Spanish, not translated). 5 PUBLIC COMMENT MODERATOR: (In Spanish, not 6 translated). 7 Up next, we've got caller 4199, and after that will be caller 9334. 8 Caller 4199. Go ahead. 9 10 UNIDENTIFIED MALE SPEAKER: Hi, there. Thank you, 11 Commissioner. Can you hear me? 12 PUBLIC COMMENT MODERATOR: We sure can. Go ahead. UNIDENTIFIED MALE SPEAKER: Hi, all. So good 13 14 afternoon. Thank you, guys, so much for your service to 15 the State of California and we do appreciate all the hard 16 work you guys put in. 17 The Commissioners' draft Assembly map is missing a 18 Latino-majority district that is required to be drawn by 19 the federal Voting Rights Act. I do believe the Assembly 20 district map called ENPENN (ph.) should be redrawn to 21 able to be (indiscernible) Latino-majority district. 22 Instead the draft diagrams parts of too many different 23 communities of interest, which has the effect of 24 splitting our voices that could be better served in 25 adjacent districts.

65



1	Additionally sorry, excuse me we have separate
2	two communities. Boyle Heights and East Los Angeles, as
3	one is in the City of LA and the other in the County. We
4	ask that you connect immigrant communities in Boyle
5	Heights, Pico-Union, and Alameda, and Penn. We ask that
6	you keep rapidly transitioning neighborhoods of East LA,
7	Eagle Rock, Highland Park, and Echo Park together, as
8	they are vital consequences of gentrification in GLENNLA.
9	We also ask that you comply with the Voting Rights Act by
10	ensuring that two of these four districts, in the GLENNLA
11	and the ENPENN that exceed fifty percent Latino citizen
12	voting age population, not just one. We also ask that
13	you
14	PUBLIC COMMENT MODERATOR: Thirty seconds.
15	UNIDENTIFIED MALE SPEAKER: strengthen Black
16	representation in the 110 LA district. Thank you so much
17	for your time and I hope you all have a wonderful day and
18	happy holidays.
19	PUBLIC COMMENT MODERATOR: Thank you. Up next,
20	we've got caller 9334, and after that will be caller
21	6652.
22	Caller 9334.
23	UNIDENTIFIED MALE SPEAKER: Hi. I'm calling because
24	the split up in Santa Rosa can be done better to
25	represent the communities that were affected by the

ecribers

1	fires, as exemplified by the map referenced in the
2	submission ID number 33047. I support a minor adjustment
3	to the Commission's proposed division using Highway 12.
4	Some of the areas around the edges should be in the North
5	coast. In that area, communities on both sides of
6	Highway 12 have common interests, including the fire
7	risks that are mentioned in recent public input ID 33047.
8	Thank you.
9	PUBLIC COMMENT MODERATOR: Thank you. Up next,
10	we've got caller 6652, and after that will be caller
11	9119.
12	Caller 6652. One more time. Caller 6652, if you
13	could please follow the prompts. Caller 6652, you can
14	now unmute by pressing star six. If you could please
15	press star six to begin your comment.
16	UNIDENTIFIED MALE SPEAKER: Hey, sorry about that.
17	Can you hear me?
18	PUBLIC COMMENT MODERATOR: We sure can. Go ahead.
19	UNIDENTIFIED MALE SPEAKER: Hi. Thank you for
20	taking the time to listen to my comments. I just want to
21	express an opinion on the Boyle Heights district map. I
22	think the Boyle Heights and East Los Angeles area should
23	be separated, seeing how East LA has been an
24	unincorporated and Boyle Heights is in the City of Los
25	Angeles. I strongly believe they should be separated, as

ecribers

both communities have different needs. Thank you. 1 2 PUBLIC COMMENT MODERATOR: Thank you. Up next is 3 caller 9119, and after that will be caller 0362. 4 Caller 9119. Again, caller with the last four 5 digits 9119, if you could please press star six to 6 unmute. Go ahead. 7 UNIDENTIFIED MALE SPEAKER: Hello. Thank you and 8 thank you very much for your service. I'm calling 9 regarding the area in Southern California, in the Santa 10 Clarita area. I'm asking that you please consider 11 keeping Santa Clarita with the Simi Valley on the draft 12 map. It's so important that you look at this, even on a 13 Google map, to see the topography is so much similar with 14 each other versus merging it with Woodland Hills, which 15 is in the valley. So you're, basically, mixing and 16 matching mountainous areas with valley areas. And by 17 considering doing that, in essence, you're -- it's a 18 forty-five-minute drive, and that's on the freeways --19 that's on the 405 freeway South and the 101 -- just to 20 get to both ends of those two cities which you're 21 considering. So again, please keep Santa Clarita with 22 Simi Valley on the map -- on the draft map, and keep San 23 Fernando Valley together and not connect it with Woodland 24 Hills. They're completely different topographies and 25 distances from each other, and they overlap. We want to



1	make sure that
2	PUBLIC COMMENT MODERATOR: Twenty seconds.
3	UNIDENTIFIED SPEAKER: the Assembly districts
4	don't overlap each other.
5	Lastly, I want to mention that it's really important
6	that the San Fernando Valley remains together in all
7	legislative districts
8	PUBLIC COMMENT MODERATOR: Ten seconds.
9	UNIDENTIFIED MALE SPEAKER: and oh. Thank you
10	so much for your time.
11	PUBLIC COMMENT MODERATOR: Thank you. Up next,
12	we've got caller 0362, and after that will be caller
13	7590.
14	Caller 0362. Go ahead.
15	UNIDENTIFIED MALE SPEAKER: Hi. Thank you for the
16	Commission, for this tremendous job on the redistricting
17	process, especially to Commissioner Kennedy. Because he
18	highlighted the adding La Quinta to the district ADSECA
19	is not recommended. And I agree with that because La
20	Quinta is full of golf courses and people white
21	people, wealthy people with pools in their backyards, and
22	that's nothing related to the West I mean, East
23	Coachella Valley in Imperial County. So please don't add
24	La Quinta to the district because there's nothing in
25	common, and this will reduce the potential Hispanic



1	voters from the district. So thank you very much for
2	your attention and just hope you can listen to the to
3	our voices. Thank you.
4	PUBLIC COMMENT MODERATOR: Thank you. And I think
5	we've got time for one more caller before the break.
6	That'll be caller 7590.
7	If you could please follow the prompts. Caller with
8	the last four digits 7590, you can now unmute your phone
9	by pressing star six, please. We are ready for your
10	input. Again, caller with the last four digits 7590, if
11	you could please press star six to unmute. (In Spanish,
12	not translated).
13	So sorry caller 7590, we will come back to you.
14	Let's try caller 4527. Go ahead.
15	UNIDENTIFIED FEMALE SPEAKER: Hello, Commissioners.
16	Thank you, again, for taking my call once more. I have
17	called in. I also want to thank you for continuing to
18	hear those of us who live in the East San Joaquin and
19	Eastern Stanislaus Counties. You have heard our voices
20	throughout this process to keep the East sides of our
21	counties together as like communities of interest. I
22	know I speak for many who appreciate this.
23	In the last meeting where you were debating what to
24	do with Vineyard, there appeared to be three
25	possibilities you were discussing. And one was to keep

ecribers

1	Vineyard with the East side of San Joaquin and
2	Stanislaus. Two, to remove Vineyard and split the City
3	of Folsom. Three, remove Vineyard and add portions of
4	the lower foothills in Amador, Calaveras, and Tulare
5	Counties. I strongly urge you to consider option three,
6	which was Commissioner Fornaciari's plan. It seemed this
7	is where the majority of the Commission was considering,
8	and with the utmost respect to Commissioner Andersen, who
9	I believe is right to try to keep the motherload
10	together.
11	PUBLIC COMMENT MODERATOR: Thirty seconds.
12	UNIDENTIFIED FEMALE SPEAKER: The Eastern
13	agricultural rural areas of Stanislaus and San Joaquin
14	share much with the lower foothills. My hometown of
15	Waterford, literally, is flat coming in from the West and
16	foothills going out to the East. We have much in common
17	with the lower foothills.
18	PUBLIC COMMENT MODERATOR: Fifteen.
19	UNIDENTIFIED FEMALE SPEAKER: We are sharing
20	watersheds and vital industries and farming and ranching.
21	Our kids play sports together, go to school together, and
22	we depend on each other for tourism and retail. Please
23	consider this, and thank you, again, for your time.
24	PUBLIC COMMENT MODERATOR: Thank you. And with that
25	we are up against a break.



Vice Chair Andersen, can we please go to break?
VICE CHAIR ANDERSEN: Yes. Thank you very much,
Kristian, for reminding us.
And all callers in the queue, we will be getting
back to you. We will take our fifteen-minute break right
now, so be back at 2:45. Thank you.
(Whereupon, a recess was held from 1:28 p.m.
until 2:45 p.m.)
VICE CHAIR ANDERSEN: Welcome back to the California
Citizens Redistricting Commission meeting. Thank you
very much for all the public who's been calling in to
give us their valuable input. We really appreciate you.
And at that point, I'm going to turn it over to Kristian
to continue on with our public comment.
Kristian.
PUBLIC COMMENT MODERATOR: Thank you so much, Chair.
Again, if you've called in to give public comment
and you can hear the sound of my voice, you are in the
right place. If you have not yet done so, please press
star nine. This will raise your hand and get you into
the comment queue. We will be enforcing a time limit of
one minute and thirty seconds.
First up will be caller 0303, and after that will be
caller 2537.
Caller 0303, please follow the prompts.

1	UNIDENTIFIED FEMALE SPEAKER: Hi, can
2	PUBLIC COMMENT MODERATOR: Go ahead.
3	UNIDENTIFIED FEMALE SPEAKER: Hi, can you hear me?
4	Oh, yes, thank you. I just wanted to say that the
5	current Assembly maps in the San Fernando Valley are too
6	far broken to repair. And the last Senate Assembly map
7	in the valley just needs to be scrapped. The communities
8	in the San Fernando Valley are inter-dependent upon each
9	other culturally and economically, and the current maps
10	breakup these long-standing ties. They do not have
11	public support.
12	The previous Assembly map visualization preserved
13	working neighborhoods and existing alignments better than
14	the current visualization, and we ask that all the
15	working communities of Studio City, Toluca Lake, and all
16	of North Hollywood, Valley Glenn, and Van Nuys be united.
17	Thank you so much. Hello?
18	PUBLIC COMMENT MODERATOR: Thank you. Up next,
19	we've got caller 2537, and after that will be caller
20	0805.
21	Caller 2537. Go ahead.
22	MR. AL-DABBAGH: Yeah, hi. My name is Rashad Al-
23	Dabbagh and I live in Orange County. I work for the Arab
24	American Civic Council, which is a member of The People's
25	Redistricting Alliance. I want to, first, thank you all

ecribers

1 for your work.

2	But I was concerned to hear mention of the
3	Commission considering dividing the Arab, Middle Eastern,
4	Muslim, and South Asian community of interest that
5	crosses county line between Orange and Los Angeles County
6	by moving the City of Cypress into a different district.
7	As has been mentioned, the AMEMSA community of interest
8	includes Buena Park South of the 5 freeway, La Palma and
9	Cypress in Orange County, and Cerritos and Artesia in LA
10	County. As part of their daily lives, the AMEMSA
11	communities in Buena Park, La Palma, and Cypress cross
12	into Los Angeles County to shop in ethnic markets, dine
13	in restaurants, worship, and access social services in
14	Artesia and Cerritos. This community of interest should
15	be kept whole in an Orange County-based district.
16	You're almost there. Please don't divide our
17	communities, and please keep Cypress in the district in
18	North Orange County. Thank you for your consideration
19	and all your hard work.
20	PUBLIC COMMENT MODERATOR: Thank you. Up next,
21	we've got caller 0805, and after that will be caller
22	6403.
23	Caller 0805, please follow the prompts to unmute.
24	Go ahead.
25	MS. COHEN: Hi, there. My name is Molly Cohen. I'm
	escribers

74

1	a resident of North Hollywood. And I just want to say
2	that the North Hollywood community stretches from Roscoe
3	down to the 101, and we are really unhappy with the way
4	that you guys have chosen to draw these new these new
5	district maps. The current Assembly map that we have
6	seen for the San Fernando Valley are just far too broken,
7	and these last-minute changes have been extremely
8	unacceptable. I was trying to call in all Saturday and I
9	couldn't stay on the line that long. It was really
10	unacceptable.
11	I think you really have to go back and look at the
12	old map that we were able to call in and give public
13	comment about. I know that my neighbors and I, who are
14	all renters in the San Fernando Valley, have put in a lot
15	of public comment. And I really think that you need to
16	retake a look at the San Fernando Valley. Thank you very
17	much.
18	PUBLIC COMMENT MODERATOR: Thank you. Up next,
19	we've got caller 6403, and after that will be caller
20	0968.
21	Caller 6403. Go ahead.
22	UNIDENTIFIED SPEAKER: Hi, good afternoon. I'm
23	calling about AD NELA iteration map. I'm a resident of
24	the East side and I'm asking you to restore the two
25	Latino seats in Los Angeles. Please protect the voices

ecribers

1	of Latino families in California, like my own. The
2	latest map addition renditions do not support the
3	voices of our communities that have fought for so many
4	years to be heard and represented. I'm asking that the
5	maps reflect representation of two Latino seats, which
6	are currently represented via AD 51 and AD 53. In
7	failing to restore the two Latino seats would be
8	devastating to our community who has really come a long
9	way around overcoming historic gerrymandering efforts.
10	And the Latino community of Los Angeles deserves
11	representation. And so thank you very much for your
12	consideration.
13	PUBLIC COMMENT MODERATOR: Thank you. Up next,
14	we've got caller 0968, and after that will be caller
15	7312.
16	Caller again. Up next, we'll have caller 0968,
17	and after that will be caller 7312.
18	Caller 0968, if you could please follow the prompts
19	to unmute. Go ahead.
20	MR. STAPLES: Thank you. My name is Chris Staples
21	(ph.). And I'm calling about the intersection between
22	the Assembly districts for Berkeley, Richmond, and for
23	Oakland. First, I want to thank the Commission and their
24	staff for doing an incredible amount of work after the
25	census was completely messed up by the pandemic and by

1 President Trump.

2	My community of interest is the Piedmont Avenue
3	neighborhood in North Oakland, which goes from Oakland
4	Avenue to Broadway, and Highway 580 to Mountain View
5	Cemetery. You've kept us together and that's great, and
6	I hope you will continue to do that. You've done some
7	strange things around us, however.
8	We are in the rich Berkeley neighborhood. You've
9	reached an arm of the Oakland neighborhood around us to
10	our North, and taken a half of the Rockridge neighborhood
11	and put it in the Oakland district, and you put the other
12	half in the Richmond-Berkeley.
13	PUBLIC COMMENT MODERATOR: Twenty seconds.
14	MR. STAPLES: I think you can fix that by taking the
15	Piedmont Avenue neighborhood and perhaps, the City of
16	Piedmont, putting them with
17	PUBLIC COMMENT MODERATOR: Ten seconds.
18	MR. STAPLES: the Oakland district. And then
19	having Rockridge go lower Rockridge and upper
20	Rockridge, which is to the South of Broad (disconnected).
21	PUBLIC COMMENT MODERATOR: Up next, we've got caller
22	7312, and after that will be caller 1258.
23	Caller 7312. Go ahead.
24	UNIDENTIFIED MALE SPEAKER: (In Spanish, not
25	translated).

1	PUBLIC COMMENT MODERATOR: (In Spanish, not
2	translated).
3	UNIDENTIFIED MALE SPEAKER: (In Spanish, not
4	translated).
5	PUBLIC COMMENT MODERATOR: (In Spanish, not
6	translated).
7	UNIDENTIFIED MALE SPEAKER: (In Spanish, not
8	translated).
9	PUBLIC COMMENT MODERATOR: (In Spanish, not
10	translated).
11	Up next, we've got caller 1258, and after that will
12	be caller 2738.
13	Caller 1258. Caller with the last four digits 1258,
14	you can now unmute by pressing star six, please. Again,
15	for the caller with the last four digits 1258, you can
16	now unmute by pressing star six, please. So sorry,
17	caller 1258, we will come back to you.
18	Up next, we've got caller 2738, and after that will
19	be caller 3940.
20	Caller 2738, if you could please follow the prompts.
21	Again, that's caller with the last four digits 2738, you
22	can now unmute your phone by pressing star six, please.
23	We know everyone has been on the phone a long time.
24	If you could please be alert for when it is your turn to
25	speak.

 Caller 2738, we will return to you. Up next, we've got caller 3940, and after that will 	
2 Up next, we've got caller 3940, and after that will	
3 be caller 9517.	
4 Caller 3940. Go ahead.	
5 MR. GONZALEZ: Good afternoon. Thank you very much,	
6 Commissioners and everyone involved in this important	
7 public process. My name is Isaac Gonzalez. I'm a life-	
8 long resident of the City of Sacramento and I live in the	
9 Tahoe Park community. And while I appreciate your	
10 efforts to help out the community of Vineyard and some of	
11 the rural districts, I think you have really done a	
12 disservice to Assembly mem Assembly district 7 in	
13 reducing our community in half.	
14 We have much, much, much more in common with the	
15 communities of Elmhurst, Oak Park, West Sacramento, and	
16 mid-town South Natomas Natomas than we do with the	
17 residents in Elk Grove and Vineyard. And I believe by	
18 cutting our district in this fashion, you are doing a	
19 disservice to us.	
20 So while I appreciate all of your efforts to date,	
21 I, please, implore you to restore previous drafts of	
22 Assembly district 7 to the way that connects it with all	
23 the areas around the UC Davis Med Center, West	
24 Sacramento, mid-town, downtown, and South Natomas,	
25 especially with Tahoe Park and Elmhurst.	



1	Thank you very much for all your important work.
2	PUBLIC COMMENT MODERATOR: Thank you. Up next,
3	we've got caller 9517, and after that will be caller
4	0762.
5	Caller 9517. Go ahead.
6	MS. VO: Hello, Commissioners. First of all, thank
7	you for all your hard work. My name is Vanessa Vo, and
8	I'm calling from Huntington Beach, our Little Saigon
9	community. And I was at the senior center this morning
10	and I was told that you are not hearing our collective
11	voices to help our Little Saigon representation in the
12	State Assembly.
13	I want to call in and hopefully, you will be able to
14	hear me and help our community. Please, please, since
15	today is your last day to work on the Assembly map adding
16	in Cypress and keeping Stanton included in Saigon makes
17	no sense to us, who live here. We don't have any
18	community of interest with these two cities. Stanton has
19	a majority Latino community, and they belong with
20	Anaheim. We do not celebrate Cinco de Mayo of sir and
21	madams. I don't know anyone from Little Saigon would go
22	to Cypress for anything that is Vietnamese-related.
23	PUBLIC COMMENT MODERATOR: Thirty seconds.
24	MS. VO: Our community has met and have told you
25	that our community of interest lies North of Huntington



1	Beach, where hundreds have majority Vietnamese American
2	residents. The border between Huntington Beach,
3	Westminster, and Toluca Lake was shared
4	PUBLIC COMMENT MODERATOR: Fifteen.
5	MS. VO: (indiscernible) of this of Beach
6	Boulevard and the 45 freeway, and shares a school
7	district for our children. Please make sure you include
8	the inland part of Huntington Beach on the North of
9	Garfield Street in Huntington Beach, to Little Sai
10	PUBLIC COMMENT MODERATOR: Thank you. Up next will
11	be caller 0762, and after that will be caller 2080.
12	Caller 0762, please follow the prompts. Caller with
13	the last four digits 0762, you can now unmute your phone.
14	Go ahead.
15	MR. NORRIS: Hi. This Patrick Norris in North
16	Hollywood. Can you hear me?
17	PUBLIC COMMENT MODERATOR: We sure can. Go ahead.
18	MR. NORRIS: State Assembly districts, and
19	particularly here in the San Fernando Valley, I don't
20	know what has happened to this map. I was looking at
21	it I've been following this process. The last month
22	you had it and it looked pretty rational. I'm sure
23	people had, you know, nits to pick with it, but the
24	district was reasonable. And the map, as it now stands,
25	it does not seem to meeting any criteria of compactness



1	or respect for political boundaries, or natural
2	geography, or anything. Glendale and Burbank are two
3	incorporate large, incorporated cities that are all
4	split up with parts of the valley. The South San
5	Fernando Valley district is bizarre looking. I don't
6	the only person I've heard that seems to have expressed
7	any interest in this map was the Mr. Waldman of the
8	Commerce Association. Maybe he benefits from it in some
9	way, but I don't think that those of us that live here
10	do. I would urge you, please relook at the San Fernando
11	Valley and make it something that reflects the people
12	that actually live here.
13	PUBLIC COMMENT MODERATOR: Thirty seconds.
14	MR. NORRIS: The San Fernando Valley would be North
15	Hollywood, Valley Glen, Valley Village, maybe Van Nuys;
16	those naturally go together. You could do North
17	Hollywood with Valley Glen, Valley Village, Toluca Lake;
18	that would be a reasonable East San Fernando Valley
19	district. But respect the boundary of a city like
20	PUBLIC COMMENT MODERATOR: Fifteen.
21	MR. NORRIS: Burbank and let it be apart. Thank
22	you very much. I hope you'll be able to fix this. Bye-
23	bye.
24	PUBLIC COMMENT MODERATOR: Thank you. Up next will
25	be caller 2080, and after that will be caller 4599.
	arthorn

www.escribers.net | 800-257-0885

ecribers

	83
1	Caller 2080, if you could please follow the prompts
2	to unmute. Go ahead.
3	UNIDENTIFIED SPEAKER: (In Spanish, not translated).
4	PUBLIC COMMENT MODERATOR: Si.
5	UNIDENTIFIED SPEAKER: (In Spanish, not translated).
6	PUBLIC COMMENT MODERATOR: Muchos gracias.
7	Up next, we've got caller 4599, and after that will
8	be caller 2494.
9	Caller 4599, if you could please follow the prompts.
10	Go ahead.
11	MR. MORENOS: Good afternoon. My name is Danny
12	Morenos (ph.). I've live in the community of Buena Park
13	for over forty years. Our community leaders of Buena
14	Park like the modifications that you have done, but would
15	like to recommend some minor cleanup.
16	In order to fix your high population in the Gateway
17	map and accomplish our continued request of keeping our
18	communities together, we would like to request a cleanup
19	by keeping Florence-Graham, Walnut Park, and Huntington
20	Park, even if it's only part of Huntington Park together
21	in the 110 LA map. This cleanup will help decrease the
22	excessive four percent deviation of the Gateway maps and
23	will also help balance the Latino numbers. Please treat
24	the Latino equal representation map that was submitted
25	today. This map will accomplish this request.



83

1	Thank you once again for your time and consideration
2	of this minor change. Thank you.
3	PUBLIC COMMENT MODERATOR: Thank you. And as a
4	reminder to those calling in, if you could please mute
5	your livestream audio, this will prevent echo during your
6	public input call.
7	Up next, we've got caller 2494, and after that will
8	be caller 6968.
9	Caller 2494. Go ahead.
10	MS. GUTIERREZ: I am calling to speak on northeast
11	Los Angeles. Hello. My name is (indiscernible)
12	Gutierrez (ph.). I am a community health worker at
13	clinic (indiscernible), located in Boyle Heights. Thank
14	you, Commissioners, for all of your hard work. I am
15	calling to urge the Commission that you protect the
16	voices of our Latino families in California by restoring
17	the two Latino seats in Los Angeles, representing East
18	Los Angeles and Boyle Heights. What you have done with
19	the latest map visualization and suppressed the voices of
20	our community that have fought for far too long to have
21	their voices heard.
22	I want to, again, voice my support to keep two
23	Assembly districts 51 and 53 representing Central Los
24	Angeles and East Los Angeles. The Latino communities
25	deserve representation and it is your responsibility to

1 protect it. Thank you.

2	PUBLIC COMMENT MODERATOR: Thank you. Up next will
3	be caller 6968, and after that will be caller 8264.
4	Caller 6968. Caller with the last four digits 6968,
5	you can now unmute your phone by pressing star six,
6	please. Again, that's caller with the last four digits
7	6968, if you could please press star six (in Spanish,
8	not translated). Go ahead, the floor is yours. Call
9	MR. BARSOUMIAN: Hi, can you hear me?
10	PUBLIC COMMENT MODERATOR: We sure can, go ahead.
11	MR. BARSOUMIAN: Wonderful, wonderful. My name is
12	Edward Barsoumian, and I'm reaching out on behalf of the
13	Armenian National Committee of America Western Region.
14	And I'd like to respond to a few unfortunate mistakes on
15	the map, focusing specifically on the fracturing and
16	removal separation of the communities of Glendale,
17	Burbank, and La Canada Flintridge, as well as La
18	Crescenta.
19	Now, looking at the past two iterations of these
20	maps, we found that these are the densest Armenian-
21	populated areas and yet they are being separated. This
22	separation, unfortunately, has tremendous, you know,
23	problems, you know, with what will happen to this
24	community because, ultimately, they share a fire
25	department, police department, and they all attend the

85

same school district. So on behalf of the Armenian
community-at-large, we would really like to request that
these three communities be returned and reunited under
one Assembly district.
Thank you. That's all I got.
PUBLIC COMMENT MODERATOR: Thank you. Up next,
we've got caller 8264, and after that will be caller
2782.
Caller 8264, if you could please follow the prompts.
Go ahead.
MS. OLIVEIRA: Good afternoon, Commissioners. I'm
Claudia Oliveira, president of the Downtown Los Angeles
Neighborhood Council. I'm here speaking in my private
capacity on the changes to the Assembly district 53. I,
personally, have worked extraneously on resident
retainment, because it seems as the rest of the city and
the state have a hard time understanding the downtown Los
Angeles Latino community.
When I saw my district split into three, especially
with the visual going right through the middle of 6th
Street, my heart dropped. Not only this is dividing the
Neighborhood Council in half, but it's also dividing the
biz district. I'm sure that you can imagine, by looking
at the state of downtown Los Angeles today, how
challenging it is for us to advocate for our needs. This



1	division will make us have to jump through hoops every
2	time we need to work with our representatives to meet the
3	needs of our community. I am urging you to please keep
4	downtown together as a whole, and district 53 the way it
5	is currently.
6	Thank you for your hard work. I'd like to yield the
7	rest of my time.
8	PUBLIC COMMENT MODERATOR: Thank you. Up next,
9	we've got caller 2782, and after that will be caller
10	6089.
11	Caller 2782, if you could please follow the prompts.
12	Go ahead.
13	UNIDENTIFIED MALE SPEAKER: Hi. My name is Ryan
14	(ph.). I work in Santa Rosa, and I was calling about the
15	North Coast Assembly district. While we appreciate all
16	the work that you have done, and listening to public
17	comments. I share the other thoughts of the commentators
18	about Santa Rosa, and to keep the communities that are
19	more impacted by the fires, and also just natural
20	community lines intact. So if you look at the map, we
21	would like you to add the area North of Sonoma Avenue,
22	North of Stonehedge Drive, back into the North Coast area
23	and that community and those neighborhoods. So please
24	look at that fix for Santa Rosa plan S.
25	Again, thanks for all your work and thank you for



1 taking public comment on this.

2	PUBLIC COMMENT MODERATOR: Thank you. Up next will
3	be caller 6089, and after that will be caller 3583.
4	Caller 6089, if you could please follow the prompts.
5	Go ahead.
6	UNIDENTIFIED FEMALE SPEAKER: Commissioners, I'm
7	calling to ask you to please form the same hard beliefs
8	you have about not crossing the Golden Gate Bridge,
9	except into Salton Sea and La Quinta. The Salton Sea and
10	the communities that surround it are some of the poorest
11	communities in the region, so do not tie them to one of
12	the more affluent communities in the region.
13	La Quinta, what am I talking about? For example,
14	the median household income for La Quinta is \$77,839,
15	while it is \$53,669 in Indio. Over thirty percent of the
16	population in Indio are on public assistance, while only
17	eighteen percent in La Quinta. Common sense tells you
18	that, more than likely, the residents in La Quinta will
19	be heard, while the poorer communities in Indio and
20	around the Salton Sea will find themselves second fiddle
21	when it comes to their voices being heard and a fair and
22	legitimate representation. La Quinta is a hard no when
23	it comes to the Salton Sea and Indio. Thank you.
24	PUBLIC COMMENT MODERATOR: Thank you. Up next,
25	we've got caller 3583, and after that will be caller



www.escribers.net | 800-257-0885

88

1 8514.

2	Caller 3583. Go ahead.
3	MS. SALLAS: Thank you, Commissioners, for taking
4	comment tonight. Okay, my name is Chelsea Sallas (ph.)
5	and I live in Newberry Springs. I want to urge the
6	Commission to keep our San Bernardino County and High
7	Desert whole and together. At the Assembly and Senate,
8	you split us up and combined us with Los Angeles County.
9	And I believe, at the Assembly level, you could get us
10	out of Kern and LA County by joining the Morongo Basin
11	with the rest of the High Desert.
12	While we seem far away, our High Desert community
13	has one water master, who ensures our communities are
14	conserving enough water. And we also have one air
15	quality management in the district that monitors our air
16	pollution. These allow our communities from
17	(indiscernible) the Echo Valley to work together on
18	important public health issues. We don't have any
19	overlap with Kern or Los Angeles communities in the
20	visualization for any essential services.
21	Those communities should be kept with the
22	communities they're similar to, and not with our
23	community. At the same time, it is not beneficial for
24	our community to be sucked into Los Angeles County,
25	because they have very different priorities than us, and

 oftentimes, we are not in alignment. Please consider keeping our San Bernardino County High Desert together and not with Los Angeles County. Thank you for listening. PUBLIC COMMENT MODERATOR: Thank you. Up next, we've got caller 8514, and after that will be caller 5178. Caller 8514, go ahead. UNIDENTIFIED FEMALE SPEAKER: Hi. Good afternoon, Commissioners. Thank you for all the work that you're doing with the redistricting maps. I'd like to ask you to please keep all of Fullerton area together with its current North Orange County district. It is home to Fullerton College and Cal State Fullerton, which serves a large Hispanic community. Many of the students live North of campus and should be included with the entire city, instead of being broken apart. I would like to see that the Latino demographic is not diluted in the area of Fullerton. This can be accomplished by putting all of Fullerton together as we know it currently. Keeping Cypress, also, with the Garden Grove district will allow for the numbers to balance with help better serve Cypress, as well, and the Garden Grove 		
and not with Los Angeles County. Thank you for listening. PUBLIC COMMENT MODERATOR: Thank you. Up next, we've got caller 8514, and after that will be caller 5178. Caller 8514, go ahead. UNIDENTIFIED FEMALE SPEAKER: Hi. Good afternoon, Commissioners. Thank you for all the work that you're doing with the redistricting maps. I'd like to ask you to please keep all of Fullerton area together with its current North Orange County district. It is home to Fullerton College and Cal State Fullerton, which serves a large Hispanic community. Many of the students live North of campus and should be included with the entire city, instead of being broken apart. I would like to see that the Latino demographic is not diluted in the area of Fullerton. This can be accomplished by putting all of Fullerton together as we know it currently. Keeping Cypress, also, with the Garden Grove district will allow for the numbers to balance with keeping Fullerton in where it is currently. This will help better serve Cypress, as well, and the Garden Grove	1	oftentimes, we are not in alignment. Please consider
4 listening. FUBLIC COMMENT MODERATOR: Thank you. Up next, 6 we've got caller 8514, and after that will be caller 5178. 8 Caller 8514, go ahead. 9 UNIDENTIFIED FEMALE SPEAKER: Hi. Good afternoon, 10 Commissioners. Thank you for all the work that you're 11 doing with the redistricting maps. I'd like to ask you 12 to please keep all of Fullerton area together with its 13 current North Orange County district. It is home to 14 Fullerton College and Cal State Fullerton, which serves a 15 large Hispanic community. Many of the students live 16 North of campus and should be included with the entire 17 city, instead of being broken apart. I would like to see 18 that the Latino demographic is not diluted in the area of 19 Fullerton. This can be accomplished by putting all of 20 Fullerton together as we know it currently. 21 Keeping Cypress, also, with the Garden Grove 22 district will allow for the numbers to balance with 24 help better serve Cypress, as well, and the Garden Grove	2	keeping our San Bernardino County High Desert together
5 FUBLIC COMMENT MODERATOR: Thank you. Up next, 6 we've got caller 8514, and after that will be caller 7 5178. 8 Caller 8514, go ahead. 9 UNIDENTIFIED FEMALE SPEAKER: Hi. Good afternoon, 10 Commissioners. Thank you for all the work that you're 11 doing with the redistricting maps. I'd like to ask you 12 to please keep all of Fullerton area together with its 13 current North Orange County district. It is home to 14 Fullerton College and Cal State Fullerton, which serves a 15 large Hispanic community. Many of the students live 16 North of campus and should be included with the entire 17 city, instead of being broken apart. I would like to see 18 that the Latino demographic is not diluted in the area of 19 Fullerton. This can be accomplished by putting all of 20 Fullerton together as we know it currently. 21 Keeping Cypress, also, with the Garden Grove 22 district will allow for the numbers to balance with 23 keeping Fullerton in where it is currently. This will 24 help better serve Cypress, as well, and the Garden Grove	3	and not with Los Angeles County. Thank you for
 we've got caller 8514, and after that will be caller 5178. Caller 8514, go ahead. UNIDENTIFIED FEMALE SPEAKER: Hi. Good afternoon, Commissioners. Thank you for all the work that you're doing with the redistricting maps. I'd like to ask you to please keep all of Fullerton area together with its current North Orange County district. It is home to Fullerton College and Cal State Fullerton, which serves a large Hispanic community. Many of the students live North of campus and should be included with the entire city, instead of being broken apart. I would like to see that the Latino demographic is not diluted in the area of Fullerton. This can be accomplished by putting all of Fullerton together as we know it currently. Keeping Cypress, also, with the Garden Grove district will allow for the numbers to balance with keeping Fullerton in where it is currently. This will help better serve Cypress, as well, and the Garden Grove 	4	listening.
75178.8Caller 8514, go ahead.9UNIDENTIFIED FEMALE SPEAKER: Hi. Good afternoon,10Commissioners. Thank you for all the work that you're11doing with the redistricting maps. I'd like to ask you12to please keep all of Fullerton area together with its13current North Orange County district. It is home to14Fullerton College and Cal State Fullerton, which serves a15large Hispanic community. Many of the students live16North of campus and should be included with the entire17city, instead of being broken apart. I would like to see18that the Latino demographic is not diluted in the area of19Fullerton. This can be accomplished by putting all of20Fullerton together as we know it currently.21Keeping Cypress, also, with the Garden Grove22district will allow for the numbers to balance with23keeping Fullerton in where it is currently. This will24help better serve Cypress, as well, and the Garden Grove	5	PUBLIC COMMENT MODERATOR: Thank you. Up next,
8Caller 8514, go ahead.9UNIDENTIFIED FEMALE SPEAKER: Hi. Good afternoon,10Commissioners. Thank you for all the work that you're11doing with the redistricting maps. I'd like to ask you12to please keep all of Fullerton area together with its13current North Orange County district. It is home to14Fullerton College and Cal State Fullerton, which serves a15large Hispanic community. Many of the students live16North of campus and should be included with the entire17city, instead of being broken apart. I would like to see18that the Latino demographic is not diluted in the area of19Fullerton. This can be accomplished by putting all of20Fullerton together as we know it currently.21Keeping Cypress, also, with the Garden Grove22district will allow for the numbers to balance with23keeping Fullerton in where it is currently. This will24help better serve Cypress, as well, and the Garden Grove	6	we've got caller 8514, and after that will be caller
9UNIDENTIFIED FEMALE SPEAKER: Hi. Good afternoon,10Commissioners. Thank you for all the work that you're11doing with the redistricting maps. I'd like to ask you12to please keep all of Fullerton area together with its13current North Orange County district. It is home to14Fullerton College and Cal State Fullerton, which serves a15large Hispanic community. Many of the students live16North of campus and should be included with the entire17city, instead of being broken apart. I would like to see18that the Latino demographic is not diluted in the area of19Fullerton. This can be accomplished by putting all of20Fullerton together as we know it currently.21Keeping Cypress, also, with the Garden Grove22district will allow for the numbers to balance with23keeping Fullerton in where it is currently. This will24help better serve Cypress, as well, and the Garden Grove	7	5178.
10Commissioners. Thank you for all the work that you're11doing with the redistricting maps. I'd like to ask you12to please keep all of Fullerton area together with its13current North Orange County district. It is home to14Fullerton College and Cal State Fullerton, which serves a15large Hispanic community. Many of the students live16North of campus and should be included with the entire17city, instead of being broken apart. I would like to see18that the Latino demographic is not diluted in the area of19Fullerton. This can be accomplished by putting all of20Fullerton together as we know it currently.21Keeping Cypress, also, with the Garden Grove22district will allow for the numbers to balance with23keeping Fullerton in where it is currently. This will24help better serve Cypress, as well, and the Garden Grove	8	Caller 8514, go ahead.
doing with the redistricting maps. I'd like to ask you to please keep all of Fullerton area together with its current North Orange County district. It is home to Fullerton College and Cal State Fullerton, which serves a large Hispanic community. Many of the students live North of campus and should be included with the entire city, instead of being broken apart. I would like to see that the Latino demographic is not diluted in the area of Fullerton. This can be accomplished by putting all of Fullerton together as we know it currently. Keeping Cypress, also, with the Garden Grove district will allow for the numbers to balance with keeping Fullerton in where it is currently. This will help better serve Cypress, as well, and the Garden Grove	9	UNIDENTIFIED FEMALE SPEAKER: Hi. Good afternoon,
to please keep all of Fullerton area together with its current North Orange County district. It is home to Fullerton College and Cal State Fullerton, which serves a large Hispanic community. Many of the students live North of campus and should be included with the entire city, instead of being broken apart. I would like to see that the Latino demographic is not diluted in the area of Fullerton. This can be accomplished by putting all of Fullerton together as we know it currently. Keeping Cypress, also, with the Garden Grove district will allow for the numbers to balance with keeping Fullerton in where it is currently. This will help better serve Cypress, as well, and the Garden Grove	10	Commissioners. Thank you for all the work that you're
13 current North Orange County district. It is home to 14 Fullerton College and Cal State Fullerton, which serves a 15 large Hispanic community. Many of the students live 16 North of campus and should be included with the entire 17 city, instead of being broken apart. I would like to see 18 that the Latino demographic is not diluted in the area of 19 Fullerton. This can be accomplished by putting all of 20 Fullerton together as we know it currently. 21 Keeping Cypress, also, with the Garden Grove 22 district will allow for the numbers to balance with 23 keeping Fullerton in where it is currently. This will 24 help better serve Cypress, as well, and the Garden Grove	11	doing with the redistricting maps. I'd like to ask you
Fullerton College and Cal State Fullerton, which serves a large Hispanic community. Many of the students live North of campus and should be included with the entire city, instead of being broken apart. I would like to see that the Latino demographic is not diluted in the area of Fullerton. This can be accomplished by putting all of Fullerton together as we know it currently. Keeping Cypress, also, with the Garden Grove district will allow for the numbers to balance with keeping Fullerton in where it is currently. This will help better serve Cypress, as well, and the Garden Grove	12	to please keep all of Fullerton area together with its
15 large Hispanic community. Many of the students live 16 North of campus and should be included with the entire 17 city, instead of being broken apart. I would like to see 18 that the Latino demographic is not diluted in the area of 19 Fullerton. This can be accomplished by putting all of 20 Fullerton together as we know it currently. 21 Keeping Cypress, also, with the Garden Grove 22 district will allow for the numbers to balance with 23 keeping Fullerton in where it is currently. This will 24 help better serve Cypress, as well, and the Garden Grove	13	current North Orange County district. It is home to
North of campus and should be included with the entire city, instead of being broken apart. I would like to see that the Latino demographic is not diluted in the area of Fullerton. This can be accomplished by putting all of Fullerton together as we know it currently. Keeping Cypress, also, with the Garden Grove district will allow for the numbers to balance with keeping Fullerton in where it is currently. This will help better serve Cypress, as well, and the Garden Grove	14	Fullerton College and Cal State Fullerton, which serves a
17 city, instead of being broken apart. I would like to see 18 that the Latino demographic is not diluted in the area of 19 Fullerton. This can be accomplished by putting all of 20 Fullerton together as we know it currently. 21 Keeping Cypress, also, with the Garden Grove 22 district will allow for the numbers to balance with 23 keeping Fullerton in where it is currently. This will 24 help better serve Cypress, as well, and the Garden Grove	15	large Hispanic community. Many of the students live
18 that the Latino demographic is not diluted in the area of 19 Fullerton. This can be accomplished by putting all of 20 Fullerton together as we know it currently. 21 Keeping Cypress, also, with the Garden Grove 22 district will allow for the numbers to balance with 23 keeping Fullerton in where it is currently. This will 24 help better serve Cypress, as well, and the Garden Grove	16	North of campus and should be included with the entire
 Fullerton. This can be accomplished by putting all of Fullerton together as we know it currently. Keeping Cypress, also, with the Garden Grove district will allow for the numbers to balance with keeping Fullerton in where it is currently. This will help better serve Cypress, as well, and the Garden Grove 	17	city, instead of being broken apart. I would like to see
Fullerton together as we know it currently. Keeping Cypress, also, with the Garden Grove district will allow for the numbers to balance with keeping Fullerton in where it is currently. This will help better serve Cypress, as well, and the Garden Grove	18	that the Latino demographic is not diluted in the area of
Keeping Cypress, also, with the Garden Grove district will allow for the numbers to balance with keeping Fullerton in where it is currently. This will help better serve Cypress, as well, and the Garden Grove	19	Fullerton. This can be accomplished by putting all of
22 district will allow for the numbers to balance with 23 keeping Fullerton in where it is currently. This will 24 help better serve Cypress, as well, and the Garden Grove	20	Fullerton together as we know it currently.
23 keeping Fullerton in where it is currently. This will 24 help better serve Cypress, as well, and the Garden Grove	21	Keeping Cypress, also, with the Garden Grove
24 help better serve Cypress, as well, and the Garden Grove	22	district will allow for the numbers to balance with
	23	keeping Fullerton in where it is currently. This will
25 district, as it is a large veteran community, and it is	24	help better serve Cypress, as well, and the Garden Grove
	25	district, as it is a large veteran community, and it is



	91
1	in
2	PUBLIC COMMENT MODERATOR: Thirty seconds.
3	UNIDENTIFIED FEMALE SPEAKER: close proximity to
4	the Los Alamitos Base. Also, the Korean community is
5	vital to the North Orange County area, and to the
6	communities of Fullerton and Buena Park. The best way to
7	keep this Korean community together would be to keep
8	PUBLIC COMMENT MODERATOR: Fifteen seconds.
9	UNIDENTIFIED SPEAKER: all of Fullerton and Buena
10	Park together. Fullerton is not just Korean community on
11	the westside, it is throughout the entire community.
12	Thank you so much for your work on the maps.
13	PUBLIC COMMENT MODERATOR: Thank you. Up next,
14	we've got caller 5178, and after that will be caller
15	6223.
16	Caller 5178. Go ahead.
17	UNIDENTIFIED MALE SPEAKER: Hi. Thank you. My name
18	is John. I am a resident in North Oakland, in the small
19	micro-neighborhood of Chester, between Temescal and
20	Rockridge. I agree with earlier callers, in that the new
21	visualization I do want to thank Commissioner Yee for
22	really trying to put Emeryville next to our neighbors
23	right here North Oakland. But in doing so in this new
24	visualization, as a people correctly noted, you have
25	split us with our (indiscernible) neighbors to the North



1	in Elmwood and then South Berkeley, especially in the
2	area that's kind of known as, like, the North Oakland-
3	Berkeley-Emeryville area, and New York-San Pablo Avenue.
4	I do I agree with other callers in making a switch.
5	Perhaps, moving that East Bay boundary in North Oakland
6	South to 580. And with other callers with the
7	recommendation to switch it and perhaps
8	PUBLIC COMMENT MODERATOR: Thirty seconds.
9	UNIDENTIFIED MALE SPEAKER: do a swap where
10	Oakland takes up, perhaps, Piedmont Avenue, Glen Lake
11	sorry Grand Lake, which is connected to other, like,
12	their communities Piedmont, Diamond. And because the
13	Oakland
14	PUBLIC COMMENT MODERATOR: Fifteen.
15	UNIDENTIFIED MALE SPEAKER: Assembly
16	visualization also has some of the hills, perhaps even
17	going up to the hills if you need to swap out population.
18	But please keep North Oakland whole with Emeryville and
19	South Berkeley. Thank you.
20	PUBLIC COMMENT MODERATOR: Thank you. Up next will
21	be caller 6223, and after that will be caller 0563.
22	Caller 6223. Go ahead.
23	UNIDENTIFIED FEMALE SPEAKER: Hi. Hi. My name is
24	Maria (indiscernible). I'm calling with the Black
25	Alliance for Just Immigration. I live in the Merk Park

www.escribers.net | 800-257-0885

ecribers

1	(ph.) community, but also our communities are located
2	throughout all of the sort of South LA neighborhoods.
3	And I just wanted to acknowledge that, you know, while we
4	see improvements in most of the iterations that have been
5	released, the community of interest pairings that have
6	been created have reduced Black political voice by
7	packing Black voters in only one of four South LA-based
8	district. This is creating only two Black opportunity
9	districts in South LA, rather than the four that has
10	historically been there. And that can be drawn there if
11	these districts are drawn at twenty-nine to thirty-three
12	percent Black CVAP. I just I can't stress or
13	emphasize enough the need for four Black-influenced
14	districts at twenty-nine to thirty-three percent Black
15	CVAP. And that the Florence and Graham needs to be in a
16	South LA district, not with Englewood.
17	Too, I wanted to speak on the 110 LA district and
18	recommend bringing in Manchester Square, Vermont Knolls,
19	Vermont Vista as
20	PUBLIC COMMENT MODERATOR: Twenty seconds.
21	UNIDENTIFIED FEMALE SPEAKER: part of Gramercy
22	Park and part of Gramercy Park into this district and
23	out of the 105 corridor, to unpack and better balance
24	that Black CVAP. Also, this district could extend
25	more

1	PUBLIC COMMENT MODERATOR: Ten seconds.
2	UNIDENTIFIED FEMALE SPEAKER: into Downtown LA,
3	as far as up to 3rd, but should exclude Little Tokyo.
4	Just remember Black lives matter in redistricting, as
5	well. It's not exclusive to the
6	PUBLIC COMMENT MODERATOR: Thank you. Up next,
7	we've got caller 0563, and after that will be caller
8	7682.
9	Caller 0563. Go ahead.
10	MR. WOODSON: Hi, Commissioners. This is James
11	Woodson calling from The California Black Census and
12	Redistricting Hub. First of all, I just wanted to say
13	thank you for your hard work over the last several
14	months, and particularly over the last several days, as
15	you work to refine that, based on public comment and
16	public input. I especially want to thank you for the
17	shifts you made in the IE in San Diego to protect under-
18	represented communities to ensure that they were paired
19	together, and not grouped with dissimilar areas.
20	However, I did want to call and raise concern about
21	your South LA maps. The Black Hub is concerned that the
22	Englewood district in your latest iteration AD 105
23	corridor iteration may be unlawfully packing Black
24	communities in violation of the Equal Protection Clause
25	of the United States Constitution, which is on par with



1	your equal population criteria, and trumps even your VRA
2	obligations. We strongly urge you to unpack that
3	district. We submitted ways that you can do that and
4	hope you consider the recommendations and ensure your
5	Assembly map is not at risk
6	PUBLIC COMMENT MODERATOR: Thirty seconds.
7	MR. WOODSON: of being in violation of federal
8	law. Again, thanks so much for your time, and we look
9	forward to the rest of your work.
10	PUBLIC COMMENT MODERATOR: Thank you. Up next,
11	we've got caller 7682, and after that will be caller
12	3995.
13	Caller 7682, you know what to do. Go ahead.
14	MR. IBRAHIM: Hi, Commissioners. My name is Rami
15	Ibrahim. I'm with the Partnership for the Advancement of
16	New Americans, and I've been living in San Diego for
17	twenty-one years. I'll be speaking on adjustments to the
18	Assembly maps for San Diego. I'm calling on behalf of
19	Black African and Middle Eastern and Muslim refugee
20	communities in San Diego, in the neighborhoods of City
21	Heights, La Mesa, Lemon Grove, Southeast San Diego,
22	Spring Valley, and El Cajon.
23	Many families, who have historically called
24	communities in City Heights and Encanto home, have been
25	pushed East into El Cajon, Rancho San Diego, and La Mesa



1	in search of more affordable housing. And communities
2	continue to worship in southeast San Diego, mosques in
3	City Heights, maintaining community ties in mom-and-pop
4	shops in their old neighborhoods.
5	Concerning the maps, in the La Mesa and Spring
6	Valley map, please bring La Presa, mid-city Normal
7	Heights into this district, as well as the rest of
8	Skyline-Paradise Hills, and a small portion of
9	southeastern San Diego by the 94 that was split.
10	PUBLIC COMMENT MODERATOR: Twenty seconds.
11	MR. IBRAHIM: In the CDSY map, take out El Cajon and
12	move into central San Diego. In the central San Diego
13	map, please bring El Cajon whole
14	PUBLIC COMMENT MODERATOR: Ten seconds.
15	MR. IBRAHIM: into the district to pair with Mesa
16	communities. And take out uptown Elbow Park (ph.), and
17	greater Golden Hills and pair with downtown. Thank you
18	so much.
19	PUBLIC COMMENT MODERATOR: Thank you. Up next,
20	we've got caller 3995, and after that will be caller
21	2313.
22	Caller 3995. Go ahead.
23	UNIDENTIFIED MALE SPEAKER: Hi. Good afternoon,
24	Commissioners. I'm calling to ask that you please keep
25	San Bernardino County's High Desert whole and together.



1	We want to be able to have adequate representation. And
2	of course, one of the things that we uphold is trying to
3	keep communities together, particularly communities in
4	the same county. Whether that be by putting keeping
5	Victorville out of (indiscernible) and Hesperia whole,
6	because we don't want to cut through those cities in
7	half; we want to keep those cities together. And then
8	also, try to move some of them around the basin into
9	EVHD. It's, again, important that this community has
10	adequate representation, and we please ask that you keep
11	San Bernardino County's High Desert together. Thank you.
12	PUBLIC COMMENT MODERATOR: Thank you. Up next,
13	we've got caller 3434, and after that will be caller
14	1535.
15	Caller 3434, please follow those prompts. That's
16	for caller with the last four digits 3434. You can now
17	unmute your phone by pressing star six, please. One more
18	time.
19	UNIDENTIFIED MALE SPEAKER: Hello.
20	PUBLIC COMMENT MODERATOR: Oh, go ahead.
21	UNIDENTIFIED MALE SPEAKER: Hello? Yep, thank you.
22	Okay. So thank you to the Commission for extending the
23	time for this to for the deliberations for the
24	redistricting of the Assembly districts. Hello, my name
25	is Chito (ph.). And the San Fernando Valley maps, I



1	believe, are getting better, but they do have a vital
2	flaw. The San Fernando Valley is not being kept
3	together. The communities of Belle Canyon, Hidden Hills,
4	and other San Fernando Valley areas do not belong in a
5	seat with Santa Clarita.
6	These communities do not have the community
7	interests with Santa Clarita. Our education, economic,
8	and lifestyles are different. We would have our
9	interests ignored in favor of Santa Clarita's issues.
10	The Commission can make this right. We're asking that
11	the Commission remove these communities from the district
12	SCV and add them to the seat called South SSV. There
13	they will be with other San Fernando communities that
14	share values and interest.
15	Since this will over populate the South San Fernando
16	Valley district, the Commission can take Sunland-Tujunga
17	and place these communities with the Santa Clarita Valley
18	district. Santa Clarita and Sunland-Tujunga are part of
19	the transportation hub, including the 210 freeway, and
20	this would make that area more represented.
21	PUBLIC COMMENT MODERATOR: Thirty seconds.
22	UNIDENTIFIED MALE SPEAKER: And adding and it
23	would be a sensible move, because it would just be
24	swapping two populations.
25	Thank you so much. This could help my community and

ecribers

	59
1	others be more fairly represented with the new
2	redistricting process. Thank you so much for your time
3	and have a great day.
4	PUBLIC COMMENT MODERATOR: Thank you. Up next,
5	we've got caller 1535, and then we will have caller 7223.
6	Caller 1535. Go ahead.
7	MR. MALDONADO: Hi. Hello. My name is Tony
8	Maldonado, I'm Latino. Regarding the Santa Clarita
9	Assembly maps, why do you want to silence the residents
10	of Santa Clarita and make them irrelevant? That is what
11	will happen if you take the third largest city in Los
12	Angeles County and force it onto the San Fernando Valley.
13	Santa Clarita is a thriving city and valley that borders
14	into our county. We're a very diverse, inter-connected
15	communities, and no community is segregated by ethnicity
16	or race. I think the San Fernando Valley, which is home
17	to numerous racially and ethnically segregated
18	communities, and with whom we do not want to be connected
19	to.
20	Santa Clarita is the anchor and largest city between
21	itself and sister Cities of Simi Valley, Fillmore,
22	Moorpark, Acton, Agua Dulce, Gorman, Lebec, and Frazier
23	Park, with whom we want to be associated with. If the
24	area were a county, Santa Clarita will be the county
25	seat. Santa Clarita and our sister cities share many of



1	the same interests, concerns, and services, and our
2	residents transverse our cities on a regular basis for
3	employment, commerce, and recreation
4	PUBLIC COMMENT MODERATOR: Thirty seconds.
5	MR. MALDONADO: purposes. Santa Clarita connects
6	to Lake Piru and to all the other areas we are connected
7	on freeways.
8	Regarding public services, we share nothing with the
9	City of Los Angeles. Therefore, please listen to our
10	voice. Thank you.
11	PUBLIC COMMENT MODERATOR: Thank you. Up next,
12	we've got caller 7223, and then we'll have caller 4047.
13	Caller 7223. Go ahead.
14	UNIDENTIFIED FEMALE SPEAKER: Hi. My name is Renee
15	(ph.) and I'm calling from the San Fernando Valley. I'd
16	like to call attention to the fact that that you guys
17	have done a great job in considering racial diversity in
18	drawing these lines. But given the current iteration of
19	the San Fernando Valley maps, you have drowned out and
20	diluted the voices of lower-income families and for
21	tenants, who will have to compete for their Assembly
22	members' time in a backdrop of more wealthy, affluent
23	communities in which you have mixed in
24	disproportionately.
25	I know this is not your intention, nor was it

1	intentional. I believe it's part of the systemic problem
2	inherent with the Voting Rights Act that hasn't taken
3	into consideration socioeconomic factors. Assembly
4	district 38 is directly impacted when you bring in
5	Calabasas and Woodland Hills, which are wealthy
6	homeowners, and dilute that against the voices of tenants
7	and those who are statistically making substantially less
8	money than anyone on this Commission makes.
9	Please do not dilute the voices of those who
10	struggle financially. Please go back to the 11/10 draft
11	map.
12	PUBLIC COMMENT MODERATOR: Thirty seconds.
13	UNIDENTIFIED SPEAKER: The latest map contorts and
14	strains to meet VRA to the point of the absurd. Keeping
15	communities of interest should mean that the natural
16	shared commuter shopping and commuter employment
17	communities are tied together, such as Chatsworth,
18	Granada Hills, and North Hills. And it means that
19	PUBLIC COMMENT MODERATOR: Fifteen.
20	UNIDENTIFIED FEMALE SPEAKER: Simi Valley stays
21	in Ventura County. It means that Woodland Hills and
22	Calabasas is kept in the Southern valley. Please, not
23	one of you there's only two of you that make less than
24	125,000 a year; the rest of you make vastly more money.
25	Remember back to a time when you were less



	102
1	PUBLIC COMMENT MODERATOR: Thank you. Up next,
2	we've got caller 4047, and after that will be caller
3	1302.
4	Caller 4047. That's caller with the last four
5	digits 4047. You can now unmute your phone by pressing
6	star six, please. One more time for caller with the last
7	four digits 4047, if you could please press star six to
8	unmute. We are ready for your public input. So sorry,
9	we will come back to you.
10	Again, for those of you in the queue, please be
11	alert for when it is your turn to speak.
12	Next up, we've got caller 1302, and after that will
13	be caller 2515.
14	Caller 1302, if you could please follow the prompts.
15	Go ahead.
16	UNIDENTIFIED FEMALE SPEAKER: Hello. Am I being
17	heard?
18	PUBLIC COMMENT MODERATOR: We can hear you. Thank
19	you so much, go ahead.
20	UNIDENTIFIED FEMALE SPEAKER: Okay. Hello. I am a
21	multi-generational, life-long Angelino and a proud member
22	of the LA Latino community. I have been watching the
23	Redistricting Commission go round and round on how to
24	draw lines at the Senate and Assembly levels. For the
25	life of me, I can't understand why you continue to pack

1	Latinos or collapse Latinos' VRA seats. It doesn't make
2	any sense. For example, I do not understand why lines
3	are being drawn that put East LA together with Boyle
4	Heights. By doing this, you are actually reducing two
5	VRA seats to one. I recognize you have to make choices,
6	but you are constitutionally required to put VRA
7	considerations over keeping together communities of
8	interest.
9	Please do the right thing and protect VRA seats.
10	Draw East LA in one district and Boyle Heights in another
11	district. Thank you for your time.
12	PUBLIC COMMENT MODERATOR: Thank you. Up next,
13	we've got caller 2515, and after that will be caller
14	6625.
15	Caller 2515, please follow the prompts. Go ahead.
16	UNIDENTIFIED MALE SPEAKER: Hi, I'm calling from
17	Santa Clarita. I'm calling because I want to make sure
18	that the Commission does not add Simi Valley with Santa
19	Clarita Valley. Simi Valley is a separate you know,
20	it's separate area that's better off with other
21	communities in Ventura County. They don't share law
22	enforcement, water, fire. You know, economically, we're
23	not we don't have a lot, you know, intertwined as we
24	do with San Fernando Valley. So San Fernando Valley and
25	Santa Clarita Valley belong together.



1	And I will comment a little bit on the Assembly
2	districts. I do think Woodland Hills kind of goes a
3	little bit too far to the South, but maybe adjust it so
4	that it combines Santa Clarita Valley with North
5	Northern San Fernando Valley communities. But please do
6	not put Simi Valley with Santa Clarita Valley. Thank
7	you.
8	PUBLIC COMMENT MODERATOR: Thank you. Up next,
9	we've got caller 6625, and after that will be caller
10	5391.
11	Caller 6625, please follow the prompts. Go ahead.
12	UNIDENTIFIED MALE SPEAKER: Thank you, Commission,
13	and everyone involved. I just want to say that it's
14	incredibly important that we keep the High Desert
15	together. Not just the High Desert, but San Bernardino
16	as a whole. I believe Commissioner Kennedy worked on
17	doing this, but was slightly derailed by Commissioner
18	Sadhwani.
19	I ask Commissioner Kennedy that you try once more to
20	be the voice for our for us and make sure that we get
21	the High Desert together.
22	Commissioner Sadhwani, I understand your points, but
23	I ask that you weigh public opinion and please work with
24	Commissioner Kennedy on making the High Desert whole.
25	It's really important to us. Not only is it all one

www.escribers.net | 800-257-0885

	105
1	transportation corridor, up all work together out here
	transportation corridor, we all work together out here,
2	we all live together. It's really important for us to
3	keep together.
4	Thank you, everyone, and thank you for all your
5	work.
6	PUBLIC COMMENT MODERATOR: Thank you. Up next,
7	we've got caller 5391, and after that will be caller
8	7592.
9	Caller 5391. Go ahead.
10	UNIDENTIFIED MALE SPEAKER: Hi, can you hear me?
11	PUBLIC COMMENT MODERATOR: We sure can. Go ahead,
12	please.
13	UNIDENTIFIED MALE SPEAKER: I'd just like to express
14	my opinion on separating Boyle Heights and East LA.
15	Boyle Heights and East LA are two separate communities.
16	They have different police departments, different water
17	departments; just like the previous caller had said. The
18	two communities of interest that deserve their own
19	representation. They've been doing it for the past
20	twenty, thirty years. We hope the Commission follows map
21	T-1 that was just put up today. It's a good start to
22	keeping those communities in Sacramento with a voice.
23	Thank you. Bye.
24	PUBLIC COMMENT MODERATOR: Thank you. Up next,
25	we've got caller 7592, and after that will be caller

1 0003.

2	Caller 7592, please follow the prompts. Go ahead.
3	UNIDENTIFIED MALE SPEAKER: Hi. Good afternoon. In
4	regards to state Assembly redistricting, (indiscernible)
5	is split between two districts. And in regards to Santa
6	Clara County, thank you for having the Franklin-McKinley
7	School District all or almost all in the Alum Rock
8	district. However, it still seems to me that all of the
9	Santa Clara County districts should be modified.
10	The Golden Triangle area of San Jose is still
11	divided between two districts, and the West Sally (ph.)
12	communities are still split among three districts. For
13	visualization of my district modifications, based on the
14	November 10th draft Assembly districts, the file had
15	public input 33110 can be uploaded. So that's public
16	input 33110.
17	So I'm working on a I'm trying to have the maps
18	for the for my recommended modifications based on
19	today or yesterday's draft plan. I hope to have that
20	submitted later today. But yet, I think the state
21	Assembly districts in the latest visualization for Santa
22	Clara County, I think they all they all need to be
23	modified. The Alum Rock district, the Fremont district,
24	the Sunny Tino (ph.) district, the Grotous Cruz (ph.)
25	district. I might be forgetting one or two.




1	PUBLIC COMMENT MODERATOR: Twenty seconds.
2	UNIDENTIFIED MALE SPEAKER: But it seems to me it
3	seems to me they should all be modified. So I'll try and
4	send my latest maps later today. Thank you so much.
5	PUBLIC COMMENT MODERATOR: Thank you. Up next,
6	we've got caller 0003, and after that will be caller
7	7170.
8	Caller 0003, please follow the prompts. Go ahead.
9	MS. NIMMERS: Hi, can you hear me?
10	PUBLIC COMMENT MODERATOR: We sure can. Go ahead,
11	please.
12	MS. NIMMERS: Okay. Good afternoon, Commissioners.
13	My name is Kristin Nimmers. I'm organizing coordinator
14	with the Black Hub, working with local organizations and
15	coalition members in the Central Valley and Bay area.
16	I'm calling to ask that the Commission map put those good
17	Black communities in the Fresno area around Fig Garden
18	Loop West of the 99, and in Old Fig between Bullard and
19	Shaw. These communities are very different from Clovis
20	and borders surrounding, more rural farm working
21	communities and should all be included in the COI Fresno
22	district.
23	The Hub has submitted an example of small
24	adjustments the Commission can make to its current
25	structure that protect these communities of interest,

1	while also creating the necessary VRA districts. I'd
2	urge the Commission to look at that submission and ensure
3	the protection of Black communities in the Fresno metro
4	area.
5	Additionally, in regards to the Bay area, the
6	Commission is still pairing Vallejo with the rest of
7	Solano, and (indiscernible) Contra Costa communities like
8	Vessel Island (ph.) and Discovery Bay. Vallejo should be
9	in the ECC district, paired with Bay Point, Antioch, and
10	Pittsburg, as they share similar community interests,
11	amenities, and demographics.
12	Thanks so much for your time, your hard work on the
13	maps, and for ensuring the protection of COIs throughout
14	the state. Thank you.
15	PUBLIC COMMENT MODERATOR: Thank you. And a
16	reminder to all of our callers, you're public input is
17	being interpreted by ASL and live captioned by our
18	captioners. Please take your time with city and county
19	names and numbers.
20	Up next, we've got caller 7170, and after that will
21	be caller 4607.
22	Caller 7170. Go ahead.
23	MR. SHELDON: Hi. My name is Steve Sheldon. I've
24	lived in Orange County for nearly fifty years. And I'd
25	like to have the Commission look at the quality of

1 comments versus the quantity of comments. I'm very
2 pleased that the recent visualization has Tustin with
3 Irvine, as it should be, but I'm concerned that that
4 might change back, because Irvine and Costa Mesa do not
5 belong together. The Irvine should be in a district with
6 the City of Tustin and North Tustin and perhaps, St.
7 Forbes (ph.).

8 My concern is that the -- you know, the bulk of the 9 testimony that is out there, the Commissioners, like many 10 have said, that testimony is just to connect with Irvine, 11 yet I believe that's different. I've researched the 12 database and thirty-two people stated Costa Mesa and 13 Newport Beach belong together; the two cities do belong 14 together. The newly-formed People's Redistricting 15 Alliance put up thirty-one comments about Costa Mesa and 16 their executive director, Daniel Ichinose -- and I 17 apologize if my pronunciation's wrong -- put up seventeen 18 of his own comments, putting Costa Mesa with Irvine --19 PUBLIC COMMENT MODERATOR: Thirty seconds. 20 MR. SHELDON: -- even though Mr. -- even though Mr. 21 Ichinose lives in Los Angeles, not in the area. 22 I would suggest that we look at this as Astro 23 turfing for really what it is. There is a, you know, 24 Astro turf effort going on to have the Commission look at 25 this from the view that is not -- it is quantity versus

109



1quality.2FUBLIC COMMENT MODERATOR: Ten seconds.3MR. SHELDON: Please read my letter my letter4from Steve Sheldon I believe summarizes the situation5well. Thank you.6FUBLIC COMMENT MODERATOR: Thank you. Up next,7we've got caller 4607, and after that will be caller81595.9Caller 4607. Go ahead.10MS. TRAN: Hi. My name is Yung Tran. And I called11last week but I wasn't able to get through, so I wanted12to call again. I saw the Assembly district for Little13Saigon and I believe that it will dilute Little Saigon14and the future growth of our growing community if you15don't include part of Huntington Beach into our district.16We don't do any shopping or even travel to Cypress or17Benton (ph.). Someone called in earlier to ask to keep18Cypress with the North Orange County district and we
MR. SHELDON: Please read my letter my letter from Steve Sheldon I believe summarizes the situation well. Thank you. PUBLIC COMMENT MODERATOR: Thank you. Up next, we've got caller 4607, and after that will be caller 1595. Caller 4607. Go ahead. MS. TRAN: Hi. My name is Yung Tran. And I called last week but I wasn't able to get through, so I wanted to call again. I saw the Assembly district for Little Saigon and I believe that it will dilute Little Saigon and the future growth of our growing community if you don't include part of Huntington Beach into our district. We don't do any shopping or even travel to Cypress or Benton (ph.). Someone called in earlier to ask to keep
 from Steve Sheldon I believe summarizes the situation well. Thank you. FUBLIC COMMENT MODERATOR: Thank you. Up next, we've got caller 4607, and after that will be caller 1595. Caller 4607. Go ahead. MS. TRAN: Hi. My name is Yung Tran. And I called last week but I wasn't able to get through, so I wanted to call again. I saw the Assembly district for Little Saigon and I believe that it will dilute Little Saigon and the future growth of our growing community if you don't include part of Huntington Beach into our district. We don't do any shopping or even travel to Cypress or Benton (ph.). Someone called in earlier to ask to keep
well. Thank you. PUBLIC COMMENT MODERATOR: Thank you. Up next, we've got caller 4607, and after that will be caller 1595. Caller 4607. Go ahead. MS. TRAN: Hi. My name is Yung Tran. And I called 11 last week but I wasn't able to get through, so I wanted 12 to call again. I saw the Assembly district for Little 13 Saigon and I believe that it will dilute Little Saigon 14 and the future growth of our growing community if you 15 don't include part of Huntington Beach into our district. 16 We don't do any shopping or even travel to Cypress or 17 Benton (ph.). Someone called in earlier to ask to keep
 FUBLIC COMMENT MODERATOR: Thank you. Up next, we've got caller 4607, and after that will be caller 1595. Caller 4607. Go ahead. MS. TRAN: Hi. My name is Yung Tran. And I called last week but I wasn't able to get through, so I wanted to call again. I saw the Assembly district for Little Saigon and I believe that it will dilute Little Saigon and the future growth of our growing community if you don't include part of Huntington Beach into our district. We don't do any shopping or even travel to Cypress or Benton (ph.). Someone called in earlier to ask to keep
<pre>7 we've got caller 4607, and after that will be caller 8 1595. 9 Caller 4607. Go ahead. 10 MS. TRAN: Hi. My name is Yung Tran. And I called 11 last week but I wasn't able to get through, so I wanted 12 to call again. I saw the Assembly district for Little 13 Saigon and I believe that it will dilute Little Saigon 14 and the future growth of our growing community if you 15 don't include part of Huntington Beach into our district. 16 We don't do any shopping or even travel to Cypress or 17 Benton (ph.). Someone called in earlier to ask to keep</pre>
 8 1595. 9 Caller 4607. Go ahead. 10 MS. TRAN: Hi. My name is Yung Tran. And I called 11 last week but I wasn't able to get through, so I wanted 12 to call again. I saw the Assembly district for Little 13 Saigon and I believe that it will dilute Little Saigon 14 and the future growth of our growing community if you 15 don't include part of Huntington Beach into our district. 16 We don't do any shopping or even travel to Cypress or 17 Benton (ph.). Someone called in earlier to ask to keep
 9 Caller 4607. Go ahead. 10 MS. TRAN: Hi. My name is Yung Tran. And I called 11 last week but I wasn't able to get through, so I wanted 12 to call again. I saw the Assembly district for Little 13 Saigon and I believe that it will dilute Little Saigon 14 and the future growth of our growing community if you 15 don't include part of Huntington Beach into our district. 16 We don't do any shopping or even travel to Cypress or 17 Benton (ph.). Someone called in earlier to ask to keep
 MS. TRAN: Hi. My name is Yung Tran. And I called last week but I wasn't able to get through, so I wanted to call again. I saw the Assembly district for Little Saigon and I believe that it will dilute Little Saigon and the future growth of our growing community if you don't include part of Huntington Beach into our district. We don't do any shopping or even travel to Cypress or Benton (ph.). Someone called in earlier to ask to keep
11 last week but I wasn't able to get through, so I wanted 12 to call again. I saw the Assembly district for Little 13 Saigon and I believe that it will dilute Little Saigon 14 and the future growth of our growing community if you 15 don't include part of Huntington Beach into our district. 16 We don't do any shopping or even travel to Cypress or 17 Benton (ph.). Someone called in earlier to ask to keep
12 to call again. I saw the Assembly district for Little 13 Saigon and I believe that it will dilute Little Saigon 14 and the future growth of our growing community if you 15 don't include part of Huntington Beach into our district. 16 We don't do any shopping or even travel to Cypress or 17 Benton (ph.). Someone called in earlier to ask to keep
13 Saigon and I believe that it will dilute Little Saigon 14 and the future growth of our growing community if you 15 don't include part of Huntington Beach into our district. 16 We don't do any shopping or even travel to Cypress or 17 Benton (ph.). Someone called in earlier to ask to keep
<pre>14 and the future growth of our growing community if you 15 don't include part of Huntington Beach into our district. 16 We don't do any shopping or even travel to Cypress or 17 Benton (ph.). Someone called in earlier to ask to keep</pre>
<pre>15 don't include part of Huntington Beach into our district. 16 We don't do any shopping or even travel to Cypress or 17 Benton (ph.). Someone called in earlier to ask to keep</pre>
16 We don't do any shopping or even travel to Cypress or 17 Benton (ph.). Someone called in earlier to ask to keep
17 Benton (ph.). Someone called in earlier to ask to keep
18 Cypress with the North Orange County district and we
19 agree with them.
20 Huntington Beach is important to Little Saigon. The
21 largest minority community in Huntington Beach is now
22 Asian Americans. For our Assembly district, please make
23 sure you add all North Garfield Street, in Huntington
24 Beach, all the way to (indiscernible) Point Street, and
25 not stop at Beach Boulevard. Remove Cypress, Benton, and

ecribers

2 interest with the	e. We don't have any community of ese cities. Allow Little Saigon to have er that will represent the heart of o include Huntington Beach. Thank you. ENT MODERATOR: Thank you. Up next,
	er that will represent the heart of o include Huntington Beach. Thank you.
3 an Assembly membe	o include Huntington Beach. Thank you.
4 Little Saigon, to	ENT MODERATOR: Thank you. Up next,
5 PUBLIC COMM	
6 we've got caller	1595, and after that will be caller
7 4832.	
8 Caller 1595	
9 MR. NICHOLSO	DN: All right.
10 PUBLIC COMM	ENT MODERATOR: Go ahead.
11 MR. NICHOLSO	DN: Good afternoon. Good after thank
12 you. Good aftern	noon. My name is Randy Nicholson (ph.).
13 I've lived in the	e community of Florence-Firestone for
14 over fifteen year	rs. I want to thank the Commission for
15 moving Florence-H	Firestone out of the 105 LA map and
16 putting us into t	the 110 LA map. Although the
17 (indiscernible) :	s not perfect, our community members are
18 happy with the sa	ame and want to thank you for putting us
19 with some of our	communities, which I, personally, feel
20 is extremely impo	ortant.
21 We ask for y	your help with a minor cleanup
22 modification and	ask you to also place our next-door
23 neighbor, unincom	rporated Walnut Park and Huntington Park,
24 in the same LA 13	0 map. It is imperative to have Walnut
25 Park and Florence	e-Graham, which have been together for

ecribers

1	the past century, as this map is splitting of
2	unincorporated islands will diminish our voices and
3	(indiscernible) that we have fought so hard to be
4	(indiscernible) over the past thirty years. This cleanup
5	will also
6	PUBLIC COMMENT MODERATOR: Thirty seconds.
7	MR. NICHOLSON: increase the excess of four
8	percent deviation that you have in the Gateway map, and
9	it will also help balance the Latino numbers in the
10	Gateway map. Please see the Latino equal representation
11	map that was submitted today, as this map will accomplish
12	this request.
13	Thank you, again, for your time and consideration
14	for this minor change.
15	PUBLIC COMMENT MODERATOR: Thank you. Up next,
16	we've got caller 4382, and after that will be caller
17	0590.
18	Caller 4382. Go ahead.
19	MS. WERNER: Yes, hello. My name is Rondi Werner.
20	I've lived in Glendale for over thirty years and I'm a
21	long-time officer of the Adams Hill Neighborhood
22	Association in South Glendale, and I'm vice-president of
23	the Glendale Homeowners Coordination Council. Our member
24	neighborhood associations, which represent over 100,000
25	residents are very opposed to spinning off part of



1 Glendale from Assembly district 43.

2	Glendale is a charter city that shares common
3	interests, such as the Glendale Community College
4	district, Glendale Unified School District, Glendale
5	Police Department, Glendale Water & Power, and so on.
6	Lumping part of our city in with East LA would create
7	chaos and marginalize the most vulnerable residents in
8	our city. Putting the city would also disenfranchise and
9	segregate residents in under-served communities, people
10	we all want to help. Recent demographic studies of
11	Glendale have shown that there is no racially polarized
12	voting in our city. By dividing our population in half
13	would only cause
14	PUBLIC COMMENT MODERATOR: Thirty seconds.
15	MS. WERNER: under-represented communities to
16	lose their voice in Sacramento. Spinning off Sunland-
17	Tujunga, and Las Crescenta in the North would make much
18	more sense. Please leave the GLENLA map unchanged from
19	the 2010 borders. Thank you very much.
20	PUBLIC COMMENT MODERATOR: Thank you. Up next,
21	we've got caller 0590, and after that will be caller
22	6667.
23	0590, if you could please follow the prompts. Go
24	ahead.
25	UNIDENTIFIED MALE SPEAKER: Hi. Thank you very much

1	for your time. I am a thirty-five-year resident of Santa
2	Clarita, and I am calling in in support of the CA 25
3	draft map that included AV and SCV. We are communities
4	of common interests, which is not true of Simi Valley.
5	And I would like to make sure that we do not add back
6	Simi Valley, because I think doing so simply marginalizes
7	the minority communities in the SCV and the AV. And
8	thank you very much.
9	PUBLIC COMMENT MODERATOR: Thank you. Up next,
10	we've got caller 6667, and after that will be caller
11	3422.
12	Caller 6667. Go ahead.
13	DR. LIEBOWITZ: Hello. I hope you can hear me. My
14	name is Dr. Irving Liebowitz (ph.). I represent Agudath
15	Israel of California. We're an advocacy group in the
16	Jewish community and have been very active in
17	redistricting for quite a number of years. About ten
18	years ago, we worked very hard to create Assembly
19	district 50, which included the Jewish community and gave
20	us a voice, finally, in the legislature. It included the
21	Hancock Park area in Los Angeles, Beverly Fairfax, Pico-
22	Robertson, parts of West (indiscernible), and West LA.
23	That district in your current iteration has now been
24	broken into three parts and we, basically, do not have a
25	Jewish district at all.

We have unique issues around antisemitism and some 1 2 other issues that need to be represented, and it's 3 important we are the ultimate community of interest 4 because of that (indiscernible) in clusters around our 5 synagogues, et cetera, et cetera. In addition, we're looking at other communities of 6 7 interest around the community. We're concerned about 8 what's going on in the valley. It seems like the valley just became a shuffled deck of cards and as many people 9 10 have said on this call, needs to be relooked at. 11 In addition, we're very concerned about what's going 12 on in the Latino community. Boyle Heights and East LA 13 need to be separated. 14 PUBLIC COMMENT MODERATOR: Twenty seconds. 15 DR. LIEBOWITZ: The immigrant communities of Boyle 16 Heights, Pico Union, and central Alameda need to be 17 worked together to create the proper Latino 18 representation. The same issues are going on in the 19 African American communities. We are very concerned that 20 the Voting Rights Act is not being followed --21 PUBLIC COMMENT MODERATOR: Thank you. Up next, 22 we've got caller 3422, and after that will be caller 8143. 23 24 Caller 3422, please go ahead. 25 Good evening. (Audio interference) from NATALIE:

www.escribers.net | 800-257-0885

cribers

1	the $12/2$ to $12/4$ (audio interference). By drawing (audio
2	interference) Latinos EPAP to 56.45 percent. This action
3	will lose the voices of those most vulnerable who need
4	(audio interference) you are attempting to draw. Why
5	would the Commission do that? It simply doesn't make
6	sense.
7	If you understand the region, you would know about
8	lifestyle, economic, and socioeconomic needs between La
9	Quinta and the poorer communities of color across (audio
10	interference) are extremely different. The median rent
11	in La Quinta is 1,317 per month, while it is 927 per
12	month in Indio. The value of property is even different.
13	For example, the home median value in La Quinta is
14	398,000 while in Indio, it's just 281,000.
15	I know there have been a lot of voices (audio
16	interference), but I recommend the Commission remember
17	the criteria and work to create a strong PRA district in
18	which actual Latino representation is possible. Thank
19	you for your time.
20	PUBLIC COMMENT MODERATOR: Thank you. Up next we've
21	got Caller 8143 and after that will be Caller 9389.
22	Caller 8143. Go ahead.
23	NATALIE: Yes, hello. Good afternoon. My name is
24	Natalie, and I'm calling from I'm a worker at
25	(indiscernible). Thank you, Commissioners, for all your



1 hard work.

2	I am calling to urge in the Commission that you
3	protect the voice of our Latino families in California by
4	restoring the two Latino seats in L.A. representing L.A.
5	and Boyle Heights. What you have done to our latest map,
6	redemptions, it suppress the voices of a community that
7	have fought for too long to have voices heard.
8	I want to begin voice my support to keep two
9	Assembly districts, 51 and 53, representing Central Offer
10	A in East Los Angeles. The Latino community deserves
11	representation and it's your responsibility to reserve
12	it. Thank you very much for your time. Have a nice day
13	and happy holidays.
14	PUBLIC COMMENT MODERATOR: Thank you.
15	Up next, we've got called 9389 and after that will
16	be Caller 6959.
17	Caller 9389, go ahead. Caller 9389, can you hear
18	me? We cannot hear you. You could please press star 6
19	to your phone. Go ahead. If you could please check and
20	see if your phone is on mute, you're unmuted in the
21	meeting.
22	MS. GEORGE: Can you hear me?
23	PUBLIC COMMENT MODERATOR: Yeah, we can hear you.
24	MS. GEORGE: Okay, great. Hi, my name is Barbara
25	George and I live in Newport Beach, California. I'd like
	ejcribers

to thank the Commissioners for all the wonderful work
 that they are doing. And I pray that this task isn't as
 daunting as it seems.

4 I'd like for you to take into consideration keeping 5 the coastal cities together in Orange County. As you 6 begin the week redrawing the Congressional maps on behalf 7 of myself and over 1,000 other citizens who have 8 interacted with the Commission, I'm asking you to please 9 hear our voices. Separating the coastal communities 10 diminishes their ability to fight for the infrastructure 11 needed to support their economy and they deserve one 12 representative.

13 And coastal cities face unique issues that their 14 inland counterparts do not. And they require important 15 working relationships with the California Coastal 16 Commission and the Army Corps of Engineers. And climate 17 is changing and we need a representative to represent all 18 of our coastal interests and protect our beachfront 19 beauty, tourism, and business interests. 20 We have a lot in common, these coastal 21 communities --22 PUBLIC COMMENT MODERATOR: Twenty seconds. 23 MS. GEORGE: -- and we do not have those things in 24 common with the L.A. coastal communities. And I'm asking 25 you, please, to take into consideration keeping us

www.escribers.net | 800-257-0885

cribers

1	together. Thank you so much for your time and have a
2	great day.
3	PUBLIC COMMENT MODERATOR: Thank you.
4	Up next, we've got Caller 6959 and after that will
5	be Caller 1043.
6	Caller 6959.
7	MS. WEI: Can you hear me?
8	PUBLIC COMMENT MODERATOR: Oh, we sure can. Go
9	ahead.
10	MS. WEI: Thank you. Hi, this is Hung Wei. I'm a
11	council member with the Cupertino and a former Fremont
12	Union High School District board member. I'm speaking to
13	express my own observations in my personal capacity in
14	relation to the Congressional redistricting.
15	First, I really want to thank you for all your hard
16	work, Commissioners. We in Cupertino recognize that the
17	Cupertino residents have similar priorities and
18	challenges with the residents in cities like Sunnyvale,
19	Santa Clara, Milpitas, and Fremont. Therefore, I
20	strongly recommend adoption of the draft map labeled CD
21	Very Sunny Draft.
22	As a member of the Cupertino City Council, I
23	understand how Cupertino is home to many, many technology
24	workers who commute to and from between Cupertino and the
25	technology job centers within cities such as Sunnyvale,

Santa Clara, Milpitas, and Fremont. Each one of our
cities is home to technology workers in the thousands and
all our cities have a strong shortage of affordable
housing, limited public transit system, and much traffic
congestion.
PUBLIC COMMENT MODERATOR: Thirty seconds.
MS. WEI: As a result, Cupertino and other cities
really need to work together so that we are leaders, and
residents can work with our Congressional leaders to
resolve, you know, all the problems with our affordable
housing and traffic congestion.
PUBLIC COMMENT MODERATOR: Fifteen.
MS. WEI: I strongly recommend that you adopt the CD
Very Sunny Draft and thank you so much for your time and
your hard work.
PUBLIC COMMENT MODERATOR: Thank you.
Up next, we've got Caller 1043 and after that will
be Caller 7369.
Caller 1043. Caller with the last four digits 1043,
if you could please press star 6 to unmute. Go ahead.
Caller 1043.
UNIDENTIFIED SPEAKER: Hello. Can you hear me okay?
PUBLIC COMMENT MODERATOR: I can. Go ahead.
UNIDENTIFIED SPEAKER: Yes, dear Commissioner, I
have to make a comment on so-called in the last couple of

ecribers

1	months. I have spent at least a couple of hour on the
2	phone waiting today since I wasn't able to make the
3	public comment on Saturday night.
4	Commissioner Andersen, we appreciate your comment on
5	proposing that of North Califa Street in Huntington Beach
6	should to be added to Little Saigon. And there was a
7	little suggestion to also remove the sentence. Thank you
8	for the comments. This comment make us so excited
9	because it show that you have heard our voices. However,
10	the map that came out today had none of this changes.
11	And also, add Cypress to the map.
12	It's very concerning that we won't have the rights
13	and the district for Little Saigon at all (indiscernible)
14	no different in this process. Can we are now asking to
15	the map today at all up the Huntington Beach
16	(indiscernible) Street to the end of Seaport Street, keep
17	our youth together and the school district business as
18	opposed together (indiscernible)
19	PUBLIC COMMENT MODERATOR: Thirty seconds.
20	UNIDENTIFIED SPEAKER: interest to Little Saigon.
21	Remove station of our Spanish community also with the
22	(indiscernible) is going to grow at the Euclid Avenue
23	lost Spanish community should go to the Santa Anna. We
24	are begging and asking you to give us the rights
25	PUBLIC COMMENT MODERATOR: Fifteen.

ecribers

1	UNIDENTIFIED SPEAKER: (indiscernible) to grow.
2	Thank you very much. God bless. Good bye.
3	PUBLIC COMMENT MODERATOR: Thank you.
4	And as a reminder for those calling in, please speak
5	at a steady pace and take your time with county names,
6	city names, and numbers. That will help with the
7	interpretation and with hearing what you're saying.
8	Caller 7369 is next and after that will be Caller 2911.
9	Caller 7369, if you could please follow the prompts
10	by pressing star 6. Caller 7369, we know you've been
11	waiting a long time. Thank you so much. The floor is
12	yours.
13	MR. UNAI MONTES: Thank you very much. My name is
14	Unai Montes, U-N-A-I, M-O-N-T-E-S. And like other
15	callers, I've been very concerned about what I'm seeing
16	in Los Angeles County and what appears to be a loss of a
17	Latino seat. I think, ultimately, beyond the points that
18	have been made already today, what we need to note is
19	that these areas that are losing an additional vote in
20	the state Assembly are areas that were disproportionately
21	impacted by COVID-19.
22	It's not just that they are Latino seats because
23	they have high counts of Hispanic surnames. They're
24	Latino seats because they have a high concentration of
25	essential workers, high concentrations of Asian



1	households, high concentration of folks that have mixed-
2	status families, a high concentration of folks that have
3	basically been excluded from federal relief, and just
4	excluded from all of the early rounds of vaccination
5	because it involved, you know, basically having online
6	access access to a private vehicle.
7	They are very specific Latino populations, you know,
8	traditionally who have lived on the East side of Los
9	Angeles in Los Angeles County, and to shrink the total
10	number of Latino seats beyond all of the things that we
11	know about the constitutional mandate to maintain those
12	seats
13	PUBLIC COMMENT MODERATOR: Thirty seconds.
14	MR. MONTES: feels fundamentally wrong. It
15	reflects a gentrification of our Assembly. And I don't
16	think we want I don't think it's anyone's intention to
17	gentrify our Assembly by removing a Latino seat. So
18	please keep the total number of Latino seats the same if
19	not increasing them from 2010. Thank you.
20	PUBLIC COMMENT MODERATOR: Thank you.
21	Up next we've got Caller 2911 and after that will be
22	Caller 9823.
23	Caller 2911, if you could please follow the prompts
24	to unmute. Go ahead.
25	MS. ERIKAT: Good afternoon, Commissioners and

1	everyone on the line. My name is Jeanine Erikat with the
2	Partnership for Advancement of New Americans. And I'll
3	be speaking on adjusting Assembly maps for San Diego.
4	Like so many of you today I've been on the line for
5	over three hours. And so when I say that I'm calling on
6	behalf of a Black, African, Middle Eastern, Muslim
7	refugee community in San Diego, that's because so many of
8	them couldn't be on the line for this long. So again
9	speaking in community in the neighborhoods of City
10	Heights, La Mesa, Lemon Grove, Southeast San Diego,
11	Spring Valley, and El Cajon.
12	Our organization has participated in a very
13	intentional nonpartisan, community-driven process to
14	understand our shared priorities and discuss why we
15	should be kept together. During this process,
16	communities were also able to identify the social
17	demographic characteristics, economic interests, and
18	their shared policy priorities, such as economic
19	development, criminal justice, mental health services,
20	and housing. And you've heard for months the needs of
21	the and concerns of these communities.
22	I'd like to keep it brief and just say that in the
23	La Mesa Spring Valley map
24	PUBLIC COMMENT MODERATOR: Thirty seconds.
25	MS. ERIKAT: we want to say we want to ask



1	that you bring in La Presa, Mid-City, Normal Heights into
2	this district and the rest of Skyline, Paradise Hills,
3	and the portion of southeastern San Diego by the 94 that
4	was split. In the (indiscernible) San Ysidro map
5	PUBLIC COMMENT MODERATOR: Fifteen.
6	MS. ERIKAT: take out Oakland and moving to
7	central San Diego is very concerning that you're
8	splitting a huge community of interests who's already
9	been historically disenfranchised. Again, bring in in
10	the Central San Diego, El Cajon into the district and
11	pair with the Mesa community.
12	PUBLIC COMMENT MODERATOR: Thank you.
13	Up next we've got Caller 9823 and after that will be
14	Caller 5046.
15	Caller 9823, go ahead.
16	UNIDENTIFIED SPEAKER: Hi, I would like to urge that
17	Boyle Heights and East L.A. be separated as they are two
18	different communities, one being in the City of Los
19	Angeles while the other is in the county.
20	I would also like to suggest that we do more to
21	connect immigrant communities by keeping Boyle Heights,
22	Pico-Union and South Central together. And in doing
23	this, it will ensure compliance with the Voting Rights
24	Act by ensuring the two districts in central L.A. exceed
25	50 percent of the Latino voting age population, not just



1	one. Thank you for your time.
2	PUBLIC COMMENT MODERATOR: Thank you.
3	And up next we've got Caller 5046 and after that
4	will be Caller 8885.
5	Caller 5046, if you could please follow the prompts.
6	Go ahead.
7	ANDREW: Hi, this is Andrew and I'm calling from
8	Culver City. I am calling in response to this latest
9	iteration. As you know, you have a State Senate
10	district, you have and a Congressional district which
11	ties Culver City to parts of the airport and to East L.A.
12	And Culver City is at a crossroads between West L.A., the
13	LAX area, and East L.A. All we are asking, as you did
14	with your previous iteration, is to make Culver City a
15	part of the West Side district. And that way you can
16	also better protect the VRA district in question and
17	unite the Orthodox community, as was brought up with
18	earlier callers.
19	In your previous iterations, if you put Beverly
20	Hills and the Pico Robertson (ph.) area over in that
21	that district with West Hollywood, and then you can take
22	some of those communities that were brought up around USC
23	that have historically been part of an African-American
24	district, and make sure that they have appropriate
25	representation as well.



There's been a lot of comment --1 2 PUBLIC COMMENT MODERATOR: Thirty seconds. ANDREW: -- about uniting Culver City. Thank you 3 4 very much. Oh, sorry, there's a lot of comment about 5 uniting Culver City and bringing it together in one 6 district. We just ask that one of these districts tie to 7 the West Side so that Culver City's combined identity can 8 be respected in all of those areas, and united with the 9 Silicon Beach (ph.) community where it shares a lot of 10 tech and environmental resources. Thank you so very much 11 for all of your time. 12 PUBLIC COMMENT MODERATOR: Thank you. 13 Up next we've got Caller 8885 and after that will be 14 Caller 4590. 15 Caller 8885, if you could please follow the prompts 16 to unmute by pressing star 6. Go ahead. 17 MR. BREWER: Hello there. Can you hear me? PUBLIC COMMENT MODERATOR: We sure can. 18 19 MR. BREWER: Hello. Yes, my name is David Brewer. 20 I live in Victorville, California. I'm recently a 21 current person running for California governor. I have a 22 big concern of the separation of the high desert and San 23 Bernardino going to L.A. County. Most people move from 24 L.A. County to San Bernardino County due to the cost of 25 living and higher taxes than L.A. County. We cannot

127



1 afford that.

2	Therefore, I am asking that the Commission sit down
3	with local politicians and redraft the map more suited to
4	current atmospheres and stuff like that to actually bring
5	to the people and allow us to vote on which map we decide
6	is best. Listen to the people. I have been listening to
7	these conversations all night and if nothing else, it
8	says that the people should have a voice in this, whether
9	they like it or they don't. So I'm asking you to please
10	consider going
11	PUBLIC COMMENT MODERATOR: Thirty seconds.
12	MR. BREWER: to our local levels and sitting down
13	and drafting up new maps with our local levels, our
14	mayor, our business, everything. Please consider the
15	people's voice. Thank you.
16	PUBLIC COMMENT MODERATOR: Thank you.
17	Up next we've got Caller 4590 and after that will be
18	Caller 1143.
19	Caller 4590, if you could please follow those
20	prompts. Go ahead.
21	DR. SANDERS: Hi. My name is Dr. Sabrina Sanders
22	and I'm calling from the Long Beach area. Thank you so
23	much for keeping Long Beach together as much as possible,
24	and for your work on the Assembly maps, and for the time
25	that you've put into protecting VRA districts. Equity

and racial justice is incredibly important to our 1 community and to me personally. And I live in Long Beach 2 3 because of its diversity. My wife and I are both 4 African-American women, celebrate diversity and LGBTQ 5 support that we see in our neighborhood and across all of 6 the City of Long Beach. 7 Over the past ten years, we've tackled some really 8 difficult issues as a community and we've been lucky to 9 have support from our State and our Congressional 10 officials. Housing and education have been a way of 11 bringing about robust conversations from people in the 12 community across Long Beach, and we haven't shied away 13 from talking about them. Equity has become a component 14 of almost nearly all of our policy debates. 15 Thank you for keeping our city as together as 16 possible so that we can continue to strengthen our work. 17 And I hope that the progress we're able to make not only 18 benefits --19 PUBLIC COMMENT MODERATOR: Thirty seconds. 20 DR. SANDERS: -- my community, but all of 21 California. Thank you so much. Have a good evening. 22 PUBLIC COMMENT MODERATOR: Thank you. 23 And up next we've got Caller 1143 and after that 24 will be Caller 8224. 25 Caller 1143, if you could please follow the prompts.



1 Go ahead.

2	MR. SWANSON: Commissioner A, thank you for taking
3	my call today and taking public comment. My name's Eric
4	Swanson. I'm the president of Hesperia Unified School
5	District and we're the largest employer in the high
6	desert. And what we are is a school district that helps
7	other school districts around us, you know, all try to
8	make sure that we're for the smaller school districts
9	that aren't able to, you know, do the different things
10	themselves.
11	One of the things that this map will do with putting
12	us together with Antelope Valley is going to be very
13	detrimental to what we're able to do here. Not only does
14	it in the Victorville area split, I believe, around seven
15	school districts, it splits many, many school districts
16	on the Antelope Valley area, too. And this doesn't make
17	any sense. And one of the things we've been trying to do
18	as a school district work very, very closely with the
19	other school districts and to make sure that we're on the
20	same page, making sure that different things are
21	happening, make sure our representation.
22	The other thing I can see that we've been trying to
23	work out really heavily in Hesperia is, is to make sure
24	our our our Latino vote our our Latino
25	community is not being split. By splitting Hesperia in

1	half and the Hesperia Unified School District in half
2	PUBLIC COMMENT MODERATOR: Thirty seconds.
3	MR. SWANSON: we're splitting the Latino
4	community. This just doesn't make any sense. So we just
5	do not have any connection that works between Antelope
6	Valley and the Victor Valley. If there was, we'd have a
7	big freeway between us. The way the education
8	PUBLIC COMMENT MODERATOR: Fifteen.
9	MR. SWANSON the way that everybody works there
10	is completely different. So I would please just request
11	that the the Commission come back and reconsider
12	keeping the two areas separated.
13	PUBLIC COMMENT MODERATOR: Thank you.
14	Up next we've got Caller 8224 and after that will be
15	Caller 2252.
16	Caller 8224, if you could please follow those
17	prompts. Go ahead.
18	UNIDENTIFIED SPEAKER: Hello? Do you hear me?
19	PUBLIC COMMENT MODERATOR: Yeah, we hear you.
20	UNIDENTIFIED SPEAKER: Okay.
21	PUBLIC COMMENT MODERATOR: Go ahead.
22	UNIDENTIFIED SPEAKER: Hi, I'm calling regarding my
23	Little Saigon community. I have call in and spoke
24	already last week, had a listen to the hearing on
25	Saturday night. I want to thank Commissioner Andersen



1	for (indiscernible) in Huntington Beach and Commissioner
2	Akutagawa for (indiscernible). So I was so excited and
3	looking forward to seeing the new revise Assembly map
4	this morning and none of the suggestions were taken.
5	I'm very confused. Today is your last day to look
6	at the Assembly district (indiscernible) from our Little
7	Saigon community. (Indiscernible) map and
8	(indiscernible) to see (indiscernible) in Huntington
9	Beach important to keep our children's school district
10	where the Huntington (indiscernible) majority of the
11	Americans live in there. (Indiscernible) everything is
12	(indiscernible) they belong with some (indiscernible)
13	Latino community. (Indiscernible) they belong with
14	Anaheim
15	PUBLIC COMMENT MODERATOR: Thirty seconds.
16	UNIDENTIFIED SPEAKER: Anaheim and Latino
17	community. Thank you. Thank you again. And God bless
18	you. Thank you.
19	PUBLIC COMMENT MODERATOR: Thank you.
20	Up next we've got Caller 2252 and after that will be
21	Caller 5958.
22	Caller 2252, please follow the prompts. Go ahead.
23	UNIDENTIFIED SPEAKER: (Foreign language spoken).
24	PUBLIC COMMENT MODERATOR: Up next we've got Caller
25	5958 and after that will be Caller 0106.



Caller 5958, go ahead. Caller 5958, you are
unmuted, but we do not hear you. Could you please check
to see if your phone is on mute?
JEAN: Good evening, Commissioners. Can you hear me
now?
PUBLIC COMMENT MODERATOR: We sure can. Thank you.
Go ahead.
JEAN: Great. Thank you. My name is Jean and I
live in downtown Long Beach. Thank you for your service
on this Commission and for all you're doing for
Californians.
For me, what really stands out has been how much you
all have been able to take in our feedback and really
translate that onto the map. I also work really closely
with the Port of Long Beach and I can't express how
important federal leadership is to our port, especially
right now. We are in a cargo congestion crisis and
Congressional representation that understands the port is
really critical. I know you will be looking at those
maps later this week.
And so I just wanted to add that the Port of Long
Beach and the Port of Los Angeles need to be in separate
Congressional districts. They're competitors in a way
that makes our ports stronger, and especially during the
supply chain crisis, I have two having two federal

escribers

1	representatives has been critical. Forty percent of
2	America's cargo goes through these ports and they're the
3	largest in the country, up 40 percent. So your work in
4	placing both ports with their respective cities is so
5	important.
6	Thank you and America's economy thanks you. You all
7	have a really big job to do. So thank you for taking the
8	time to listen to us.
9	PUBLIC COMMENT MODERATOR: Thank you.
10	Up next we've got Caller 0106 and after that will be
11	Caller 0784.
12	Caller 0106, that's a call go ahead.
13	MR. NEVON WATSON: Good evening, Commissioners. My
14	name is Navon Watson. I've called today to speak on
15	behalf of Long Beach City College. We are one college
16	district with two campuses in Long Beach, but our
17	district also serves Lakewood and Signal Hill. We mostly
18	engage with you all on the Congressional map especially
19	because education is so heavily influenced by federal
20	policy and because it is so important to us to keep our
21	two campuses in a single Congressional district. We've
22	been consistently engaging with this Commission as a way
23	to look out for our 24,000 students, about 36 percent who
24	are full time. We rely on federal representation and
25	advocacy for our students to succeed.



1	Thank you for putting both of our campuses in the
2	same Assembly district. We see that as a good sign for
3	things in the future. Please continue this trend and
4	our and and our campuses together in your final
5	Senate and Congressional maps as well. Thank you again
6	for all you are doing, and we appreciate you taking into
7	consideration our feedback.
8	PUBLIC COMMENT MODERATOR: Thank you.
9	Up next, we've got Caller 0784 and after that will
10	be Caller 8817.
11	Caller 0784.
12	UNIDENTIFIED SPEAKER: Good afternoon,
13	Commissioners. Thank you for the opportunity to speak.
14	The current San Fernando Valley Assembly maps are too
15	broken to repair. In the last (indiscernible) Assembly
16	map in the valley needs to be scrapped. The current maps
17	in the San Fernando Valley break up longstanding and
18	cultural and economic ties that have long been how the
19	Valley has organized itself. We feel this is a last-
20	minute play by Commission staff and local corporate
21	interests to push maps that the San Fernando Valley
22	residents doesn't support.
23	The previous Assembly map (indiscernible) preserved
24	working neighborhoods in existence alignments better than
25	the current (indiscernible). And we urge you to do the
	Sector and the sector

1	right thing for the San Fernando Valley working
2	communities. Unite Tunica Lake
3	PUBLIC COMMENT MODERATOR: Thirty seconds.
4	UNIDENTIFIED SPEAKER: all of North Hollywood,
5	Valley Glen, and Van Nuys. Over 300 comments have been
6	submitted since Saturday on the San Fernando Valley
7	Assembly maps. And we urge you to fight back corporate
8	business interests.
9	PUBLIC COMMENT MODERATOR: Fifteen seconds.
10	UNIDENTIFIED SPEAKER: I appreciate your hard work.
11	Have a great day. Thank you.
12	PUBLIC COMMENT MODERATOR: Thank you.
13	Just a moment while I check on our schedule. Stand
14	by, everybody, please. We have another minute. Stand
15	by. I'm going to get an update here just a moment.
16	Thank you for your patience, everybody. Please stand by.
17	All right. Our captioners are going to help us
18	finish these callers before we go to break, everybody.
19	Thank you so much to our captioners. And thank you so
20	much to those who have called in and for your patience.
21	We know that you have been waiting a long time.
22	Up next, we've got Caller 8817 and after that will
23	be Caller 9575.
24	Caller 8817, go ahead. We can hear you.
25	CHRIS: Hello?



1	PUBLIC COMMENT MODERATOR: Yeah, we can hear you.
2	CHRIS: Good afternoon. My name is Chris and I'm
3	calling from Huntington Beach in Orange County. And I
4	want to thank the Commission for all their hard work so
5	far, especially hearing our comments that Orange County
6	coastal cities are a critical community of interest.
7	When you start with the Congressional districts
8	tomorrow, my hope is that you don't let Orange County
9	become victims of ripple effects that happen in Los
10	Angeles County. Instead, prioritize our interests.
11	Thank you for your time and have a great day.
12	PUBLIC COMMENT MODERATOR: Thank you.
13	And up next we've got Caller 9575 after that'll be
14	Caller 9457.
15	Caller 9575, please follow the prompts. Go ahead.
16	MS. KAREN DIAZ: Hi, good evening, Commissioners.
17	My name's Karen Diaz. I'm calling from the Coalition for
18	Humane Immigrant Rights. We want to commend you on the
19	dedication to serve all the Californians. Today I want
20	to provide feedback on State Assembly Iteration 12.46 and
21	the San Bernardino County. For San Bernardino SBCHR, we
22	love that you strengthen the federal Voting Rights Act
23	district at the Assembly level in the City of San
24	Bernardino. Community input from heartland residents
25	make it clear that they identify more with the urban



1	population in San Bernardino County rather than the rural
2	communities to our North. So thank you for the
3	iteration, which has edited to include Rialto in the
4	Northern parts of (indiscernible). But (indiscernible)
5	to respect the priorities of the Black community
6	(indiscernible).
7	We are proposing minor fixes that suggest having the
8	City of Colton again and this can be possible by making a
9	stop with those areas mentioned by cutting along
10	cutting along Alhambra Street. In addition to that, I
11	want to provide feedback on the (indiscernible)
12	iterations for the high desert (indiscernible).
13	PUBLIC COMMENT MODERATOR: Thirty seconds.
14	MS. DIAZ: We appreciate that you've kept the voting
15	rights of the district, but at Assembly level
16	(indiscernible) the communities of Hesperia, Lanco (ph.),
17	Victorville. We sent some written descriptions that
18	would strengthen this district by
19	PUBLIC COMMENT MODERATOR: Fifteen.
20	MS. DIAZ: expanding towards Avenue I and Ontario
21	Road as much as possible. And this could be made
22	possible by making some cuts in the Antelope Valley side
23	around Pear Blossom Highway, connecting it to a 138
24	highway instead of (indiscernible).
25	PUBLIC COMMENT MODERATOR: Thank you.



1	Up next, we've got Caller 9457 and after that will
2	be Caller 7840.
3	Caller 9457, if you could please follow the prompts.
4	Go ahead.
5	UNIDENTIFIED SPEAKER: (Foreign language spoken)
6	PUBLIC COMMENT MODERATOR: And as a reminder, if
7	you've called in today and you have not yet spoken and
8	you have not yet raised your hand, please press star 9.
9	We are getting down to our last callers. Again, that's
10	for Caller 2211, Caller 2313, Caller 4141, and Caller
11	4222. Please press star 9 if you would like to give
12	comment at this time.
13	Up next, we've got Caller 7840 and after that will
14	be Caller 1784.
15	Caller 7840. That's caller with the last four
16	digits 7840 you can now unmute by pressing star 6,
17	please. One more time for caller 7840, if you are ready
18	to give comment, please press star 6. Thank you for
19	listening, caller 7840.
20	Now we've got Caller 1784 and after that will be
21	Caller 0230 and that is my last hand. If you have not
22	yet given comment and you wish to give comment, please
23	press star 9.
24	Caller 1784, please follow the prompts to unmute.
25	Go ahead.

www.escribers.net | 800-257-0885

ecribers

1	UNIDENTIFIED SPEAKER: Well, let me tell you,
2	Commission that was probably the longest I've ever been
3	on hold, but I can only imagine what the 14 of you have
4	had to put up with for all this time. So thank you for
5	your patience. How do you speak I just want to talk
6	about go back up to the East Stanislaus, East San
7	Joaquin, and the mountain counties. I heard some callers
8	earlier call in on this.
9	I'm one of the folks that lives literally right on
10	the border of this this area and have property in the
11	high elevation and I have property in the lower
12	foothills. And I just want to say that I want to

13 appreciate Commissioner Andersen. I heard you on
14 Saturday. The motherlode region appreciates you trying
15 to keep everything together sincerely and the hard work
16 and you've been a real voice for -- for our communities.
17 However, I do want to call and say that I do agree
18 with what Commissioner Fornaciari and Turner I think,
19 Commissioner Yee if --

20 PUBLIC COMMENT MODERATOR: Thirty seconds.
21 UNIDENTIFIED SPEAKER: -- I'm not mistaken were
22 trying to do. If you draw a line from San Pedro to Lake
23 McClure, Copperopolis, Chinese Camp, La Grange, and
24 Knight's Ferry, all those communities share interests.
25 And I ask that you consider that compromise. Thank you.



1 PUBLIC COMMENT MODERATOR: Thank you. 2 Next up, we've got Caller 0230 and after that will 3 be Caller 8495. And that is my last hand. If you want 4 to give comment and you have not done so, please press star 9. 5 Caller 0230, please follow the prompts. Go ahead. 6 7 MS. O'REILLY-GREEN: Hi, my name is Meghan O'Reilly-8 Green. I'm the co-president of Starship PTO, the parent 9 organization that serves Orion Alternative School in 10 Redwood City, which integrates students from diverse 11 economic and racial backgrounds. 12 Redwood City is a very unique area of interest. You 13 know, we have many marginalized communities, which is 14 very different from other cities around us. And it 15 doesn't make a lot of sense to split our district in the 16 assemblies map. In the Congressional map does a lot 17 better in keeping the Redwood City district together. Ιf 18 we're split, then for the proposed Assembly map splits 19 Redwood City so our voices will be diluted on key policy 20 issues related to education. 21 It's extremely difficult to educate kids from a 22 really diverse background, but we figured it out. And so 23 I'm just asking to express support for the Assembly map 24 submitted by Veronica Esquivez. I ask you to keep 25 Redwood City intact and we'd like you to approve that map

141



submitted by Veronica Esquivez. 1 2 PUBLIC COMMENT MODERATOR: Thirty seconds. 3 MS. O'REILLY-GREEN: And thank you so much. This 4 has been (indiscernible) difficult but you guys have done 5 a great job. So thank you so much for all of your hard 6 work. 7 PUBLIC COMMENT MODERATOR: Thank you. 8 Up next, we've got Caller 8495 and after that will be Caller 2313. 9 10 And we see your hand, 8565. Thank you so much. 11 Caller 2211, if you want to give comment, please 12 press star 9. 13 Caller 4141, please press star 9. 14 Caller 4222, please press star 9. As you do not have your hands raised, you have not given -- you have 15 16 not yet given comment. 17 Also for Caller 8359, if you wish to give comment, 18 please press star 9. 19 Up next, we've got Caller 8495. Go ahead. 20 MS. RAHMO ABDI: Can you hear me? 21 PUBLIC COMMENT MODERATOR: We sure can. Go ahead, 22 please. 23 MS. ABDI: Good afternoon, Commissioners. Thank you 24 for the opportunity to speak. My name is Rahmo Abdi. 25 I'm a community organizer with PANA. Today I'm calling

142



on behalf of Black, African, Middle Eastern Muslim
 refugee communities in San Diego and the neighborhood of
 City Heights, (indiscernible), San Diego, Spring Valley,
 and El Cajon.

5 We live in underserved communities in San Diego, where we're shut out of all decision-making process. 6 We 7 want to bring change in our community by being a unified 8 voting block. The (indiscernible) community experienced 9 high rates of hate and homelessness with families 10 doubling up in the same home to afford rent and having to 11 face and navigate a new environment without language 12 assets. The La Mesa Spring Valley map brings the price 13 down to Mid-City, Normal Heights, into this district, as 14 well as the rest of Skyline, (indiscernible) and a small 15 portion of southeastern San Diego by the 94 that was a 16 split. (Indiscernible) take out El Cajon and move it 17 into the central (indiscernible). In the central, bring 18 El Cajon (indiscernible) into the district to pair with Mesa communities. Take out (indiscernible) Golden Hills 19 20 to pair with (indiscernible).

PUBLIC COMMENT MODERATOR: Thirty seconds.
MS. ABDI: (Indiscernible) community together and
give us an opportunity to change, to bring change to our
community. Our Black, African, Middle Eastern, and
Muslim refugee communities are tired of being on the



1	menu. It's time for us to be at the table. Thank you.
2	PUBLIC COMMENT MODERATOR: Fifteen seconds.
3	MS. ABDI: And please to keep our community
4	together.
5	PUBLIC COMMENT MODERATOR: Thank you.
6	And up next is Caller 2313. And after that is
7	Caller 8565. And those are our final hands before break.
8	Up next Caller 2313, if you could please follow the
9	prompts to unmute. Go ahead.
10	MR. NAVARRO CRUZ: Name is Pedro Navarro Cruz and
11	I'm here to support the (indiscernible) plan. I am a
12	resident of Fresno and I know it's very important to keep
13	the South Fresno region together as it has many urban
14	needs that the current AD31 lines dilute.
15	Also as a Latino male in a biracial (indiscernible)
16	Latino family, I also feel it is important not to only
17	keep Latinos close together, but also among African-
18	American and Muslim families. The proposed AG31 district
19	line in the MALDEF plan lets both communities in an
20	unprecedented way while also combining together Latino
21	communities of interest and a better thought-out manner.
22	Yes, I please urge you support this MALDEF plan.
23	There hasn't been many people speaking out for the
24	Central Valley in the Fresno area, at least in this
25	meeting that I've been listening to. Just urge you all



1	to not forget that this is a region in particular AD31,
2	this is where a lot of the folks that are farm workers
3	live in. And as we know, that agriculture is a major
4	contributor to the California economy. And this is
5	exactly where the those folks that work the fields and
6	contribute to that.
7	PUBLIC COMMENT MODERATOR: Twenty seconds.
8	MR. CRUZ: So please keep us in mind and thank you
9	all for your service. I know this is a very difficult
10	job you are doing and thank you for listening. Have a
11	good night.
12	PUBLIC COMMENT MODERATOR: Thank you.
13	And now Caller 8565, if you could please follow the
14	prompts. Go ahead.
15	UNIDENTIFIED SPEAKER: Good afternoon,
16	Commissioners. Thank you very much for your commitment
17	to the State of California in this daunting task that you
18	guys are faced with. I am a former neighbor, a council
19	member in the Valley Glen community in the San Fernando
20	Valley in L.A. County. And I ask that the communities of
21	Valley Glen, North Hollywood, Van Nuys, Toluca Lake, and
22	Valley Village be united into one district. This was
23	similar to the central San Fernando Valley district until
24	a couple of days ago, where you guys completely turned it
25	upside down and destroyed the Valley communities from



1	being united into one district. Please revert back to
2	former maps or adjust the current maps to accommodate for
3	that.
4	And I do understand that the staff has a very
5	difficult task and probably doesn't understand all parts
6	of the state equally. So please take that into account
7	when you're looking at this.
8	Also looking at the map, you guys have divided the
9	community of Glendale and that is really not
10	PUBLIC COMMENT MODERATOR: Thirty seconds.
11	UNIDENTIFIED SPEAKER: the appropriate way to do
12	it. I would actually suggest that you guys move some
13	population from GLENNLA can pick up more of Glendale
14	going all the way to the Hill communities, combining all
15	the flats of Glendale into one district. So at least do
16	that if you can't unite all of Glendale (indiscernible).
17	PUBLIC COMMENT MODERATOR: Ten seconds.
18	UNIDENTIFIED SPEAKER: And just unite San Fernando
19	Valley. I did have my parents on the line except they
20	hit the wrong button when they were speaking. You have
21	two others here
22	PUBLIC COMMENT MODERATOR: And Chair Toledo, that is
23	all of our raised hands at this time, I defer.
24	CHAIR TOLEDO: Thank you.
25	Thank you, California, for being so engaged in this



1	process. We appreciate all the written comments that
2	have come in, all of the testimony, and those who have
3	been waiting in line to give testimony.
4	We are going to take our lunch break and come back
5	after lunch. But if you want to provide comment to the
6	Commission, feel free to do so through our website and
7	through the many platforms that are available to you.
8	Thank you so much. And we'll see you after our lunch
9	break. Our lunch is from it will go to 4:15 4:45,
10	rather 4:45. Okay. So okay, 5:15 is what we need.
11	So we'll be back at 5:15.
12	(Whereupon, a recess was held from 4:32 p.m.
13	until 5:45 p.m.)
14	CHAIR TOLEDO: Welcome back to the California
15	Citizens Redistricting Commission. We are continuing on
16	with our visualization process. We have our draft maps
17	posted the maps for the State of California. We've
18	received public comment, a lot of public comment, and
19	we've been reviewing it all weekend and into the morning
20	and afternoon. And now it's time to have a conversation
21	around what we are prioritizing.
22	We've seen all the testimony. I'd like to get into
23	a conversation, a brief conversation because we don't
24	have too much time, about our priorities for refinement.
25	And so I'll just go around and check in with



1	Commissioners and see what they've heard and their top
2	one or two refinement priorities.
3	So I'll start with the person on my screen, in the
4	main screen, in the room. So that would be Commissioner
5	Andersen.
6	Commissioner Andersen, what are your top two
7	refinement priorities? And I'm writing them down so that
8	as we go through, we prioritize the ones that are the
9	top.
10	VICE CHAIR ANDERSEN: Okay. There are a lot all
11	through Southern California. I'm sure other people will
12	say those. So I will say my two will be the fixing
13	the Oakland the Rock Ridge area and seeing what we can
14	do about the vineyards and the gold country trade.
15	CHAIR TOLEDO: Vineyard and Oakland. Thank you,
16	Commissioner Andersen.
17	Commissioner Vazquez, you're two top priorities and
18	anything you want to say about the feedback that we've
19	received as well.
20	COMMISSIONER VAZQUEZ: Thank you. I would like to
21	continue to think through both South Los Angeles as well
22	as Northeast Los Angeles. Thanks.
23	CHAIR TOLEDO: Okay. Thank you. So South Los
24	Angeles and North did you say northeast Los Angeles,
25	NELA?

COMMISSIONER VAZQUEZ: Correct. 1 2 CHAIR TOLEDO: Or the whole region? 3 COMMISSIONER VAZQUEZ: The area of northeast Los 4 Angeles, which includes what's currently visualized as 5 GLENNLA and NELA. 6 CHAIR TOLEDO: Perfect. Thank you. 7 Mr. Kennedy? Commissioner Kennedy? 8 COMMISSIONER KENNEDY: What Commissioner Vazquez said and seeing if we can fix the Coachella Valley a 9 10 little bit better. Thank you. CHAIR TOLEDO: Okay. Coachella Valley I didn't even 11 12 have on. 13 All right. Let's go on to Commissioner Turner. 14 COMMISSIONER TURNER: Thank you, Chair. I'd like to 15 take a peek at South Fresno and the Los Angeles area in 16 general. 17 CHAIR TOLEDO: L.A. Okay. South Fresno and L.A. 18 Let's move on to Commissioner Fornaciari. Top two 19 priorities? 20 COMMISSIONER FORNACIARI: Well, we heard a lot about 21 the San Fernando Valley today and I think my other 22 priorities have already been said. 23 CHAIR TOLEDO: Thank you. 24 Commissioner Akutagawa? COMMISSIONER AKUTAGAWA: I would like to -- I'd like 25

1	to focus on come back to Orange County and the South
2	L.A. area particularly, too.
3	CHAIR TOLEDO: South L.A. Perfect.
4	All right. Commissioner Sinay.
5	COMMISSIONER SINAY: Thank you, Chair. Morgan
6	Heights, Sherman Heights, and just fixing that boundary.
7	That's a quick one. Coachella Valley and Redwood City
8	split.
9	CHAIR TOLEDO: Perfect. Redwood City. Excellent.
10	Commissioner Yee?
11	COMMISSIONER YEE: Yes, I would like to revisit the
12	Eastern Sierras, that huge district that we currently
13	have going all the way up to the Oregon border. See if
14	we can do something with that. Also, other things have
15	been mentioned, the Oakland split, rechecking Redwood
16	City. And then one I'll add is the Florence-Firestone.
17	We've gotten so much feedback on that, I'm not sure we
18	can do anything but want to double-double check that.
19	CHAIR TOLEDO: Thank you so much, Commissioner Yee.
20	Commissioner Sadhwani.
21	COMMISSIONER SADHWANI: Boyle Heights and East L.A.
22	and the San Fernando Valley. Thank you.
23	CHAIR TOLEDO: San Fernando Valley. Perfect. All
24	right.
25	So let's see hear from Commissioner Fernandez.

1	COMMISSIONER FERNANDEZ: Well, everybody has
2	already I had my top five and you guys have all said
3	it. I was the my top five, but they've already been
4	done. The East L.A., Boyle Heights, the Florence-Graham,
5	I had Florence-Graham, the Vineyard, the high desert
6	area, and the Sierras. So it's all been duplicated.
7	Thank you.
8	CHAIR TOLEDO: It's all there and we captured yours
9	as well. All right.
10	So we have Commissioner Le Mons.
11	COMMISSIONER LE MONS: I don't have anything
12	additional to add, Chair. Thank you.
13	CHAIR TOLEDO: Perfect. And then for me it would be
14	as the high Sierras (indiscernible) to the Oregon border
15	revisiting that as well as actually I would I'm
16	just going to focus on that would be my top priority.
17	Fresno, potentially. There might be a couple of changes
18	but minor potentially, but I think that's captured
19	already. All right. So thank you.
20	Anybody else? Commissioner Ahmad?
21	COMMISSIONER AHMAD: Thank you. I also agree with
22	the Boyle Heights question then also that long district
23	from Inyo all the way to the Oregon border is also a
24	priority of mine.
25	CHAIR TOLEDO: Thank you.




1	So let's get started. So I think what we're going
2	to do and I no. And so I think what we're going to do
3	is we're going to start with the most populous we're
4	going to start with Southern California. So we're going
5	to start with Southern California down near the border,
6	San Diego, and move our way up. And so let's start with
7	Southern California. We have Sivan on the in the
8	room, I guess.
9	MS. TRATT: Hello, Chairman.
10	CHAIR TOLEDO: Virtual room.
11	MS. TRATT: I'm in the room. I'm in the house.
12	CHAIR TOLEDO: You're in the house. You're in the
13	room. You're ready to go. All right. Perfect.
14	So some visualizations that you have for us, Sivan?
15	I know you've been working on some visualizations.
16	MS. TRATT: I don't have anything. I worked with
17	several Commissioners offline and perhaps they would be
18	better to explain those requested changes than I would
19	be.
20	CHAIR TOLEDO: So you've been working with
21	individual Commissioners. Those plans are posted as
22	potential refinements
23	MS. TRATT: Yes.
24	CHAIR TOLEDO: in our handouts, and we will be
25	going through them individually. But let's start with

www.escribers.net | 800-257-0885

ecribers

	155
1	Commissioner Sinay.
2	Commissioner Sinay?
3	COMMISSIONER SINAY: I'm trying. I'm trying. Okay.
4	CHAIR TOLEDO: No worries.
5	COMMISSIONER SINAY: If we zoom into them by the 94,
6	there's a piece that's been cut. I know it's
7	understandable just because we had
8	MS. TRATT: Oh, sorry, sorry, I lost it. There we
9	go. Okay.
10	COMMISSIONER SINAY: So that, yeah, if it would
11	be great to know if how many people that is and where
12	we would need to cut somewhere differently. Because this
13	is the area of Sherman Heights so that, you know, this
14	area is one that gets cut a lot. So it would be really
15	nice to have this full all the way up to the 94.
16	CHAIR TOLEDO: Any concerns from the floor about
17	adding this portion of let's highlight it and see how
18	many people live there.
19	And then while we're doing that, I'm just going
20	to here's the schedule that we have for right now.
21	The plan is to go until 6:15 in Southern California.
22	Hopefully, we'll be able to wrap those refinements issues
23	or at least be able to get through most of them, then
24	have a break at 6:15. Then when we come back, we do Los
25	Angeles 'til 7:30 and have a break. Come back at 7:45,




1	work on the Central Valley, then we'd work through the
2	Central Valley until about 9 o'clock, and we'd end with
3	the Northern California region.
4	So that's general I mean, some of there might
5	be some areas that take more time than other. I see a
6	lot more issues in the Southern California region and Los
7	Angeles region than I do in the Central Valley and
8	Northern California. But we'll allocate time
9	accordingly, but we'll try to maintain a fair proportion
10	of time being allocated to each region.
11	All right. With that, Commissioner Sinay, let's
12	look at population. We have 1,371 people in that area.
13	Shifting it
14	COMMISSIONER SINAY: (Indiscernible) it goes up to
15	5.1, right?
16	MS. TRATT: Yeah. So as was shown in the PDF that
17	is posted on the website, that would push CVSY into an
18	over 5 percent deviation. So the question would then
19	become for the Commission, where to take population out
20	and create a city split as the rest of the jurisdictions
21	in this district are kept whole.
22	COMMISSIONER SINAY: Yeah. My recommendation would
23	be to look at Bonita if we could do it split in
24	Bonita.
25	MS. TRATT: Perfect. So let me go ahead and accept

	100
1	this change.
2	COMMISSIONER SINAY: I don't know if other
3	Commissioners have any
4	MS. TRATT: And if you want to direct me on streets
5	or we can just start pulling and see how populated this
6	area is.
7	CHAIR TOLEDO: Let's hear from Commissioner
8	Fornaciari.
9	COMMISSIONER FORNACIARI: So in the community maps
10	that we've looked at, you know, Barrio Logan just goes
11	slightly over the bridge. We have it going further over
12	the bridge. Does anybody live there in that area or is
13	that just not populated out there? Where it says Ferry
14	Center. I mean, yeah, I guess it's not that much more
15	than I've seen. There's probably not many people living
16	in the area we would cut. So yeah, let's go to Bonita.
17	CHAIR TOLEDO: Thank you, Commissioner Fornaciari.
18	COMMISSIONER SINAY: I don't really have a
19	recommendation within Bonita. I'm sorry.
20	MS. TRATT: Okay. Well, in that case
21	CHAIR TOLEDO: This is a VRA area, is it? I see
22	them highlighted in yellow. I just want to verify.
23	MS. TRATT: Yes, it is.
24	CHAIR TOLEDO: Since it's a VRA area, can we please
25	put the Latino CVAP on?

1 MS. TRATT: Yes. The Latino CVAP is on and you can 2 see it in the pending changes box in this -- where my 3 cursor is circling. 4 CHAIR TOLEDO: Apologize. I meant to say Latino 5 heat map. 6 MS. TRATT: Oh, yes. One moment, please. I turned 7 the yellow off so hopefully you can see a little bit 8 better. 9 CHAIR TOLEDO: So it looks like the population is 10 evenly spread out throughout the city. 11 Commissioner Vinay? Can we zoom out in this 12 district and see if there's any --13 COMMISSIONER VINAY: I don't think that the red that 14 looked evenly spread is actually the heat map. 15 CHAIR TOLEDO: Oh, you think that --16 COMMISSIONER VINAY: That's a color to differentiate 17 it like with Spring Valley. I thought it was when you 18 said that and I was like, wait. 19 MS. TRATT: Are you talking about this -- the pink 20 of the (indiscernible)? 21 COMMISSIONER VINAY: Yeah. 22 MS. TRATT: Yeah. Let me -- I can turn off the 23 cities for a second so you can see. 24 CHAIR TOLEDO: Thank you. That would be helpful. 25 Yeah. One moment, please. MS. TRATT:



	157
1	COMMISSIONER VINAY: One of the reasons we were
2	thinking of Bonita is just because it had
3	CHAIR TOLEDO: There we go.
4	COMMISSIONER VINAY: a funny little V in it
5	per
6	MS. TRATT: Yeah, so I think you're talking about
7	widening this, kind of, tail that is part of the City of
8	La Presa, but perhaps we could take some population from
9	this part of Bonita to make that a little bit more or
10	more compact, potentially.
11	COMMISSIONER VINAY: That I like that. I don't
12	know what others are thinking, and it looks like
13	Commissioner Fornaciari might have an idea.
14	CHAIR TOLEDO: Yeah, let's hear from no, not at
15	this time. But
16	COMMISSIONER FORNACIARI: Not a bad not a bad
17	CHAIR TOLEDO: so let's go ahead Commissioner
18	Fornaciari. Go ahead.
19	COMMISSIONER FORNACIARI: I've got a better idea. I
20	just keep forgetting to put my hand up.
21	CHAIR TOLEDO: So maybe at this time maybe
22	Commissioner Sinay, you might want to suggest an area
23	that for us to highlight and we can compare and look
24	at the CVAPs and the proportions.
25	MS. TRATT: Yeah, so we're looking at a little over



1	1,000 people. So I have the populations of each census
2	block. So we are probably only going to need to add a
3	couple of census blocks from Bonita to get the population
4	deviation back under 5. Would you like me to start
5	adding population?
6	COMMISSIONER SINAY: Yes, please.
7	MS. TRATT: Okay. So that technically brings it
8	within our population deviation. Would you like me to
9	keep going?
10	CHAIR TOLEDO: Can you compare the CVAP what it was
11	before and what it is now since it is the VRA area?
12	MS. TRATT: Yeah. So it looks like, well, with that
13	changed in the Logan Heights area, it was at 56.01 and
14	this makes it 56.04 so very minimal change.
15	CHAIR TOLEDO: Okay. So it's kept it pretty stable.
16	MS. TRATT: Yes, it's a pretty small amount of
17	people. It's just this district was already pretty close
18	to being overpopulated already.
19	COMMISSIONER SINAY: Sivan, does it make sense if I
20	say can we keep what's closest to you? Oh, is that
21	that's all the same district. Okay. Never mind. I'm
22	quiet.
23	CHAIR TOLEDO: (Indiscernible)
24	COMMISSIONER SINAY: I would say just do the
25	minimum, yeah, that piece that

ecribers

	109
1	CHAIR TOLEDO: I think that this is the minimum.
2	right, Sivan?
3	MS. TRATT: Yeah, this is
4	CHAIR TOLEDO: This is the minimum
5	MS. TRATT: pretty close to the minimum. Yep.
6	Yep. And I don't know if counsel wants to weigh in about
7	4.87 percent, but that's under 5. So my understanding is
8	that that's within your legal range. Should I go ahead
9	and commit this change?
10	CHAIR TOLEDO: Commissioner Sinay, this change, are
11	you okay with it? Is everybody else okay with this
12	change? I'm looking for general consensus.
13	COMMISSIONER SINAY: How do people feel about the
14	deviation?
15	MS. TRATT: So it was about this deviation when we
16	ended yesterday, so.
17	CHAIR TOLEDO: Not a big change to deviation, not a
18	big change to population because we're talking about very
19	few people. It's really just a matter of who we're
20	cutting, you know. At this point, it's prioritizing one
21	COI over another.
22	Commissioner Yee? Commissioner Fernandez?
23	COMMISSIONER FERNANDEZ: Sivan, can you just move
24	into that area that you just highlighted?
25	MS. TRATT: Yeah, absolutely.



160 1 COMMISSIONER FERNANDEZ: Thank you. 2 MS. TRATT: Do you want me to turn the Google base 3 map off on? 4 COMMISSIONER FERNANDEZ: Sure. Yes, actually, I 5 would like to see the streets. I was just trying to see if there was a more defined -- like a main road or 6 7 something like that -- yeah, like right there. I don't 8 know, I'm just -- instead of a random, put it on 9 neighborhood I think. 10 MS. TRATT: Yeah. COMMISSIONER FERNANDEZ: I don't know. That would 11 12 be my suggestion. 13 COMMISSIONER SINAY: Yeah, those two would work. Т 14 mean people know Briarwood (ph.) and Sweetwater (ph.). 15 MS. TRATT: Perfect. That, again, changes things 16 very minimally. Should I go ahead and commit this 17 change? 18 CHAIR TOLEDO: I see general consensus. No 19 opposition. So let's commit this change and let's go to 20 our next change. 21 MS. TRATT: Perfect. So just to summarize that swap 22 we did, we took about 1,000 people out of the City of 23 Bonita to accommodate moving the boundary to the 94, 24 which would keep intact the historic Barrio COIs. 25 Chair, which district would you like me to take a



1 look at next? CHAIR TOLEDO: Let's hear from the floor which refinements would any other refinements in this area? We're in the San Diego region at this point. Commissioner Sinay? COMMISSIONER SINAY: Sorry, I lowered my hand. But anyway, I've got another little one in Carmel Valley, but it's really so I don't know how big it is. So CHAIR TOLEDO: Let's go to Carmel Valley. COMMISSIONER SINAY: I hate to take up time, but CHAIR TOLEDO: We're spending time in the Southern California region today. COMMISSIONER SINAY: Yeah, so the idea here would be to use the same (indiscernible) Canyon line. And see how much of Carmel Valley from the 5 going East we can capture just to make this area a little bigger where the Torrey Pines Del Mar Heights is. And it's that school district, but we'll be adding a few more a little bit more together. MS. TRATT: So Commissioner Sinay, just in terms of moving population, which district are we moving in and out of? Marcos		
refinements would any other refinements in this area? We're in the San Diego region at this point. Commissioner Sinay? COMMISSIONER SINAY: Sorry, I lowered my hand. But anyway, I've got another little one in Carmel Valley, but it's really so I don't know how big it is. So CHAIR TOLEDO: Let's go to Carmel Valley. COMMISSIONER SINAY: I hate to take up time, but CHAIR TOLEDO: We're spending time in the Southern California region today. COMMISSIONER SINAY: Yeah, so the idea here would be to use the same (indiscernible) Canyon line. And see how much of Carmel Valley from the 5 going East we can capture just to make this area a little bigger where the Torrey Pines Del Mar Heights is. And it's that school district I mean, we'll still be splitting the school district, but we'll be adding a few more a little bit more together. MS. TRATT: So Commissioner Sinay, just in terms of moving population, which district are we moving in and out of? COMMISSIONER SINAY: We would be moving out of San	1	look at next?
 We're in the San Diego region at this point. Commissioner Sinay? COMMISSIONER SINAY: Sorry, I lowered my hand. But anyway, I've got another little one in Carmel Valley, but it's really so I don't know how big it is. So CHAIR TOLEDO: Let's go to Carmel Valley. COMMISSIONER SINAY: I hate to take up time, but CHAIR TOLEDO: We're spending time in the Southern California region today. COMMISSIONER SINAY: Yeah, so the idea here would be to use the same (indiscernible) Canyon line. And see how much of Carmel Valley from the 5 going East we can capture just to make this area a little bigger where the Torrey Pines Del Mar Heights is. And it's that school district I mean, we'll still be splitting the school district, but we'll be adding a few more a little bit more together. MS. TRATT: So Commissioner Sinay, just in terms of moving population, which district are we moving in and out of? COMMISSIONER SINAY: We would be moving out of San 	2	CHAIR TOLEDO: Let's hear from the floor which
5Commissioner Sinay?6COMMISSIONER SINAY: Sorry, I lowered my hand. But7anyway, I've got another little one in Carmel Valley, but8it's really so I don't know how big it is. So9CHAIR TOLEDO: Let's go to Carmel Valley.10COMMISSIONER SINAY: I hate to take up time, but11CHAIR TOLEDO: We're spending time in the Southern12California region today.13COMMISSIONER SINAY: Yeah, so the idea here would be14to use the same (indiscernible) Canyon line. And see how15much of Carmel Valley from the 5 going East we can16capture just to make this area a little bigger where the17Torrey Pines Del Mar Heights is. And it's that school18district I mean, we'll still be splitting the school19district, but we'll be adding a few more a little bit20more together.21MS. TRATT: So Commissioner Sinay, just in terms of22commissioner Sinay; We would be moving out of San	3	refinements would any other refinements in this area?
6COMMISSIONER SINAY: Sorry, I lowered my hand. But7anyway, I've got another little one in Carmel Valley, but8it's really so I don't know how big it is. So9CHAIR TOLEDO: Let's go to Carmel Valley.10COMMISSIONER SINAY: I hate to take up time, but11CHAIR TOLEDO: We're spending time in the Southern12California region today.13COMMISSIONER SINAY: Yeah, so the idea here would be14to use the same (indiscernible) Canyon line. And see how15much of Carmel Valley from the 5 going East we can16capture just to make this area a little bigger where the17Torrey Pines Del Mar Heights is. And it's that school18district I mean, we'll still be splitting the school19district, but we'll be adding a few more a little bit20moving population, which district are we moving in and21COMMISSIONER SINAY: We would be moving out of San	4	We're in the San Diego region at this point.
 anyway, I've got another little one in Carmel Valley, but it's really so I don't know how big it is. So CHAIR TOLEDO: Let's go to Carmel Valley. COMMISSIONER SINAY: I hate to take up time, but CHAIR TOLEDO: We're spending time in the Southern California region today. COMMISSIONER SINAY: Yeah, so the idea here would be to use the same (indiscernible) Canyon line. And see how much of Carmel Valley from the 5 going East we can capture just to make this area a little bigger where the Torrey Pines Del Mar Heights is. And it's that school district I mean, we'll still be splitting the school district, but we'll be adding a few more a little bit more together. MS. TRATT: So Commissioner Sinay, just in terms of moving population, which district are we moving in and out of? COMMISSIONER SINAY: We would be moving out of San 	5	Commissioner Sinay?
 it's really so I don't know how big it is. So CHAIR TOLEDO: Let's go to Carmel Valley. COMMISSIONER SINAY: I hate to take up time, but CHAIR TOLEDO: We're spending time in the Southern California region today. COMMISSIONER SINAY: Yeah, so the idea here would be to use the same (indiscernible) Canyon line. And see how much of Carmel Valley from the 5 going East we can capture just to make this area a little bigger where the Torrey Pines Del Mar Heights is. And it's that school district I mean, we'll still be splitting the school district, but we'll be adding a few more a little bit more together. MS. TRATT: So Commissioner Sinay, just in terms of moving population, which district are we moving in and out of? COMMISSIONER SINAY: We would be moving out of San 	6	COMMISSIONER SINAY: Sorry, I lowered my hand. But
 9 CHAIR TOLEDO: Let's go to Carmel Valley. 10 COMMISSIONER SINAY: I hate to take up time, but CHAIR TOLEDO: We're spending time in the Southern 12 California region today. 13 COMMISSIONER SINAY: Yeah, so the idea here would be 14 to use the same (indiscernible) Canyon line. And see how 15 much of Carmel Valley from the 5 going East we can 16 capture just to make this area a little bigger where the 17 Torrey Pines Del Mar Heights is. And it's that school 18 district I mean, we'll still be splitting the school 19 district, but we'll be adding a few more a little bit 20 more together. 21 MS. TRATT: So Commissioner Sinay, just in terms of 22 moving population, which district are we moving in and 23 out of? 24 COMMISSIONER SINAY: We would be moving out of San 	7	anyway, I've got another little one in Carmel Valley, but
10COMMISSIONER SINAY: I hate to take up time, but11CHAIR TOLEDO: We're spending time in the Southern12California region today.13COMMISSIONER SINAY: Yeah, so the idea here would be14to use the same (indiscernible) Canyon line. And see how15much of Carmel Valley from the 5 going East we can16capture just to make this area a little bigger where the17Torrey Pines Del Mar Heights is. And it's that school18district I mean, we'll still be splitting the school19district, but we'll be adding a few more a little bit20more together.21MS. TRATT: So Commissioner Sinay, just in terms of23out of?24COMMISSIONER SINAY: We would be moving out of San	8	it's really so I don't know how big it is. So
11CHAIR TOLEDO: We're spending time in the Southern12California region today.13COMMISSIONER SINAY: Yeah, so the idea here would be14to use the same (indiscernible) Canyon line. And see how15much of Carmel Valley from the 5 going East we can16capture just to make this area a little bigger where the17Torrey Pines Del Mar Heights is. And it's that school18district I mean, we'll still be splitting the school19district, but we'll be adding a few more a little bit20more together.21MS. TRATT: So Commissioner Sinay, just in terms of23out of?24COMMISSIONER SINAY: We would be moving out of San	9	CHAIR TOLEDO: Let's go to Carmel Valley.
12 California region today. 13 COMMISSIONER SINAY: Yeah, so the idea here would be 14 to use the same (indiscernible) Canyon line. And see how 15 much of Carmel Valley from the 5 going East we can 16 capture just to make this area a little bigger where the 17 Torrey Pines Del Mar Heights is. And it's that school 18 district I mean, we'll still be splitting the school 19 district, but we'll be adding a few more a little bit 20 more together. 21 MS. TRATT: So Commissioner Sinay, just in terms of 22 noving population, which district are we moving in and 23 out of? 24 COMMISSIONER SINAY: We would be moving out of San	10	COMMISSIONER SINAY: I hate to take up time, but
COMMISSIONER SINAY: Yeah, so the idea here would be to use the same (indiscernible) Canyon line. And see how much of Carmel Valley from the 5 going East we can capture just to make this area a little bigger where the Torrey Pines Del Mar Heights is. And it's that school district I mean, we'll still be splitting the school district, but we'll be adding a few more a little bit more together. MS. TRATT: So Commissioner Sinay, just in terms of moving population, which district are we moving in and out of? COMMISSIONER SINAY: We would be moving out of San	11	CHAIR TOLEDO: We're spending time in the Southern
to use the same (indiscernible) Canyon line. And see how much of Carmel Valley from the 5 going East we can capture just to make this area a little bigger where the Torrey Pines Del Mar Heights is. And it's that school district I mean, we'll still be splitting the school district, but we'll be adding a few more a little bit more together. MS. TRATT: So Commissioner Sinay, just in terms of moving population, which district are we moving in and out of? COMMISSIONER SINAY: We would be moving out of San	12	California region today.
much of Carmel Valley from the 5 going East we can capture just to make this area a little bigger where the Torrey Pines Del Mar Heights is. And it's that school district I mean, we'll still be splitting the school district, but we'll be adding a few more a little bit more together. MS. TRATT: So Commissioner Sinay, just in terms of moving population, which district are we moving in and out of? COMMISSIONER SINAY: We would be moving out of San	13	COMMISSIONER SINAY: Yeah, so the idea here would be
<pre>16 capture just to make this area a little bigger where the 17 Torrey Pines Del Mar Heights is. And it's that school 18 district I mean, we'll still be splitting the school 19 district, but we'll be adding a few more a little bit 20 more together. 21 MS. TRATT: So Commissioner Sinay, just in terms of 22 moving population, which district are we moving in and 23 out of? 24 COMMISSIONER SINAY: We would be moving out of San</pre>	14	to use the same (indiscernible) Canyon line. And see how
17 Torrey Pines Del Mar Heights is. And it's that school district I mean, we'll still be splitting the school district, but we'll be adding a few more a little bit more together. 21 MS. TRATT: So Commissioner Sinay, just in terms of moving population, which district are we moving in and out of? 24 COMMISSIONER SINAY: We would be moving out of San	15	much of Carmel Valley from the 5 going East we can
<pre>18 district I mean, we'll still be splitting the school 19 district, but we'll be adding a few more a little bit 20 more together. 21 MS. TRATT: So Commissioner Sinay, just in terms of 22 moving population, which district are we moving in and 23 out of? 24 COMMISSIONER SINAY: We would be moving out of San</pre>	16	capture just to make this area a little bigger where the
<pre>19 district, but we'll be adding a few more a little bit 20 more together. 21 MS. TRATT: So Commissioner Sinay, just in terms of 22 moving population, which district are we moving in and 23 out of? 24 COMMISSIONER SINAY: We would be moving out of San</pre>	17	Torrey Pines Del Mar Heights is. And it's that school
<pre>20 more together. 21 MS. TRATT: So Commissioner Sinay, just in terms of 22 moving population, which district are we moving in and 23 out of? 24 COMMISSIONER SINAY: We would be moving out of San</pre>	18	district I mean, we'll still be splitting the school
MS. TRATT: So Commissioner Sinay, just in terms of moving population, which district are we moving in and out of? COMMISSIONER SINAY: We would be moving out of San	19	district, but we'll be adding a few more a little bit
<pre>22 moving population, which district are we moving in and 23 out of? 24 COMMISSIONER SINAY: We would be moving out of San</pre>	20	more together.
<pre>23 out of? 24 COMMISSIONER SINAY: We would be moving out of San</pre>	21	MS. TRATT: So Commissioner Sinay, just in terms of
24 COMMISSIONER SINAY: We would be moving out of San	22	moving population, which district are we moving in and
	23	out of?
25 Marcos	24	COMMISSIONER SINAY: We would be moving out of San
	25	Marcos

1 MS. TRATT: Okay. 2 COMMISSIONER SINAY: -- into the coast. 3 MS. TRATT: Okay. 4 COMMISSIONER SINAY: I think, yeah. CHAIR TOLEDO: San Marcos and into the coast. 5 6 COMMISSIONER SINAY: No, is that San Marcos or is 7 that Central. 8 MS. TRATT: Yes, there are three districts here. This district --9 10 COMMISSIONER SINAY: Right. MS. TRATT: -- here is Central SD. This district 11 12 here is Escondido, San Marcos. And this district here is 13 the SD Coast. 14 COMMISSIONER SINAY: Yes. So this would be moving 15 it from Escondido, San Marcos towards the coast. 16 CHAIR TOLEDO: Either of these districts would 17 probably have enough capacity to absorb it. Where is the 18 population you want to highlight? COMMISSIONER SINAY: I don't know -- I don't know 19 20 how far we can go without the negative getting too 21 negative on either one of them. So if we go to Carmel 22 Country Road, I don't know if that'll work or not. 23 MS. TRATT: One moment, please. 24 CHAIR TOLEDO: And the reasoning for this? 25 COMMISSIONER SINAY: It's a school district and

162



	103
1	Carmel Valley and Delmar are very close together. But
2	it's part of this part is part of the school district
3	up above it.
4	CHAIR TOLEDO: Thank you. So community input
5	regarding the school, just keeping the school districts
6	whole?
7	COMMISSIONER SINAY: Yeah.
8	MS. TRATT: All right.
9	CHAIR TOLEDO: Or more (indiscernible)
10	COMMISSIONER SINAY: And for full disclosure, it's
11	the school district my kids are in full disclosure.
12	MS. TRATT: So this brings population in West of
13	Carmel County Road or Carmel Country Road. I'm sorry,
14	the label is partially blocked. And then as South as
15	Carmel Mountain Road. This would bring the deviation
16	just under 5 to negative 4.95 percent and an SD coastal
17	deviation would become 3.36 percent.
18	CHAIR TOLEDO: These are still within acceptable
19	ranges.
20	COMMISSIONER SINAY: Yeah, I'm kind of thinking
21	I'm hearing since we're doing it for a school district
22	and the three schools are above the 56, I'm now thinking
23	it might make sense to go use 56 as the South boundary
24	and just capture the three high schools.
25	MS. TRATT: So how far in or just see move

164 1 in --2 COMMISSIONER SINAY: Yeah. 3 MS. TRATT: -- (indiscernible) --4 COMMISSIONER SINAY: See how far you can go. 5 MS. TRATT: Okay. Okay. One moment, please. 6 COMMISSIONER SINAY: I'm sorry, guys. And then this 7 is just a question for my colleagues to think about. 8 We've heard a couple of people say putting El Cajon whole 9 and moving it into central San Diego. So it's just a 10 thought out there if others want to try to put that city 11 whole. 12 MS. TRATT: So it looks like this area is a little 13 bit more densely populated. So I can continue to add 14 population, but I don't know if there's a major road in 15 here that I'll be able to snap to. 16 CHAIR TOLEDO: So we're almost at the legal limit --17 negative 5. 18 MS. TRATT: So yeah, right here we're at negative 19 4.53. And I'll keep adding census blocks here. 20 CHAIR TOLEDO: 4.76. That's probably as far as we 21 can go. 22 MS. TRATT: Yeah. And this will --23 CHAIR TOLEDO: Have to come back. 24 COMMISSIONER SINAY: And what's that road right --25 can you zoom in a little? Sorry.



1 MS. TRATT: Yeah. Carmel Canyon Road. COMMISSIONER SINAY: Oh, yeah. Are we okay right 2 3 here? 4 MS. TRATT: We're at negative --5 CHAIR TOLEDO: We're okay right here. MS. TRATT: -- 4.53. 6 7 COMMISSIONER SINAY: If my --8 CHAIR TOLEDO: We can't hear you. You're on mute. 9 COMMISSIONER SINAY: I know. I just noticed I did 10 that. CHAIR TOLEDO: No worries. 11 12 COMMISSIONER SINAY: If my colleagues feel comfortable here then I'm comfortable here. 13 14 CHAIR TOLEDO: Let's check consensus -- general 15 consensus on making a change that would -- keeps this 16 area within general deviations, no compliance issues that 17 I can see at this point. 18 Commissioner Fernandez? 19 COMMISSIONER FERNANDEZ: Yeah, Commissioner Sinay, 20 Cathedral Catholic High School is that -- is the boundary 21 in the middle of it or -- kind of looks like it's in the 22 middle of it. 23 COMMISSIONER SINAY: No, it's on one side or the 24 other, I believe. 25 MS. TRATT: As far as I can tell from this map, it

165

www.escribers.net | 800-257-0885

cribers

	166
1	lacks like it la in the sectoral OD district
1	looks like it's in the central SD district.
2	COMMISSIONER SINAY: Yeah. That looks about right.
3	I don't
4	CHAIR TOLEDO: Okay. So I'm not seeing any
5	opposition. General consensus is to move forward. And
6	so we'll move we'll accept this change and we'll move
7	on to the next portion of San Diego, if not El Cajon
8	was raised. Is there a general consensus to explore a
9	possibility of putting El Cajon in one district? I think
10	we explored various aspects of this before. And so I'm
11	just curious if there is a desire to explore that. It's
12	a pretty densely populated area.
13	Looking around the room, Commissioner Turner?
14	COMMISSIONER TURNER: I think we tried that several
15	different times and ways and so I don't see that
16	happening.
17	CHAIR TOLEDO: Okay. Yeah, we did try various ways
18	so we'll move on to the next potential refinement in the
19	San Diego area. Any additional refinements for the San
20	Diego area at this time? None from Commissioner Sinay.
21	Anybody else?
22	Not seeing any not oh, here, Commissioner
23	Sadhwani.
24	COMMISSIONER SADHWANI: Not a refinement, but I
25	noticed several folks called in about Mira Mesa. I just

ecribers

1 wanted --2 CHAIR TOLEDO: Sure. 3 COMMISSIONER SADHWANI: -- if we can just take a 4 double look at that. I'm pretty sure --5 CHAIR TOLEDO: Okay. 6 COMMISSIONER SADHWANI: -- we went back and cleaned 7 that up on Saturday. I just want to confirm that, yes, 8 Mira Mesa appears to be as whole as possible given the 9 deviation issues that we have looked at. 10 CHAIR TOLEDO: Can we zoom into Mira Mesa just to 11 verify that it is kept whole. 12 COMMISSIONER SADHWANI: And I believe it's a 13 neighborhood, so I don't know that we have specific 14 boundaries. But it looks like we -- I recall we had gone 15 back to do our clean up to make sure it was whole. So I 16 just wanted to confirm that. Thank you. 17 CHAIR TOLEDO: Commissioner Sinay? 18 COMMISSIONER SINAY: I have double and triple 19 checked the legal boundaries and the legal boundaries is 20 the 15 and so -- and the (indiscernible) we have it. Ι 21 think some feel like it's split just because there's that 22 area on the right, but that's another neighborhood, right 23 of the 15. But it is a community that's growing. But 24 Mira Mesa does stop at the 15. So we've covered it. The 25 other one we have covered that came up as well was moving



1 La	a Presa into Lemon Grove and Spring Valley, and we had
2 al	ready done that as well.
3	CHAIR TOLEDO: Thank you. Let's see. Any other
4 sc	o it does look like we have Mira Mesa as whole as we
5 pc	ossibly can. Any other review of San Diego? I'm
6 se	eeing, wow, no more hands.
7	Okay. So let's move on to the next region then.
8 Hc	ow about we move on to Sivan, can you move on to the
9 ne	ext region we were working on? Or that Commissioners
10 ha	ave been working on?
11	MS. TRATT: Yeah. Would you like me to move to
12 Or	range County?
13	CHAIR TOLEDO: Sure. And I did see various
14 it	cerations and a visualization for this area.
15	MS. TRATT: I know that Commissioner Akutagawa had
16 sc	ome proposed changes that she had presented.
17	CHAIR TOLEDO: So let's ask Commissioner Akutagawa.
18	Commissioner Akutagawa, are you ready to present
19 sc	ome of your proposed refinements?
20	COMMISSIONER AKUTAGAWA: Yes.
21	CHAIR TOLEDO: We can also come back if you're not.
22 Yo	ou're ready?
23	COMMISSIONER AKUTAGAWA: I mean, either way.
24	CHAIR TOLEDO: No. If you're ready, we're ready.
25 We	e're ready whenever you are.

1 COMMISSIONER AKUTAGAWA: Okay. So I sent six	
2 maps they weren't they're mostly it's	
3 actually there was actually real changes to, I think	,
4 three. But the others I sent because I had to pull sor	le
5 population from some of the ones. This is from using t	he
6 QGIS tool to draw my CA district or draw my CA tool.	0
7 let me just start by just explaining where it started.	
8 One, Fullerton; two, trying to bring more of a	
9 true at least as much as possible, not necessarily a	.11
10 because it's just not feasible population-wise to creat	e
11 an all-coastal district, but to at least try to bring :	n
12 Seal Beach so that it can there can be at least some	2
13 semblance of an all coastal district.	
14 And secondly, in reading through the COI testimon:	es
15 again, I looked at the Lake Forest, Laguna Hills, Lagun	a
16 Woods, together with Irvine, and they all expressed mos	e
17 of an affinity to be in a more inland district. So in	
18 looking at creating more of a true coastal district,	
19 there were some swaps that I made based on it.	
20 I also want to just acknowledge the Vietnamese	
21 community to bring in the Little Saigon area into an	
22 entirely coastal district would mean splits bigger	
23 splits in the Little Saigon area. And I chose to keep	it
24 as is to preserve, at least, the main core based on the	:
25 COI testimony that we have received that Westminster,	

Garden Grove, Fountain Valley, and Midway City were the
 core cities, in particular.
 I did hear what you're saying. I did play around
 with some different options. It just was not possible to

5 make the population deviations work with the core cities 6 included with the coastal cities. And since those are 7 more inland, I chose to just try to preserve the core 8 Vietnamese Little Saigon COI.

So just to explain, let me just start with the -- I 9 10 quess also I wanted to acknowledge the Fullerton -- the 11 request from Fullerton to stay whole. I also want to 12 just say we did receive some additional COI testimony 13 this afternoon or this morning about some concerns about 14 South Fullerton. I just -- let me just present what the Latino CVAP numbers look for in that area, which is 15 16 inclusive of South Fulton. And then I quess what we 17 could do is see if there would be -- but it's not a 18 (indiscernible). Okay.

All right. So first off, let me start with the North O.C. coast. On this particular one that I presented, I was able to move Seal Beach in, keep Huntington Beach whole, move it -- I moved Costa Mesa in. This does break up one of the COI requests. But there was, again, competing COI requests around Costa Mesa, of which we did also hear tonight. But moving Costa Mesa



into the NOC coast along with Newport Beach did enable a little bit more of the population balance that would be needed to also then move Lake Forest, Laguna Woods, and Laguna Hills into a more inland district. It does include Aliso Vejo and Laguna Beach, as well as the Wilderness District.

7 What that then set off is then I moved -- that left 8 Garden Grove or the GGW District short of population. Ι 9 did move Cyprus into it. I now realize that it does 10 break up the AMEMSA COI. However, there was also 11 additional COI requests from residents in the Los 12 Alamitos, Rossmoor, Cypress areas to be together in a 13 district. And so bringing Cypress in to the GGW District 14 did allow for those cities to stay together in that 15 particular way.

Then onto the NOC District. With the NOC District, 16 17 moving Cyprus into the district also then created room 18 for all of Fullerton to be in the NOC District. То 19 balance out the deviation, I also took some small parts 20 of Placentia along the 57 freeway, which are very similar 21 in terms of profile; a lot of apartments, students, other 22 essential and a lot of other low-income workers as well, 23 too. Very diverse in terms of Latino, but also working-24 class Asians as well, too.

I just wanted to note on this particular one, the



1	Latino CVAP, although this is not a VRA district, it is
2	very close to Santa Ana. So I was conscious of that. So
3	I want to note that according to the QGIS, the Latino
4	CVAP would be around 41.08 percent. The Agency VAP would
5	become 31.97. Both are much higher than our current NOC
6	District CVAPS for, especially for the Latino community.
7	So I wanted to note that.
8	I did send the LAOSB only because I had to pull some
9	of the population from LAOSB to ensure that I could stay
10	under the deviation for both NOC well, for NOC and
11	then so I just try to take just enough out of
12	Placentia to keep NOC under 5 and LAOSB under 5.
13	And then also I just want to note the last change
14	that I made, and this is the other additional ripple
15	effect. Irvine, I mentioned that I was able to combine
16	Irvine with Lake Forest. I was not able to move North
17	Tustin back in. It was just going to rob the LAOSB
18	District of too much. But Irvine and Lake Forest had
19	also I saw quite a bit of COI testimony that they
20	would like to be together with Irvine. That also is the
21	same for Laguna Woods and Laguna Hills. So all the
22	inland cities are together.
23	The only other split that I had to do was to add the
24	very Northern part of Lake Forest, which is above the
25	toll road, the 241 toll road. I had to take that to put

ecribers

1	it into the inland OCRC District to balance out the
2	Irvine deviation. So and I did not touch SOC NSD.
3	So now there is balance and I think this creates
4	some of the it addresses some of the requests.
5	Although now I realize a MEMSA COI did get broken up and
6	I do apologize for that. And I could not fully
7	accommodate the Little Saigon request, but we were still
8	able to keep the core together. And as I had mentioned,
9	the other alternative would be a complete dismantling of
10	Little Saigon, which I think that that would be worse.
11	CHAIR TOLEDO: Thank you, Commissioner Akutagawa for
12	that recap. So maybe we should take each one of these at
13	a time, probably starting with the first one we discussed
14	and I believe that was the coastal. If I remember
15	correctly, we started with the coastal then we went to
16	Fullerton.
17	Remind me if that's correct, Commissioner Akutagawa.
18	COMMISSIONER AKUTAGAWA: Yeah, I just I mean,
19	either order is fine. Some of the PDFs that I did, I was
20	just doing it as I was doing it. So I hadn't fixed the
21	other areas. So if the deviations look off, it's because
22	I was just doing it as I was going so I don't lose it,
23	so.
24	CHAIR TOLEDO: Okay. So Sivan, can you show us the
25	maps as they were as there was general consensus on

1	the maps that are being proposed? Is there a way to
2	overlap them?
3	MS. TRATT: This is the only map, the map the
4	changes that Commissioner Akutagawa was just talking
5	about she did on her own mapping software.
6	CHAIR TOLEDO: Okay.
7	MS. TRATT: I don't have those maps. So we would
8	have to walk through and make those changes live.
9	COMMISSIONER AKUTAGAWA: Sivan, I did send the shape
10	files to Andrew.
11	MS. TRATT: I would still need to make those changes
12	live. I don't have that ready.
13	CHAIR TOLEDO: Okay. So let's is there a way to
14	see what I guess not. So let's start with the first
15	one, Commissioner Akutagawa. Your first oh,
16	questions, questions. Let's go to the questions first
17	and then we'll start.
18	Commissioner Andersen?
19	VICE CHAIR ANDERSEN: Thank you, Chair.
20	First of all, thank you Commissioner Akutagawa for
21	going through this. That's obviously spent a lot of
22	time. I couldn't quite tell in the I guess it's the
23	Garden Grove one. So the way it the way it looks on
24	your maps not what we're actually looking at here, I
25	believe Seal Beach is no longer in and Cyprus is; is that




correct? Just for this particular one? 1 2 COMMISSIONER AKUTAGAWA: Seal Beach is in NOC Coast 3 and Cyprus has been moved into GGW. 4 VICE CHAIR ANDERSEN: Okay. Did the Stanton coming 5 out of that, would that have helped at all? 6 COMMISSIONER AKUTAGAWA: No, unfortunately it 7 didn't. I did explore that, too --8 VICE CHAIR ANDERSEN: Okay. Great. 9 COMMISSIONER AKUTAGAWA: -- as a way to also even 10 split Cyprus so that the Northern part of Cyprus could remain an NOC. But what it did is it rendered Garden 11 12 Grove under deviation and NOC a little bit too over 13 deviation. 14 VICE CHAIR ANDERSEN: Okay. Thank you very much. Ι 15 just -- I was pretty sure you'd done that, but I wanted 16 to voice that for the public who kept on saying well if 17 you just take Stanton out, it'll all work. And 18 unfortunately, some of the things we think look great 19 when you put the numbers on them, they don't actually 20 work out. So thank you very much. 21 CHAIR TOLEDO: Thank you, Commissioner Andersen. 22 Commissioner Turner? 23 COMMISSIONER TURNER: Thank you, Chair. Mine is a 24 little bit more of a process and what would be the best 25 way. I really appreciate these maps that Commissioner

175



1	Akutagawa have submitted and yes, definitely wanted to
2	start working through it. However, I wanted from a
3	process perspective, I was asked also to work on the Los
4	Angeles areas, and I have also submitted some maps that
5	actually end up impacting some of this area. And some of
6	the things that Commissioner Akutagawa, you were
7	attempting to do may be done in this other iteration.
8	And it just did change more districts. It's touched
9	actually 13 districts, but they do all balance. The VRA
10	attorney's already seen it as well and given it, kind of,
11	a thumbs up. So not to say to land on it, but I'm so
12	I start with process. So if we make changes now, I just
13	did at least want to flag that there are other changes
14	that I also want us to at least look at before we
15	finalize on something.
16	CHAIR TOLEDO: And that's the hard part of these.
17	Anytime we make refinements, there's potential impacts
18	from other areas. So I think we got an overview of the
19	potential refinements in this area. And let's hear other
20	folks. But we've have we've heard the potential
21	refinements here. It may make sense to also look at the
22	potential refinements around the Los Angeles area that
23	will impact here. Let's think about that a little bit as
24	we and maybe if there's feedback from the Commission.
25	Let's go to Commissioner Fornaciari and Sinay and



1	then we'll get some clarity around process and Sadhwani
2	as well.
3	COMMISSIONER FORNACIARI: Yeah, Commissioner
4	Akutagawa, thank you for this. I did have a question,
5	though, about your LAOSB District that you sent. It's
6	really hard to tell with the colors, but it looks like La
7	Hambra is in the LAOSB.
8	COMMISSIONER AKUTAGAWA: Yes. I saw that, too. I
9	was assured that it's not so
10	COMMISSIONER FORNACIARI: Okay. Okay.
11	(Indiscernible)
12	COMMISSIONER AKUTAGAWA: I was kind of trusting in
13	it.
14	COMMISSIONER FORNACIARI: Okay. Thanks.
15	COMMISSIONER AKUTAGAWA: Otherwise my deviations are
16	really off.
17	CHAIR TOLEDO: Great. Thank you.
18	Commissioner Sinay and then Commissioner Sadhwani.
19	COMMISSIONER SINAY: I was just wondering for us and
20	for the public instead of Linda I'm sorry,
21	Commissioner Akutagawa talk about it, we could pull up
22	the PDFs that she created just so we have a better visual
23	before we jump into it all.
24	CHAIR TOLEDO: I'm going to ask staff to do that.
25	Freddy, can you put them up if they're on our



1	website? The maps that Commissioner Akutagawa has
2	presented and are posted on our website and we'll need to
3	share them.
4	MS. TRATT: Should I stop sharing my screen so you
5	can pull those up?
6	CHAIR TOLEDO: Yeah. How about you stop sharing and
7	we'll get Director Ceja to share them. In the meantime,
8	let's hear the rest of the folks who have comment.
9	Commissioner Sadhwani?
10	COMMISSIONER SADHWANI: Yeah, just first of all,
11	thank you to Commissioner Akutagawa for taking the time
12	to look through this more closely. There's a couple
13	things that give me pause about these plans. It's
14	definitely preferencing certain COIs over others. I'm
15	not so sure that I personally will agree with the outcome
16	of that.
17	That being said, from a process perspective as
18	Commissioner Turner raised, when we went through this
19	before we started this evening, Chair, you had asked us
20	our top priorities. And from my count, there were seven
21	Commissioners who identified Los Angeles as a priority
22	area, including Commissioner Akutagawa. Only one
23	identified Orange County as a priority area.
24	So I you know, hearing Commissioner Turner that
25	some of the changes in L.A. might impact Orange County,



1 I would arrive that newborns it would make some to wor	k on
1 I would argue that perhaps it would make sense to wor	X 011
2 other areas and come back to Orange County before we	
3 spend a lot of time here. It sounds like it's going	to
4 take quite a long time of exploration if Sivan has to	go
5 through each one of these changes and prioritize thos	е
6 areas that more Commissioners had identified first.	That
7 doesn't mean we need to go to L.A. right now.	
8 I know you have your own plan, but I remember th	ere
9 was additional cleanup in the Central Valley or ex	cuse
10 me, the Coachella Valley and other locations before w	e
11 even get to L.A. So I'm just thinking about time	
12 management and the realistic priorities as we move	
13 forward in this process (indiscernible).	
14 CHAIR TOLEDO: Thank you for that, Commissioner	
15 Sadhwani.	
16 And I'll just ask in terms of process, I also am	L
17 interested in hearing lots of changes proposed for th	e
18 OOC. Just the thought process about what's driving s	ome
19 of those changes, because that may also help us. It	may
20 be that some of the impacts some of the changes in	Los
21 Angeles might actually help us and the OOC or not, bu	t at
22 least we'll know.	
And so I'm just curious if you could just help u	S
24 think about the process. Why the changes, Commission	er
25 Akutagawa? Why the proposed changes? Is it because	of

ecribers

1 COI and, you know, is it because of balancing the 2 districts? Uniting -- so just interested in hearing your 3 rationale for the changes.

4 COMMISSIONER AKUTAGAWA: Yeah. So it is about 5 hearing the testimonies and reading through the COI 6 input. Fullerton -- I also wanted to try to figure out 7 how to make Fullerton work as well, too. So I looked at 8 all of it together. Also, I will say that I've been hearing about, you know, the inland versus the coastal. 9 10 You know, I think it's debatable for some but, you 11 know, living there, I do know the difference. And I 12 think that even though there are very different coastal 13 cities, Seal Beach is very different from San Clemente, 14 as is Newport Beach, from, you know, even Seal Beach, 15 too, but they are coastal cities. And I think that there are a lot of common issues. And I think as we're looking 16 17 at climate change, too, I think that that is a concern 18 that I have, you know, and having a -- as we heard from 19 some of those, I think that's why it got me thinking 20 especially to try to make Fullerton work as well, too. Ι 21 just explore that. Now with that said, you know, I 22 definitely would like to see what Commissioner Turner has 23 done and to see what is -- you know, what she's come up 24 with as well, too. I don't think we need to, like, do it 25 right -- like, make these changes right now.



CHAIR TOLEDO: Okay. Thank you so much. And that's 1 2 helpful in terms of having the background in terms of the 3 rationale for potential changes. 4 All right. So let's see where we head next and then 5 we'll come back. We have changes -- there were one, two, 6 three, four Coachella Valley's -- potential changes in 7 the Coachella Valley. So let's go down to the Coachella 8 Valley for now and we'll come back to the OC later. 9 Probably after we go through Los Angeles, because that 10 was the focus for quite a few folks, and that potentially 11 may have some impacts on the OC And probably have some 12 alignment in terms of some of the goals that Commissioner 13 Akutagawa's trying to achieve, as well. 14 So when the OC and the Coachella Valley -- can we 15 have -- we had quite a few people raise this, so 16 Commissioner Kennedy, Commissioner Sinay, how about any 17 hands raised over here? 18 Let's start with the change that is posted --19 Commissioner Sadhwani, do you want to start? COMMISSIONER SADHWANI: No, I did. I wasn't aware 20 21 that there was a change posted, so let's take a look at 22 that. I'll just note -- hearing loud and clear, not 23 (indiscernible) that, that's totally fine with me. But 24 my question as I raised last time was then where? 25 You know, we had had through Desert Hot Springs in



1	our draft and that was removed. So just curious about
2	where we can go from here.
3	CHAIR TOLEDO: So we've been looking at options for
4	La Quinta, and Karin can walk us through some of these.
5	She's been I asked her to take a look at potential
6	options for La Quinta. And then and so as soon as
7	she's available to speak through it, she's been looking
8	at the various options of how we can or not make that
9	work and we can talk through that.
10	Commissioner Kennedy?
11	COMMISSIONER KENNEDY: Thank you, Chair. And to
12	say to thank the mappers and acknowledge that yes, I
13	did say if we couldn't have La Quinta fully in the MVCV
14	District, could it at least be made whole? And we do
15	have three options for us to make it whole, but again
16	making it whole in SECA and what we're hearing loud and
17	clear is that the better option is to have it whole but
18	in MBCV. So we're back to looking at how could we make
19	it whole in MBCV.
20	You know, I come back to maybe the way to do that
21	and we need to look at all of the deviations is moving
22	Homestead Valley or Homestead Valley and Twentynine Palms
23	and the Marine base out of MBCV into VBHD. I'd also like
24	to look at some cleanup in that area of SECA South and
25	West of Palm Springs. As Commissioner Sinay had

182

ecribers


1	mentioned the other day, we are separating Anza from
2	Borrego Springs. And there are some it just seems to
3	me that that area South and West of Palm Springs would
4	better be divided in three different directions part
5	of it into MBCV, part of it into SESDC, and part of it
6	into inland OC-RC. I'm happy to go through those ideas.
7	CHAIR TOLEDO: Thank you, Commissioner Kennedy.
8	Sivan, can you speak to the La Quinta and options
9	where because I think you worked through some of these
10	trying to unite La Quinta with the Palm Springs area.
11	MS. TRATT: Actually, Chair, I was given direction
12	to look at options to make La Quinta whole and all of
13	those solutions are in PDFs that should have been posted.
14	CHAIR TOLEDO: Got it.
15	MS. TRATT: But as Commissioner Kennedy noted, those
16	all kept La Quinta whole within SECA. That was the
17	direction that I received. And I went with what I
18	thought would cause the least disruption to those to
19	the larger map. I'm happy to talk through what those
20	changes were now, if you would like.
21	CHAIR TOLEDO: Well, I think what I believe the
22	COI's testimony is to connect La Quinta with other
23	resort-type communities, and that was with Palm Springs
24	and others around there. So I think are there any
25	options? I think Commissioner Kennedy spoke of a couple

ecribers

of options, and we can go through those to see if any of those would be feasible. Commissioner Kennedy, do you want to speak to some of those options to are you interested in exploring possibility of keeping La Quinta in the with the Palm Spring area? And is that something we're exploring or is it, or do you have other refinements that you are prioritizing? COMMISSIONER KENNEDY: Well, that would be the number one objective. Keeping it whole somewhere else is kind of a is kind of a fallback position. CHAIR TOLEDO: Yeah. COMMISSIONER KENNEDY: But again, I come back to if we're trying to get La Quinta whole into MECV and we need to remove population to make room for that, then I would say that what we're looking at is probably Homestead Valley and Twentynine Palms. And I had commented the other day that Twentynine Palms and the Marine base there is some community support for having Twentynine Palms and the Marine base in VDHD because of all of the other military installations in VDHD and the military ties in VDHD. CHAIR TOLEDO: Thank you. Perhaps we can highlight some of those communities, Sivan, and see if we have if there's a potential for a swap.		
3Commissioner Kennedy, do you want to speak to some4of those options to are you interested in exploring5possibility of keeping La Quinta in the with the Palm6Spring area? And is that something we're exploring or is7it, or do you have other refinements that you are8prioritizing?9COMMISSIONER KENNEDY: Well, that would be the10number one objective. Keeping it whole somewhere else is11kind of a is kind of a fallback position.12CHAIR TOLEDO: Yeah.13COMMISSIONER KENNEDY: But again, I come back to if14we're trying to get La Quinta whole into MBCV and we need15to remove population to make room for that, then I would16say that what we're looking at is probably Homestead17Valley and Twentynine Palms. And I had commented the18other day that Twentynine Palms and the Marine base there19is some community support for having Twentynine Palms and20the Marine base in VDHD because of all of the other21military installations in VDHD and the military ties in22CHAIR TOLEDO: Thank you. Perhaps we can highlight24some of those communities, Sivan, and see if we have	1	of options, and we can go through those to see if any of
 of those options to are you interested in exploring possibility of keeping La Quinta in the with the Palm Spring area? And is that something we're exploring or is it, or do you have other refinements that you are prioritizing? COMMISSIONER KENNEDY: Well, that would be the number one objective. Keeping it whole somewhere else is kind of a is kind of a fallback position. CHAIR TOLEDO: Yeah. COMMISSIONER KENNEDY: But again, I come back to if we're trying to get La Quinta whole into MBCV and we need to remove population to make room for that, then I would say that what we're looking at is probably Homestead Valley and Twentynine Palms. And I had commented the other day that Twentynine Palms and the Marine base there is some community support for having Twentynine Palms and the Marine base in VDHD because of all of the other military installations in VDHD and the military ties in VDHD. CHAIR TOLEDO: Thank you. Perhaps we can highlight some of those communities, Sivan, and see if we have 	2	those would be feasible.
5 possibility of keeping La Quinta in the with the Palm 6 Spring area? And is that something we're exploring or is 7 it, or do you have other refinements that you are 8 prioritizing? 9 COMMISSIONER KENNEDY: Well, that would be the 10 number one objective. Keeping it whole somewhere else is 11 kind of a is kind of a fallback position. 12 CHAIR TOLEDO: Yeah. 13 COMMISSIONER KENNEDY: But again, I come back to if 14 we're trying to get La Quinta whole into MBCV and we need 15 to remove population to make room for that, then I would 16 say that what we're looking at is probably Homestead 17 Valley and Twentynine Palms. And I had commented the 18 other day that Twentynine Palms and the Marine base there 19 is some community support for having Twentynine Palms and 20 the Marine base in VDHD because of all of the other 21 military installations in VDHD and the military ties in 22 VDHD. 23 CHAIR TOLEDO: Thank you. Perhaps we can highlight 24 some of those communities, Sivan, and see if we have	3	Commissioner Kennedy, do you want to speak to some
 Spring area? And is that something we're exploring or is it, or do you have other refinements that you are prioritizing? COMMISSIONER KENNEDY: Well, that would be the number one objective. Keeping it whole somewhere else is kind of a is kind of a fallback position. CHAIR TOLEDO: Yeah. COMMISSIONER KENNEDY: But again, I come back to if we're trying to get La Quinta whole into MECV and we need to remove population to make room for that, then I would say that what we're looking at is probably Homestead Valley and Twentynine Palms. And I had commented the other day that Twentynine Palms and the Marine base there is some community support for having Twentynine Palms and the Marine base in VDHD because of all of the other military installations in VDHD and the military ties in VDHD. CHAIR TOLEDO: Thank you. Perhaps we can highlight some of those communities, Sivan, and see if we have 	4	of those options to are you interested in exploring
 it, or do you have other refinements that you are prioritizing? COMMISSIONER KENNEDY: Well, that would be the number one objective. Keeping it whole somewhere else is kind of a is kind of a fallback position. CHAIR TOLEDO: Yeah. COMMISSIONER KENNEDY: But again, I come back to if we're trying to get La Quinta whole into MBCV and we need to remove population to make room for that, then I would say that what we're looking at is probably Homestead Valley and Twentynine Palms. And I had commented the other day that Twentynine Palms and the Marine base there is some community support for having Twentynine Palms and the Marine base in VDHD because of all of the other military installations in VDHD and the military ties in VDHD. CHAIR TOLEDO: Thank you. Perhaps we can highlight some of those communities, Sivan, and see if we have 	5	possibility of keeping La Quinta in the with the Palm
 prioritizing? COMMISSIONER KENNEDY: Well, that would be the number one objective. Keeping it whole somewhere else is kind of a is kind of a fallback position. CHAIR TOLEDO: Yeah. COMMISSIONER KENNEDY: But again, I come back to if we're trying to get La Quinta whole into MECV and we need to remove population to make room for that, then I would say that what we're looking at is probably Homestead Valley and Twentynine Palms. And I had commented the other day that Twentynine Palms and the Marine base there is some community support for having Twentynine Palms and the Marine base in VDHD because of all of the other military installations in VDHD and the military ties in VDHD. CHAIR TOLEDO: Thank you. Perhaps we can highlight some of those communities, Sivan, and see if we have 	6	Spring area? And is that something we're exploring or is
 COMMISSIONER KENNEDY: Well, that would be the number one objective. Keeping it whole somewhere else is kind of a is kind of a fallback position. CHAIR TOLEDO: Yeah. COMMISSIONER KENNEDY: But again, I come back to if we're trying to get La Quinta whole into MECV and we need to remove population to make room for that, then I would say that what we're looking at is probably Homestead Valley and Twentynine Palms. And I had commented the other day that Twentynine Palms and the Marine base there is some community support for having Twentynine Palms and the Marine base in VDHD because of all of the other military installations in VDHD and the military ties in VDHD. CHAIR TOLEDO: Thank you. Perhaps we can highlight some of those communities, Sivan, and see if we have 	7	it, or do you have other refinements that you are
 number one objective. Keeping it whole somewhere else is kind of a is kind of a fallback position. CHAIR TOLEDO: Yeah. COMMISSIONER KENNEDY: But again, I come back to if we're trying to get La Quinta whole into MBCV and we need to remove population to make room for that, then I would say that what we're looking at is probably Homestead Valley and Twentynine Palms. And I had commented the other day that Twentynine Palms and the Marine base there is some community support for having Twentynine Palms and the Marine base in VDHD because of all of the other wilitary installations in VDHD and the military ties in VDHD. CHAIR TOLEDO: Thank you. Perhaps we can highlight some of those communities, Sivan, and see if we have 	8	prioritizing?
kind of a is kind of a fallback position. CHAIR TOLEDO: Yeah. COMMISSIONER KENNEDY: But again, I come back to if we're trying to get La Quinta whole into MECV and we need to remove population to make room for that, then I would say that what we're looking at is probably Homestead Valley and Twentynine Palms. And I had commented the other day that Twentynine Palms and the Marine base there is some community support for having Twentynine Palms and the Marine base in VDHD because of all of the other military installations in VDHD and the military ties in VDHD. CHAIR TOLEDO: Thank you. Perhaps we can highlight some of those communities, Sivan, and see if we have	9	COMMISSIONER KENNEDY: Well, that would be the
12 CHAIR TOLEDO: Yeah. 13 COMMISSIONER KENNEDY: But again, I come back to if 14 we're trying to get La Quinta whole into MBCV and we need 15 to remove population to make room for that, then I would 16 say that what we're looking at is probably Homestead 17 Valley and Twentynine Palms. And I had commented the 18 other day that Twentynine Palms and the Marine base there 19 is some community support for having Twentynine Palms and 20 the Marine base in VDHD because of all of the other 21 military installations in VDHD and the military ties in 22 VDHD. 23 CHAIR TOLEDO: Thank you. Perhaps we can highlight 24 some of those communities, Sivan, and see if we have	10	number one objective. Keeping it whole somewhere else is
COMMISSIONER KENNEDY: But again, I come back to if we're trying to get La Quinta whole into MBCV and we need to remove population to make room for that, then I would say that what we're looking at is probably Homestead Valley and Twentynine Palms. And I had commented the other day that Twentynine Palms and the Marine base there is some community support for having Twentynine Palms and the Marine base in VDHD because of all of the other military installations in VDHD and the military ties in VDHD. CHAIR TOLEDO: Thank you. Perhaps we can highlight some of those communities, Sivan, and see if we have	11	kind of a is kind of a fallback position.
we're trying to get La Quinta whole into MBCV and we need to remove population to make room for that, then I would say that what we're looking at is probably Homestead Valley and Twentynine Palms. And I had commented the other day that Twentynine Palms and the Marine base there is some community support for having Twentynine Palms and the Marine base in VDHD because of all of the other military installations in VDHD and the military ties in VDHD. CHAIR TOLEDO: Thank you. Perhaps we can highlight some of those communities, Sivan, and see if we have	12	CHAIR TOLEDO: Yeah.
15 to remove population to make room for that, then I would say that what we're looking at is probably Homestead Valley and Twentynine Palms. And I had commented the other day that Twentynine Palms and the Marine base there is some community support for having Twentynine Palms and the Marine base in VDHD because of all of the other military installations in VDHD and the military ties in VDHD. 23 CHAIR TOLEDO: Thank you. Perhaps we can highlight some of those communities, Sivan, and see if we have	13	COMMISSIONER KENNEDY: But again, I come back to if
16 say that what we're looking at is probably Homestead 17 Valley and Twentynine Palms. And I had commented the 18 other day that Twentynine Palms and the Marine base there 19 is some community support for having Twentynine Palms and 20 the Marine base in VDHD because of all of the other 21 military installations in VDHD and the military ties in 22 VDHD. 23 CHAIR TOLEDO: Thank you. Perhaps we can highlight 24 some of those communities, Sivan, and see if we have	14	we're trying to get La Quinta whole into MBCV and we need
 Valley and Twentynine Palms. And I had commented the other day that Twentynine Palms and the Marine base there is some community support for having Twentynine Palms and the Marine base in VDHD because of all of the other military installations in VDHD and the military ties in VDHD. CHAIR TOLEDO: Thank you. Perhaps we can highlight some of those communities, Sivan, and see if we have 	15	to remove population to make room for that, then I would
other day that Twentynine Palms and the Marine base there is some community support for having Twentynine Palms and the Marine base in VDHD because of all of the other military installations in VDHD and the military ties in VDHD. CHAIR TOLEDO: Thank you. Perhaps we can highlight some of those communities, Sivan, and see if we have	16	say that what we're looking at is probably Homestead
19 is some community support for having Twentynine Palms and 20 the Marine base in VDHD because of all of the other 21 military installations in VDHD and the military ties in 22 VDHD. 23 CHAIR TOLEDO: Thank you. Perhaps we can highlight 24 some of those communities, Sivan, and see if we have	17	Valley and Twentynine Palms. And I had commented the
20 the Marine base in VDHD because of all of the other 21 military installations in VDHD and the military ties in 22 VDHD. 23 CHAIR TOLEDO: Thank you. Perhaps we can highlight 24 some of those communities, Sivan, and see if we have	18	other day that Twentynine Palms and the Marine base there
21 military installations in VDHD and the military ties in 22 VDHD. 23 CHAIR TOLEDO: Thank you. Perhaps we can highlight 24 some of those communities, Sivan, and see if we have	19	is some community support for having Twentynine Palms and
22 VDHD. 23 CHAIR TOLEDO: Thank you. Perhaps we can highlight 24 some of those communities, Sivan, and see if we have	20	the Marine base in VDHD because of all of the other
23 CHAIR TOLEDO: Thank you. Perhaps we can highlight 24 some of those communities, Sivan, and see if we have	21	military installations in VDHD and the military ties in
24 some of those communities, Sivan, and see if we have	22	VDHD.
	23	CHAIR TOLEDO: Thank you. Perhaps we can highlight
25 if there's a potential for a swap.	24	some of those communities, Sivan, and see if we have
	25	if there's a potential for a swap.



1	MS. TRATT: Yeah, so I've highlighted the portion of
2	La Quinta that's currently in SCCA and that is almost
3	21,000 people. So just looking at some of those changes
4	proposed, we have and again, I'd remind the Commission
5	and the public that these labels that have population are
6	the pre-adjusted labels just because of the way that the
7	software works. It was not able to update the prisoner
8	adjusted population totals. So these are rough
9	estimates. But just for, you know, sketching in this
10	idea, we have about 28,000 people in Twentynine Palms.
11	I'm not sure how many people are living or were counted
12	as living on the Marine base. And then Homestead Valley
13	about 3,000 people. And then moving those populations
14	into VVHD. And then you'll have to remind me,
15	Commissioner Kennedy, what the next steps after that
16	were.
17	COMMISSIONER KENNEDY: I was looking at moving Acton
18	and Agua Dulce from VVHD into SCV. And then if we need
19	to move population further, finding space for moving some
20	of those San Fernando Valley communities that are
21	currently in SCV into San Fernando Valley districts.
22	MS. TRATT: Yeah. So it looks like Acton and Agua
23	Dulce together are about 11,000 people. You'd be moving
24	those into an already close to 5 percent over deviated
25	district. So I would like for potentially Jamie to be on



1	just because this is going to impact a lot of the areas
2	that she's worked on and I'm not sure what those ripple
3	effects would be through the City of San Diego, but we're
4	looking at a really big shift in this region.
5	COMMISSIONER KENNEDY: Right. We also have room to
6	absorb population in the 210 District. I hadn't really
7	been looking at that so far, but that's another option
8	that we have.
9	CHAIR TOLEDO: Let's hear from Commissioner Sinay.
10	COMMISSIONER SINAY: So what we've been hearing
11	if we can go back to the Coachella Valley. And what
12	the this is a VRA district and what the community's
13	been asked what we've heard in the last 24 hours has
14	been moving La Quinta out and moving towards you know,
15	it's hard to do Cathedral City and Desert Hot Springs
16	unless we took out a bunch. You know, it's kind of like
17	a it would be a funny loop.
18	But I just wanted to ask, is there a way that we can
19	try, you know, to add one of those areas or I mean,
20	the other one would be Desert Hot Springs, but then
21	you've got Desert Edge right by there. Well, I guess you
22	can go through the unincorporated areas. But I did want
23	to bring up that that was what the community has been
24	asking for.
25	CHAIR TOLEDO: Let's go to Commissioner Kennedy.

1	COMMISSIONER KENNEDY: We've also heard from the
2	Filipino community, the LGBTQ community, and the Black
3	community that we need to keep Palm Springs, Desert Hot
4	Springs, and Cat City together. So again, we're not
5	going to make everybody happy with everything. And you
6	know, my sense is that if we are able to move La Quinta
7	in with most of the other cities in the valley, that
8	might be the best we can do to satisfy as many as
9	possible without causing more damage in the process. I
10	mean, that's just a personal sense.
11	CHAIR TOLEDO: So I we're approaching our break
12	at 6:15. I'm going to ask Sivan and Jamie to explore
13	what we've just discussed, potentially shifting some
14	population and swapping some population into other
15	districts during the break and see if there's any options
16	that might be viable. And so if additional clarification
17	on the direction that was given by or recommendation
18	given by Commissioner Kennedy is needed, he is available
19	to provide it. And when we come back, we'll recap what
20	was done during the break. All right. So 15 minutes
21	for 15-minute break.
22	(Recess)
23	CHAIR TOLEDO: Welcome back to the California
24	Citizens Redistricting Commission. We are visualizing in
25	the Coachella Valley focused around the La Quinta area

187

www.escribers.net | 800-257-0885

ecribers

	881
1	and Palm Springs. We have been working across Sivan,
2	our line drawer, has been working through the break to
3	try to find some solutions to uniting La Quinta with the
4	Palm Springs and other communities.
5	Sivan, do you have any update on what you were able
6	to accomplish during the break?
7	MS. TRATT: I believe that Commissioner Kennedy and
8	Jamie met offline.
9	Commissioner Kennedy, I'll have you discuss what you
10	decided.
11	CHAIR TOLEDO: Thank you. They may just be
12	continuing to work through this, so let's for now,
13	we'll come back to this, any other changes in this area
14	(indiscernible)?
15	Seeing none we'll come back to the Coachella Valley
16	once we have Commissioner Kennedy back with us.
17	In the meantime, let's head down to the Imperial
18	County. I just want to make sure there's no refinements
19	in Imperial County. I didn't hear any during our
20	prioritization, but just want to make sure. Any
21	refinements in this area proposed by Commissioners?
22	Looks like this area is set. Perfect. Let's go on.
23	So at this time, because the OC is still we're
24	waiting for Los Angeles for the OC. We're waiting for
25	some additional refinements in the Coachella Valley.



1	Let's go to Los Angeles. So we'll need to switch line
2	drawer to Los Angeles.
3	MS. TRATT: I think if Commissioner Kennedy isn't
4	back, then Jamie isn't ready either. I do have the sheet
5	file loaded in from Commissioner Akutagawa, if you'd like
6	to take a look at that in Orange County.
7	CHAIR TOLEDO: Oh, if you have the (indiscernible)
8	files, let's go to Orange County to take a look at the
9	(indiscernible) files. We'll probably still have to go
10	up to Los Angeles given the impact the potential
11	impact of the changes down there might impact some of
12	these, but maybe not. So let's take a look at them.
13	MS. TRATT: Okay. So what I believe I'm displaying
14	in these numbers are the deviations, although I'm waiting
15	for confirmation from Commissioner Akutagawa about the
16	field name. Do these look correct?
17	Oh, okay. It looks like Jamie is ready. Okay. I'm
18	going to stop sharing my screen and Jamie's going to step
19	in and talk about what she and Commissioner Kennedy
20	discussed. Thank you, everyone.
21	CHAIR TOLEDO: Okay. So we'll go back to the
22	Coachella Valley.
23	MS. CLARK: Hi, everyone.
24	CHAIR TOLEDO: Welcome.
25	MS. CLARK: Hi. Thank you. Good to see you all.

1	So Commissioner Kennedy and I were in the middle of
2	working. We haven't found a solid solution quite yet.
3	Some of this stuff just takes more than 15 minutes. And
4	so I guess just kind of listening with half an ear to the
5	meeting while we were in that meeting. And is the
6	request to move on to L.A. right now and then maybe Sivan
7	could work on this trade this population trade with
8	Commissioner Kennedy while we're looking at L.A. County?
9	CHAIR TOLEDO: That is possible. Before we can move
10	on to Los Angeles, could you just please share some of
11	the things that you have tried during the break just so
12	that the public is
13	MS. CLARK: Yeah.
14	CHAIR TOLEDO: has an update of what was being
15	done during the break?
16	MS. CLARK: Absolutely. Yeah. So we moved La
17	Quinta from SCCA to MBCV, which made MBCV O populated. I
18	think it was in the 8 percent, something like that. And
19	we were exploring moving Twentynine Palms and Homestead
20	Valley into BVHD. That made be BVHD over populated by
21	8.73 percent. And then we were also looking at adding
22	Acton and Agua Dulce into the Santa Clarita Valley-based
23	district, which made that 7.3 percent. We didn't get
24	we didn't get much further than that, and, yeah, and then
25	we had just started talking about other potential options

ecribers

1 and that's where we left off.

2	CHAIR TOLEDO: Okay. So let's move on to Los
3	Angeles. In the meantime, if Sivan can continue working
4	on some of that some of the potential changes to the
5	Coachella Valley. Of course, Commissioner Kennedy is
6	available should he should she need him.
7	All right. Let's go to Los Angeles.
8	MS. CLARK: I'm just really quickly undoing these
9	changes, which would be really easy for Sivan to
10	replicate on her map. Just so then we're all working
11	with the
12	CHAIR TOLEDO: Thank you.
13	MS. CLARK: the current iteration in Los Angeles
14	County. So sorry that the map kind of went all over the
15	place there for a second.
16	So this is right now what's on the screen is the
17	current iteration from 12/06 and happy to look into this.
18	I also, you know, reviewed this, explore any changes that
19	the Commission would like to explore. I also worked with
20	Commissioner Turner yesterday to create a plan, Plan T-1
21	I think was what Commissioner Turner was wanting to
22	present first. And yeah, happy to happy, of course,
23	to either go over the current iteration or to look at
24	Commissioner Turner's iteration, whatever the Commission
25	wishes.

191

ecribers

1	CHAIR TOLEDO: Let's look at the iterations that
2	Commissioner Turner has. They have been posted. They
3	are posted on our website in our handout section.
4	Commissioner Turner, if you could give the rationale
5	and then go through some of the maps.
6	COMMISSIONER TURNER: Yep, thank you, Chair.
7	MS. CLARK: One moment, please while I switch over
8	to that plan. And then this way, if the Commission wants
9	to look at it's taking a minute if the Commission
10	wants to, like, adjust any of those lines, then you'll be
11	able to. So apologies for the delay and now that's on
12	the map.
13	COMMISSIONER TURNER: Okay. So I'll start with just
14	saying that I've started calling this kind of the all-in
15	district the all-in iteration, because it does kind of
16	touch 13 districts. The goal is to increase the strength
17	of districts in Los Angeles that have been historically
18	disenfranchised, individuals that struggle with lack of
19	infrastructure, and economic disinvestment. So the
20	current draft iteration that you'll see, the hope is that
21	we've been able to protect or strengthen VRA districts,
22	it holds much of the Commission's previous direction, and
23	it honors as many COIs as possible.
24	So what I'd like to do is to give you an overview of
25	what's here in the districts and then have Jamie go



1 through the specifics of the areas.

2	So being responsive to the consistent input that's
3	received regarding the historically disenfranchised
4	communities in South and Central Los Angeles, this plan
5	actually increases opportunities from two districts to
6	four. This draft keeps areas protected by the VRA in
7	districts with over 50 percent LCVAP. Also these draft
8	iterations, they were already reviewed by VRA Council and
9	VRA Council did not identify any issues with this
10	configuration.
11	Another point here is that Koreatown, Chinatown, the
12	historic Filipino District, and Little Tokyo's COIs are
13	now all together in one district. They make Lakewood
14	whole. It keeps Boyle Heights with Pico-Union, and it
15	keeps Boyle Heights separate from East Los Angeles, which
16	has been a request of residents of these areas.
17	It keeps downtown Los Angeles with South Central Los
18	Angeles per public input. It keeps Santa Monica whole,
19	though Santa Monica is split in countywide maps that
20	we've received before. And though many multi-district
21	countywide maps that we've received from public require
22	that Long Beach is split in three or four district, this
23	iteration only splits Long Beach into one.
24	So that's kind of the high overview. But in order
25	to make that happen, it really did touch more than just a

1	couple of areas. So if we can go through the T-1 now,
2	Jamie, starting with any area that you want to start
3	with, we can go through them.
4	MS. CLARK: Okay. Sure. Thank you, Commissioner
5	Turner. I'm going to start I think starting in the VRA
6	areas makes sense. The West San Gabriel Valley and East
7	San Gabriel Valley districts were not touched in this
8	iteration.
9	AD60 corridor changed a little bit. Part of that
10	was kind of looking at it began with there was
11	Commission direction to maybe have the to kind of
12	combine AD gateway and the 85 corridor, like mesh them
13	together. We did try that and it made one of the
14	districts over 80 percent Latino CVAP. So that wasn't
15	possible, that kind of working with I don't know, some
16	of that some of that conceptually led to this after
17	some rework.
18	COMMISSIONER TURNER: Got the ball rolling.
19	MS. CLARK: Yeah, got the ball rolling. Thank you.
20	So AD60 corridor includes Walnut, Diamond Bar, Rowland
21	Heights, Hacienda Heights. And then the difference is
22	that it includes Montebello now. So Montebello and Pico
23	Rivera are back together. And just for population
24	purposes, Whittier is split here.
25	And I would also, just a quick note, is that there's



1	also a non-contiguous little, tiny piece of Whittier up
2	here. So moving Whittier into a different anyway, if
3	Whittier wasn't wholly in AD60 corridor, then they, like,
4	maybe would be split anyway because there's a little non-
5	contiguous piece. Just a note for everyone to know.
6	AD5 corridor includes La Habra, the Southern part of
7	Whittier, East Whittier, La Mirada, South Whittier, Santa
8	Fe Springs, Norwalk, and Downey. And Whittier is the
9	only city that's split. And the Latino CVAP in that is
10	now 61.14 percent.
11	And then 85 Gateway, some of the most Northern
12	gateway cities are not in this visualization or this
13	iteration. So that's a difference. But it includes
14	Bell, Huntington Park, Walnut Park, South Gate, Lynwood,
15	which is whole, Paramount, Bellflower, and Lakewood,
16	which is whole. In our previous iteration, Lakewood was
17	split. But in this it's whole. And the Latino CVAP in
18	80 Gateway is in this iteration is 68.18 percent.
19	Something that maybe we can look at later, which is
20	a smaller change and isn't in L.A. County, is that
21	Commissioner Turner also looked at the split in Fullerton
22	and moved this line to above the colleges. So just a
23	note on that. And that's how Lakewood could be whole.
24	So those are the VRA areas and then I think that it
25	makes sense to talk about this I'm just going to zoom



<pre>1 out the map so we can all see to kind of go from there 2 and then go kind of counterclockwise to look at the 3 changes, because there is it's another L.A. county 4 remix. So there's big changes. 5 So then looking at NELA. NELA includes Bell 6 Gardens, Commerce, Maywood, and Vernon, which are 7 these were moved from 80 Gateway and also 60 corridor. 8 It includes Boyle Heights, which is not with the City of 9 East Los Angeles and then including Chinatown. Tokyo is 10 here with Pico-Union, Westlake, Rampart Village, and 11 Koreatown. So that's NELA. It's negative 2.07 percent 12 deviation. 13 Moving to GLENNLA, GLENN North LA is now East Los 14 Angeles with El Sereno, Eagle Rock, the Southern part of 15 Glendale, Echo Park, Silverlake, Los Feliz, and this is 16 4.86 percent deviation. 17 And then looking at AD West side, a change is 18 it's Santa Monica with the West some of the West Side 19 neighborhood Council, Beverly Hills, West Hollywood. In 21 this Mid-City Neighborhood Council is split for</pre>
 changes, because there is it's another L.A. county remix. So there's big changes. So then looking at NELA. NELA includes Bell Gardens, Commerce, Maywood, and Vernon, which are these were moved from 80 Gateway and also 60 corridor. It includes Boyle Heights, which is not with the City of East Los Angeles and then including Chinatown. Tokyo is here with Pico-Union, Westlake, Rampart Village, and Koreatown. So that's NELA. It's negative 2.07 percent deviation. Moving to GLENNLA, GLENN North LA is now East Los Angeles with El Sereno, Eagle Rock, the Southern part of Glendale, Echo Park, Silverlake, Los Feliz, and this is 4.86 percent deviation. And then looking at AD West side, a change is it's Santa Monica with the West some of the West Side neighborhoods, West Los Angeles, Westwood, and West Side
remix. So there's big changes. So then looking at NELA. NELA includes Bell Gardens, Commerce, Maywood, and Vernon, which are these were moved from 80 Gateway and also 60 corridor. It includes Boyle Heights, which is not with the City of East Los Angeles and then including Chinatown. Tokyo is here with Pico-Union, Westlake, Rampart Village, and Koreatown. So that's NELA. It's negative 2.07 percent deviation. Moving to GLENNLA, GLENN North LA is now East Los Angeles with El Sereno, Eagle Rock, the Southern part of Glendale, Echo Park, Silverlake, Los Feliz, and this is 4.86 percent deviation. And then looking at AD West side, a change is it's Santa Monica with the West some of the West Side neighborhoods, West Los Angeles, Westwood, and West Side Neighborhood Council, Beverly Hills, West Hollywood. In
5So then looking at NELA. NELA includes Bell6Gardens, Commerce, Maywood, and Vernon, which are7these were moved from 80 Gateway and also 60 corridor.8It includes Boyle Heights, which is not with the City of9East Los Angeles and then including Chinatown. Tokyo is10here with Pico-Union, Westlake, Rampart Village, and11Koreatown. So that's NELA. It's negative 2.07 percent12deviation.13Moving to GLENNLA, GLENN North LA is now East Los14Angeles with El Sereno, Eagle Rock, the Southern part of15Glendale, Echo Park, Silverlake, Los Feliz, and this is164.86 percent deviation.17And then looking at AD West side, a change is18it's Santa Monica with the West some of the West Side19neighborhoods, West Los Angeles, Westwood, and West Side20Neighborhood Council, Beverly Hills, West Hollywood. In
 Gardens, Commerce, Maywood, and Vernon, which are these were moved from 80 Gateway and also 60 corridor. It includes Boyle Heights, which is not with the City of East Los Angeles and then including Chinatown. Tokyo is here with Pico-Union, Westlake, Rampart Village, and Koreatown. So that's NELA. It's negative 2.07 percent deviation. Moving to GLENNLA, GLENN North LA is now East Los Angeles with El Sereno, Eagle Rock, the Southern part of Glendale, Echo Park, Silverlake, Los Feliz, and this is 4.86 percent deviation. And then looking at AD West side, a change is it's Santa Monica with the West some of the West Side neighborhoods, West Los Angeles, Westwood, and West Side Neighborhood Council, Beverly Hills, West Hollywood. In
these were moved from 80 Gateway and also 60 corridor. It includes Boyle Heights, which is not with the City of East Los Angeles and then including Chinatown. Tokyo is here with Pico-Union, Westlake, Rampart Village, and Koreatown. So that's NELA. It's negative 2.07 percent deviation. Moving to GLENNLA, GLENN North LA is now East Los Angeles with El Sereno, Eagle Rock, the Southern part of Glendale, Echo Park, Silverlake, Los Feliz, and this is 4.86 percent deviation. And then looking at AD West side, a change is it's Santa Monica with the West some of the West Side neighborhoods, West Los Angeles, Westwood, and West Side Neighborhood Council, Beverly Hills, West Hollywood. In
 8 It includes Boyle Heights, which is not with the City of 9 East Los Angeles and then including Chinatown. Tokyo is 10 here with Pico-Union, Westlake, Rampart Village, and 11 Koreatown. So that's NELA. It's negative 2.07 percent 12 deviation. 13 Moving to GLENNLA, GLENN North LA is now East Los 14 Angeles with El Sereno, Eagle Rock, the Southern part of 15 Glendale, Echo Park, Silverlake, Los Feliz, and this is 16 4.86 percent deviation. 17 And then looking at AD West side, a change is 18 it's Santa Monica with the West some of the West Side 19 neighborhoods, West Los Angeles, Westwood, and West Side 20 Neighborhood Council, Beverly Hills, West Hollywood. In
9 East Los Angeles and then including Chinatown. Tokyo is here with Pico-Union, Westlake, Rampart Village, and Koreatown. So that's NELA. It's negative 2.07 percent deviation. 13 Moving to GLENNLA, GLENN North LA is now East Los 14 Angeles with El Sereno, Eagle Rock, the Southern part of Glendale, Echo Park, Silverlake, Los Feliz, and this is 16 4.86 percent deviation. 17 And then looking at AD West side, a change is 18 it's Santa Monica with the West some of the West Side 19 neighborhoods, West Los Angeles, Westwood, and West Side 20 Neighborhood Council, Beverly Hills, West Hollywood. In
10 here with Pico-Union, Westlake, Rampart Village, and 11 Koreatown. So that's NELA. It's negative 2.07 percent 12 deviation. 13 Moving to GLENNLA, GLENN North LA is now East Los 14 Angeles with El Sereno, Eagle Rock, the Southern part of 15 Glendale, Echo Park, Silverlake, Los Feliz, and this is 16 4.86 percent deviation. 17 And then looking at AD West side, a change is 18 it's Santa Monica with the West some of the West Side 19 neighborhoods, West Los Angeles, Westwood, and West Side 20 Neighborhood Council, Beverly Hills, West Hollywood. In
Koreatown. So that's NELA. It's negative 2.07 percent deviation. Moving to GLENNLA, GLENN North LA is now East Los Angeles with El Sereno, Eagle Rock, the Southern part of Glendale, Echo Park, Silverlake, Los Feliz, and this is 4.86 percent deviation. And then looking at AD West side, a change is it's Santa Monica with the West some of the West Side neighborhoods, West Los Angeles, Westwood, and West Side Neighborhood Council, Beverly Hills, West Hollywood. In
deviation. Moving to GLENNLA, GLENN North LA is now East Los Angeles with El Sereno, Eagle Rock, the Southern part of Glendale, Echo Park, Silverlake, Los Feliz, and this is 4.86 percent deviation. And then looking at AD West side, a change is it's Santa Monica with the West some of the West Side neighborhoods, West Los Angeles, Westwood, and West Side Neighborhood Council, Beverly Hills, West Hollywood. In
 Moving to GLENNLA, GLENN North LA is now East Los Angeles with El Sereno, Eagle Rock, the Southern part of Glendale, Echo Park, Silverlake, Los Feliz, and this is 4.86 percent deviation. And then looking at AD West side, a change is it's Santa Monica with the West some of the West Side neighborhoods, West Los Angeles, Westwood, and West Side Neighborhood Council, Beverly Hills, West Hollywood. In
14 Angeles with El Sereno, Eagle Rock, the Southern part of 15 Glendale, Echo Park, Silverlake, Los Feliz, and this is 16 4.86 percent deviation. 17 And then looking at AD West side, a change is 18 it's Santa Monica with the West some of the West Side 19 neighborhoods, West Los Angeles, Westwood, and West Side 20 Neighborhood Council, Beverly Hills, West Hollywood. In
15 Glendale, Echo Park, Silverlake, Los Feliz, and this is 16 4.86 percent deviation. 17 And then looking at AD West side, a change is 18 it's Santa Monica with the West some of the West Side 19 neighborhoods, West Los Angeles, Westwood, and West Side 20 Neighborhood Council, Beverly Hills, West Hollywood. In
16 4.86 percent deviation. 17 And then looking at AD West side, a change is 18 it's Santa Monica with the West some of the West Side 19 neighborhoods, West Los Angeles, Westwood, and West Side 20 Neighborhood Council, Beverly Hills, West Hollywood. In
And then looking at AD West side, a change is it's Santa Monica with the West some of the West Side neighborhoods, West Los Angeles, Westwood, and West Side Neighborhood Council, Beverly Hills, West Hollywood. In
18 it's Santa Monica with the West some of the West Side 19 neighborhoods, West Los Angeles, Westwood, and West Side 20 Neighborhood Council, Beverly Hills, West Hollywood. In
19 neighborhoods, West Los Angeles, Westwood, and West Side 20 Neighborhood Council, Beverly Hills, West Hollywood. In
20 Neighborhood Council, Beverly Hills, West Hollywood. In
21 this Mid-City Neighborhood Council is split for
22 population. Includes greater Wilshire and Hollywood
23 areas, including the Hollywood Hills. I would say also
24 that the district with Malibu also includes Bel Air and
25 Beverly Crest for population.

www.escribers.net | 800-257-0885

1	And then looking at N10. This includes Mar Vista
2	and Del Rey with Palms, Culver City, which is whole,
3	South Robertson, Ladera Heights, View Park, and this is
4	sort of Crenshaw area, Mid-City and West Adams, Jefferson
5	Park, Olympic Park, Pico are all neighborhoods that are
6	in this iteration and includes the Southern area of Mid-
7	City.
8	Looking at 110 L.A. This includes downtown Los
9	Angeles with Historic South Central, USC, Zapata-King and
10	central Alameda. Florence is in this iteration with
11	(indiscernible) or the 9th District. They can zoom in
12	here. This is including Chesterfield Square, these areas
13	North of 110.
14	Going to zoom out to 105 corridor. This
15	includes Venice, Marina Del Rey, LAX with Inglewood,
16	Lennox, Hawthorne, Lawndale, the Northern part of
17	Gardena, West Athens, Westmont, and then just East of
18	Westmont, this boundary is at 110.
19	Going to move on to AD South Bay. This includes El
20	Segundo down to Palo Verde and Rolling Hills. It
21	includes all of Torrance, the Southern part of Gardena
22	includes Lomita. And I'll zoom in here because for
23	population between the two these two districts, it
24	includes Harbor Gateway South and Harbor City
25	neighborhood councils and the Northern part of Northwest



1	San Pedro oh, yes, the Northern part of Northwest San
2	Pedro Neighborhood Council. This is the defense fuel
3	supply point. Zooming in so we can see where that split
4	is.
5	And then looking at this district that includes Long
6	Beach, it does have San Pedro and Wilmington with the
7	Southern part of the City of Long Beach and also Signal
8	Hill. That is for population purposes, those are
9	together.
10	And then this Northern part of Long Beach is with
11	Carson, West Carson, Compton, Willowbrook, Watts, West
12	Rancho Dominguez. And just a note is that I know that
13	the direction from the Commission was to have Del Amo be
14	the border here for a split in Long Beach. And just for
15	population, it had to be a little bit further South of
16	that. And so this is on Carson Street, roughly Carson
17	and San Antonio.
18	And that those are the districts that were
19	changed in this iteration from Commissioner Turner.
20	CHAIR TOLEDO: Thank you for sharing those proposed
21	changes. Any questions from the floor?
22	Commissioner Akutagawa?
23	COMMISSIONER AKUTAGAWA: Yeah, it's like finding the
24	right button. Jaime, could you zoom in on the could
25	you zoom in on the I think it's the NELA District.

198

www.escribers.net | 800-257-0885

ecribers

1	Let me just start there. I just want to look at the
2	detail now. Actually, like, zoom in, like, street level.
3	I'm just curious where you cut where you cut that.
4	You said that it includes Little Tokyo, Chinatown,
5	Koreatown, (indiscernible) and I think it's but I'm
6	just curious where you put the split for downtown L.A.
7	MS. CLARK: Yes. Thank you. This is at 5th Street
8	and then up to 4th a little bit. I will put the I
9	will put up the COI boundaries of those COI submissions
10	that the Commission received so that we
11	COMMISSIONER AKUTAGAWA: No, that's fine. Yeah. As
12	long as you as long as you don't go any further up
13	than 4th Street, then you're okay.
14	MS. TRATT: Yeah. And this is the Little Tokyo COI
15	that the Commission received.
16	COMMISSIONER AKUTAGAWA: Yeah. Yeah. I just wanted
17	to make sure about that so thank you.
18	Then the other question I have is, I guess I'm not
19	sure how much that has to be in, but I notice that Vernon
20	Commerce and Bell Gardens are not in. I thought that
21	they had to be in the VRA District and it seems like to
22	me Vernon, Commerce, Bell Gardens, Maywood have a lot
23	more in common with the Gateway cities than Lakewood and
24	Hawaiian Gardens do. And so I am just kind of concerned
25	about, you know, the choice that was made to keep



Lakewood there instead of going North and including those 1 2 other cities, which I think do belong more in that VRA 3 District and have a lot more in common. 4 CHAIR TOLEDO: Commissioner Turner? 5 COMMISSIONER TURNER: I just --6 CHAIR TOLEDO: Let's hear from Commissioner Turner 7 first. 8 COMMISSIONER TURNER: I just wanted to name that the 9 district that they're in because of the -- can I still 10 say? Yeah, they were in the VRA District before. Now 11 they're in a district with, I think, (indiscernible). I 12 see that number. I'm not sure how much I can say, but 13 they're in a like district now that didn't bring them any 14 harm. Which is why we had the VRA attorneys kind of look 15 at this area to make sure that we weren't causing --16 bringing someone out of an area that's going to be 17 harmed. They're protected still, I think. 18 COMMISSIONER AKUTAGAWA: Was that the only way? 19 Only because, I mean, you're still -- Lakewood and 20 Hawaiian Gardens don't have a lot to do with, you know, 21 the other cities, as we've heard. So that's why that was 22 just more of my question. 23 Oh, Jamie. COMMISSIONER TURNER: 24 MS. CLARK: Yeah. And we have had Lakewood and 25 these in the VRA districts and out of the VRA districts.

200

1	And ultimately, the Commission decided to bring Lakewood
2	back into the VRA districts for that Latino CVAP because
3	removing Lakewood from removing Lakewood from these
4	districts would bring the Latino CVAP really high up.
5	CHAIR TOLEDO: Thank you, Jamie.
6	COMMISSIONER AKUTAGAWA: Thank you.
7	CHAIR TOLEDO: Just a quick question for counsel
8	about the NEC and Bell. It's a compactness question.
9	That's a pretty thin neck, so I'm just curious in terms
10	of legal counsel's opinion on that.
11	UNIDENTIFIED LEGAL COUNSEL: Good evening, Chair.
12	Jamie, does this basically follow the city
13	boundaries of Bell?
14	MS. CLARK: Yeah, that's exactly the city boundaries
15	of Bell.
16	UNIDENTIFIED LEGAL COUNSEL: Okay. In that case,
17	I'm not concerned about compactness.
18	CHAIR TOLEDO: Okay. Thank you. Especially because
19	it's in the VRA District and compactness falls below VRA.
20	Okay. Commissioner Andersen then Commissioner
21	Vazquez.
22	VICE CHAIR ANDERSEN: Thank you, Chair. I have a
23	question, actually, and it's about the ports. So it's
24	the a little further South on the map, please.
25	Because we've obviously heard from both areas here and



1	they are, indeed, competitors and have pretty much said
2	we don't want to be with each other. And I'm just
3	wondering if there's the area of Long Beach, which was
4	the North area of Long Beach, which was cut out. I'm
5	wondering if that could be switched for part of the port?
6	Basically, that area of Long Beach come back into ADLBC
7	and part of the area of the port go into, I guess, it's
8	South L.A.
9	MS. CLARK: Yeah.
10	VICE CHAIR ANDERSEN: Thank you, (indiscernible).
11	Thank you.
12	MS. CLARK: So that is possible with population
13	switches and a configuration like this. I think what
14	Commissioner Turner was going for, the configuration like
15	this, is sort of respecting some of the testimony,
16	specifically with Black COIs in Southern L.A. and central
17	L.A.
18	CHAIR TOLEDO: Thank you.
19	Commissioner Vazquez?
20	VICE CHAIR ANDERSEN: Excuse me, can I finish up on
21	the question?
22	CHAIR TOLEDO: Oh, sure. Certainly, Commissioner
23	Andersen.
24	VICE CHAIR ANDERSEN: Thank you. Yeah, I'm
25	wondering that area in Long Beach, though, that's

1	unless it was does that area have to do with the
2	Compton and that particular grouping? Because I was
3	under the impression that that portion was not and the
4	port actually did want to be with Carson. That's the
5	one they wanted to go sort of North in that
6	direction the LA port. Is that am I missing
7	something on that?
8	MS. CLARK: Yeah. So I think that part of L.A
9	of Long Beach, rather, is part of the COI. And
10	additionally, you know, some of the input that the
11	Commission has received does try and keep the ports
12	separate. But the way that that's accomplished is
13	basically by putting this Northern part of Long Beach in
14	with the South L.A. District and then splitting the
15	ports, but having the San Pedro area still go with parts
16	of Long Beach and further North. So instead of having
17	two Long Beach be part of two districts, it's part of
18	three districts instead of two, is the way that, like,
19	that is accomplished by some of the countywide maps that
20	the Commission has received.
21	VICE CHAIR ANDERSEN: Yeah, no. I understood that.
22	No, I was actually talking about just switching literally
23	that chunk in and the other portion up because it's a
24	negative 4.57 versus a positive 2.57. But again, if
25	there's a punitive interest that has the opposite of

www.escribers.net | 800-257-0885

	204
1	that, I'd just like to know what it was. Thank you.
2	CHAIR TOLEDO: Thank you.
3	Commissioner Vazquez?
4	COMMISSIONER VAZQUEZ: Yeah. Thank you so much,
5	Commissioner Turner, for putting this together. I like
6	what this sort of composition does for South L.A. Not
7	super thrilled at the idea of San Pedro and Long Beach
8	sharing a district, but I feel like I can live with that.
9	I would just like to go back to my unpopular opinion
10	that in Northeast L.A., I'm still really concerned about
11	breaking up East Los Angeles from Boyle Heights. Trust
12	me, I have heard and seen and read the COI testimony
13	asking for those two communities of interest to be in
14	separate districts wholly in separate districts.
15	And I understand the reasoning, especially from what
16	I've heard today, is that historically both Boyle Heights
17	and East L.A. have had their own what they view as
18	sort of their own representative to advocate strongly for
19	their community. And I totally hear that and that makes
20	sense and I think that's really valid.
21	And I still am concerned that by breaking up what in
22	this broader region, together with Boyle Heights and East
23	L.A. in particular, that we are breaking up a
24	historically immigrant community. And that just really
25	concerns me given the demographic changes, particularly



204

1	in income, especially as it relates to the more Northern
2	parts of northeast L.A. So Eagle Rock, Glassell Park,
3	Echo Park, just even in the last ten years, the
4	demographics of these communities have changed so
5	significantly.
6	And I am in thinking ahead to the next ten years,
7	I'm just really concerned, especially about, you know,
8	communities of Highland Park, Glassell Park, you know,
9	even East Los Angeles, and Boyle Heights are all
10	experiencing the same trend of gentrification and higher
11	income folks moving into these areas because housing is
12	relatively cheap. And I just think in terms of, again,
13	we're looking at state representation, not local or
14	county. In terms of state representation, I just feel
15	like the community of interest in question here for me,
16	as I see it, is housing policy and state housing policy.
17	And I just feel like thinking of the communities of
18	Boyle Heights, East L.A., and the rest of northeast Los
19	Angeles feel like a community to me that has a huge
20	housing policy interest that I'm really concerned about
21	breaking up.
22	So again, I hear the community of interest and I'm
23	willing to go the way of the Commission again, because it
24	seems like this iteration does a lot of additional good
25	things in other communities in L.A. But just I really

1	don't like the way Northeast L.A. is visualized in this.
2	But thank you, Jamie and Commissioner Turner.
3	CHAIR TOLEDO: Thank you, Commissioner Vazquez. And
4	if there's any suggestions you'd like to make or
5	modifications, please let us know.
6	Commissioner Kennedy?
7	COMMISSIONER KENNEDY: Thank you, Chair. You know,
8	just a couple of things. Coming back to the Gateway
9	cities and the 5 corridor, you know, I agree with
10	Commissioner Vazquez that, you know, that it, to me,
11	doesn't make a whole lot of sense to group Lakewood with
12	Huntington Park and Walnut Park. And the idea was to
13	look at Lakewood, Bellflower, Norwalk, Santa Fe Springs,
14	that part and the more northwest kind of a northwest/
15	southeast divide of these two districts.
16	I hear the issue of creating a district with a very
17	high Latino CVAP, but, you know, the reality is that's
18	the underlying population. I don't see that we're
19	seeking to pack anybody. We're just trying to make
20	districts make sense as far as who they're representing.
21	And if there's a super dense, high percentage population
22	in one area, you know, it's almost the opposite, would be
23	breaking that community apart if we didn't have it
24	grouped together. So you know, it's, I guess, a
25	disappointment. If we have to go with it, we have to go



1	with it.
2	Again, hearing the voices from Florence-Graham
3	wanting to be with Huntington Park and Walnut Park, we
4	hear you again. If we can't, we can't, but we do hear
5	you and we understand you.
6	And I think finally just we've once again cut off
7	Silver Lake from West Hollywood and Hollywood. Again, we
8	hear you. If we have to do it, we have to do it. We
9	don't like it but, you know. And I guess the other thing
10	is Glendale and East L.A., that kind of has me scratching
11	my head. Thanks.
12	CHAIR TOLEDO: Commissioner Akutagawa then
13	Commissioner Sinay.
14	COMMISSIONER AKUTAGAWA: Yeah, I agree with what
15	Commissioner Kennedy was just saying. With that said, I
16	have some questions again. I just want to perhaps
17	just and you may have already talked about this, but
18	what we did hear from the Florence-Graham residents was
19	that they were asking could Walnut Park be placed with
20	them and maybe even a part of Huntington Park, which then
21	may, to my mind, which could open up some room and also
22	CVAP to bring in perhaps Maywood and/or even Vernon
23	whether it's all because they share very, very similar
24	kind of challenges, a lot of environmental challenges
25	because of the shipping. There's a big rail yard there.



1	There's also the traffic from the 710. It's very much
2	industrial. Not a lot of people actually I found out
3	live in Vernon, but the people who do live there face
4	very similar challenges, a lot of low income, again,
5	disadvantaged communities there as well, too.
6	And I am a little concerned about them being in.
7	Not that they don't share similarities with the NELA
8	cities, but I think there's I think to Commissioner
9	Kennedy's point, it's just a question of whether or not
10	they feel that affinity with each other as well, too.
11	But I mean, it's just I mean, I guess I'll just say, I
12	mean, like with many places, we've just had to make some
13	very tough decisions and not everybody is going to be
14	happy. And it's about preserving at least the core of
15	those communities. But if we can, you know, I just want
16	to mention that. So thank you.
17	CHAIR TOLEDO: Thank you, Commissioner Akutagawa.
18	Let's go to Commissioner Sinay, then Fernandez, Yee,
19	and Sadhwani.
20	COMMISSIONER SINAY: Wow, Commissioner Turner,
21	Jamie, wow. Yeah, it's not 100 percent. Nothing can be
22	100 percent when we hear every single COI. I am
23	concerned about the ports, but I'm going to turn it into
24	a positive and say, hey, San Pedro, you're together.
25	You're whole now. So you know, it's just every



1	anything we do, we can find COIs that are going to
2	support it, not support it. We're going to make people
3	unhappy. But I feel like this is kind of if you took
4	a big step back on what people have been asking and what
5	our values have been as we've been moving through this.
6	You've done a great job.
7	And ports, we heard you and I'm sorry. If we're
8	going to say sorry, I mean, I feel like if we're going to
9	say sorry to every single person who's called us and we
10	didn't hear them, we'll be here for a long time. So wow,
11	thank you so much.
12	CHAIR TOLEDO: I just want to say that we did hear
13	people. We just can't accommodate everyone we're
14	hearing. All kinds of testimony and trying to reconcile
15	it, and to prioritize it, and unite COIs as we are able
16	to. But we are under so many constraints, especially in
17	this area with VRA and other constraints.
18	Commissioner Akutagawa, then Fernandez. Akutagawa
19	already went, so Fernandez then Yee.
20	COMMISSIONER FERNANDEZ: Thank you, Chair. Yes. I
21	just want to thank Commissioner Turner. This is great.
22	I do appreciate being able to separate East L.A. and
23	Boyle Heights. We've actually been hearing that
24	consistently for months now.
25	And I guess just a comment that if we were to draw

this thinking ahead and what's going to happen in the 1 2 next ten years, obviously this would look different. But 3 we have to base it on the census information we have now 4 and the communities of interest. And I think this is a 5 very good reflection of what we've heard and what we've 6 been able to accommodate. So thank you so much. 7 CHAIR TOLEDO: Commissioner Yee then Commissioner 8 Sadhwani. COMMISSIONER YEE: Yes, just echoing the thanks to 9 10 Commissioner Turner for all this excellent work and 11 hearing so much input and taking it into consideration 12 and being very skillful and clever and pulling off so 13 many of our goals. 14 Nevertheless, I would like to echo Commissioner 15 Andersen's thought about possibly looking at separating 16 the ports if we could do it by cutting less of North Long 17 Beach, which is already, as we heard from Jamie, cut more 18 than we'd hoped. So that swap or possible to look into 19 that. 20 Also want to take one last stab at Koreatown. And I 21 think, Jamie, we took -- the current boundaries are the 22 neighborhood council, not the COI input; is that correct? 23 MS. CLARK: That's correct. 24 COMMISSIONER YEE: And I believe the COI input is 25 larger and farther to the South and just wanted to bring

ecribers

1	it up one last time just to make sure we didn't miss a
2	way to honor the COI boundaries.
3	MS. CLARK: So this is the COI boundary for
4	Koreatown. And just looking at how it's drawn, I a
5	couple times have asked the Commission, you know, do you
6	want to follow the COI boundaries or the neighborhood
7	boundaries, given that the COI boundaries split greater
8	Wilshire.
9	And there hasn't been a solid I guess like the
10	last time that there was a solid response, it was for now
11	follow the neighborhood boundaries. And I think last
12	time I asked the question, it was kind of I'm not sure.
13	It was not sure. So that's what the COI boundaries are.
14	And the neighborhood boundaries are here and they are
15	respected to the extent that the census blocks follow the
16	current neighborhood boundaries.
17	COMMISSIONER YEE: Thank you. Well, you know, I'm
18	for being responsive to COI boundaries, COI input. So in
19	this case, at least with AD West Side, it looks like it
20	would improve the deviations as well. So I'd be
21	interested in pursuing that.
22	CHAIR TOLEDO: Thank you.
23	MS. CLARK: I'll look at making that change if this
24	is an interest of the Commission.
25	COMMISSIONER YEE: Yeah. Thank you.

ecribers

CHAIR TOLEDO: While you're highlighting that, let's 1 2 hear from Commissioner Sadhwani and Commissioner Le Mons. 3 COMMISSIONER SADHWANI: Yes, thank you, Commissioner 4 Turner and to Jamie for all your work on this. I think 5 this goes a really long way in meeting many of our goals 6 and that's really exciting to see. 7 I completely agree with Commissioner Yee and, feel 8 like I've raised numerous times, wanting to support the K-town COI boundary. But I was -- perhaps I wasn't 9 10 shared with -- by other Commissioners. But I agree with 11 you on that, Commissioner Yee. 12 I feel very uncomfortable about the Long Beach San 13 Pedro -- having those ports kept together. We 14 currently -- we have heard loud and clear from community 15 of interest testimony that they want to be separate. We 16 also have a current crisis at the ports, so having 17 representation for them would seem to be extraordinarily 18 important. 19 I have said before and I will raise again, I don't see the problem in Long Beach connecting South into 20 21 Orange County, we've received community of interest 22 testimony both ways on that. And to me that seems like a 23 reasonable opportunity for us to take a look at. 24 I just want to name some of the odd pairings that do 25 happen in this map. It's not to say that I couldn't live



1	with them, but I just want to at least acknowledge them.
2	Some of the things like Marina del Rey, Venice, and
3	Westchester, very wealthy, beach-oriented, or coastal-
4	oriented communities being paired with that COI of
5	Inglewood, Hawthorne, Lawndale, and North Gardena.
6	Again, I could live with that, but somewhat odd.
7	Pico Rivera, Montebello, all the way out to Diamond
8	Bar, those are pretty industrialized kind of and urban
9	neighborhoods going out to fairly suburban neighborhoods.
10	Again, I could live with that. And I did like actually
11	seeing Downey and Whittier together. I think those
12	communities do have very similar profiles and that looks
13	reasonable to me.
14	And I just wanted to raise I fully support splitting
15	Boyle Heights and East L.A. I've mentioned that numerous
16	times over and that is what communities of interest are
17	asking for. So I just want to be really clear that, you
18	know, is this the greatest pairing ever of Commerce,
19	Vernon, out to Pico Union and Rampart and other places?
20	You know, it's okay, it's okay. And I can most certainly
21	live with it. And I think that that respects what
22	communities are asking for and not our own personal
23	preferences or analysis of these areas. So I agree with
24	this.
25	I definitely also before we move on, though,



1	would like to go and take a look at what, if any, impacts
2	this is having in the San Fernando Valley. I know last
3	week I asked to see an exploration of what it would look
4	like to further consolidate the Latino community in those
5	districts because we were getting COI testimony in doing
6	so.
7	But it appears that now that we have attempted to do
8	that, that the communities aren't happy with the pairing
9	of Glendale, too. I think it's all the way out to Ensino
10	or something, which I agree it's a really long stretch
11	and very different kinds of communities in there.
12	So before we move on this evening, I definitely want
13	to make sure we reserve some time to look at San Fernando
14	Valley. Thank you.
15	CHAIR TOLEDO: Thank you. Let's hear from
16	Commissioner Le Mons.
17	COMMISSIONER LE MONS: Good evening. I just wanted
18	to also echo the thanks to Commissioner Turner and Jamie
19	in pulling this particular iteration together. I, too,
20	agree that it, I think, accomplishes a lot of our goals
21	in ways that some of the other iterations have failed to
22	do so. And just knowing Commissioner's thoughtful hand,
23	it's evident in the results. So thank you, Commissioner
24	Turner. And thank you also, Jamie.
25	CHAIR TOLEDO: Thank you, Commissioner Le Mons.



1	Jamie, quick question. How many Asian, Latino, and
2	Black districts have a CVAP of higher than 50 percent in
3	the Los Angeles region at this point? I don't have those
4	statistics in front of me and I just wanted to for you
5	to enter it into the record so the public is also aware.
6	MS. CLARK: Thank you for that question. There's
7	one district that is over 50 percent Asian CVAP, which is
8	the West San Gabriel Valley District. In this iteration,
9	there are nine 50 percent-plus Latino CVAP districts. In
10	this iteration, there's 11 if you include the Antelope
11	Valley, Victor Valley.
12	CHAIR TOLEDO: Sorry. If you include the Victor
13	Valley, that's 11 Latino districts?
14	MS. CLARK: Eleven 50 percent-plus Latino CVAP
15	districts. And there's no district that's over 50
16	percent Black CVAP. However, there are four districts
17	that are over 29 percent Black CVAP.
18	CHAIR TOLEDO: Thank you. I appreciate the
19	statistics and the data.
20	Let's go to Commissioner Akutagawa and Vazquez.
21	COMMISSIONER AKUTAGAWA: My question was on
22	CHAIR TOLEDO: Sorry, Commissioner Akutagawa, I
23	think I missed Commissioner Fernandez was first. I
24	think she's been waiting.
25	COMMISSIONER FERNANDEZ: Actually, I forgot to put




1	my hand down.
2	CHAIR TOLEDO: Okay. Good.
3	COMMISSIONER FERNANDEZ: But I also forgot to thank
4	Jamie. So thank you so much, Jamie. So I think I have
5	to put five dollars in the pot.
6	CHAIR TOLEDO: I thought you were waiting for a long
7	time. Okay. I probably had a mental note.
8	Commissioner Akutagawa, back to you.
9	COMMISSIONER AKUTAGAWA: Thank you. I just also
10	want to add my thanks to Jamie and to Commissioner
11	Turner. These maps just generally look really good and I
12	think feeling good about what we have here. I just have
13	a clarification question, Jamie, on this Koreatown.
14	Now, that I'm seeing this, in this way, I see what
15	was meant by Koreatown being split three times. And so I
16	think you know, it would it's a small area, and
17	then to avoid splitting it in those ways, just like we've
18	tried to, you know, avoid splitting other COIs, I
19	think I agree with Commissioner Yee. My only question
20	is I will say, you know, that Greater Wilshire
21	Neighborhood Council was rather effective in their
22	visualization, and they have the big stop-the-split I
23	was curious where was, previously, that split that they
24	spoke about that was so bothersome? And you know, taking
25	off that chunk of Greater Wilshire, is that going to

216



1	it doesn't look like it's that bad, I guess. They may
2	disagree, but is it that bad?
3	MS. CLARK: This is the previous Assembly district
4	boundary.
5	COMMISSIONER AKUTAGAWA: Okay.
6	MS. CLARK: So this is the split they're talking
7	about. It's the dotted line.
8	COMMISSIONER AKUTAGAWA: Okay.
9	MS. CLARK: And what's highlighted in red right now
10	are the parts of Koreatown that are part of the Koreatown
11	COI, and moving that area into the NELA district would
12	keep everything within the plus or minus five percent
13	deviation.
14	VICE CHAIR ANDERSEN: Great.
15	CHAIR TOLEDO: Thank you. Let's look for consensus.
16	I'm looking at the floor. Sorry. I have to look on I
17	have two different screens right now. It looks good. It
18	looks good. And lots of consensus. So okay. Let's add
19	it. Great. Let's look at the numbers. Everything looks
20	good. All right. So who are Commissioner Vazquez?
21	COMMISSIONER YEE: Thank you so much, Jaime.
22	CHAIR TOLEDO: Oh, Yee, and then
23	COMMISSIONER YEE: (indiscernible) discuss that.
24	CHAIR TOLEDO: Vazquez.
25	COMMISSIONER YEE: I just wanted to thank Jaime for



	218
1	her work with this, and everything. You're phenomenal.
1 2	
	CHAIR TOLEDO: Thank you, Commissioner Yee.
3	Commissioner Vazquez?
4	COMMISSIONER VAZQUEZ: Thank you, Chair. I just
5	I wanted to circle back to provide some data, so that it
6	doesn't come across that this is my personal preference,
7	or personal analysis, of the challenges faced in
8	Northeast Los Angeles, which is currently named GLENNLA,
9	but what is visualized is largely made up of what is
10	known as Northeast Los Angeles.
11	That area, in census numbers, reported a decrease in
12	population across many of these historically immigrant
13	populations. Echo Park, Silver Lake, Atwater Village
14	registers the biggest decrease in population, according
15	to the L.A. Times, of 5.1 percent over the last ten
16	years, which, again, if you live in, work in, play in
17	this area, as I do, you would know that that can't
18	possibly be the case. And so there are other areas,
19	Lincoln Heights and El Sereno, both recorded a decrease
20	of four percent. So I just I want and there are
21	several quotes in this L.A. Times article from community
22	members who don't believe that that's because of
23	gentrification that this community is both
24	experiencing gentrification but also has because
25	it's an immigrant population, is a really hard-to-count



1	population and I know that we have to draw lines based
2	on the data that we've received from the census I just
3	want I wanted to put some data behind how vulnerable
4	these communities in this region of Los Angeles are, and
5	by breaking up, what I feel, is a very-hard-to count,
6	hard-to-reach population in Northeast Los Angeles, that
7	we are doing the community as a whole a disservice.
8	So the community that I'm looking at is not just
9	Boyle Heights and East L.A., whom we have heard from. I
10	hear a lot from Boyle Heights, especially, but I'm
11	looking at this broader community contained in what is
12	currently visualized as GLENNLA. And that is the
13	community that I am concerned we are we are not doing
14	right by, by splitting up Boyles Heights and East L.A.
15	And so again, I can live with this visualization. I
16	don't agree with it. But it's not because of my own
17	personal preferences, but rather that the broader
18	community of Northeast Los Angeles is verifiably
19	marginalized and will continue to be marginalized through
20	the next ten years as the economics and the residents of
21	these communities shift. Thank you.
22	CHAIR TOLEDO: Thank you. And let's ask the
23	community. Let's community members living in these
24	areas, please chime in and let us know what your thoughts
25	are, even though we've received quite a bit of COI

1	information on conflicting COI information but the
2	more information, the better, so please feel free to call
3	in, or to provide input through our online processes.
4	In the meantime, any other comments in this area,
5	before we go to the San Fernando Valley? Commissioner
6	Vazquez or any suggestions on potential
7	COMMISSIONER VAZQUEZ: Yeah. I guess on the
8	interest of being constructive, although I can't
9	imagine I think we've already attempted this so
10	it's not even so much that I feel like we need to have
11	Boyle Heights and East L.A., specifically, together. I
12	think my challenge is, in practical terms, with how this
13	is currently visualized are twofold.
14	One, these gateway cities, Vernon, Commerce,
15	Maywood, paired with a district that includes Koreatown,
16	does not make a ton of sense to me. I think it's one of
17	the odd pairings, as Commissioner Sadhwani said, so that
18	doesn't quite make sense to me.
19	In terms of the GLENNLA district, I think Los Feliz
20	and Silver Lake, in particular, do not make sense in the
21	GLENNLA district, and if we could, particularly, remove
22	those two and maybe again, get population,
23	potentially, headed down towards Downtown L.A. through
24	Chinatown, that might work. But again, I know that these
25	will have ripples across many other districts, so I




1	again but I'd also just it's not for me, it's
2	not Boyle Heights and East L.A. must go together. It's
3	that overall Northeast L.A., for me, seems to have taken
4	a step back in terms of again, the demographics and
5	the historical nature of most of the neighborhoods
6	currently most, but not all, of the neighborhoods
7	contained in both the GLENNLA and the Northeast L.A.
8	districts.
9	CHAIR TOLEDO: Thank you, Commissioner Vazquez. Any
10	other comments in this area? Commissioner Vazquez, did
11	you want to visualize something? Commissioner Taylor?
12	COMMISSIONER TAYLOR: No, I was just in tracking
13	along with Commissioner Vazquez's thoughts, it seems that
14	there might be population to shave off of GLENNLA. Would
15	you happen to have a few suggestions, Commissioner
16	Vazquez? I'd be interested to hear it. Take me with
17	you.
18	CHAIR TOLEDO: It seems like Commissioner Taylor is
19	willing to go on a journey.
20	COMMISSIONER VAZQUEZ: Yeah. I mean, I would start,
21	at least on that Western portion that northwestern
22	portion and start removing population. I'm not sure
23	if we can get Silver Lake back with Hollywood and East
24	Hollywood. That would be an ideal scenario. I'm
25	imagining Jaime, probably, has some thoughts about what

www.escribers.net | 800-257-0885

1	that where that journey would take us, Commissioner
2	Taylor.
3	CHAIR TOLEDO: So Jaime, can you tell us how much
4	population we can shave off and still be within a
5	reasonable within legal limits? It seems to be about
6	20,000, to me
7	MS. CLARK: Yeah.
8	CHAIR TOLEDO: and to some of the my friends
9	around me.
10	MS. CLARK: So right now, the deviation of AD
11	Westside is .83 percent. With GLENNLA, it's 4.86
12	percent.
13	CHAIR TOLEDO: Um-hum.
14	MS. CLARK: ERWEIR (ph.) yeah, so I guess,
15	ERWEIR Chair Toledo, you asked for, sort of like, the
16	breakdown of the CVAPs for different districts. I think
17	that making a change like this could impact those numbers
18	and also would, maybe, split some of the neighborhood
19	council areas. It's something we could definitely try.
20	And I think there is some wiggle room in terms of
21	there's definitely wiggle room in terms of this boundary,
22	just in total population, absolutely.
23	CHAIR TOLEDO: So you think there's a risk that we
24	might lose some of the minority districts in making these
25	changes?

1	MS. CLARK: Yeah, I think that there
2	CHAIR TOLEDO: Or gain additional? I don't know.
3	MS. CLARK: Yeah, I think that I think that in
4	making this change, you might split some of the
5	communities that you have been working to keep together.
6	CHAIR TOLEDO: Thank you. Commissioner Taylor?
7	Commissioner Vazquez? I mean, Fernandez. And then
8	Sadhwani. Sorry. Lot of hands raised now. Taylor
9	or okay. Fernandez, and then Sadhwani.
10	COMMISSIONER FERNANDEZ: I mean, how many times
11	Commissioner Vazquez and I, our names get mixed up? I
12	was just going to ask, Commissioner Vazquez, is there,
13	like, a certain section of Silver Lake in particular?
14	Because I don't think that we're going to be able to take
15	the whole piece of it. And it yeah, so I'm just
16	wondering if 'cause it will be about 20,000 would
17	be the maximum that we could probably move out into if
18	we went to the AD Westside and then, maybe, a little bit
19	to the NELA, but then you're splitting up Silver Lake,
20	potentially, three times.
21	CHAIR TOLEDO: Thank you, Commissioner Fernandez.
22	Let's hear from Commissioner Sadhwani, while Commissioner
23	Vazquez considers that.
24	COMMISSIONER SADHWANI: Yeah. I mean, I'm
25	definitely open to some exploration in this area.
20	definitery open to some exploration in this area.



1	However, I'll just say and again, this is not COI
2	testimony. This is my personal experience in these
3	areas yes, it's definitely a region that's going
4	through gentrification. That being said, there
5	throughout this entire area, there's also a large
6	immigrant community, often sometimes less seen than
7	other you know, than the folks that are moving in.
8	There's also a lot of folks experiencing
9	homelessness throughout these areas, and that's a major
10	issue in this area. You know, I don't as I've said
11	before, I don't have a problem with this pairing. I
12	think it makes sense in a lot of different ways. But I
13	do think that if we because Glendale is at play in the
14	San Fernando Valley districts if we take I don't
15	know where everyone stands on that. I just know that we
16	had a whole lot of comment on it on this new iteration
17	of the San Fernando Valley and I think if we have a
18	little bit of a discussion about whether or not folks are
19	okay with it, or they want to move in a different
20	direction, it might, ultimately, answer some of these
21	questions in that GLENNLA district, only because Glendale
22	is currently split. And if we wanted to take a different
23	approach with Glendale, or this within the San
24	larger San Fernando Valley, then it might lead to some
25	changes there.



I'm not necessarily advocating that -- for that, but 1 I'm just saying it's worth, at least, having a little bit 2 3 more of a conversation, or hearing from more 4 Commissioners about their thoughts on the San Fernando 5 Valley piece, because the two areas are very much linked through this cut in Glendale. 6 7 CHAIR TOLEDO: Okay. Thank you, all. It seems like 8 we can all live with these things. And there might be some potential. And I'm not talking about the San 9 10 Fernando Valley. I'm talking about the districts that we 11 were just looking at -- live with the districts that we 12 were looking at. There might be some potential 13 refinements. And I think that's what we're --14 Commissioner Vazquez, any potential refinements? 15 COMMISSIONER VAZQUEZ: I appreciate that creative 16 thinking, Commissioner Sadhwani, and reminding me -- and 17 maybe some of us -- else -- that Glendale could -- I 18 think Glendale does, in some ways, change the makeup of 19 GLENNLA pretty significantly. But I'm also thinking --20 just in terms of, maybe, making a small adjustment, if 21 things don't radically change otherwise -- I'm wondering 22 what Los Feliz -- what putting in Los Feliz to that 23 Hollywood district would do, if that -- that's -- I know 24 that Los Feliz and Silver Lake like to go together, but 25 also -- anyway, I'm just curious what that would look



1 like.

1	like.
2	CHAIR TOLEDO: So are you interested in exploring
3	the possibility of moving 20,000 people out of Los Feliz
4	into the Hollywood or into the neighboring districts?
5	COMMISSIONER VAZQUEZ: I guess, if we yeah, if we
6	can't get all of Los Feliz, it feels like a moot point.
7	But yeah. Are there 20,000 people in Los Feliz? Not
8	that I wouldn't not believe it, but good grief.
9	CHAIR TOLEDO: Let's see.
10	MS. CLARK: So just
11	CHAIR TOLEDO: Jaime, can you put the chart oh,
12	there we go. Thank you.
13	MS. CLARK: Yeah.
14	CHAIR TOLEDO: (Indiscernible).
15	MS. CLARK: So this changed. Putting all of Los
16	Feliz into the Westside district, would make the
17	deviation of the Westside 5.5 percent.
18	CHAIR TOLEDO: And so that would take us outside of
19	the deviation.
20	COMMISSIONER VAZQUEZ: Yeah. And that's not
21	worth that's not worth finding elsewhere to get it out
22	of but in my opinion so thanks for showing.
23	CHAIR TOLEDO: Thank you for exploring with us.
24	Commissioner Sinay?
25	COMMISSIONER SINAY: So I'm hearing two areas

1	that you know, there's the North part of, you know,
2	the San Fernando Valley piece. And I've heard several
3	Commissioners talk about the ports. And Commissioner
4	Sadhwani did make a recommendation or, you know, a
5	hint or whatever we want to call it and I would
6	feel better accepting that this is the way we have to go,
7	if we could explore what Commissioner Sadhwani was saying
8	about taking Long Beach and going South. Then I'd be
9	more you know, if it doesn't work, then I'm willing to
10	say, okay. We tried. And the two ports are together.
11	CHAIR TOLEDO: So your goal would be to separate
12	that the
13	COMMISSIONER SINAY: (Indiscernible) on Long Beach?
14	Yes. To have them separate as they requested
15	CHAIR TOLEDO: So the
16	COMMISSIONER SINAY: but but
17	CHAIR TOLEDO: Uh-huh.
18	COMMISSIONER SINAY: I'm one of fourteen. And so I
19	just want to see where my colleagues are.
20	CHAIR TOLEDO: Well, you weren't the only one. I
21	think Commissioner Sadhwani was talking about,
22	potentially, having more Congressional it's not
23	Congressional. In this case, Assembly. I'm getting my
24	mouth mixed up but potentially having more
25	representation in this area.



1	Commissioner Sadhwani, since you brought it up
2	first, do you want to come to the Long Beach area first,
3	or San Fernando Valley?
4	COMMISSIONER SADHWANI: I mean, if we can explore in
5	Long Beach, that would be great.
6	CHAIR TOLEDO: Great.
7	COMMISSIONER SADHWANI: Sure.
8	CHAIR TOLEDO: So let's start off in Long Beach,
9	since we have two Commissioners interested in exploring
10	Long Beach. Others may be also. And so I'll ask the
11	room if there's interest in exploring the Long Beach
12	exploring Long Beach and the separation of these two
13	ports. And I'll go through the room. All right. So
14	let's see. We have Commissioner Sinay just spoke.
15	Commissioner Akutagawa?
16	COMMISSIONER AKUTAGAWA: Yeah, I do have a question.
17	Before we go down to Long Beach, I'm thinking that,
18	maybe, we should just try to take care of San Fernando
19	Valley, because we got so much COI testimony just saying
20	they, essentially, hate everything about, now, the San
21	Fernando Valley, and if there is going to be additional
22	architectural changes to the San Fernando Valley that
23	can, then, help with some of the things that Commissioner
24	Vazquez has been bringing up, I think it's going to
25	ripple down. And so instead of trying to figure



	229
1	
1	something out in Long Beach, and then have to fix it
2	again, I'm just thinking we just need to start with San
3	Fernando and go down.
4	CHAIR TOLEDO: Good point. So let's any other
5	thoughts on that from the floor?
6	COMMISSIONER SADHWANI: I would wonder what Jaime
7	thinks.
8	CHAIR TOLEDO: Jaime, what are your thoughts?
9	MS. CLARK: I think that the changes in more of,
10	like, central and South L.A., were, kind of, contained
11	down you know, down near this
12	CHAIR TOLEDO: We lost Jaime.
13	IN UNISON: Oh, no.
14	CHAIR TOLEDO: And I think we're losing a couple of
15	other Commissioners. Okay. I think we got Sadhwani
16	back.
17	Commissioner Sadhwani, do you have any thoughts on
18	starting in the San Fernando Valley, or starting in Long
19	Beach?
20	COMMISSIONER SADHWANI: No. I mean, either way. I
21	think we're whichever way we want to move population.
22	I mean, I'm also just I'm keeping in the back of my
23	mind Commissioner Kennedy's potential swaps all the way
24	up and over in that V-H-H I forget the title of it
25	but if we were to make that change to the Acton-Agua



1	Dulce area, that would also, I would imagine, impact the
2	San Fernando Valley, so I don't know where's the best
3	starting point for this, because it seems like if we
4	started in the Coachella Valley and moved all the way
5	over, it would be a massive potential ripple. So I'm
6	happy to take take the advice of our line drawers,
7	'cause I think they understand how the maps work.
8	CHAIR TOLEDO: And I also want to hear from other
9	Commissioners, too, in terms of, are we comfortable in
10	having ripples throughout the Los Angeles region that we
11	just we just made changes to and have agreements on?
12	So I want to hear from Commissioners on that, too. There
13	might be. I mean, let's see what the stomach is.
14	Commissioner Fornaciari? Commissioner Turner?
15	COMMISSIONER FORNACIARI: I think Jaime was
16	CHAIR TOLEDO: (Indiscernible)
17	COMMISSIONER FORNACIARI: saying
18	CHAIR TOLEDO: Oh
19	COMMISSIONER FORNACIARI: something
20	CHAIR TOLEDO: Oh, sorry, Jaime.
21	COMMISSIONER SADHWANI: before she got
22	CHAIR TOLEDO: Let's start with you
23	COMMISSIONER FORNACIARI: cut off.
24	CHAIR TOLEDO: and then go
25	COMMISSIONER FORNACIARI: And I want I think it's



1 important for us all to hear.

2	CHAIR TOLEDO: Yeah, let's hear from Jaime first,
3	because, hopefully, your internet is stable.
4	MS. CLARK: Yeah, I'm in.
5	CHAIR TOLEDO: Oh, awesome.
6	MS. CLARK: I I think that in in terms of
7	the in terms of the changes to the map for Plan T-1,
8	which is what we're looking at now, those were, you know,
9	South of San Fernando Valley, South of Mulholland. The
10	split in Glendale didn't change dramatically, so we could
11	look at San Fernando Valley.
12	As Commissioner Sadhwani noted, if there are changes
13	to adding Acton and Agua Dulce to Santa Clarita Valley,
14	that does impact the deviation. And you know, that's
15	I think that that's something that we could try, maybe,
16	after exploring other changes; like, maybe, trying to,
17	you know, pull population down overall from the Santa
18	Clarita Valley. Base districts, kind of, make room for
19	those cities. And I would say that that's something,
20	again, that would be, I guess, like a second step to that
21	from if if in considering not changing the
22	entire map of the City of Los Angeles.
23	And then in terms of Long Beach and moving Long
24	Beach with Orange County, that also sounds like,
25	potentially, big changes, so I I think it it just,



e cribers

kind of, depends -- like, big changes to the map 1 2 overall -- and I think it just, kind of, depends on what 3 the Commission wishes. 4 CHAIR TOLEDO: You're a trooper, Jaime. Thank you 5 so much for everything you do for us. All right. Let's see. Commissioner Fornaciari, Commissioner Turner? 6 7 COMMISSIONER FORNACIARI: Yeah, either way for me. 8 It seems like the changes, potentially, to San Pedro and 9 Long Beach are going to be coupled with Commissioner 10 Akutagawa's changes, so we'd have to go through that --11 probably that whole thing altogether. And then, as Jaime 12 said, San Fernando Valley, we could probably, kind of, 13 manage that as a self-contained entity. So either way. 14 CHAIR TOLEDO: So you're thinking two self-contained 15 areas potentially not impacting Los Angeles so much, or 16 we'll see as we go through. Okay. Commissioner Turner? 17 COMMISSIONER TURNER: Yeah. Thank you, Chair. Ι 18 just wanted to say for the number of ways that we looked 19 at the map to be able to achieve what the initial goal --20 at least that I was directed in -- makes me very wary 21 about any major changes that we're doing now. 22 I think that we'll lose many more of the COIs. Ι 23 think we won't be able to protect a lot of the districts 24 that we were able to find in this iteration. And I am 25 deeply concerned about doing this, and considering it.



1	And based on what we can and cannot, you know, consider,
2	I think the way we currently have them arranged takes
3	into consideration a lot of individual testimony, a lot
4	of the partners' testimony, a lot of the maps that have
5	been sent in, a lot of the previous Commission direction,
6	and I know that we have said, a few different times, we
7	cannot accommodate everyone.
8	And at this point, I guess my greatest concern is,
9	by going down this path, we're going to just shift who we
10	are going to consider and be able to protect, or at least
11	draw districts to satisfy. So anyway, I'm concerned
12	about making any changes, at this point, that would cause
13	a major shift.
14	CHAIR TOLEDO: Thank you, Commissioner Turner.
15	Jaime, I think you were nodding your head. Was that
16	potential changes to COIs, or you think what's your
17	thoughts on this?
18	MS. CLARK: Yeah, I think that I think that I
19	think that it might be hard to keep the ports unless
20	you would wish to split Long Beach into more than two
21	districts, it may be hard to keep the ports separate and
22	maintain some of the districts or specifically, the AD
23	South L.A. District, kind of, as it is configured now.
24	And also, you know, I there are a lot of ideas, so I
25	guess yeah.



www.escribers.net | 800-257-0885

ecribers

1	CHAIR TOLEDO: We did do a rundown throughout this
2	area with the changes that were made. Commissioner
3	Turner did as well. The reasoning for it, very well-
4	articulated by Commissioner Turner, so at this point,
5	let's hear from Commissioner Akutagawa and Sadhwani and
6	Sinay, and see where we explore, or not, depending on the
7	will of the Commission. Let's hear from Akutagawa.
8	COMMISSIONER AKUTAGAWA: Hey, Jaime, could just
9	off the top of your head, or just, kind of, a
10	guesstimate oh, where do you think another split for
11	Long Beach would actually occur to try to to try to
12	keep the two ports separate?
13	MS. CLARK: Like, if if there were three
14	districts, and that contained Long Beach?
15	COMMISSIONER AKUTAGAWA: Yes.
16	MS. CLARK: The way that I have seen it done by some
17	of the countywide submissions that were made, is that, if
18	I'm remembering correctly, sort of like, this this
19	part of Long Beach is with South L.A., and then
20	Wilmington and San Pedro go, I think, up here and are
21	connected with, like, Paramount. For example, cut
22	through here. And then the rest of Long Beach, I think,
23	goes with Bellflower and Lakewood and Seal Beach and
24	Huntington Beach, is how I've seen it.
25	CHAIR TOLEDO: Jaime, I guess I'm curious. Do you

www.escribers.net | 800-257-0885

1	think the San Fernando Valley changes can be localized?
2	Do you think the Long Beach changes can be localized?
3	Since we're trying to since we're trying to we
4	worked so hard on Los Angeles over the last couple of
5	it hasn't even been days, it's been months, right? It's
6	been months since we've been looking at Los Angeles and
7	reworking it, and you've done countless iterations here
8	and visualizations, so is there any way that you think we
9	can localize some of the changes that we're thinking, up
10	in the San Fernando Valley, or even in the Long Beach
11	area?
12	MS. CLARK: I think the the San Fernando Valley,
13	you know, swaps could definitely be localized. And I
14	don't know what the I don't know what the suggestions
15	are for Long Beach, so it's hard to say.
16	CHAIR TOLEDO: So let's hear from the floor to see
17	if there's any suggestions on the Long Beach area, and we
18	can think through those. And I also want to hear how the
19	exploration in the Coachella Valley is having with the
20	Sivan, so I'll get an update on that or we'll all get
21	an update in a few minutes. All right. So and it
22	all right. Any suggestions on Long Beach that are
23	localized changes?
24	COMMISSIONER YEE: Yeah.
25	CHAIR TOLEDO: Commissioner Yee? Commissioner

1 Sadhwani?

2COMMISSIONER YEE: Yeah. For a localized change, I3want to try bringing Wilmington down to Coastal San Pedro4into AD South L.A., and then swapping that for as much of5North Long Beach as it takes to balance out.6MS. CLARK: One moment, please.7CHAIR TOLEDO: In the meantime, let's hear from8Commissioner Sadhwani.9COMMISSIONER SADHWANI: Mine was similar. I was10going to say I know that there's been conflicting11conflicted testimony about North Long actually, it's12not that conflicted, right? Even the City of Long Beach13has said that it's reasonable to split North Long Beach.14And I believe the boundary that they've consistently said15is Del Amo Boulevard. So to me, if we went as North as16Del Amo, could we pick up whatever else we needed by17dipping into Orange County?18CHAIR TOLEDO: How about let's explore that next.19COMMISSIONER SADHWANI: Of course. Yes, absolutely.20It's actually just - it's not terribly different from21Commissioner Yee. I think I want to be sensitive,22though, because I know that there are considerations that23have been raised by historic African-American	-	Sadiiwaiir.
 4 into AD South L.A., and then swapping that for as much of 5 North Long Beach as it takes to balance out. 6 MS. CLARK: One moment, please. 7 CHAIR TOLEDO: In the meantime, let's hear from 8 Commissioner Sadhwani. 9 COMMISSIONER SADHWANI: Mine was similar. I was 10 going to say I know that there's been conflicting 11 conflicted testimony about North Long actually, it's 12 not that conflicted, right? Even the City of Long Beach 13 has said that it's reasonable to split North Long Beach. 14 And I believe the boundary that they've consistently said 15 is Del Amo Boulevard. So to me, if we went as North as 16 Del Amo, could we pick up whatever else we needed by 17 dipping into Orange County? 18 CHAIR TOLEDO: How about let's explore that next. 19 COMMISSIONER SADHWANI: Of course. Yes, absolutely. 20 It's actually just - it's not terribly different from 21 Commissioner Yee. I think I want to be sensitive, 22 though, because I know that there are considerations that 23 have been raised by historic African-American 	2	COMMISSIONER YEE: Yeah. For a localized change, I
5 North Long Beach as it takes to balance out. 6 MS. CLARK: One moment, please. 7 CHAIR TOLEDO: In the meantime, let's hear from 8 Commissioner Sadhwani. 9 COMMISSIONER SADHWANI: Mine was similar. I was 10 going to say I know that there's been conflicting 11 conflicted testimony about North Long actually, it's 12 not that conflicted, right? Even the City of Long Beach 13 has said that it's reasonable to split North Long Beach. 14 And I believe the boundary that they've consistently said 15 is Del Amo Boulevard. So to me, if we went as North as 16 Del Amo, could we pick up whatever else we needed by 17 dipping into Orange County? 18 CHAIR TOLEDO: How about let's explore that next. 19 COMMISSIONER SADHWANI: Of course. Yes, absolutely. 20 It's actually just - it's not terribly different from 21 Commissioner Yee. I think I want to be sensitive, 22 though, because I know that there are considerations that 23 have been raised by historic African-American	3	want to try bringing Wilmington down to Coastal San Pedro
 MS. CLARK: One moment, please. CHAIR TOLEDO: In the meantime, let's hear from Commissioner Sadhwani. COMMISSIONER SADHWANI: Mine was similar. I was going to say I know that there's been conflicting conflicted testimony about North Long actually, it's not that conflicted, right? Even the City of Long Beach has said that it's reasonable to split North Long Beach. And I believe the boundary that they've consistently said is Del Amo Boulevard. So to me, if we went as North as Del Amo, could we pick up whatever else we needed by dipping into Orange County? CHAIR TOLEDO: How about let's explore that next. COMMISSIONER SADHWANI: Of course. Yes, absolutely. It's actually just - it's not terribly different from Commissioner Yee. I think I want to be sensitive, though, because I know that there are considerations that have been raised by historic African-American 	4	into AD South L.A., and then swapping that for as much of
 CHAIR TOLEDO: In the meantime, let's hear from Commissioner Sadhwani. COMMISSIONER SADHWANI: Mine was similar. I was going to say I know that there's been conflicting conflicted testimony about North Long actually, it's not that conflicted, right? Even the City of Long Beach has said that it's reasonable to split North Long Beach. And I believe the boundary that they've consistently said is Del Amo Boulevard. So to me, if we went as North as Del Amo, could we pick up whatever else we needed by dipping into Orange County? CHAIR TOLEDO: How about let's explore that next. COMMISSIONER SADHWANI: Of course. Yes, absolutely. It's actually just - it's not terribly different from Commissioner Yee. I think I want to be sensitive, though, because I know that there are considerations that have been raised by historic African-American 	5	North Long Beach as it takes to balance out.
8 Commissioner Sadhwani. 9 COMMISSIONER SADHWANI: Mine was similar. I was 10 going to say I know that there's been conflicting 11 conflicted testimony about North Long actually, it's 12 not that conflicted, right? Even the City of Long Beach 13 has said that it's reasonable to split North Long Beach. 14 And I believe the boundary that they've consistently said 15 is Del Amo Boulevard. So to me, if we went as North as 16 Del Amo, could we pick up whatever else we needed by 17 dipping into Orange County? 18 CHAIR TOLEDO: How about let's explore that next. 19 COMMISSIONER SADHWANI: Of course. Yes, absolutely. 20 It's actually just - it's not terribly different from 21 Commissioner Yee. I think I want to be sensitive, 22 though, because I know that there are considerations that 23 have been raised by historic African-American	6	MS. CLARK: One moment, please.
9COMMISSIONER SADHWANI: Mine was similar. I was10going to say I know that there's been conflicting11conflicted testimony about North Long actually, it's12not that conflicted, right? Even the City of Long Beach13has said that it's reasonable to split North Long Beach.14And I believe the boundary that they've consistently said15is Del Amo Boulevard. So to me, if we went as North as16Del Amo, could we pick up whatever else we needed by17dipping into Orange County?18CHAIR TOLEDO: How about let's explore that next.19COMMISSIONER SADHWANI: Of course. Yes, absolutely.20It's actually just - it's not terribly different from21Commissioner Yee. I think I want to be sensitive,22though, because I know that there are considerations that23have been raised by historic African-American	7	CHAIR TOLEDO: In the meantime, let's hear from
<pre>10 going to say I know that there's been conflicting 11 conflicted testimony about North Long actually, it's 12 not that conflicted, right? Even the City of Long Beach 13 has said that it's reasonable to split North Long Beach. 14 And I believe the boundary that they've consistently said 15 is Del Amo Boulevard. So to me, if we went as North as 16 Del Amo, could we pick up whatever else we needed by 17 dipping into Orange County? 18 CHAIR TOLEDO: How about let's explore that next. 19 COMMISSIONER SADHWANI: Of course. Yes, absolutely. 20 It's actually just - it's not terribly different from 21 Commissioner Yee. I think I want to be sensitive, 22 though, because I know that there are considerations that 23 have been raised by historic African-American</pre>	8	Commissioner Sadhwani.
<pre>11 conflicted testimony about North Long actually, it's 12 not that conflicted, right? Even the City of Long Beach 13 has said that it's reasonable to split North Long Beach. 14 And I believe the boundary that they've consistently said 15 is Del Amo Boulevard. So to me, if we went as North as 16 Del Amo, could we pick up whatever else we needed by 17 dipping into Orange County? 18 CHAIR TOLEDO: How about let's explore that next. 19 COMMISSIONER SADHWANI: Of course. Yes, absolutely. 20 It's actually just - it's not terribly different from 21 Commissioner Yee. I think I want to be sensitive, 22 though, because I know that there are considerations that 23 have been raised by historic African-American</pre>	9	COMMISSIONER SADHWANI: Mine was similar. I was
not that conflicted, right? Even the City of Long Beach has said that it's reasonable to split North Long Beach. And I believe the boundary that they've consistently said is Del Amo Boulevard. So to me, if we went as North as Del Amo, could we pick up whatever else we needed by dipping into Orange County? R CHAIR TOLEDO: How about let's explore that next. COMMISSIONER SADHWANI: Of course. Yes, absolutely. It's actually just - it's not terribly different from Commissioner Yee. I think I want to be sensitive, though, because I know that there are considerations that have been raised by historic African-American	10	going to say I know that there's been conflicting
has said that it's reasonable to split North Long Beach. And I believe the boundary that they've consistently said is Del Amo Boulevard. So to me, if we went as North as Del Amo, could we pick up whatever else we needed by dipping into Orange County? CHAIR TOLEDO: How about let's explore that next. COMMISSIONER SADHWANI: Of course. Yes, absolutely. It's actually just - it's not terribly different from Commissioner Yee. I think I want to be sensitive, though, because I know that there are considerations that have been raised by historic African-American	11	conflicted testimony about North Long actually, it's
And I believe the boundary that they've consistently said is Del Amo Boulevard. So to me, if we went as North as Del Amo, could we pick up whatever else we needed by dipping into Orange County? CHAIR TOLEDO: How about let's explore that next. COMMISSIONER SADHWANI: Of course. Yes, absolutely. It's actually just - it's not terribly different from Commissioner Yee. I think I want to be sensitive, though, because I know that there are considerations that have been raised by historic African-American	12	not that conflicted, right? Even the City of Long Beach
15 is Del Amo Boulevard. So to me, if we went as North as Del Amo, could we pick up whatever else we needed by dipping into Orange County? 18 CHAIR TOLEDO: How about let's explore that next. 19 COMMISSIONER SADHWANI: Of course. Yes, absolutely. 20 It's actually just - it's not terribly different from 21 Commissioner Yee. I think I want to be sensitive, 22 though, because I know that there are considerations that 23 have been raised by historic African-American	13	has said that it's reasonable to split North Long Beach.
 Del Amo, could we pick up whatever else we needed by dipping into Orange County? CHAIR TOLEDO: How about let's explore that next. COMMISSIONER SADHWANI: Of course. Yes, absolutely. It's actually just - it's not terribly different from Commissioner Yee. I think I want to be sensitive, though, because I know that there are considerations that have been raised by historic African-American 	14	And I believe the boundary that they've consistently said
<pre>17 dipping into Orange County? 18 CHAIR TOLEDO: How about let's explore that next. 19 COMMISSIONER SADHWANI: Of course. Yes, absolutely. 20 It's actually just - it's not terribly different from 21 Commissioner Yee. I think I want to be sensitive, 22 though, because I know that there are considerations that 23 have been raised by historic African-American</pre>	15	is Del Amo Boulevard. So to me, if we went as North as
18 CHAIR TOLEDO: How about let's explore that next. 19 COMMISSIONER SADHWANI: Of course. Yes, absolutely. 20 It's actually just - it's not terribly different from 21 Commissioner Yee. I think I want to be sensitive, 22 though, because I know that there are considerations that 23 have been raised by historic African-American	16	Del Amo, could we pick up whatever else we needed by
19 COMMISSIONER SADHWANI: Of course. Yes, absolutely. 20 It's actually just - it's not terribly different from 21 Commissioner Yee. I think I want to be sensitive, 22 though, because I know that there are considerations that 23 have been raised by historic African-American	17	dipping into Orange County?
20 It's actually just - it's not terribly different from 21 Commissioner Yee. I think I want to be sensitive, 22 though, because I know that there are considerations that 23 have been raised by historic African-American	18	CHAIR TOLEDO: How about let's explore that next.
21 Commissioner Yee. I think I want to be sensitive, 22 though, because I know that there are considerations that 23 have been raised by historic African-American	19	COMMISSIONER SADHWANI: Of course. Yes, absolutely.
22 though, because I know that there are considerations that 23 have been raised by historic African-American	20	It's actually just - it's not terribly different from
23 have been raised by historic African-American	21	Commissioner Yee. I think I want to be sensitive,
	22	though, because I know that there are considerations that
24 communities and I want to I definitely want to see	23	have been raised by historic African-American
24 Communities, and I want to I definitely want to see	24	communities, and I want to I definitely want to see
25 what the possibilities are to respect both of those	25	what the possibilities are to respect both of those

1	communities of interest, if possible.
2	CHAIR TOLEDO: Thank you, Commissioner Sadhwani.
3	MS. CLARK: So I'm just going to make this switch,
4	so that we can see the impacts on the districts. Both of
5	them would be within plus or minus five percent
6	deviation.
7	For AD South L.A., the percent deviation would be
8	negative .4 percent, the Latino CVAP would be 47.54
9	percent, the Black CVP would be 26.19 percent, Asian CVAP
10	would be 10.7 percent, and white CVAP would be 13.26
11	percent.
12	For the Long Beach District, the percent deviation
13	would be negative 1.6 percent, Latino CVAP I'm sorry.
14	I'm going to slow down for the for the interpreters.
15	Sorry about that. For the Long Beach District, the
16	percent deviation would be negative 1.6 percent, Latino
17	CVAP 31.65 percent, Asian CVAP 4 I'm sorry Black
18	CVAP 14.69 percent, Asian CVAP 14.29 percent, white CVAP
19	36.85 percent.
20	CHAIR TOLEDO: Thank you so much. Let's hear from
21	the floor. It does look, to me, that we are,
22	potentially, fulfilling some essential worker communities
23	and working class and low income communities in this
24	area. But let's hear from the floor. I just want to see
25	if there's consensus on this, in terms of moving forward.



	230
1	So if you're interested in moving forward with this,
2	please I'm just looking for consensus. And I'm not
3	seeing consensus.
4	MS. CLARK: Chair Toledo, should I revert these
5	changes?
6	CHAIR TOLEDO: Yeah, let's revert these changes.
7	And let's go to Commissioner Sadhwani's proposal.
8	Commissioner Sadhwani has her hand up, actually, so let's
9	hear from Sadhwani, and then from Yee, and then from
10	Akutagawa.
11	COMMISSIONER SADHWANI: Yeah, before we before we
12	revert them, I think what I've been wanting to try for
13	quite some time is, you know, maintaining a portion of
14	North Long Beach with the 80 STHLA, but then looking at
15	how much population we would have to pick up, whether
16	that's portions of portions coming out of NOC, which
17	is already underpopulated, or you know, Seal Beach
18	something in Orange County, potentially.
19	The 80 Gateway, I know Lakewood 80 Gateway,
20	currently, is slightly overpopulated. I'm trying to see
21	how much population it is that we would actually need to
22	account for. Lakewood previously had been split and
23	paired with Long Beach and was not in that VRA district,
24	so I think that there's I'm curious if there's
25	opportunities that can be explored, if we put a portion



of North Long Beach back in with the 80 STHLA. 1 2 MS. CLARK: Commissioner Sadhwani, just to clarify, 3 would Wilmington and San Pedro be with AD -- the South --4 this Compton and Crescent district? 5 COMMISSIONER SADHWANI: Well, we're currently somewhat underpopulated. So what I'd like to see is, 6 7 yes, keep them together, and how much of North Long Beach 8 can we be putting in. 9 MS. CLARK: Okay. 10 COMMISSIONER SADHWANI: Does that make sense? 11 MS. CLARK: So start from here and then add areas in 12 North Long Beach to AD South L.A.? 13 COMMISSIONER SADHWANI: Yes. And I'm curious about 14 what impact that has on the ADSTHLA. 15 MS. CLARK: One moment, please. So for example, 16 just this --17 CHAIR TOLEDO: Okay. It looks like we're having some technical difficulties. And we're almost at our 18 19 break -- our 8 o'clock break. So let's see if we get her 20 back in a second. While we're waiting for her, how about 21 we check in with Commissioner Yee and Akutagawa. 22 COMMISSIONER YEE: Thank you, Chair. Yeah, I had the same idea as Commissioner Sadhwani. And so 23 24 obviously, all of North Long Beach is too many folks, so 25 maybe, starting on the West side -- the West of the 710



1 first. 2 CHAIR TOLEDO: Thank you, Commissioner Yee. Great 3 minds think alike. All right. So let's -- Jaime, you're 4 back. 5 MS. CLARK: Yes, I hope so. Can you hear me? 6 CHAIR TOLEDO: I hope so too. We can hear you. 7 MS. CLARK: Okay. Thank you. So I think I heard to 8 add areas West of the 710 to the South L.A. District. 9 COMMISSIONER YEE: Yes, please. 10 MS. CLARK: So this highlighted area is West of the 11 710, and this would be 1.93 percent deviation for AD 12 South L.A., and for the Long Beach base district, 13 negative 3.93 percent. I'm just going to pull this down. 14 The Latino CVAP for South L.A. would be 57.76 percent, 15 the Black CVAP for South L.A. would be 26.21 percent, the 16 Asian CVAP for South L.A. would be 10.6 percent, and the 17 white CVAP would be 13.09 percent. 18 For Long Beach, the deviation would be negative 3.93 19 percent, the Latino CVAP would be 31.13 percent, the 20 Black CVAP would be 14.44 percent, the Asian CVAP would 21 be 14.45 percent, the white CVAP would be 37.47 percent. 22 CHAIR TOLEDO: Thank you for the exploration. 23 Thoughts from the floor? Commissioner Andersen, and then 24 Commissioner Turner. 25 VICE CHAIR ANDERSEN: I like the exploration. I'd

www.escribers.net | 800-257-0885

cribers

1go a little bit more. We still have a percent there. We2could, maybe, add a bit to it from the Gateway area.3CHAIR TOLEDO: Thank you, Commissioner Andersen.4Commissioner Turner?5COMMISSIONER TURNER: Yeah. I'm looking at I6appreciate what we're trying to do. I just think that it7further splits some of our other historic districts and8lessens their opportunity to elect candidates of choice.9CHAIR TOLEDO: Thank you, Commissioner Turner. Any10further exploration in this area? Suggestions? We're11about to go to break. So maybe Commissioner Sadhwani,12did we want to go to try the other options in this13area?14COMMISSIONER SADHWANI: I'm happy to, if there is15willingness, or interest from others.16CHAIR TOLEDO: I think Commissioner Sinay had some17interest in exploring opportunities in linking the two18actually, separating out the two ports. I believe it's19San Pedro and Long Beach. Commissioner Yee?20COMMISSIONER YEE: Sure. There are other options.21I was just going to ask, that area on the East side of22Compton those two little pink areas just curious23what those are?24MS. CLARK: That is a census-designated place called		
 CHAIR TOLEDO: Thank you, Commissioner Andersen. Commissioner Turner? COMMISSIONER TURNER: Yeah. I'm looking at I appreciate what we're trying to do. I just think that it further splits some of our other historic districts and lessens their opportunity to elect candidates of choice. CHAIR TOLEDO: Thank you, Commissioner Turner. Any further exploration in this area? Suggestions? We're about to go to break. So maybe Commissioner Sadhwani, did we want to go to try the other options in this area? COMMISSIONER SADHWANI: I'm happy to, if there is willingness, or interest from others. CHAIR TOLEDO: I think Commissioner Sinay had some interest in exploring opportunities in linking the two actually, separating out the two ports. I believe it's San Pedro and Long Beach. Commissioner Yee? COMMISSIONER YEE: Sure. There are other options. I was just going to ask, that area on the East side of Compton those two little pink areas just curious what those are? MS. CLARK: That is a census-designated place called 	1	go a little bit more. We still have a percent there. We
4Commissioner Turner?5COMMISSIONER TURNER: Yeah. I'm looking at I6appreciate what we're trying to do. I just think that it7further splits some of our other historic districts and8lessens their opportunity to elect candidates of choice.9CHAIR TOLEDO: Thank you, Commissioner Turner. Any10further exploration in this area? Suggestions? We're11about to go to break. So maybe Commissioner Sadhwani,12did we want to go to try the other options in this13area?14COMMISSIONER SADHWANI: I'm happy to, if there is15willingness, or interest from others.16CHAIR TOLEDO: I think Commissioner Sinay had some17interest in exploring opportunities in linking the two18actually, separating out the two ports. I believe it's19San Pedro and Long Beach. Commissioner Yee?20COMMISSIONER YEE: Sure. There are other options.21I was just going to ask, that area on the East side of22Compton those two little pink areas just curious23what those are?24MS. CLARK: That is a census-designated place called	2	could, maybe, add a bit to it from the Gateway area.
5COMMISSIONER TURNER: Yeah. I'm looking at I6appreciate what we're trying to do. I just think that it7further splits some of our other historic districts and8lessens their opportunity to elect candidates of choice.9CHAIR TOLEDO: Thank you, Commissioner Turner. Any10further exploration in this area? Suggestions? We're11about to go to break. So maybe Commissioner Sadhwani,12did we want to go to try the other options in this13area?14COMMISSIONER SADHWANI: I'm happy to, if there is15willingness, or interest from others.16CHAIR TOLEDO: I think Commissioner Sinay had some17interest in exploring opportunities in linking the two18actually, separating out the two ports. I believe it's19San Pedro and Long Beach. Commissioner Yee?20COMMISSIONER YEE: Sure. There are other options.21I was just going to ask, that area on the East side of22Compton those two little pink areas just curious23what those are?24MS. CLARK: That is a census-designated place called	3	CHAIR TOLEDO: Thank you, Commissioner Andersen.
 appreciate what we're trying to do. I just think that it further splits some of our other historic districts and lessens their opportunity to elect candidates of choice. CHAIR TOLEDO: Thank you, Commissioner Turner. Any further exploration in this area? Suggestions? We're about to go to break. So maybe Commissioner Sadhwani, did we want to go to try the other options in this area? COMMISSIONER SADHWANI: I'm happy to, if there is willingness, or interest from others. CHAIR TOLEDO: I think Commissioner Sinay had some interest in exploring opportunities in linking the two actually, separating out the two ports. I believe it's San Fedro and Long Beach. Commissioner Yee? COMMISSIONER YEE: Sure. There are other options. I was just going to ask, that area on the East side of Compton those two little pink areas just curious what those are? MS. CLARK: That is a census-designated place called 	4	Commissioner Turner?
 further splits some of our other historic districts and lessens their opportunity to elect candidates of choice. CHAIR TOLEDO: Thank you, Commissioner Turner. Any further exploration in this area? Suggestions? We're about to go to break. So maybe Commissioner Sadhwani, did we want to go to try the other options in this area? COMMISSIONER SADHWANI: I'm happy to, if there is willingness, or interest from others. CHAIR TOLEDO: I think Commissioner Sinay had some interest in exploring opportunities in linking the two actually, separating out the two ports. I believe it's San Pedro and Long Beach. Commissioner Yee? COMMISSIONER YEE: Sure. There are other options. I was just going to ask, that area on the East side of Compton those two little pink areas just curious what those are? MS. CLARK: That is a census-designated place called 	5	COMMISSIONER TURNER: Yeah. I'm looking at I
 lessens their opportunity to elect candidates of choice. CHAIR TOLEDO: Thank you, Commissioner Turner. Any further exploration in this area? Suggestions? We're about to go to break. So maybe Commissioner Sadhwani, did we want to go to try the other options in this area? COMMISSIONER SADHWANI: I'm happy to, if there is willingness, or interest from others. CHAIR TOLEDO: I think Commissioner Sinay had some interest in exploring opportunities in linking the two actually, separating out the two ports. I believe it's San Pedro and Long Beach. Commissioner Yee? COMMISSIONER YEE: Sure. There are other options. I was just going to ask, that area on the East side of Compton those two little pink areas just curious what those are? MS. CLARK: That is a census-designated place called 	6	appreciate what we're trying to do. I just think that it
 9 CHAIR TOLEDO: Thank you, Commissioner Turner. Any 10 further exploration in this area? Suggestions? We're 11 about to go to break. So maybe Commissioner Sadhwani, 12 did we want to go to try the other options in this 13 area? 14 COMMISSIONER SADHWANI: I'm happy to, if there is willingness, or interest from others. 16 CHAIR TOLEDO: I think Commissioner Sinay had some 17 interest in exploring opportunities in linking the two 18 actually, separating out the two ports. I believe it's 19 San Pedro and Long Beach. Commissioner Yee? 20 COMMISSIONER YEE: Sure. There are other options. 21 I was just going to ask, that area on the East side of 22 Compton those two little pink areas just curious what those are? 24 MS. CLARK: That is a census-designated place called 	7	further splits some of our other historic districts and
<pre>10 further exploration in this area? Suggestions? We're 11 about to go to break. So maybe Commissioner Sadhwani, 12 did we want to go to try the other options in this 13 area? 14 COMMISSIONER SADHWANI: I'm happy to, if there is 15 willingness, or interest from others. 16 CHAIR TOLEDO: I think Commissioner Sinay had some 17 interest in exploring opportunities in linking the two 18 actually, separating out the two ports. I believe it's 19 San Pedro and Long Beach. Commissioner Yee? 20 COMMISSIONER YEE: Sure. There are other options. 21 I was just going to ask, that area on the East side of 22 Compton those two little pink areas just curious 23 what those are? 24 MS. CLARK: That is a census-designated place called</pre>	8	lessens their opportunity to elect candidates of choice.
11 about to go to break. So maybe Commissioner Sadhwani, 12 did we want to go to try the other options in this area? 14 COMMISSIONER SADHWANI: I'm happy to, if there is willingness, or interest from others. 15 willingness, or interest from others. 16 CHAIR TOLEDO: I think Commissioner Sinay had some 17 interest in exploring opportunities in linking the two 18 actually, separating out the two ports. I believe it's 19 San Pedro and Long Beach. Commissioner Yee? 20 COMMISSIONER YEE: Sure. There are other options. 21 I was just going to ask, that area on the East side of 22 Compton those two little pink areas just curious 23 what those are? 24 MS. CLARK: That is a census-designated place called	9	CHAIR TOLEDO: Thank you, Commissioner Turner. Any
did we want to go to try the other options in this area? COMMISSIONER SADHWANI: I'm happy to, if there is willingness, or interest from others. CHAIR TOLEDO: I think Commissioner Sinay had some interest in exploring opportunities in linking the two actually, separating out the two ports. I believe it's San Pedro and Long Beach. Commissioner Yee? COMMISSIONER YEE: Sure. There are other options. I was just going to ask, that area on the East side of Compton those two little pink areas just curious what those are? MS. CLARK: That is a census-designated place called	10	further exploration in this area? Suggestions? We're
13 area? 14 COMMISSIONER SADHWANI: I'm happy to, if there is 15 willingness, or interest from others. 16 CHAIR TOLEDO: I think Commissioner Sinay had some 17 interest in exploring opportunities in linking the two 18 actually, separating out the two ports. I believe it's 19 San Pedro and Long Beach. Commissioner Yee? 20 COMMISSIONER YEE: Sure. There are other options. 21 I was just going to ask, that area on the East side of 22 Compton those two little pink areas just curious 23 what those are? 24 MS. CLARK: That is a census-designated place called	11	about to go to break. So maybe Commissioner Sadhwani,
 14 COMMISSIONER SADHWANI: I'm happy to, if there is 15 willingness, or interest from others. 16 CHAIR TOLEDO: I think Commissioner Sinay had some 17 interest in exploring opportunities in linking the two 18 actually, separating out the two ports. I believe it's 19 San Pedro and Long Beach. Commissioner Yee? 20 COMMISSIONER YEE: Sure. There are other options. 21 I was just going to ask, that area on the East side of 22 Compton those two little pink areas just curious 23 what those are? 24 MS. CLARK: That is a census-designated place called 	12	did we want to go to try the other options in this
15 willingness, or interest from others. 16 CHAIR TOLEDO: I think Commissioner Sinay had some 17 interest in exploring opportunities in linking the two 18 actually, separating out the two ports. I believe it's 19 San Pedro and Long Beach. Commissioner Yee? 20 COMMISSIONER YEE: Sure. There are other options. 21 I was just going to ask, that area on the East side of 22 Compton those two little pink areas just curious 23 what those are? 24 MS. CLARK: That is a census-designated place called	13	area?
 16 CHAIR TOLEDO: I think Commissioner Sinay had some 17 interest in exploring opportunities in linking the two 18 actually, separating out the two ports. I believe it's 19 San Pedro and Long Beach. Commissioner Yee? 20 COMMISSIONER YEE: Sure. There are other options. 21 I was just going to ask, that area on the East side of 22 Compton those two little pink areas just curious 23 what those are? 24 MS. CLARK: That is a census-designated place called 	14	COMMISSIONER SADHWANI: I'm happy to, if there is
 interest in exploring opportunities in linking the two actually, separating out the two ports. I believe it's San Pedro and Long Beach. Commissioner Yee? COMMISSIONER YEE: Sure. There are other options. I was just going to ask, that area on the East side of Compton those two little pink areas just curious what those are? MS. CLARK: That is a census-designated place called 	15	willingness, or interest from others.
18 actually, separating out the two ports. I believe it's 19 San Pedro and Long Beach. Commissioner Yee? 20 COMMISSIONER YEE: Sure. There are other options. 21 I was just going to ask, that area on the East side of 22 Compton those two little pink areas just curious 23 what those are? 24 MS. CLARK: That is a census-designated place called	16	CHAIR TOLEDO: I think Commissioner Sinay had some
19 San Pedro and Long Beach. Commissioner Yee? 20 COMMISSIONER YEE: Sure. There are other options. 21 I was just going to ask, that area on the East side of 22 Compton those two little pink areas just curious 23 what those are? 24 MS. CLARK: That is a census-designated place called	17	interest in exploring opportunities in linking the two
20 COMMISSIONER YEE: Sure. There are other options. 21 I was just going to ask, that area on the East side of 22 Compton those two little pink areas just curious 23 what those are? 24 MS. CLARK: That is a census-designated place called	18	actually, separating out the two ports. I believe it's
I was just going to ask, that area on the East side of Compton those two little pink areas just curious what those are? MS. CLARK: That is a census-designated place called	19	San Pedro and Long Beach. Commissioner Yee?
22 Compton those two little pink areas just curious 23 what those are? 24 MS. CLARK: That is a census-designated place called	20	COMMISSIONER YEE: Sure. There are other options.
<pre>23 what those are? 24 MS. CLARK: That is a census-designated place called</pre>	21	I was just going to ask, that area on the East side of
24 MS. CLARK: That is a census-designated place called	22	Compton those two little pink areas just curious
	23	what those are?
25 Reat Develo Devinence - Architle to	24	MS. CLARK: That is a census-designated place called
25 Last kancho Dominguez. And it's two areas that are	25	East Rancho Dominguez. And it's two areas that are

	242
1	oops there we go. It's they're noncontiguous, but
2	they're both part of East Rancho Dominguez.
3	COMMISSIONER YEE: I see. Okay. I'd love to see
4	Commissioner Sadhwani's ideas.
5	CHAIR TOLEDO: Okay. So Commissioner Sadhwani or
6	Commissioner Sinay, you both raised the issue of
7	potential of separating the two ports in this area.
8	Any other thoughts on how to do that?
9	COMMISSIONER SADHWANI: Happy to.
10	CHAIR TOLEDO: Or other
11	COMMISSIONER SADHWANI: I don't know.
12	CHAIR TOLEDO: or other exploration in this area.
13	It doesn't have to be that. But I know that was that
14	one was raised. How about we're going to take our
15	break at 8 o'clock, so let's take it now. And
16	Commissioner Sadhwani, if you could you're exploring
17	the possibility of separating these two ports. If you
18	would work with Jaime, over the break, and see if there's
19	any suggestions, any visualizations you'd like to show
20	us, and then, of course, that will be brought back to the
21	public once we come back from break, just for efficiency
22	purposes. All right. Thank you. So we're on break.
23	(Whereupon, a recess was held from 6:13 p.m.
24	until 6:30 p.m.)
25	CHAIR TOLEDO: Welcome back to the California

1	Citizens Redistricting Commission. We're coming back
2	from break. And we will be going back to the Coachella
3	Valley before we go back to Los Angeles, just for
4	efficiency sake.
5	We have Commissioner Kennedy and Sivan with us.
6	Sivan is our map our line drawer, and Commissioner
7	Kennedy was working on trying to unify La Quinta with
8	Palm Springs and other resort cities. And I hear they
9	have some good news. So let's go through what they have
10	been hear what the what they
11	COMMISSIONER KENNEDY: Explored.
12	CHAIR TOLEDO: explored, and also where we're at,
13	at this point. Thank you.
14	COMMISSIONER KENNEDY: Thank you, Chair. And I
15	wanted to explore a number of things. First of all, as
16	the Chair said, was putting La Quinta back with the bulk
17	of the Coachella Valley. I also wanted to look at
18	bringing Idyllwild, Pine Cove, and Mountain Center into
19	MBCV.
20	We learned, probably late last year, that Idyllwild
21	was one of those locations where if you're looking at a
22	flat map, you know, it could go any number of ways. But
23	if you look at a relief map, you very quickly understand
24	that there are only a couple of ways to get there, one of
25	which is through Beaumont. The other of which is the

1 long way, through Palm Desert. But in either case, it 2 made more sense to bring Idyllwild into MBCV. So we were 3 able to do that. 4 We were not able to put Sage, and some of that area, 5 with the neighboring district to the West, nor were we 6 able to get Anza, and some of those areas, in with the 7 SESDC district to the South, so they remain as they were. 8 We did move Sky Valley from MBCV into SECA. 9 Then moving North from there, we ended up moving 10 Twentynine Palms, the marine base, and Homestead Valley 11 from MBCV into VDHD. We ended up moving Pinon Hills, 12 Fallon, a sliver of Hesperia that is there -- kind of, 13 almost a discontiguous portion of Hesperia -- well, not 14 so discontiguous. But anyway, that portion of Hesperia 15 that divides Oak Hills, we ended up putting that in with 16 Wrightwood and Lytle Creek in the 210 -- so-called 210 17 District. And so we ended up -- we did not touch 18 Antelope. We did not touch Santa Clarita Valley. And we 19 ended up with the 210 District at a 2.23 deviation, DVHD 20 at 4.99 --21 CHAIR TOLEDO: Wow. 22 COMMISSIONER KENNEDY: -- MBCV at 4.98 --23 CHAIR TOLEDO: My gosh. 24 COMMISSIONER KENNEDY: Yeah, it's by a whisker. 25 By a whisker. CHAIR TOLEDO:



	245
1	
1	COMMISSIONER KENNEDY: And SECA at let's see,
2	SECA SECA at negative 4.89, maintaining
3	CHAIR TOLEDO: Very good.
4	COMMISSIONER KENNEDY: 59 percent LCVAP. So it
5	was it was an interesting exploration. As I said, I
6	was not able to accomplish everything that I would've
7	hoped to, but I think, by and large, we improved the map
8	on balance.
9	CHAIR TOLEDO: It does sound like it. Sivan, let's
10	compare the CVAPs for the VRA areas as that is our
11	fiduciary duty and responsibility. So like, for the
12	SECA, that did not change. I think it actually went up.
13	It's now at 59.28; is that correct?
14	MS. TRATT: One moment while I turn the yep, it
15	did go up. It was at 56 percent before.
16	CHAIR TOLEDO: Great. All right. And then next VRA
17	area.
18	MS. TRATT: Oh, did you want to revisit the
19	the
20	COMMISSIONER KENNEDY: No, I think
21	CHAIR TOLEDO: No, just the ones that were impacted
22	by these changes, just to make sure that they
23	MS. TRATT: Oh, there were no other VRA areas that
24	were impacted.
25	CHAIR TOLEDO: Oh, perfect. If that's the case,


1	then no other VRA district was impacted. All the
2	deviations are in compliance. There are I don't
3	believe I see any bottlenecks or any compactness
4	issues, rather. Can you pull up?
5	MS. TRATT: Zoom in, or zoom out? Sorry.
6	CHAIR TOLEDO: Zoom out.
7	MS. TRATT: Okay.
8	CHAIR TOLEDO: Just so we can see over
9	(indiscernible). I don't see anything of concern. Okay.
10	We have Commissioner Andersen and Fernandez.
11	VICE CHAIR ANDERSEN: Well, first of all
12	CHAIR TOLEDO: And we
13	VICE CHAIR ANDERSEN: I want to say
14	CHAIR TOLEDO: were able to contain it. Wow.
15	That is impressive. All right, Commissioner Andersen and
16	Commissioner Fernandez. I'm just I'm still in shock
17	that we were able to do all of those things.
18	Commissioner Andersen?
19	VICE CHAIR ANDERSEN: Yes. No, I want to say, wow.
20	I knew it was going to be tight. I did not realize it
21	was going to be that tight. So it's amazing that you
22	were able to do these things, except the Victor Valley
23	area, which, you know, they're not happy with how the
24	maps, kind of, look.
25	Now, Pinon Hills, you know, that's an area those

1	are now all (indiscernible). Now, they are with
2	Wrightwood and Lynn Lytle Creek, but now, they're with
3	L.A. I mean, L.A., L.A. So I'm concerned about that.
4	You know, there wasn't any other, you know, messing
5	with I'm sure you looked at many, many things, but
6	that one, I really wish we could do something else.
7	CHAIR TOLEDO: Thank you, Commissioner
8	VICE CHAIR ANDERSEN: And these people
9	CHAIR TOLEDO: Andersen. Commissioner Kennedy?
10	COMMISSIONER KENNEDY: Thank you, Chair. I
11	certainly would like that as well. But I would remind us
12	all that that district does currently include a
13	significant portion of Upland, and a portion of Rancho
14	Cucamonga, so it's not entirely orphaned from San
15	Bernadino County. I don't know what the population
16	balance is between the two counties, but it is not just
17	those Victor Valley communities and the Mountain
18	communities. It is San Bernadino County communities on
19	the Southern border of this district as well. Thank you.
20	CHAIR TOLEDO: Thank you, Commissioner Kennedy. Any
21	other questions, or any other parts of the maps that we
22	want to look at before we take a see if there's
23	general consensus on these changes?
24	It doesn't look like it, so I'm going to ask to see
25	if we can all you know, the standard I'm using right

ecribers

1	now is, can we all live with this? And just looking
2	around Commissioner Sinay?
3	COMMISSIONER SINAY: I understand why the SECA
4	District went all the way up to Needles, but it does
5	create a district that is huge. And we have heard from
6	the community that they would rather it take, you know,
7	more of the Coachella Valley than go up that up to
8	Needles. And I just I wanted to bring it up, because
9	this is a VRA district and they do you know, and these
10	communities are asking to be kept together in a VRA
11	district, nearby each other. And so I wanted you
12	know, just revisit this one more time for those who have
13	asked us to.
14	CHAIR TOLEDO: Commissioner Sinay, can you speak to
15	the what specific communities want to be protected
16	under the VRA district?
17	COMMISSIONER SINAY: Yeah. I
18	CHAIR TOLEDO: Are they currently not
19	COMMISSIONER SINAY: No, they're not
20	CHAIR TOLEDO: in a VRA District?
21	COMMISSIONER SINAY: in it
22	CHAIR TOLEDO: Okay.
23	COMMISSIONER SINAY: currently.
24	CHAIR TOLEDO: Can you repeat their names, so we can
25	ask counsel

1	COMMISSIONER SINAY: Yeah, if we
2	CHAIR TOLEDO: about it?
3	COMMISSIONER SINAY: can zoom in, kind of, by the
4	Indio Hills? You know, it's Desert Hot Springs and
5	Cathedral want to be part of the VRA district. I don't
6	know the demographic, but I know you know, so I
7	just I want us to be clear. You know, we're creating
8	this really noncontiguous you know, not compact
9	it's all contiguous. Sorry. But does it make sense,
10	considering that other communities nearby the Latino
11	communities are asking to be part of the VRA?
12	CHAIR TOLEDO: Thank you, Commissioner Sinay. And
13	one of the reasons it's not so compact is because it's
14	rural. And as we know, especially as we worked in the
15	North, the more rural and spread out, the population is a
16	little bigger the districts but each district has
17	the same number or about the same number of people.
18	Commissioner Taylor, Commissioner Kennedy, and then
19	we'll ask legal counsel about those communities.
20	COMMISSIONER TAYLOR: No, Chair. I think you no,
21	Chair. I think you just hit it. In light of what we've
22	done on other parts of the State for the sake of, we've
23	sacrificed some elements of compactness for communities
24	of interest of 445 criteria. Thank you.
25	CHAIR TOLEDO: Thank you. Commissioner Andersen,



1	and then Kennedy, and then we're going to go to legal
2	counsel after that.
3	COMMISSIONER KENNEDY: Yeah. Thank you. I
4	certainly appreciate where Commissioner Sinay is going
5	with this, because if you could add more areas that
6	should be in the VRA area district, you really want to.
7	The only thing I'd like to say is, if the line drawers
8	could give us the population in that chunk of San
9	Bernadino area that includes Needles, because Needles is
10	a little less than 5,000 people, and I think it's the
11	biggest population center in that area, so I would be
12	very surprised if it went more than 6 or 7,000.
13	CHAIR TOLEDO: Thank you, Commissioner Andersen.
14	Andrew, do you have that data?
15	MR. DRECHSLER: Yes. That population good
16	good job, Commissioner Andersen. That's 7,018, up in
17	that part, so I will take you as a partner on The Price
18	Is Right.
19	CHAIR TOLEDO: Thank you, Commissioner Andersen.
20	Commissioner Kennedy, and then we'll go to Salvador or
21	Mr. Perez.
22	COMMISSIONER KENNEDY: Thank you, Chair. Just a
23	reminder that, you know, yes, we have communitive
24	interest testimony in one direction. We have it in any
25	number of other directions. Here, we have the Black

www.escribers.net | 800-257-0885

ecribers

1	community wanting Desert Hot Springs, Palm Springs, and
2	Cathedral City together.
3	We have the Filipino community wanting Desert Hot
4	Springs, Palm Springs, and Cathedral City together.
5	We have the LGBTQ community wanting Palm Springs,
6	Desert Hot Springs, Cathedral City, and as much of the
7	Valley as possible together.
8	We have the Valley community at large wanting as
9	much of the nine Cities of the Coachella Valley together
10	as possible. So what we're trying to do is as
11	elsewhere trying to balance these many competing
12	interests, and you know, I think this does a good job of
13	it.
14	I'm certainly happy to hear community input on how
15	to make it better, but you know, we have to be able to
16	make it better without making lots of other people worse
17	off. Thank you.
18	CHAIR TOLEDO: Thank you. And Mr. Perez, just in
19	response to Commissioner Sinay's question about Desert
20	Hot Springs and Cathedral City, I'm just wondering if
21	there are those two there are there was community
22	input about those communities wanting and to be part
23	of a VRA district to get VRA protection. I'm just
24	wondering if these areas fall under VRA?
25	MR. PEREZ: I think, as it's currently drawn, the



1 district satisfies the VRA. And at this point, you have 2 the discretion to include or exclude those communities. 3 It sort of reminds me of the issue you had with Barrio 4 Logan and this -- the Chula Vista district. So it's up 5 to you. 6 CHAIR TOLEDO: Thank you. And that -- you know, we 7 try to put as many communities under VRA as -- but 8 there's only so many we can put in, and there's some limitations on those, and of course, there's also other 9 10 factors as well, including compactness and contiguity. 11 Any other questions from the floor? And then I'm 12 going to see if there's general consensus with these 13 changes. We did have to balance quite a few community of 14 interest, COIs, and I think Commissioner Kennedy did a --15 and Sivan, and the rest of the Commission, did an amazing 16 job of putting all this together. 17 Of course, it's not perfect. No, I haven't seen a 18 district that is, yet. But it does balance all of the 19 interests that were presented, and it does it quite 20 nicely, I think -- from my perspective -- especially 21 given all the concerns with the neighboring VRA districts 22 that are so difficult and complex. Commissioner Sinay? 23 COMMISSIONER SINAY: I'm sorry. I'm still having a 24 really hard time, though, with this VRA district going 25 into three different counties. I mean, I've been trying



1	to reconcile that all this time, and since we're getting
2	down to the end, I just wanted to voice it very, you
3	know, openly that it is a huge district. And when I hear
4	what has been said about everybody claiming everything
5	but this is a Latino VRA district that is unique, because
6	they haven't had the, you know, Coachella Valley to
7	Imperial. So I just want to put it out there.
8	I'm not going to stop anything. I'm not going to
9	draw a line in the sand. But I do think we need to think
10	about how not how big it is, and what population is
11	being served here, and is it being served by having that
12	going all the way into San Bernadino?
13	CHAIR TOLEDO: Sivan, can you zoom out, so we can
14	see the whole district one more time? And Salvador, can
15	you speak to the to this very large VRA district? And
16	just compliance with the VRA. I think you said it. This
17	district does comply with VRA. Does compactness is
18	below the VRA, in terms of our requirements, and
19	certainly, this is a very rural community where it's
20	where the population is spread out. But can you give any
21	more insight into this district, in terms of VRA risk?
22	MR. PEREZ: Not with respect to VRA risk. But as
23	Andrew mentioned earlier, that's that's about a 7,000-
24	person population in that corner of the district, and I
25	can imagine that, although you've gotten to this very

1	(indiscernible) wonderful, tentative solution here, you
2	might be able to swap some populations and and reduce
3	the the size of the geographic scope of this district.
4	CHAIR TOLEDO: Thank you. Can with that, can we
5	see how many people are in the district, Hot Springs,
6	Cathedral City area? I imagine it would be way more than
7	7,000 people, though. I'm imagining tens of thousands,
8	right? Maybe sixty, maybe more. Let's see. My eyes are
9	not going to see that.
10	MS. TRATT: Yeah, Chair. So Desert Hot Springs is
11	about thirty-two and a half thousand people, and
12	Cathedral City is about fifty-one and a half thousand
13	people.
14	CHAIR TOLEDO: So we're talking about 80,000 people
15	here. Commissioner Vazquez? And Commissioner Sinay?
16	COMMISSIONER VAZQUEZ: Just wanted to say that I
17	hear that concern about, sort of, the geographic size of
18	this district. That being said, I think it's a little
19	bit at least how I view the other, potentially, larger
20	districts from Inyo onward that, you know, these
21	regions, compared to the rest of the State, are pretty,
22	you know, low population, much more rural, and I think
23	less so than, sort of, county affinity.
24	I think sort of where their geography and the
25	resource management and the resource maybe even the

ecribers

1	lack of resources, generally, in many of these regions,
2	probably, ties many of these communities together, more
3	so than their county affinity, so I don't see, sort of,
4	an inherent problem with the district moving across three
5	counties.
6	CHAIR TOLEDO: Thank you, Commissioner Vazquez. I
7	appreciate that discussion. Let's see. Commissioner
8	Kennedy?
9	COMMISSIONER KENNEDY: Thank you, Chair. Just to
10	remind colleagues that, you know, the main features of
11	this district of the SECA district are the Colorado
12	River Basin, which is the source of the main source of
13	water in this part of California. The Salton Sea with
14	the environmental issues that need to be resolved in
15	relation to the Salton Sea and the Southern border, those
16	are the main features of this district. And you know, I
17	would say that this district pretty well focuses those
18	concerns and interests. Thank you.
19	CHAIR TOLEDO: Thank you. And with that, let's see
20	if there's general consensus. I'm moving forward with
21	these changes. Very impressive work here. And I am
22	looking around the room.
23	The standard that we're using, at this point, is,
24	can we live with it? I feel we've been informed by
25	VRA counsel that the SECA district does protect the



1	necessary populations. That there aren't that there
2	aren't any compliance issues with this district, at this
3	point. And then we were able to unify quite a few COIs
4	by the changes that were done by Commissioner Kennedy and
5	Sivan. Any I'm looking around the room for any
6	opposition. Can we live the standard is, can we live
7	with this?
8	The Coachella Valley was a priority for one, two,
9	three, four Commissioners. That's why we're spending
10	quite a bit of time here. And it's important for us to
11	do so and to ensure fair amounts for this region.
12	Commissioner Sinay? I think you had your hand up,
13	Commissioner Sinay, or no? Nope. So I'm not seeing any
14	opposition, at this point. Speak now, or we're going to
15	have general consensus. Commissioner Andersen?
16	VICE CHAIR ANDERSEN: Yes, I have to say this. I
17	know it's I know what we're how many things we've
18	done well. But I have to speak up and just mention it,
19	because we're going to hear about it, and we understand,
20	and we're sorry, but the Victor Valley and you know,
21	those three towns in there, now, they're not with the
22	Victor Valley and they're not in the high desert.
23	They're with they are with a great force of area,
24	so and it's they're not they probably have a
25	better say in this than any of the other towns connected



to the Los Angeles forest, but I do want to mention it, 'cause we're sorry about that. CHAIR TOLEDO: Thank you, Commissioner Andersen. We try as hard as we can to keep all of the COIs together and sometimes, we have to make difficult decisions. And this is one of these situations. I am looking around the room. It does appear we can all live with this district. And we have general consensus to move forward. Let's move on back to the Los Angeles region, where we were prior to the Coachella Valley, and in the Los Angeles region. We had Commissioner Sadhwani working with the line drawer to explore the potential of the port cities area and the coastal areas around Long Beach, so interested in hearing some of the progress or challenges, opportunities, what has transpired, if there's any proposals on the table for this area. COMMISSIONER SADHWANI: Yeah. So a big thanks to Jaime. We were able to just see what our options might be to maintain separation between the two ports as well as maintain some of those historic COI communities of interest that we have heard from very loud and clear. So this district does appear to have a neck.
 CHAIR TOLEDO: Thank you, Commissioner Andersen. We try as hard as we can to keep all of the COIs together and sometimes, we have to make difficult decisions. And this is one of these situations. I am looking around the room. It does appear we can all live with this district. And we have general consensus to move forward. Let's move on back to the Los Angeles region, where we were prior to the Coachella Valley, and in the Los Angeles region. We had Commissioner Sadhwani working with the line drawer to explore the potential of the port cities area and the coastal areas around Long Beach, so interested in hearing some of the progress or challenges, opportunities, what has transpired, if there's any proposals on the table for this area. COMMISSIONER SADHWANI: Yeah. So a big thanks to Jaime. We were able to just see what our options might be to maintain separation between the two ports as well as maintain some of those historic COI communities of interest that we have heard from very loud and clear.
4 try as hard as we can to keep all of the COIs together and sometimes, we have to make difficult decisions. And this is one of these situations. I am looking around the room. It does appear we can all live with this district. And we have general consensus to move forward. Let's move on back to the Los Angeles region, where we were prior to the Coachella Valley, and in the Los Angeles region. We had Commissioner Sadhwani working with the line drawer to explore the potential of the port cities area and the coastal areas around Long Beach, so interested in hearing some of the progress or challenges, opportunities, what has transpired, if there's any proposals on the table for this area. COMMISSIONER SADHWANI: Yeah. So a big thanks to Jaime. We were able to just see what our options might be to maintain separation between the two ports as well as maintain some of those historic COI communities of interest that we have heard from very loud and clear.
and sometimes, we have to make difficult decisions. And this is one of these situations. I am looking around the room. It does appear we can all live with this district. And we have general consensus to move forward. Let's move on back to the Los Angeles region, where we were prior to the Coachella Valley, and in the Los Angeles region. We had Commissioner Sadhwani working with the line drawer to explore the potential of the port cities area and the coastal areas around Long Beach, so interested in hearing some of the progress or challenges, opportunities, what has transpired, if there's any proposals on the table for this area. COMMISSIONER SADHWANI: Yeah. So a big thanks to Jaime. We were able to just see what our options might be to maintain separation between the two ports as well as maintain some of those historic COI communities of interest that we have heard from very loud and clear.
 this is one of these situations. I am looking around the room. It does appear we can all live with this district. And we have general consensus to move forward. Let's move on back to the Los Angeles region, where we were prior to the Coachella Valley, and in the Los Angeles region. We had Commissioner Sadhwani working with the line drawer to explore the potential of the port cities area and the coastal areas around Long Beach, so interested in hearing some of the progress or challenges, opportunities, what has transpired, if there's any proposals on the table for this area. COMMISSIONER SADHWANI: Yeah. So a big thanks to Jaime. We were able to just see what our options might be to maintain separation between the two ports as well as maintain some of those historic COI communities of interest that we have heard from very loud and clear.
 room. It does appear we can all live with this district. And we have general consensus to move forward. Let's move on back to the Los Angeles region, where we were prior to the Coachella Valley, and in the Los Angeles region. We had Commissioner Sadhwani working with the line drawer to explore the potential of the port cities area and the coastal areas around Long Beach, so interested in hearing some of the progress or challenges, opportunities, what has transpired, if there's any proposals on the table for this area. COMMISSIONER SADHWANI: Yeah. So a big thanks to Jaime. We were able to just see what our options might be to maintain separation between the two ports as well as maintain some of those historic COI communities of interest that we have heard from very loud and clear.
And we have general consensus to move forward. Let's move on back to the Los Angeles region, where we were prior to the Coachella Valley, and in the Los Angeles region. We had Commissioner Sadhwani working with the line drawer to explore the potential of the port cities area and the coastal areas around Long Beach, so interested in hearing some of the progress or challenges, opportunities, what has transpired, if there's any proposals on the table for this area. COMMISSIONER SADHWANI: Yeah. So a big thanks to Jaime. We were able to just see what our options might be to maintain separation between the two ports as well as maintain some of those historic COI communities of interest that we have heard from very loud and clear.
 9 Let's move on back to the Los Angeles region, where 10 we were prior to the Coachella Valley, and in the Los 11 Angeles region. We had Commissioner Sadhwani working 12 with the line drawer to explore the potential of the port 13 cities area and the coastal areas around Long Beach, so 14 interested in hearing some of the progress or challenges, 15 opportunities, what has transpired, if there's any 16 proposals on the table for this area. 17 COMMISSIONER SADHWANI: Yeah. So a big thanks to 18 Jaime. We were able to just see what our options might 19 be to maintain separation between the two ports as well 20 as maintain some of those historic COI communities of 21 interest that we have heard from very loud and clear.
10 we were prior to the Coachella Valley, and in the Los 11 Angeles region. We had Commissioner Sadhwani working 12 with the line drawer to explore the potential of the port 13 cities area and the coastal areas around Long Beach, so 14 interested in hearing some of the progress or challenges, 15 opportunities, what has transpired, if there's any 16 proposals on the table for this area. 17 COMMISSIONER SADHWANI: Yeah. So a big thanks to 18 Jaime. We were able to just see what our options might 19 be to maintain separation between the two ports as well 20 as maintain some of those historic COI communities of 21 interest that we have heard from very loud and clear.
Angeles region. We had Commissioner Sadhwani working with the line drawer to explore the potential of the port cities area and the coastal areas around Long Beach, so interested in hearing some of the progress or challenges, opportunities, what has transpired, if there's any proposals on the table for this area. COMMISSIONER SADHWANI: Yeah. So a big thanks to Jaime. We were able to just see what our options might be to maintain separation between the two ports as well as maintain some of those historic COI communities of interest that we have heard from very loud and clear.
12 with the line drawer to explore the potential of the port 13 cities area and the coastal areas around Long Beach, so 14 interested in hearing some of the progress or challenges, 15 opportunities, what has transpired, if there's any 16 proposals on the table for this area. 17 COMMISSIONER SADHWANI: Yeah. So a big thanks to 18 Jaime. We were able to just see what our options might 19 be to maintain separation between the two ports as well 20 as maintain some of those historic COI communities of 21 interest that we have heard from very loud and clear.
13 cities area and the coastal areas around Long Beach, so 14 interested in hearing some of the progress or challenges, 15 opportunities, what has transpired, if there's any 16 proposals on the table for this area. 17 COMMISSIONER SADHWANI: Yeah. So a big thanks to 18 Jaime. We were able to just see what our options might 19 be to maintain separation between the two ports as well 20 as maintain some of those historic COI communities of 21 interest that we have heard from very loud and clear.
14 interested in hearing some of the progress or challenges, 15 opportunities, what has transpired, if there's any 16 proposals on the table for this area. 17 COMMISSIONER SADHWANI: Yeah. So a big thanks to 18 Jaime. We were able to just see what our options might 19 be to maintain separation between the two ports as well 20 as maintain some of those historic COI communities of 21 interest that we have heard from very loud and clear.
 opportunities, what has transpired, if there's any proposals on the table for this area. COMMISSIONER SADHWANI: Yeah. So a big thanks to Jaime. We were able to just see what our options might be to maintain separation between the two ports as well as maintain some of those historic COI communities of interest that we have heard from very loud and clear.
16 proposals on the table for this area. 17 COMMISSIONER SADHWANI: Yeah. So a big thanks to 18 Jaime. We were able to just see what our options might 19 be to maintain separation between the two ports as well 20 as maintain some of those historic COI communities of 21 interest that we have heard from very loud and clear.
17 COMMISSIONER SADHWANI: Yeah. So a big thanks to 18 Jaime. We were able to just see what our options might 19 be to maintain separation between the two ports as well 20 as maintain some of those historic COI communities of 21 interest that we have heard from very loud and clear.
18 Jaime. We were able to just see what our options might 19 be to maintain separation between the two ports as well 20 as maintain some of those historic COI communities of 21 interest that we have heard from very loud and clear.
19 be to maintain separation between the two ports as well 20 as maintain some of those historic COI communities of 21 interest that we have heard from very loud and clear.
20 as maintain some of those historic COI communities of 21 interest that we have heard from very loud and clear.
21 interest that we have heard from very loud and clear.
22 So this district does appear to have a neck.
23 However, I want to remind you about the shape of the City
24 of Los Angeles's boundaries. So this potential, or
25 proposed district, includes the top areas that had been

1	in the draft that Commissioner Turner had worked on. It
2	maintains more of just the North Long Beach areas. It's
3	actually above Del Amo Boulevard which was the piece
4	that the Long Beach folks had identified as their
5	community of interest boundary runs along the Los
6	Angeles city boundaries down along kind of, like,
7	along the 110 and out towards the 110 picking up a
8	portion of the City of Carson of West Carson there
9	along the 110 freeway and coming down into Wilmington and
10	San Pedro.
11	A portion of San Pedro is cut, so I just want to
12	acknowledge that. I'm not sure how folks feel about it,
13	but it was able to keep together the port itself and keep
14	it separate from the Long Beach port, while, I think,
15	doing a reasonable job of keeping together some of the
16	communities of interest that we have heard from in this
17	area. So I offer that as an option.
18	CHAIR TOLEDO: Thank you for working through that
19	with Jaime. Jaime, can you speak to any impacts to
20	minority, majority districts in this area? Are we still
21	at the same number as previously for African-American,
22	Asian, Latino areas?
23	MS. CLARK: Yes.
24	CHAIR TOLEDO: Wow. That's impressive. Thank you,
25	Commissioner Sadhwani, for working through that. And

www.escribers.net | 800-257-0885

	259
1	Jaime as well.
2	COMMISSIONER SADHWANI: Yeah, we were able
3	CHAIR TOLEDO: It's difficult.
4	COMMISSIONER SADHWANI: Yeah
5	CHAIR TOLEDO: This is a very complex and difficult
6	area.
7	
8	COMMISSIONER SADHWANI: Exactly. We were able to
	contain the changes in that area without going into
9	touching Orange County and without touching the VRA
10	district, so I you know, I think it while it does,
11	then, lead to some splits in cities in two cities
12	it you know, I hope, meets some of our goals. But I'm
13	very curious to hear
14	CHAIR TOLEDO: It sounds like it does. Okay. So
15	let's see let's hear from Commissioner Kennedy and
16	Sinay.
17	COMMISSIONER KENNEDY: Thank you, Chair. Yeah, good
18	work. A couple of questions. One, the little triangle
19	to the right yeah, right to the right of where it
20	says, "Los Angeles." That appears to be part of the
21	yeah, that triangle right there I'm just wondering if
22	we would want to move that into the South L.A. district,
23	since it seems to be part of L.A.?
24	I also wanted to ask. Do we have a shapefile for, I
25	believe, it's the Filipino community in Carson and West



1	Carson? Because if Carson is already split, and we have
2	a little bit of leeway on our population deviation so
3	I'm wondering if there's any need to bring part of Carson
4	East of the 110 into that South L.A. district as well?
5	Thank you.
6	CHAIR TOLEDO: Thank you so much, Mr or
7	Commissioner Kennedy. Commissioner Sinay? And if
8	COMMISSIONER SINAY: I think that was you know,
9	building on what Commissioner Kennedy was asking, does
10	Wilmington go up in an arm right here?
11	CHAIR TOLEDO: So let's get Jaime to answer all of
12	those questions.
13	MS. CLARK: Yeah. So this area is included in
14	Wilmington Neighborhood Council. In the area, in total,
15	there are fifty people. And I believe that the Filipino
16	COI was Carson and West Carson together. I'm looking.
17	I'm not sure if I have that shapefile. I have so many
18	COIs loaded, so I'm I'm looking right now. It might
19	take one second.
20	COMMISSIONER SINAY: And then after that's done,
21	Jaime, my question was going to be, if we could zoom into
22	the part of San Pedro where it's cut, just so I could see
23	the streets and stuff?
24	MS. CLARK: Yeah. So it's generally following the
25	110. And just zooming in here. This is the 110 to

www.escribers.net | 800-257-0885

Cabrillo, West 18th, and then to Western. 1 2 COMMISSIONER SINAY: Would it be able to go down 3 Gaffey, instead of Cabrillo? 4 MS. CLARK: Let's give it a whirl. 5 COMMISSIONER SINAY: That's where the community 6 usually splits -- splits where the port, you know? 7 MS. CLARK: One moment, please. Let me just check 8 that out. Oh, why is --CHAIR TOLEDO: Okay. So let's just hear from 9 10 Commissioner Kennedy while we're waiting. 11 COMMISSIONER KENNEDY: Thank you, Chair. Just, as 12 always, I'm thinking of election officials, and what 13 they're going to have to administer down the road. So 14 you know, to the extent possible, I would say, you know, 15 let's include all of the City of Los Angeles's portions, 16 and not leave them in a different district. Thanks. 17 CHAIR TOLEDO: Thank you, Commissioner Kennedy. So 18 let's hear from Commissioner Sadhwani as well, while we're -- while we're here. And then we'll go back to 19 20 this. 21 COMMISSIONER SADHWANI: Yeah, I was just -- I mean, 22 I don't know, from a process standpoint, how we want to 23 work on this, but you know, with these kind of changes, 24 we're doing them on fly, in, like, a fifteen-minute 25 chunk, so I'm totally -- if folks are liking the general

261



direction of this, I think it's totally reasonable just 1 2 to do some minor cleanup. In those kinds of regards, I 3 think that makes sense. But again, from a process 4 standpoint, I don't know exactly which way we want to go; 5 if we want to do that live, or, you know, send that back 6 to (indiscernible). 7 CHAIR TOLEDO: Thank you. Commissioner Turner? 8 COMMISSIONER TURNER: Thank you, Chair. I would not 9 mind having that done off-line as given -- having given 10 previous direction --11 CHAIR TOLEDO: Um-hum. 12 COMMISSIONER TURNER: -- to ensure that we do not 13 start to break up some of the other COIs that we've 14 talked about already, and maintain the percentages and 15 the strength of the COIs that we have in the districts 16 that we were able to create. 17 CHAIR TOLEDO: Thank you, Commissioner Turner. All 18 right. So let's do that. Let's, perhaps -- while --19 when we go back to Orange County, perhaps, Jaime can work 20 on this a little bit with Commissioner Sadhwani to try to 21 do some -- a little bit of cleanup -- or whichever 22 Commissioner wants to do the cleanup. It doesn't have to 23 be Commissioner Sadhwani. Whoever is the most familiar 24 with this area -- and if -- Commissioner Sinay, are you 25 wanting to do that, 'cause -- since you brought up some



1	of these things? All right. So how about
2	COMMISSIONER SINAY: If it's
3	CHAIR TOLEDO: Jaime
4	COMMISSIONER SINAY: helpful. I mean, I'm about
5	two miles from that area right now.
6	CHAIR TOLEDO: Thank you. So maybe Commissioner
7	Jaime, if you'd work with Commissioner Sinay on that when
8	we 'cause we're going to go to Sivan soon.
9	Commissioner Turner?
10	COMMISSIONER TURNER: Thank you, Chair. No,
11	that's I've already spoken what I'm looking for.
12	Thank you.
13	CHAIR TOLEDO: Oh, excellent. Thank you. Yes. And
14	of course, we have the direction from Commissioner Turner
15	that I agree with. So I'm just looking down on the
16	priorities list Jaime?
17	MS. CLARK: So sorry to interrupt.
18	CHAIR TOLEDO: No worries.
19	MS. CLARK: Should I make this change, which is
20	moving the line to Gaffey? And the percent deviations
21	for both districts would remain within plus or minus five
22	percent.
23	CHAIR TOLEDO: I'm looking at the room. Everyone is
24	fine with this change that I can tell. Let's see.
25	Twenty I'm looking at the data.



1 COMMISSIONER TURNER: Can we see the full 2 deviations? 3 CHAIR TOLEDO: Yeah. Can we see the full 4 deviations, please? 5 MS. CLARK: Yes. So I --6 CHAIR TOLEDO: The data --7 MS. CLARK: -- made -- I made the change. And the 8 data is on the map. 9 CHAIR TOLEDO: So --10 COMMISSIONER TURNER: Thank you. CHAIR TOLEDO: And the deviations are 2.08. And the 11 12 rest of the data is there for Commissioners to see. All 13 right. And then -- so Commissioner Sadhwani -- or 14 Commissioner Sinay will be working with Clark to -- Ms. 15 Clark to see if there's any other refinement that's 16 necessary in that district. 17 I'm looking through the sheet of priorities for the 18 Commissioners. We did highlight the San Fernando Valley 19 as a priority -- and Los Angeles -- and that appears to 20 be the last priority in Los Angeles, so we probably 21 should go there and take a look. We have --22 COMMISSIONER TURNER: Sure. Excuse me. 23 CHAIR TOLEDO: Oh, sure. 24 COMMISSIONER TURNER: Kimberly is asking for some 25 clarity on what's being done, so that she can take the

264



1 proper notes. 2 CHAIR TOLEDO: Thank you. Kimberly, let's see. So 3 no major changes to the iterations. Just minor 4 refinements to San -- so at this point, there were some 5 minor refinements done to the Long Beach area; is that 6 right? Can you just --7 MS. CLARK: There were --8 CHAIR TOLEDO: -- do the changes that were made, 9 Jaime? 10 Yes. So the changes that were MS. CLARK: Yes. made to Iteration Plan T-1, which was posted online 11 12 earlier today, is that, now, Koreatown is whole -- the 13 Koreatown COI is whole -- and NELA District -- and the 14 South L.A. District, now, includes Wilmington and San 15 Pedro and splits Carson, and the ADLBC District includes 16 Southern Carson and does not include Northern parts of 17 the City of Long Beach. And those are the changes that 18 had been made to Iteration Plan T-1. 19 CHAIR TOLEDO: Thank you so much, Jaime, for that 20 recap. All right. So I'm looking at -- through the 21 priority list for the Commissioners, which is driving 22 where we spend more -- most of our attention. 23 We do have some attention that needs to be paid to 24 the San Fernando Valley, and then we also have Orange 25 County, which was raised by Commissioner Akutagawa.



We -- at this point, because the line drawers -- our line 1 2 drawers that are working on Orange County are on the East 3 coast, and the time difference, I want to go to Orange 4 County first, finish up Orange County, and then come back 5 to the San Fernando Valley. 6 In the meantime, those of you who are -- who have a 7 priority in the San Fernando Valley, if you could be very 8 specific with your priorities, and then think through 9 some of the changes you'd like to see in the San Fernando 10 Valley. So let's go to Orange County, and then with 11 Sivan. So let's change line drawers and we'll go through 12 the Orange County proposals. 13 COMMISSIONER AKUTAGAWA: Actually, before you do 14 that --15 CHAIR TOLEDO: Okay. Let's hear from 16 Commissioner --17 COMMISSIONER AKUTAGAWA: Sorry. 18 CHAIR TOLEDO: -- Akutagawa. 19 COMMISSIONER AKUTAGAWA: I think I need to do a check-in with them real quick, 'cause we had a question 20 21 about one of the shapefiles. So I need to just do a 22 quick check-in. 23 CHAIR TOLEDO: Okay. So let's take a five-minute 24 break for Commissioner Akutagawa to check in with the --25 with Sivan, and to do the change, and then we'll be back

1	in five minutes, and focusing on Orange County, before we
2	move up to the San Fernando Valley. And then we'll be
3	wrapping up the Southern California, Los Angeles area and
4	moving up to the Central Valley, which is a priority for
5	one, two Commissioners. Thank you.
6	(Whereupon, a recess was held from 7:59 p.m.
7	until 8:15 p.m.)
8	CHAIR TOLEDO: Welcome back to the California
9	Citizens Redistricting Commission. We are now back in
10	Orange County, where I hear we have some solutions
11	potential solutions for some of the issues we've been
12	grappling with.
13	I'm going to turn it over to Commissioner Akutagawa
14	and Sivan to share some of the process some of their
15	thinking, what they've gone through, and some and
16	explore it, and where they're at now. Commissioner
17	Akutagawa?
18	COMMISSIONER AKUTAGAWA: Okay. I am just going to
19	start out by saying, as I was afraid, the mapping
20	software that I had included La Habra, when it wasn't
21	supposed to, and it just threw off all of my very tight
22	deviations. So we have we did have a plan B. And
23	Sivan, if I could just have you present it, perhaps, that
24	would be most efficient.
25	CHAIR TOLEDO: Thank you, Commissioner Akutagawa.



1 Sivan?

2	MS. TRATT: Absolutely. So for the public and
3	Commissioners, you can see this change outlined in
4	Assembly District Iteration A-1. The gist of the swap is
5	it's contained to two districts, NOCCOAST and GGW.
6	The swap that was made was the majority of Seal
7	Beach. To be more specific, it's the portion of Seal
8	Beach that's South of the 22. And then that was
9	exchanged for population in Huntington Beach. That would
10	satisfy two COIs, at the request of the Little Saigon
11	community, to have part of Huntington Beach kept with the
12	rest of Little Saigon COI, and it would also place Seal
13	Beach in with what is turning out to be the closest to an
14	all-coast district that is going to be allowed with the
15	current configuration. And that's the change.
16	CHAIR TOLEDO: Thank you, Sivan and Commissioner
17	Akutagawa. Any questions from the floor? So we have
18	the biggest change here is the Seal Beach change. If I'm
19	understanding this correctly, Seal Beach is now with
20	Huntington Beach, Little Saigon, which reflects COI
21	testimony that we've been hearing. Commissioner
22	Sadhwani, any thoughts on what are your thoughts on
23	this these changes?
24	COMMISSIONER SADHWANI: Yeah. No. Thanks. This is
25	exciting to see. I'm just wondering if we can, maybe,

	209
1	pull out? The
2	CHAIR TOLEDO: Yeah.
3	COMMISSIONER SADHWANI: initial
4	CHAIR TOLEDO: No problem.
5	COMMISSIONER SADHWANI: The original changes,
6	Commissioner Akutagawa, that you were proposing had cut
7	up Costa Mesa, Irvine. But it looks like those are back
8	together. I'm just, kind of, curious. How does this fit
9	with what we just did in Los Angeles, where Hawaiian
10	Gardens was a part of NOC and Fullerton, under
11	Commissioner Turner's plan, had adjusted where the cut in
12	Fullerton was to include the community excuse me
13	the college and educational areas? I'm just wondering
14	I'm just trying to get a sense of it, in light of all of
15	the other changes that we're making in the region.
16	CHAIR TOLEDO: Thank you.
17	MS. TRATT: Absolutely. I can address that, if
18	that's okay. I have in this orange-ish, red color the
19	original Iteration Plan T-1. Obviously, I don't have the
20	changes that were just made, but it's my understanding
21	that the NOC district wasn't touched in those kind of
22	tweaks, so you can see those overlayed on the current
23	plan. You can see that small change in this district
24	here and where that Fullerton swap was happening. And I
25	can zoom in further to show where that is in Fullerton,



1	again keeping intact those college communities, and the
2	line drawers are going to merge these two plans that
3	we've been working on, so the changes in orange will be
4	pasted into this Orange County map. Does that answer
5	your question, Commissioner Sadhwani?
6	COMMISSIONER SADHWANI: Yes, I think so. So the
7	changes, then, that are being made are just localized to
8	Seal Beach; is that
9	MS. TRATT: Exactly. They're contained to
10	COMMISSIONER SADHWANI: Got it.
11	MS. TRATT: NOCCOAST and to GGW. They don't
12	impact any other districts.
13	COMMISSIONER SADHWANI: Got it. Okay.
14	CHAIR TOLEDO: So the majority of the changes are
15	actually, most of the it really has been localized to
16	the coast area is my understanding, right?
17	MS. TRATT: That's exactly right.
18	CHAIR TOLEDO: Okay. Let's hear from Linda and
19	or sorry Commissioner Akutagawa. It's getting late.
20	COMMISSIONER AKUTAGAWA: I just want to thank the
21	Commission for going on my ride earlier this morning. I
22	really was trying to accommodate and to meet different
23	COIs. I also just want to say, I know that we did get
24	COI testimony that there were residents including
25	myself, who is a resident. I would prefer not to see a



1	city split. I live in Huntington Beach. However, we
2	felt that this was the best way to try to bring Seal
3	Beach back into a more coastal district. That made more
4	sense, based on the COI testimony that we got.
5	Again, I do want to address Little Saigon. I know
6	that they want to be in a coastal district. We did try
7	different iterations. But I also want to just say out
8	loud that, while Little Saigon is the major or the
9	Little Saigon business district is a major area, and the
10	Vietnamese community is the majority Asian population in
11	this GGW district, I do also want just say out loud that
12	we did hear COI testimony from the Pacific Islander
13	communities.
14	There are also Latino communities in this district
15	as well as pockets of Korean-Americans and Arab-Americans
16	and other South Asians in this district, and of course,
17	there is various African-American and various communities
18	from you know, of different social economic statuses
19	in the white community as well, too so keeping that,
20	also, in mind, too you know, the bigger picture I
21	think that's what we're all trying to do, and what's best
22	for the majority of the people, and not just one COI
23	only, and so there were sacrifices that we all had to
24	make. And as much as, you know, I think we've tried to
25	accommodate all the COIs as much as we can, sometimes, it



1	just becomes very painful that we cannot. And so I hope
2	that as we've been saying, I hope the communities are
3	okay living with it, too. Thank you.
4	CHAIR TOLEDO: Thank you, Commissioner Akutagawa. I
5	know you worked really hard to balance all of the COIs in
6	this area, and been working very hard with our line
7	drawer to look at solutions, and with the Commission
8	yesterday in public session, and for the last couple of
9	months, at this point, to look at through the
10	visualization process.
11	So I am going to open up to the floor for questions,
12	and then for general consensus in this area.
13	Commissioner Kennedy?
14	COMMISSIONER KENNEDY: Thanks. I was trying to look
15	back in my notes from public comment earlier today. If
16	we can go back to Southeastern Fullerton? My
17	recollection and I may have heard wrong, or I may have
18	written it down wrong I recall hearing that the
19	student population, generally, lives to the North of Cal
20	State Fullerton, and by changing to this red line, we
21	would be cutting them from the campus; is that, in fact,
22	the case?
23	CHAIR TOLEDO: Sivan, can you please look at that
24	and
25	COMMISSIONER KENNEDY: Thanks.

www.escribers.net | 800-257-0885

ecribers

1	CHAIR TOLEDO: answer respond, rather?
2	MS. TRATT: So I didn't hear 100 percent of the COI
3	testimony today earlier the public comment. I do
4	remember Commissioners asking, yesterday, if there was a
5	possibility of including the portion of Fullerton that's
6	on the East side of the 57 and where my cursor is
7	circling.
8	If I am correct, the deviation of the NOC district,
9	with the proposed changes, is somewhere around 4.85 if
10	I'm correct and I can get exacts from Yee but I
11	don't believe I I do think that, off-line, we tried
12	to add that population in, and it is too densely
13	populated to accommodate in this district.
14	There may be other swaps in L.A., or elsewhere, that
15	we could play around with to try and grab that the
16	rest of the population, but I can't say, with certainty,
17	what those would be.
18	CHAIR TOLEDO: Thank you. Any other questions,
19	comments, or information from the Commission?
20	COMMISSIONER TURNER: Yeah, I was trying oh, I
21	took my hand down some kind of way yeah, I had the COI
22	up. I was trying to find it quick enough and Jaime
23	may still have it up but when we drew that particular
24	line, we were following directly from I believe it was
25	someone from one of the colleges the that submitted



1	the COI that directed those lines and I'm just going
2	to keep clicking here to see if I can come back across
3	it. Jaime, do you have it the COI from this area?
4	MS. CLARK: Hi, I'm so sorry. I missed the
5	question.
6	COMMISSIONER TURNER: It's the Fullerton
7	remember, we had that COI testimony when we drew the line
8	in Fullerton? We moved it up. I think it was North of
9	the campuses or
10	MS. CLARK: Yes. The line here is North of the
11	campuses. And the COI testimony that we were looking at
12	was requesting the college the line to be North of the
13	campuses and to be separate from the golf courses, or the
14	country clubs, I think, and that is this configuration.
15	COMMISSIONER TURNER: Thank you, Jaime. So we have
16	something else. That's just what we were going by,
17	but okay. Thank you.
18	CHAIR TOLEDO: Thank you. Any other questions for
19	this area? I'm seeing none. Let's look for general
20	consensus on these maps. Sivan, can you go back?
21	Just can you zoom out, so we can see all of these
22	changes?
23	The changes have been localized to the Seal Beach
24	area with Huntington Beach. Other than that, the
25	district remain as we had general consensus previously,



so the change that we're looking at is really with the NOCCOAST district. And I'm looking for general consensus, here, for moving forward. Can we live with these changes? Commissioner Akutagawa? COMMISSIONER AKUTAGAWA: Sivan, could you just zoom in again? Because in that Fullerton area 'cause it looked there was a line going right straight through Fullerton College. And then in another time, it looked like it was fine. And I just want to MS. TRATT: Yeah. So let me turn off these lines quickly, just so it won't be confusing. The lines that I'm turning on now are the changes proposed by Commissioner Turner. And let me turn on the Google map. So the lines intentionally go North of both SCU Fullerton and Fullerton College. COMMISSIONER AKUTAGAWA: And then just one more question. That line is not cutting through Troy High School, right? MS. TRATT: Can you tell me where Troy High School is? COMMISSIONER AKUTAGAWA: It's right next to Cal State MS. TRATT: Oh, right COMMISSIONER AKUTAGAWA: Fullerton. MS. TRATT: here?		
 consensus, here, for moving forward. Can we live with these changes? Commissioner Akutagawa? COMMISSIONER AKUTAGAWA: Sivan, could you just zoom in again? Because in that Fullerton area 'cause it looked there was a line going right straight through Fullerton College. And then in another time, it looked like it was fine. And I just want to MS. TRATT: Yeah. So let me turn off these lines quickly, just so it won't be confusing. The lines that I'm turning on now are the changes proposed by Commissioner Turner. And let me turn on the Google map. So the lines intentionally go North of both SCU Fullerton and Fullerton College. COMMISSIONER AKUTAGAWA: And then just one more question. That line is not cutting through Troy High School, right? MS. TRATT: Can you tell me where Troy High School is? COMMISSIONER AKUTAGAWA: It's right next to Cal State MS. TRATT: Oh, right COMMISSIONER AKUTAGAWA: Fullerton. 	1	so the change that we're looking at is really with the
4 these changes? Commissioner Akutagawa? 5 COMMISSIONER AKUTAGAWA: Sivan, could you just zoom 6 in again? Because in that Fullerton area 'cause it 7 looked there was a line going right straight through 8 Fullerton College. And then in another time, it looked 9 like it was fine. And I just want to 10 MS. TRATT: Yeah. So let me turn off these lines 11 quickly, just so it won't be confusing. The lines that 12 I'm turning on now are the changes proposed by 13 Commissioner Turner. And let me turn on the Google map. 14 So the lines intentionally go North of both SCU Fullerton 15 and Fullerton College. 16 COMMISSIONER AKUTAGAWA: And then just one more 17 question. That line is not cutting through Troy High 18 School, right? 19 MS. TRATT: Can you tell me where Troy High School 20 is? 21 COMMISSIONER AKUTAGAWA: It's right next to Cal 22 State 23 MS. TRATT: Oh, right 24 COMMISSIONER AKUTAGAWA: Fullerton.	2	NOCCOAST district. And I'm looking for general
5 COMMISSIONER AKUTAGAWA: Sivan, could you just zoom 6 in again? Because in that Fullerton area 'cause it 7 looked there was a line going right straight through 8 Fullerton College. And then in another time, it looked 9 like it was fine. And I just want to 10 MS. TRATT: Yeah. So let me turn off these lines 11 quickly, just so it won't be confusing. The lines that 12 I'm turning on now are the changes proposed by 13 Commissioner Turner. And let me turn on the Google map. 14 So the lines intentionally go North of both SCU Fullerton 15 and Fullerton College. 16 COMMISSIONER AKUTAGAWA: And then just one more 17 question. That line is not cutting through Troy High 18 School, right? 19 MS. TRATT: Can you tell me where Troy High School 10 is? 21 COMMISSIONER AKUTAGAWA: It's right next to Cal 22 State 23 MS. TRATT: Oh, right 24 COMMISSIONER AKUTAGAWA: Fullerton.	3	consensus, here, for moving forward. Can we live with
 in again? Because in that Fullerton area 'cause it looked there was a line going right straight through Fullerton College. And then in another time, it looked like it was fine. And I just want to MS. TRATT: Yeah. So let me turn off these lines quickly, just so it won't be confusing. The lines that I'm turning on now are the changes proposed by Commissioner Turner. And let me turn on the Google map. So the lines intentionally go North of both SCU Fullerton and Fullerton College. COMMISSIONER AKUTAGAWA: And then just one more question. That line is not cutting through Troy High School, right? MS. TRATT: Can you tell me where Troy High School is? COMMISSIONER AKUTAGAWA: It's right next to Cal State MS. TRATT: Oh, right COMMISSIONER AKUTAGAWA: Fullerton. 	4	these changes? Commissioner Akutagawa?
 looked there was a line going right straight through Fullerton College. And then in another time, it looked like it was fine. And I just want to MS. TRATT: Yeah. So let me turn off these lines quickly, just so it won't be confusing. The lines that I'm turning on now are the changes proposed by Commissioner Turner. And let me turn on the Google map. So the lines intentionally go North of both SCU Fullerton and Fullerton College. COMMISSIONER AKUTAGAWA: And then just one more question. That line is not cutting through Troy High School, right? MS. TRATT: Can you tell me where Troy High School is? COMMISSIONER AKUTAGAWA: It's right next to Cal State MS. TRATT: Oh, right COMMISSIONER AKUTAGAWA: Fullerton. 	5	COMMISSIONER AKUTAGAWA: Sivan, could you just zoom
 Fullerton College. And then in another time, it looked like it was fine. And I just want to MS. TRATT: Yeah. So let me turn off these lines quickly, just so it won't be confusing. The lines that I'm turning on now are the changes proposed by Commissioner Turner. And let me turn on the Google map. So the lines intentionally go North of both SCU Fullerton and Fullerton College. COMMISSIONER AKUTAGAWA: And then just one more question. That line is not cutting through Troy High School, right? MS. TRATT: Can you tell me where Troy High School is? COMMISSIONER AKUTAGAWA: It's right next to Cal State MS. TRATT: Oh, right COMMISSIONER AKUTAGAWA: Fullerton. 	6	in again? Because in that Fullerton area 'cause it
 9 like it was fine. And I just want to MS. TRATT: Yeah. So let me turn off these lines 11 quickly, just so it won't be confusing. The lines that 12 I'm turning on now are the changes proposed by 13 Commissioner Turner. And let me turn on the Google map. 14 So the lines intentionally go North of both SCU Fullerton 15 and Fullerton College. 16 COMMISSIONER AKUTAGAWA: And then just one more 17 question. That line is not cutting through Troy High 18 School, right? 19 MS. TRATT: Can you tell me where Troy High School 20 is? 21 COMMISSIONER AKUTAGAWA: It's right next to Cal 22 State 23 MS. TRATT: Oh, right 24 COMMISSIONER AKUTAGAWA: Fullerton. 	7	looked there was a line going right straight through
 MS. TRATT: Yeah. So let me turn off these lines quickly, just so it won't be confusing. The lines that I'm turning on now are the changes proposed by Commissioner Turner. And let me turn on the Google map. So the lines intentionally go North of both SCU Fullerton and Fullerton College. COMMISSIONER AKUTAGAWA: And then just one more question. That line is not cutting through Troy High School, right? MS. TRATT: Can you tell me where Troy High School is? COMMISSIONER AKUTAGAWA: It's right next to Cal State MS. TRATT: Oh, right COMMISSIONER AKUTAGAWA: Fullerton. 	8	Fullerton College. And then in another time, it looked
<pre>11 quickly, just so it won't be confusing. The lines that 12 I'm turning on now are the changes proposed by 13 Commissioner Turner. And let me turn on the Google map. 14 So the lines intentionally go North of both SCU Fullerton 15 and Fullerton College. 16 COMMISSIONER AKUTAGAWA: And then just one more 17 question. That line is not cutting through Troy High 18 School, right? 19 MS. TRATT: Can you tell me where Troy High School 20 is? 21 COMMISSIONER AKUTAGAWA: It's right next to Cal 22 State 23 MS. TRATT: Oh, right 24 COMMISSIONER AKUTAGAWA: Fullerton.</pre>	9	like it was fine. And I just want to
12 I'm turning on now are the changes proposed by 13 Commissioner Turner. And let me turn on the Google map. 14 So the lines intentionally go North of both SCU Fullerton 15 and Fullerton College. 16 COMMISSIONER AKUTAGAWA: And then just one more 17 question. That line is not cutting through Troy High 18 School, right? 19 MS. TRATT: Can you tell me where Troy High School 20 is? 21 COMMISSIONER AKUTAGAWA: It's right next to Cal 22 State 23 MS. TRATT: Oh, right 24 COMMISSIONER AKUTAGAWA: Fullerton.	10	MS. TRATT: Yeah. So let me turn off these lines
 Commissioner Turner. And let me turn on the Google map. So the lines intentionally go North of both SCU Fullerton and Fullerton College. COMMISSIONER AKUTAGAWA: And then just one more question. That line is not cutting through Troy High School, right? MS. TRATT: Can you tell me where Troy High School is? COMMISSIONER AKUTAGAWA: It's right next to Cal State MS. TRATT: Oh, right COMMISSIONER AKUTAGAWA: Fullerton. 	11	quickly, just so it won't be confusing. The lines that
So the lines intentionally go North of both SCU Fullerton and Fullerton College. COMMISSIONER AKUTAGAWA: And then just one more question. That line is not cutting through Troy High School, right? MS. TRATT: Can you tell me where Troy High School is? COMMISSIONER AKUTAGAWA: It's right next to Cal State MS. TRATT: Oh, right COMMISSIONER AKUTAGAWA: Fullerton.	12	I'm turning on now are the changes proposed by
15 and Fullerton College. 16 COMMISSIONER AKUTAGAWA: And then just one more 17 question. That line is not cutting through Troy High 18 School, right? 19 MS. TRATT: Can you tell me where Troy High School 20 is? 21 COMMISSIONER AKUTAGAWA: It's right next to Cal 22 State 23 MS. TRATT: Oh, right 24 COMMISSIONER AKUTAGAWA: Fullerton.	13	Commissioner Turner. And let me turn on the Google map.
 16 COMMISSIONER AKUTAGAWA: And then just one more 17 question. That line is not cutting through Troy High 18 School, right? 19 MS. TRATT: Can you tell me where Troy High School 20 is? 21 COMMISSIONER AKUTAGAWA: It's right next to Cal 22 State 23 MS. TRATT: Oh, right 24 COMMISSIONER AKUTAGAWA: Fullerton. 	14	So the lines intentionally go North of both SCU Fullerton
<pre>17 question. That line is not cutting through Troy High 18 School, right? 19 MS. TRATT: Can you tell me where Troy High School 20 is? 21 COMMISSIONER AKUTAGAWA: It's right next to Cal 22 State 23 MS. TRATT: Oh, right 24 COMMISSIONER AKUTAGAWA: Fullerton.</pre>	15	and Fullerton College.
<pre>18 School, right? 19 MS. TRATT: Can you tell me where Troy High School 20 is? 21 COMMISSIONER AKUTAGAWA: It's right next to Cal 22 State 23 MS. TRATT: Oh, right 24 COMMISSIONER AKUTAGAWA: Fullerton.</pre>	16	COMMISSIONER AKUTAGAWA: And then just one more
MS. TRATT: Can you tell me where Troy High School is? COMMISSIONER AKUTAGAWA: It's right next to Cal State MS. TRATT: Oh, right COMMISSIONER AKUTAGAWA: Fullerton.	17	question. That line is not cutting through Troy High
<pre>20 is? 21 COMMISSIONER AKUTAGAWA: It's right next to Cal 22 State 23 MS. TRATT: Oh, right 24 COMMISSIONER AKUTAGAWA: Fullerton.</pre>	18	School, right?
<pre>21 COMMISSIONER AKUTAGAWA: It's right next to Cal 22 State 23 MS. TRATT: Oh, right 24 COMMISSIONER AKUTAGAWA: Fullerton.</pre>	19	MS. TRATT: Can you tell me where Troy High School
<pre>22 State 23 MS. TRATT: Oh, right 24 COMMISSIONER AKUTAGAWA: Fullerton.</pre>	20	is?
 MS. TRATT: Oh, right COMMISSIONER AKUTAGAWA: Fullerton. 	21	COMMISSIONER AKUTAGAWA: It's right next to Cal
24 COMMISSIONER AKUTAGAWA: Fullerton.	22	State
	23	MS. TRATT: Oh, right
25 MS. TRATT: here?	24	COMMISSIONER AKUTAGAWA: Fullerton.
	25	MS. TRATT: here?

1 COMMISSIONER AKUTAGAWA: Yeah. Okay. 2 MS. TRATT: It looks like --3 COMMISSIONER AKUTAGAWA: What's that --4 MS. TRATT: -- it is right here. 5 COMMISSIONER AKUTAGAWA: Oh, it's a park. Okay. 6 Okay. Thank you. It looks good. 7 CHAIR TOLEDO: Okay. Any concerns around these 8 changes? I'm looking around the room. All right. We 9 have general consensus to move forward with these. Let's 10 adopt these into our maps. Commissioner Kennedy? 11 COMMISSIONER KENNEDY: I don't fully understand 12 what's happening, because it looks like that proposed 13 change in Fullerton disappeared when the map zoomed back 14 out. 15 MS. TRATT: I can explain. So Jaime --16 CHAIR TOLEDO: Thank you. 17 MS. TRATT: -- and I had been working on different 18 computers. So as soon as we are moving on from, and I 19 have the approval of the Commission, I will export the 20 geographic files for the districts that we worked on. 21 Those will then get merged in with the plan that Jaime 22 has been working on in her districts. And that's why the 23 lines were two different colors. So I just turned that 24 off, because I think it was getting confusing for 25 Commissioners, but the -- the red lines are what was

276



1	proposed in Iteration T-1, and these changes will be
2	merged with the current plan, which is reflected in the
3	black lines.
4	COMMISSIONER KENNEDY: Okay. Thank you very much
5	for that explanation.
6	MS. TRATT: Yeah, absolutely.
7	CHAIR TOLEDO: Thank you. I guess, Commissioner
8	Akutagawa.
9	COMMISSIONER AKUTAGAWA: I'm sorry. I just wanted
10	to ask. I know I think sorry. It's getting late.
11	I think somebody asked this question, but I've got to
12	I think it didn't sink through. The section of Fullerton
13	that's across the 57 freeway that we did get some
14	feedback that that's part of, you know, some of the
15	student housing since there's a negative deviation,
16	does it make sense to just, kind of, pick up a few extra
17	people from that area and go across the 57 and pick up
18	some of those Cal State, Fullerton students as well, too?
19	MS. TRATT: So my
20	COMMISSIONER AKUTAGAWA: Or am I
21	MS. TRATT: understanding is that
22	COMMISSIONER AKUTAGAWA: looking at it wrong?
23	MS. TRATT: Oh, yeah. So my understanding is that
24	the negative deviation is moving population out of the
25	district that is already negative and so that would push

1	it beyond the legal limit of negative five percent
2	deviation.
3	COMMISSIONER AKUTAGAWA: Oh, you mean so if you
4	moved the that line East a little bit towards
5	Placentia, you would lose population? I thought we're
6	gaining population.
7	MS. TRATT: Jaime, could you confirm just what the
8	deviation on NOC, with these changes, are?
9	MS. CLARK: Yes, I can. Please, one moment. NOC,
10	with these changes, NOC is negative 4.2 percent, and that
11	is accomplished by, in the T-1 Plan, Lakewood being whole
12	with AD Gateway.
13	MS. TRATT: And what is the deviation of the LAOSB?
14	MS. CLARK: The LAOSB district, the deviation is
15	negative 4.75 percent.
16	COMMISSIONER AKUTAGAWA: Oh, okay. I thought I saw
17	it was something, like I saw a much smaller deviation,
18	so I thought there was space to pick up a few extra one
19	of those students into that district. Okay.
20	MS. TRATT: Yeah. So as I explained, Jaime and I
21	did try to move this portion of Fullerton into the NOC
22	district off-line
23	COMMISSIONER AKUTAGAWA: Uh-huh.
24	MS. TRATT: and without making population swaps
25	elsewhere, that would not be possible, without pushing

the deviation of LAOSB beyond negative five --1 2 COMMISSIONER AKUTAGAWA: Yeah. 3 MS. TRATT: -- percent. 4 COMMISSIONER AKUTAGAWA: Okay. All right. 5 CHAIR TOLEDO: Thank you --6 COMMISSIONER AKUTAGAWA: Thank you. 7 CHAIR TOLEDO: -- to the line drawers. Thank you 8 to --9 COMMISSIONER AKUTAGAWA: Okay. 10 CHAIR TOLEDO: -- Commissioner Akutagawa. We have general consensus on these changes. We're going to move 11 12 forward onto L.A. Again, thank you for all the work 13 Commissioner Akutagawa has done, here. It's been pretty 14 impressive. And thank you to the line drawers as well. 15 Now, back to Los Angeles and the refinement that was 16 done at the -- in the areas where Commissioner Sinay and 17 Jaime were working on. Let's take a look at some of the 18 proposals that we have to these lines. My understanding 19 is they do not significantly change any of the 20 deviations, or other criteria, so let's take a look. 21 Jaime? 22 MS. CLARK: That is correct. We moved this line 23 from 19th Street South to -- or excuse me. We moved it 24 from West 18th Street South to 19th Street, because 19th 25 Street intersects with Western Ave.

279



CHAIR TOLEDO: Okay.

2	MS. CLARK: And then moving North, the line follows
3	South Gaffey Street following the 110 North. That's the
4	only change to that boundary between ADSTHLA and
5	ADSTHBAY. And we included the rest of Wilmington
6	Neighborhood Council, including the disco finger (ph.)
7	we decided to call it so just to make Wilmington
8	Neighborhood Council more full. And again, this area was
9	fifty people in total.
10	CHAIR TOLEDO: Thank you. I just want to check in
11	with counsel on the compactness issue with regards to
12	that area right there.
13	MR. LARSON: Thank you, Chair.
14	CHAIR TOLEDO: I don't even know what to call it,
15	so
16	MR. LARSON: There was a name for it
17	(indiscernible).
18	CHAIR TOLEDO: the little line. The little neck,
19	that's what it is. Thank you.
20	MR. LARSON: Jaime, could you tell me again what
21	exactly that represents? That's part of the Wilmington
22	area.
23	MS. CLARK: That is part of Wilmington Neighborhood
24	Council. It follows the boundary of the City of Los
25	Angeles.

1	MR. LARSON: Okay. Yeah, I mean, there's a very
2	strong basis for that line, so I think you should be
3	comfortable with it.
4	CHAIR TOLEDO: Okay. No concern?
5	MR. LARSON: No.
6	CHAIR TOLEDO: Okay. Perfect. Any concerns with
7	these changes? Commissioner Kennedy?
8	COMMISSIONER KENNEDY: Thank you, Chair. Jaime,
9	just to the West of the 110 below that East, West
10	segment, is that a separate exactly is that a
11	separate neighborhood council area, or is that part of
12	the Harbor City Neighborhood Council area?
13	MS. CLARK: So I'm going to turn off the district
14	boundaries. This is part of Wilmington.
15	COMMISSIONER KENNEDY: Okay. I was just thinking
16	that we could clean up the line by including that, since
17	it's part of the district on the other side of the of
18	the neighborhood council on the other side of the 110.
19	Thank you.
20	MS. CLARK: I think that that causes the ADSTHBAY to
21	drop below the five percent deviation. That's something
22	Commissioner Sadhwani and I tried, also.
23	CHAIR TOLEDO: Thank you. So that was tried. And
24	we weren't able to achieve while being within
25	compliance requirements. Any other concerns about this
	arthors

	202
1	area? If not, I'm going to seek general consensus. I'm
2	seeing no concerns. Do we have general consensus on
3	these minor refinements? Yes, we do. Commissioner
4	Sinay?
5	COMMISSIONER SINAY: I just want to say, San Pedro,
6	yes, we split you again. But now but the two
7	harbors yeah, the two ports have been separated. So
8	we tried to do both. But we couldn't do both.
9	CHAIR TOLEDO: Thank you, all. This is this
10	looks like we have general consensus for this change.
11	And we'll move forward with the next area of priority.
12	And I have
13	MR. LARSON: Excuse me, Chair.
14	CHAIR TOLEDO: Yeah, Dale.
15	MR. LARSON: I'm sorry. Before we move on. Just
16	for clarification, that that the other neck, where it
17	says, "West Carson" on the right, that's all of the City
18	of Carson? That's a city boundary on the right there; is
19	that correct?
20	CHAIR TOLEDO: Line
21	MS. CLARK: So
22	CHAIR TOLEDO: Jaime, can you please
23	MS. CLARK: Yes. This is the boundary between the
24	City of Carson and the census-designated place of West
25	Carson

MR. LARSON: Okay.

2 MS. CLARK: -- and then further West, this is the 3 boundary between the City of Los Angeles and Torrance, 4 and the City of Los Angeles and Lomita. 5 MR. LARSON: Great. That's great. Thank you so 6 much. 7 CHAIR TOLEDO: Thank you, Mr. Larson. All right. 8 So with that, here are the priorities moving forward. So we have the San Fernando Valley, which is next, here in 9 10 Los Angeles. After that, we're shifting to the Central 11 Valley, where we're going to focus on the South Fresno 12 area. Then the Eastern Sierras. Then moving -- we're 13 going to move to the Bay area, where we'll focus on 14 Oakland -- minor changes and refinements in the Oakland area -- and then Redwood City. Vineyard is -- and 15 16 Vineyard as well. So those are the areas. So that's 17 the plan for tonight. Let's go to the South Fernando 18 Valley. Thank you. Jaime, can you take us to the San 19 Fernando Valley? 20 MS. CLARK: So on screen is the current iteration 21 for San Fernando Valley. For the South SFV iteration, it 22 shows Sunland-Tujunga with Northern parts of Glendale, 23 the entire City of Burbank, North Hollywood Neighborhood

- 24 Council, Greater Toluca Lake, Studio City out to Encino.
- 25 The Southern boundary of this is Mulholland and San

283



1 Fernando Valley.

2	Central SFV iteration includes Canoga Park out to
3	Lake Balboa. It includes Arleta, part of Pacoima, and
4	Mission Hills Neighborhood Council.
5	The East San Fernando Valley iteration includes
6	Granada Hills, Sylmar, the City of San Fernando, parts of
7	Pacoima, Foothill Trails District Neighborhood Council,
8	Sun Valley area, Greater Valley Glen I think this is
9	North Hollywood North and North Hollywood West and
10	then Van Nuys, that's North of Oxnard Street.
11	Finally, we have, in the Santa in the iteration
12	with Santa Clarita Valley, the parts of San Fernando
13	Valley. Included in this are Porter Ranch, Chatsworth,
14	West Hills, Woodland Hills, Tarzana, also including
15	Hidden Hills. And in Ventura County, Bell Canyon.
16	CHAIR TOLEDO: Thank you, Jaime. We'll open up to
17	the floor, where this is where we have virtually
18	significant community of interest testimony, both written
19	and via public testimony. Commissioner Sadhwani?
20	COMMISSIONER SADHWANI: Yeah. I don't have a plan,
21	here. I will say that. I think a couple of things,
22	maybe to get us started two options, perhaps.
23	One, we definitely heard from the Santa Clarita
24	folks that there might be more and I living in
25	this sort of in this area, I do think that there's

some (indiscernible) to this, right? That Sunland-1 2 Tujunga, going out that way -- and I believe we had made 3 this swap in -- I think it was our Congressional maps --4 makes more sense to run the district along the 210, 5 because that's a natural corridor, rather than having it 6 connect to Porter Ranch, Chatsworth, et cetera. 7 So I don't know if we want to do this live, or if we 8 want to work off-line on this. I think, overwhelmingly, 9 what we're hearing is, we created these maps, because we 10 had heard from communities on the ground that they wanted 11 to see us try, at least, to consolidate some of the 12 essential worker communities, some of -- you know, some 13 of the more working class components of the San Fernando 14 Valley. I think in attempting to do that, though, we've 15 set off some changes in this region that, clearly, folks 16 are responding to. And I'm wondering -- you know, Jaime, 17 maybe you can walk us through -- or I don't know if you 18 have, still, up the draft maps -- or we have them in 19 District Viewer -- I'm looking at them right now -- but 20 if there's -- if you have any thoughts or suggestions? 21 You've been working and reworking these areas. 22 A lot of what we might be able to do now, given 23 where we are -- I think one of the big changes was that 24 split in South Glendale, so now -- now, the Northern --25 you know, Glendale North of the 134, or thereabouts, is



1	in the San Fernando Valley, and that's a I'm guessing
2	a whole lot of population that we are having to contend
3	with, but it allowed us to keep certain COIs in Los
4	Angeles together.
5	I'm also just noting in the drafts that we're
6	working on, that there's some it looks like,
7	potentially, some wiggle room between the 210 district
8	and that district where Glendale currently is in. I
9	don't I'm guessing that it's too much population to
10	move it over. But I see that as, potentially, some
11	opportunities for us to make some swaps. But I would be
12	really curious to hear Jaime's thoughts on what's
13	possible in this area, without setting off ripple effects
14	throughout the rest of Los Angeles. And I feel like we
15	have done so much work, made so many refinements in L.A.,
16	that I really would prefer to try and localize these
17	changes to the greatest extent possible.
18	CHAIR TOLEDO: So a quick question for you,
19	Commissioner Sadhwani. What are the COIs that we'd be
20	prioritizing here, and which are the COIs that we'd be
21	deprioritizing? So I'm trying to understand the
22	rationale for these changes and just from the COI
23	testimony that we're getting, right?
24	COMMISSIONER SADHWANI: Yeah.
25	CHAIR TOLEDO: What are 'cause I mean, any



1	time we do this, we're balancing COIs and trying to
2	balance interests, and oftentimes I mean, we just need
3	to just have the conversation. What are we prioritizing,
4	and what are we deprioritizing? And so that's the
5	question on the table for the whole Commission to
6	understand because it's such a it's a
7	COMMISSIONER SADHWANI: Yeah.
8	CHAIR TOLEDO: such a interesting area, and we
9	should just need to talk through it, and to figure out
10	what it is we want to do.
11	COMMISSIONER SADHWANI: Yep. Did you want me to
12	respond to that?
13	CHAIR TOLEDO: Yeah. Oh, yes. Absolutely.
14	COMMISSIONER SADHWANI: Oh, sure. So I mean, I
15	think definitely maintaining that Central SFV. That was
16	originally the one where communities were being kept
17	together, I believe. I don't think that that changed
18	too changed slightly in terms of Van Nuys, I think,
19	from our draft map oh, it changed it little bit more
20	than that but more or less maintaining that in the
21	center part of the Central Valley.
22	And then I think the concern that we were hearing
23	is, like, having Sunland-Tujunga go all the way out to
24	Encino is really connecting very different kinds of
25	communities, and so I think reorienting maybe, even if

www.escribers.net | 800-257-0885

it continues to include Glendale, I think some of the 1 2 maps that folks have sent us would have that portion of Glendale still going further out into Tarzana and other 3 4 areas, which it's still pretty far, but I think, perhaps, 5 a little bit better. In any case, they're all more 6 suburban areas. 7 CHAIR TOLEDO: Um-hum. 8 COMMISSIONER SADHWANI: So I think some of that 9 reorienting that way. 10 CHAIR TOLEDO: Thank you. And then for Jaime, 11 there's another question to add to the many questions 12 that have been posed. Would these changes make a 13 difference -- impact the number of Asian, Latino, or 14 Black fifty percent or more -- greater -- it's fifty 15 percent or more majority districts? 16 MS. CLARK: Yeah. So thank you for that question. 17 And thanks for that input, Commissioner Sadhwani. 18 So compared to the draft, a big change in this area 19 is that, generally, North of 134, Glendale is included, 20 sort of, in this cluster of districts, and that really 21 changes populations, and it changes what districts -- but 22 to get -- you know, like, how districts fit together. 23 Also, just something that Commissioner Sadhwani had 24 noted previously, was that the 210, in this iteration, is 25 underpopulated, and my -- I know that what Sivan and



1	Commissioner Kennedy had worked on added some population
2	to 210. And I don't have that. I don't have that GIS
3	layer just yet coming from Sivan. But I know it's
4	coming. So I would I would just say that, right now,
5	we probably wouldn't want to add any population to the
6	210 district from these areas, because we don't know
7	precisely the percent deviations that's currently in
8	that in that district, so making changes really, in
9	general, to these districts would definitely change the
10	number of fifty percent or more Latino CVAP districts in
11	L.A. County. Absolutely.
12	CHAIR TOLEDO: Would that be a reduction, or an
13	increase?
14	MS. CLARK: It would be a reduction.
15	CHAIR TOLEDO: Thank you. Any other questions from
16	the floor? Commissioner Kennedy, Commissioner Vazquez,
17	Commissioner Sadhwani.
18	COMMISSIONER KENNEDY: Thank you, Chair. Three
19	things. First of all, I thought the other night, when we
20	were looking at this, I had asked that the South SFV
21	district extend North up to that horizontal line dividing
22	the 210 district from whatever that is. North of
23	that, is at the Antelope district. But that so that
24	the South SFV district go up and meet that horizontal
25	line.

www.escribers.net | 800-257-0885

CHAIR TOLEDO: Um-hum.

2	COMMISSIONER KENNEDY: Second I've lost that one.
3	The third thing is that and particularly if we can't
4	add any population to the 210 oh, it was it was I
5	agree with Commissioner Sadhwani that connecting Santa
6	Clarita through the 210, rather than on the West side
7	through Porter Ranch and Chatsworth, makes a whole lot
8	more sense.
9	And third is particularly if we can't add any
10	population to 210 right now the only underpopulated
11	district in the entire San Fernando Valley is this
12	Central SFV district. And I know that we have to be
13	careful of the LCVAP. So we are really in a very tight
14	corner here as far as what we can do. Thank you.
15	CHAIR TOLEDO: Thank you, Commissioner Kennedy.
16	Commissioner Vazquez?
17	COMMISSIONER VAZQUEZ: I'm going to move to a
18	different topic, so
19	CHAIR TOLEDO: Oh.
20	COMMISSIONER VAZQUEZ: this conversation should
21	continue.
22	CHAIR TOLEDO: Oh, okay. We'll call on you after we
23	finish this. Commissioner Akutagawa?
24	COMMISSIONER AKUTAGAWA: Sorry. I thought
25	Commissioner Sadhwani was next. I know that there was a

ecribers

1	lot of work trying to get to the fifty percent CVAP, but
2	we heard a lot of comments from a lot of people who, I
3	guess, seem pretty hoppy (phonetic) mad about some of the
4	combinations that we've made, and I guess the question
5	is since this is I hate to ask this, but I'm going
6	to ask this since this is not a VRA district, at fifty
7	percent, is that high enough anyways, or are we doing
8	more harm by trying to put together communities that
9	don't really belong together in pursuit of something that
10	may or may not be effective? And if not, is there
11	another way to make it work?
12	And I guess, you know, with what Commissioner
13	Kennedy was saying, maybe that will give us the kind
14	of the wiggle room that we need to reconstruct it, so
15	that we can create something that makes sense, but also
16	puts communities together that make sense, because it
17	sounded like I don't know by the way people were
18	identifying themselves that we heard from a pretty
19	diverse cross section of the San Fernando Valley, and
20	they valued their connections to their communities as
21	much as anything else, so I thought I'd just ask that
22	question.
23	CHAIR TOLEDO: Thank you. So let's reach out to Mr.
24	Larson.
25	MR. LARSON: Thank you, Chair. I just want to I
	ecribers

www.escribers.net | 800-257-0885

1	think you all know this. We've talked about this. But
2	we did not find that the third Gingles precondition was
3	met in this area. This is not an area where you have a
4	VRA obligation, so the you know, there is no, sort of,
5	is fifty percent enough? That's not a relevant question
6	to be asked here.
7	Instead, you guys are free to consider the COI and
8	put that you've received a and use the other criteria
9	for designing these districts.
10	CHAIR TOLEDO: Um-hum. Commissioner oh, Jaime,
11	and then Commissioner Vazquez after that.
12	MS. CLARK: Just one moment, please. Mr. Larson
13	took the words out of my mouth. Thank you.
14	CHAIR TOLEDO: Thank you. Commissioner Vazquez?
15	COMMISSIONER VAZQUEZ: Yeah, I was going to make,
16	more or less, the same observation as Mr. Larson.
17	CHAIR TOLEDO: Oh, thank you. Commissioner Taylor?
18	COMMISSIONER TAYLOR: Yeah. Thank you. Is there no
19	consideration to adding Sunland-Tujunga to the 210
20	district? Would that help to even out the numbers for
21	population? And it sort of meshes, I guess yeah
22	no even out the numbers for population that's the
23	similar communities. I think when you add that to the
24	district, it runs the gamut of social economic levels as
25	well. And there's a certain amount of synergy again

1	210 corridor with adding Sunland-Tujunga to the 210 and
2	taking it out of South SFV. It might open it up to
3	for some other considerations South of that location.
4	MS. CLARK: So thank
5	CHAIR TOLEDO: Jaime?
6	MS. CLARK: you thank you for that suggestion.
7	I am still and I'm sure it's coming soon I'm
8	looking for oh, I might've just gotten the GIS layer
9	from Sivan that would include the changes to the 210 that
10	Sivan and Commissioner Kennedy worked on together, so I
11	will load that. If you just give me one moment, please,
12	I will load that into the map, and then we can more
13	accurately assess the deviation of 210, based on those
14	changes. One moment.
15	CHAIR TOLEDO: Thank you, Jaime. You're the best.
16	You're all the best. Everyone's the best. Commissioner
17	Vazquez, while we're waiting.
18	COMMISSIONER VAZQUEZ: Yeah, I mean, this is now
19	relevant. I am still holding out hope to protect the
20	political interests of folks in historic Northeast L.A.
21	And I think, potentially, as Commissioner Taylor noted,
22	if there's room to move Sunland-Tujunga into the 210
23	district, in its new form, I would like to see if, at
24	least, Glendale could be kept whole part of the San
25	Fernando Valley district if that's possible.



1	And also, I just wanted to note just to refresh
2	my memory I went through and started reading some of
3	the COI testimony from Northeast Los Angeles and just
4	want to, again, remind myself and remind the rest of the
5	Commission that, prior to releasing our draft maps, we
6	heard quite a bit of conflicting testimony about the
7	region so I read a couple of COI testimonies that
8	said, Boyle Heights has nothing to do with K-Town. Do
9	not put us with K-Town. There were several that said,
10	please keep Boyle Heights and East L.A. together. Don't
11	put us with Eagle Rock. So there's were there's a
12	variety of perspectives in this community. Again,
13	because it's shifting so rapidly.
14	So I just wanted to note that I know that recently
15	we have we've heard the loud and clear the
16	testimony to separate Boyle Heights and East L.A., but
17	that's not been universal input throughout our process.
18	CHAIR TOLEDO: Thank you. And it's almost 10 p.m.
19	We still have to get through the Central Valley, Eastern
20	Sierra, and some minor refinements in the North
21	Northern California, Bay area. So I'm not so worried
22	about the Northern Bay area knock on wood or the
23	South Fresno changes, but I believe there will be a
24	discussion with regards to Vineyard and to the Eastern
25	Sierra, so the Inyo, Monyo (ph.), Mono district, so just



letting everyone know that, in terms of time management.
And here, in the office, we have thanks to
Commissioner Akutagawa we have some ice cream, so
we've been having an ice cream party a milkshake
party.
MS. CLARK: So I'm that's amazing that everyone
is having ice cream. I'm very happy for all of you.
And
CHAIR TOLEDO: We wish we
MS. CLARK: I
CHAIR TOLEDO: could give you some. If you were
here with us, we
MS. CLARK: And
COMMISSIONER FERNANDEZ: I'm not having any, Jaime.
MS. CLARK: we have been having some dessert over
here ourselves. And I wanted to let you know that I got
the file from Sivan. Thank you, Sivan. And added the
areas to the 210 corridor that Sivan and Commissioner
Kennedy had worked out had worked on and so now,
we're working with the appropriate percent deviation for
210.
So we have all of the information that we need to be
able to make changes to the San Fernando Valley based
districts. I if you wanted to start with something
similar to the draft map, and this is just I I think




1 one of the Commissioner's previously asked if I had any 2 suggestions. And so I can just walk through some high- 3 level suggestions. And this is kind of just based on, 4 you know, earlier in the meeting, we were in the meeting 5 I was listening to the feedback along with Commissioners	
3 level suggestions. And this is kind of just based on, 4 you know, earlier in the meeting, we were in the meeting	
4 you know, earlier in the meeting, we were in the meeting	
5 I was listening to the feedback along with Commissioners	
6 and noted that a number of callers mentioned that they	
7 liked the draft.	
8 So	
9 CHAIR TOLEDO: Uh-huh.	
10 MS. CLARK: that's why I just I was, like,	
11 okay, let's look at the draft. See what we could do now	
12 that the draft or, yeah. Just see what we can do now	•
13 In considering that this there is this part of	
14 Glendale that's included with San Fernando Valley stuff.	
15 And we can look at making Glendale whole, and I haven't	
16 taken a look at that quite yet.	
17 So that being said, what is up in green right now i	3
18 the draft. If you wanted to go back to something like	
19 the draft, then this, I think, would balance just in	
20 terms of population, the districts. So too I'll zoom	
21 in a little bit to the SFV district. You could add Nort	1
22 Hills. Like, going back to this and then adding North	
23 Hills and South SFV, again starting with the draft. And	
24 then, making this line at Oxnard for the POSO crowd. And	ł
25 also, I think for population, just extending East on	

ecribers

1 Oxnard and Valley Glen Council as a suggestion.

2	In the central SFV, if you start with the draft, if
3	you add Arleta and maybe Mission Hills, I think that that
4	would balance population. That might not be possible if
5	you want to include Toluca Lake with this area. And then
6	for the East SFV, if you start with the draft, it would
7	be similar. But of course, Arleta would not be in here.
8	And then, you could add the Glendale are also in this.
9	So those are just some suggestions, if you want to
10	start with the draft, and I think there would be wiggle
11	room.
12	CHAIR TOLEDO: All right. Let's hear from
13	Commissioner's and see what the thought thoughts are.
14	Commissioner Sadhwani, Fornaciari, Vazquez, Akutagawa,
15	recognizing that we are prioritizing some points over
16	others, and we need to articulate what those are.
17	Commissioner Sadhwani.
18	COMMISSIONER SADHWANI: Yeah. I think the changes
19	that Jaime is suggesting sound reasonable and just from a
20	processing point, I know we have other parts of the map
21	to get to. I think it if we can clarify what our
22	goals are here, and it I think to me, the goal is to
23	get closer back towards where we were before in terms of
24	our approach to San Fernando Valley. I think it's
25	reasonable to work offline on this so we can do those



1	other things and then come back to this area after
2	some some potential changes can be suggested.
3	CHAIR TOLEDO: Commissioner Fornaciari, Commissioner
4	Vazquez, Commissioner Akutagawa, and Le Mons.
5	COMMISSIONER FORNACIARI: Sure. Commissioner
6	Kennedy will remember this, but wasn't Hidden Hills in a
7	COG with Calabasas and those guys down there or am I
8	am I getting it mixed up? Wasn't it like a five city COG
9	down here?
10	UNIDENTIFIED SPEAKER: Yes.
11	COMMISSIONER FORNACIARI: And Hidden Hills was part
12	of it? So we have 10.2 percent is my calculation to play
13	with the spread around in those four districts. I'm
14	wondering if we could put the COG together.
15	CHAIR TOLEDO: Okay. Commissioner so that's one
16	priority. Put the COG together.
17	Commissioner Vazquez, and then Akutagawa, and then
18	Commissioner Le Mons.
19	COMMISSIONER VAZQUEZ: Yeah. My priority would
20	would be obviously to keep Glendale whole. I do think
21	Eagle Rock can and and probably should probably stay
22	with what is now GLENNLA. Also, if possible, I would
23	like to, sort of, reunify Silver Lake and Los Feliz with
24	the Hollywood or, I guess, westside district.
25	CHAIR TOLEDO: Uh-huh.



1	COMMISSIONER VAZQUEZ: But priority in order of
2	priority for me, it's Glendale whole out of GLENNLA and
3	then Silver Lake, Los Feliz, if possible.
4	CHAIR TOLEDO: Thank you, Commissioner Vazquez.
5	Commissioner Le Mons and then
6	COMMISSIONER VAZQUEZ: And it looks like Jaime had a
7	response maybe
8	CHAIR TOLEDO: Oh, I didn't hear her.
9	COMMISSIONER VAZQUEZ: to tell me that I'm crazy.
10	CHAIR TOLEDO: At this point, we're just trying to
11	gather priorities. But, so let's gather priorities and
12	see which and then we'll get a reaction from Jaime
13	after we have all the priorities.
14	Commissioner Le Mons, Commissioner Akutagawa?
15	COMMISSIONER LE MONS: Yeah, I'd have a priority for
16	Silver Lake being merged with West Hollywood. Also,
17	Toluca Lake with North Hollywood. Not yes, North
18	Hollywood. That's correct. That will be important,
19	because I know the visualization we just saw a moment
20	ago, there was a question that Jaime raised about those
21	two, so I think they should stay together as we make
22	whatever changes that we make. Thank you, Chair.
23	CHAIR TOLEDO: Thank you, Commissioner Le Mons.
24	Commissioner Akutagawa, then Commissioner Kennedy.
25	COMMISSIONER AKUTAGAWA: Yeah. Can I can I just



1	clarify? Is this the previous drafts or is this the
2	current changes that we had made that everybody hated?
3	MS. CLARK: This is actually really similar to the
4	iteration 12.04 and 12.06 that was approved by the
5	Commission and includes additionally in the City of
6	like, South of Mulholland in the City of Los Angeles.
7	Like, Plan T1, so it includes everything that we've been
8	working on today. And also, this is very similar to how
9	it has been the last couple days.
10	COMMISSIONER AKUTAGAWA: Okay. So it's
11	MS. CLARK: So this is the one everybody hated,
12	yeah.
13	COMMISSIONER AKUTAGAWA: Okay. I I just
14	checking. I I I just wanted to okay. One other
15	thing I wanted to just note, piggybacking on what
16	Commissioner Le Mons said. I think we got quite a bit of
17	co-testimony about NoHo being together with Van Nuys,
18	Valley Glenn, and Valley Village. So I I'll just note
19	that as a as something that was requested.
20	CHAIR TOLEDO: Thank you, Commissioner Akutagawa.
21	Commissioner Kennedy?
22	COMMISSIONER KENNEDY: Yeah. Thank you to
23	Commissioner Akutagawa for that last part. The other
24	part is in response to Commissioner Fornaciari, the Las
25	Virgenes-Malibu Council of Governments is Agoura Hills,



1	Calabasas, Hidden Hills, Malibu, and West Lake Village.
2	So it would seem that we might be doing folks in Hidden
3	Hills a favor if we were to group them with the other
4	members of their Council of Governments, if that's
5	possible. Thank you.
6	CHAIR TOLEDO: Great.
7	Anybody else with a priority? I'll just share mine.
8	Mine would be that we not make such a huge that we
9	if we make any changes, that it be localized to this area
10	and not beyond this area. And and that we try as much
11	as possible to respect working-class communities and to
12	keep them as whole as possible, as well as the rural
13	communities.
14	Let's see. Jaime, let's talk about opportunities,
15	challenges, and what you see what you're seeing at
16	this point since you've visualized this area many times.
17	MS. CLARK: Yeah. I think just responding to
18	responding, I guess, to some of the some of the
19	priorities that aren't that I think would not
20	necessarily be in just in this localized to San
21	Fernando Valley include so I guess, like, thinking
22	about the Glen North LA district, adding Glendale
23	taking Glendale out of that district. And also taking
24	Silver Lake and Los Feliz would definitely leave it
25	underpopulated. Additionally, just a reminder that we



1	looked just at adding Los Feliz to the West side district
2	and the West side district was
3	CHAIR TOLEDO: I think we lost Jaime. We'll wait a
4	couple more minutes. It looks like we're having
5	technical difficulties.
6	The next break is at 9:45. So it was at 9:45. I
7	think we have a little bit of wiggle room because we took
8	that nine-minute break. But because of the nine-minute
9	break, we're right around the fifteen-minute break.
10	So let's take the fifteen-minute break now while we
11	wait for Jaime to hop back on. And we'll be back in
12	fifteen minutes.
13	(Whereupon, a recess was held from 8:51 p.m.
14	until 9:00 p.m.)
15	CHAIR TOLEDO: Welcome back to the California
16	Citizen's Redistricting I'm saying foundation.
17	Commission. We're working on we're in the San
18	Fernando Valley working through some of the some
19	potential changes to their our districts here. We've
20	received so much community input regarding these maps.
21	And and some conflicting and some just wanting some
22	minor refinements, some wanting larger refinements.
23	Given that that we have two more large areas to
24	go to, I'm going to ask the Commissioner to take to
25	work with Jaime offline and to try to reconcile some of

1	this. Commissioner Vazquez has volunteered to work with
2	Jaime over the next thirty minutes and try to see if she
3	can bring forward some solutions to this, and we'll come
4	back in later today and see what we came up with.
5	But in the meantime, let's hit the road to the
6	Central Valley. We're going to journey up to the Central
7	Valley and go to South Fresno. Then we're going to talk
8	about INYO_MONO and then we're going to head up to
9	Oakland, Redwood City, and lastly, Vineyard. And then of
10	course, if when we have the Los Angeles information,
11	we'll come back to the San Fernando Valley.
12	Thank you. So let's hit the road to South Fresno.
13	And I believe that's Kennedy?
14	UNIDENTIFIED SPEAKER: Yeah, it is.
15	MS. WILSON: It is. Hello.
16	CHAIR TOLEDO: Hi, Kennedy. I haven't seen you all
17	day. We're excited to have you.
18	MS. WILSON: No, good night.
19	CHAIR TOLEDO: Good evening, good night.
20	COMMISSIONER TURNER: Thank you. Chair, I think I'd
21	asked for South Fresno.
22	CHAIR TOLEDO: You did.
23	COMMISSIONER TURNER: Okay. And I wanted to lift
24	up, again, the opportunity to unify some communities of
25	interest while maintaining, of course, the Latinx VRA



1 district.

2 CHAIR TOLEDO: Uh-huh.

COMMISSIONER TURNER: The request was to try and bring in old fig -- excuse me. Old fig area and college areas South of Willard, North of Shaw (phonetic). They gave very good direction.

7 CHAIR TOLEDO: Uh-huh.

8 COMMISSIONER TURNER: And then, also, bringing in the neighborhood West of 99 between Shaw, Ashland, and 9 10 Hayes. And then there was a secondary, because they both 11 have the same end answer, I'll say with the Kings-Tulare 12 area, putting (indiscernible) in the area, completely in 13 the district. However, in working through with Kennedy, 14 and Kennedy is on again to -- just in case we need to see 15 any of that, these are all things that we've tried to 16 accomplish before, and we were not successful in doing 17 They all lowered the Latina CVAP too far in areas so. 18 that -- where they were areas of VRA districts. And so 19 there was only area, Kennedy, I think that we were 20 actually able to kind of take a look at. I think that 21 was around the 99 neighborhood, if we want to take a look 22 at that. 23 MS. WILSON: Yes, of course. And --24 COMMISSIONER TURNER: Okay. It's late. I'm trying 25 to think. Were we even able to make that one work? Ι

cribers

1 think that's still lowered.

2	MS. WILSON: Yes, it still did lower the CVAP. And
3	so I can go ahead and show you that. But it was a
4	neighborhood that was going from East Shaw to Ashland
5	Avenue to North Hayes. And as far as Fresno is
6	concerned, it would also include because of how the
7	district is going down to West Shields, just for
8	contiguity. And so I can go ahead and just show everyone
9	what that looks like. Just quickly. So I'm going from
10	North Hays, Shaw, and including West Ashland Avenue. And
11	let me continue to grab this portion here. And get my
12	pending changes window up for you. Sorry about that, it
13	is not already there. And so as you can see, Fresno
14	the district Fresno, goes from a 1.58 percent deviation
15	to a 7.36 percent deviation.
16	So that, numbers wise, isn't possible to bring that
17	in. And then we go from a 53.07 percent Latino CVAP to a
18	52.53 percent Latino CVAP.
19	COMMISSIONER TURNER: Thank you.
20	Thank you. We could just keep looking. We looked
21	at at this area a couple of different ways to try and
22	be able to accomplish it. And it just did not work with
23	what the constraints that we had. So I just wanted to
24	show that because we've got several community of interest
25	testimony for this area and the kind of feeling that

305

www.escribers.net | 800-257-0885

ecribers

1	we're not paying attention for the Central Valley area.
2	We have looked at the Central Valley area and just
3	wanting to be able to show that.
4	So thank you, Kennedy.
5	CHAIR TOLEDO: Thank you, Commissioner
6	COMMISSIONER TURNER: (Indiscernible)
7	CHAIR TOLEDO: Turner for trying to unite some
8	COI's in this area. Although, it's so difficult now that
9	we have so many constraints and so many issues and and
10	we've balanced the issues here quite well, although not
11	perfectly as
12	COMMISSIONER TURNER: Yeah, there was there was
13	one other area. Kennedy, I don't know if we ever
14	showed
15	CHAIR TOLEDO: No.
16	COMMISSIONER TURNER: which was in the San
17	Joaquin area. There was also community of interest to
18	keep areas together. And I think August, Garden,
19	Stockton, Kennedy, and Morada, it was another area that
20	we were not able to balance in and of itself. I think we
21	were able to bring in Kennedy and not any of the other
22	areas and still keep the deviations that's required.
23	MS. WILSON: Yes. And we have August that we were
24	able to bring in and keep the deviations balanced.
25	However, adding Morada and Garden Acres was too much.




1 CHAIR TOLEDO: Uh-huh. 2 COMMISSIONER TURNER: Thank you. 3 MS. WILSON: As far as (indiscernible) --4 CHAIR TOLEDO: I feel like we made that change 5 already, right? 6 MS. WILSON: Correct. We made that change. 7 CHAIR TOLEDO: Oh, yeah. We made that yesterday. 8 Perfect. Or yeah, it was two days ago, but it feels like 9 yesterday. 10 Thank you so much Commissioner Turner and Kennedy. 11 That's amazing. 12 We're going to go on to now the Eastern Sierra. 13 Oh, Commissioner Akutagawa. Sorry, I didn't see 14 you. 15 COMMISSIONER AKUTAGAWA: Yeah. Just -- just a -- a 16 real quick question. I quess this is maybe a question 17 for -- I don't know who's on. It's Dale or Sal. Just in 18 terms of that, going back to that Fresno area, I believe 19 that there was kind of some joint community testimony for 20 that area. In terms of the VRA analysis, I know that it 21 was said once before that there -- there may be some 22 different voting patterns that are much more -- what is 23 it that they said? Unified voting patterns between not 24 only just the Latino community but Black and Asian 25 communities as well, too. If they were to be added in,



1	would that still be enough to ensure that the Latino
2	community can elect a candidate of their choice?
3	MR. LARSON: So are you I wouldn't I wouldn't
4	want to go we we do see some some crossover with
5	the Black community there. I wouldn't want to go, even
6	so much, you know, below that fifty-one percent in
7	Merced, Fresno. You know, if if there were some move
8	that instead of having the fifty-one and the fifty-three
9	and brought them both to say like say fifty-two, you
10	know, I think I'd support that at this point, and we
11	would go back and look at it more closely.
12	COMMISSIONER AKUTAGAWA: Oh, okay. Thank you.
13	Yeah, I forgot Merced, Fresno would just go down as well.
14	MR. LARSON: Yes.
15	COMMISSIONER AKUTAGAWA: I was just thinking about
16	just Fresno. So okay. Thank you. Thanks for the
17	reminder.
18	MR. LARSON: Uh-huh.
19	CHAIR TOLEDO: Thank you, Commissioner Akutagawa.
20	Seeing no other hands raised, we will move on to the
21	Sierra's, to the Eastern Sierra's. And I want to see who
22	that was. Let me see. That was Commissioner that was
23	actually a couple of that was quite a few
24	Commissioners that wanted to raise this issue.
25	Fernandez, Turner, Yee, others as well. Andersen.



	309
1	So let's let's Andersen has her hand raised.
2	Then Yee. And we do have a draft proposal from
3	Commissioner Yee, I believe.
4	So let's go, Commissioner Andersen.
5	MS. WILSON: Would you like me to pull that up? The
6	draft?
7	CHAIR TOLEDO: Yes, please.
8	MS. WILSON: Okay.
9	CHAIR TOLEDO: Please pull Commissioner Yee's draft
10	proposal. But in the meantime, let's hear from
11	Commissioner Andersen as well.
12	VICE CHAIR ANDERSEN: Great. I'm sorry. Is this
13	is this for the the Sierra's or Oakland?
14	CHAIR TOLEDO: My understanding is it's Inyo to
15	Amador County.
16	VICE CHAIR ANDERSEN: Okay.
17	CHAIR TOLEDO: But we'll see
18	VICE CHAIR ANDERSEN: Yeah. So okay. Well, I
19	haven't seen this but basically
20	CHAIR TOLEDO: It's posted in in our handouts.
21	Just for for the public. The public and for also for
22	all Commissioners, this was posted in the public earlier
23	today to to our handouts earlier today. And it should
24	be accessible to the public and to Commissioners.
25	VICE CHAIR ANDERSEN: Ahh. Well, yes, this is



1exactly what happened. The way to do that is Alpine,2Mono, and Inyo are about 33,000 or so versus Amador which3is about 36,000. And essentially, you would switch.4Take Amador out of, you know, the CALA_INYO and put5Alpine, Mono, and Inyo in. And so the swap for swap.6CHAIR TOLEDO: I think it7VICE CHAIR ANDERSEN: What happens there is8instead of those three counties essentially being9represented probably be chances are by someone in10Redding, they're now going to be represented by someone11in Fresno. So that's kind of a summary of that.12CHAIR TOLEDO: Thank you, Commissioner Andersen.13We will go to Commission and some of the I mean,14draft map to the Commission and some of the I mean,15I'm really hoping that you'll give us the rationale for16this and explain the reasoning for the changes given that17this is a plan that we've alls aid we can live with. So18know, as we go in through, I I just want to make sure19want to make sure that we're also providing rationale.20So and and certainly there's strong rationale for21this, as I've been seeing the COI testimony come in. So22Commissioner Yee and then Commissioner Fernandez after23that.24COMMISSIONER YEE: Thank you, Chair. Yes, so25Commissioner Fernandez and I did work on this plan that		
is about 36,000. And essentially, you would switch. Take Amador out of, you know, the CALA_INYO and put Alpine, Mono, and Inyo in. And so the swap for swap. CHAIR TOLEDO: I think it VICE CHAIR ANDERSEN: What happens there is instead of those three counties essentially being represented probably be chances are by someone in Redding, they're now going to be represented by someone in Fresno. So that's kind of a summary of that. CHAIR TOLEDO: Thank you, Commissioner Andersen. We will go to Commissioner Yee who will present his draft map to the Commission and some of the I mean, I'm really hoping that you'll give us the rationale for this and explain the reasoning for the changes given that this is a plan that we've all said we can live with. So know, as we go in through, I I just want to make sure want to make sure that we're also providing rationale. So and and certainly there's strong rationale for this, as I've been seeing the COI testimony come in. So Commissioner Yee and then Commissioner Fernandez after that. 20	1	exactly what happened. The way to do that is Alpine,
4 Take Amador out of, you know, the CALA_INYO and put Alpine, Mono, and Inyo in. And so the swap for swap. CHAIR TOLEDO: I think it VICE CHAIR ANDERSEN: What happens there is instead of those three counties essentially being represented probably be chances are by someone in Redding, they're now going to be represented by someone in Fresno. So that's kind of a summary of that. CHAIR TOLEDO: Thank you, Commissioner Andersen. We will go to Commissioner Yee who will present his draft map to the Commission and some of the I mean, I'm really hoping that you'll give us the rationale for this and explain the reasoning for the changes given that this is a plan that we've all said we can live with. So know, as we go in through, I I just want to make sure want to make sure that we're also providing rationale. So and and certainly there's strong rationale for this, as I've been seeing the COI testimony come in. So Commissioner Yee and then Commissioner Fernandez after that. COMMISSIONER YEE: Thank you, Chair. Yes, so	2	Mono, and Inyo are about 33,000 or so versus Amador which
Alpine, Mono, and Inyo in. And so the swap for swap. CHAIR TOLEDO: I think it VICE CHAIR ANDERSEN: What happens there is instead of those three counties essentially being represented probably be chances are by someone in Redding, they're now going to be represented by someone in Fresno. So that's kind of a summary of that. CHAIR TOLEDO: Thank you, Commissioner Andersen. We will go to Commissioner Yee who will present his draft map to the Commission and some of the I mean, I'm really hoping that you'll give us the rationale for this and explain the reasoning for the changes given that this is a plan that we've all said we can live with. So know, as we go in through, I I just want to make sure want to make sure that we're also providing rationale. So and and certainly there's strong rationale for this, as I've been seeing the COI testimony come in. So Commissioner Yee and then Commissioner Fernandez after that. COMMISSIONER YEE: Thank you, Chair. Yes, so	3	is about 36,000. And essentially, you would switch.
 6 CHAIR TOLEDO: I think it 7 VICE CHAIR ANDERSEN: What happens there is 8 instead of those three counties essentially being 9 represented probably be chances are by someone in 10 Redding, they're now going to be represented by someone 11 in Fresno. So that's kind of a summary of that. 12 CHAIR TOLEDO: Thank you, Commissioner Andersen. 13 We will go to Commissioner Yee who will present his 14 draft map to the Commission and some of the I mean, 15 I'm really hoping that you'll give us the rationale for 16 this and explain the reasoning for the changes given that 17 this is a plan that we've all said we can live with. So 18 know, as we go in through, I I just want to make sure 19 want to make sure that we're also providing rationale. 20 So and and certainly there's strong rationale for 21 this, as I've been seeing the COI testimony come in. So 22 Commissioner Yee and then Commissioner Fernandez after 23 that. 24 COMMISSIONER YEE: Thank you, Chair. Yes, so 	4	Take Amador out of, you know, the CALA_INYO and put
 VICE CHAIR ANDERSEN: What happens there is instead of those three counties essentially being represented probably be chances are by someone in Redding, they're now going to be represented by someone in Fresno. So that's kind of a summary of that. CHAIR TOLEDO: Thank you, Commissioner Andersen. We will go to Commissioner Yee who will present his draft map to the Commission and some of the I mean, I'm really hoping that you'll give us the rationale for this and explain the reasoning for the changes given that this is a plan that we've all said we can live with. So know, as we go in through, I I just want to make sure want to make sure that we're also providing rationale. So and and certainly there's strong rationale for this, as I've been seeing the COI testimony come in. So Commissioner Yee and then Commissioner Fernandez after that. COMMISSIONER YEE: Thank you, Chair. Yes, so 	5	Alpine, Mono, and Inyo in. And so the swap for swap.
 instead of those three counties essentially being represented probably be chances are by someone in Redding, they're now going to be represented by someone in Fresno. So that's kind of a summary of that. CHAIR TOLEDO: Thank you, Commissioner Andersen. We will go to Commissioner Yee who will present his draft map to the Commission and some of the I mean, I'm really hoping that you'll give us the rationale for this is a plan that we've all said we can live with. So know, as we go in through, I I just want to make sure want to make sure that we're also providing rationale. So and and certainly there's strong rationale for this, as I've been seeing the COI testimony come in. So Commissioner Yee and then Commissioner Fernandez after that. 	6	CHAIR TOLEDO: I think it
 9 represented probably be chances are by someone in 10 Redding, they're now going to be represented by someone 11 in Fresno. So that's kind of a summary of that. 12 CHAIR TOLEDO: Thank you, Commissioner Andersen. 13 We will go to Commissioner Yee who will present his 14 draft map to the Commission and some of the I mean, 15 I'm really hoping that you'll give us the rationale for 16 this and explain the reasoning for the changes given that 17 this is a plan that we've all said we can live with. So 18 know, as we go in through, I I just want to make sure 19 want to make sure that we're also providing rationale. 20 So and and certainly there's strong rationale for 21 this, as I've been seeing the COI testimony come in. So 22 Commissioner Yee and then Commissioner Fernandez after 23 that. 24 COMMISSIONER YEE: Thank you, Chair. Yes, so 	7	VICE CHAIR ANDERSEN: What happens there is
 Redding, they're now going to be represented by someone in Fresno. So that's kind of a summary of that. CHAIR TOLEDO: Thank you, Commissioner Andersen. We will go to Commissioner Yee who will present his draft map to the Commission and some of the I mean, I'm really hoping that you'll give us the rationale for this and explain the reasoning for the changes given that this is a plan that we've all said we can live with. So know, as we go in through, I I just want to make sure want to make sure that we're also providing rationale. So and and certainly there's strong rationale for this, as I've been seeing the COI testimony come in. So Commissioner Yee and then Commissioner Fernandez after that. COMMISSIONER YEE: Thank you, Chair. Yes, so 	8	instead of those three counties essentially being
11 in Fresno. So that's kind of a summary of that. 12 CHAIR TOLEDO: Thank you, Commissioner Andersen. 13 We will go to Commissioner Yee who will present his 14 draft map to the Commission and some of the I mean, 15 I'm really hoping that you'll give us the rationale for 16 this and explain the reasoning for the changes given that 17 this is a plan that we've all said we can live with. So 18 know, as we go in through, I I just want to make sure 19 want to make sure that we're also providing rationale. 20 So and and certainly there's strong rationale for 21 this, as I've been seeing the COI testimony come in. So 22 Commissioner Yee and then Commissioner Fernandez after 23 that. 24 COMMISSIONER YEE: Thank you, Chair. Yes, so	9	represented probably be chances are by someone in
12 CHAIR TOLEDO: Thank you, Commissioner Andersen. 13 We will go to Commissioner Yee who will present his 14 draft map to the Commission and some of the I mean, 15 I'm really hoping that you'll give us the rationale for 16 this and explain the reasoning for the changes given that 17 this is a plan that we've all said we can live with. So 18 know, as we go in through, I I just want to make sure 19 want to make sure that we're also providing rationale. 20 So and and certainly there's strong rationale for 21 this, as I've been seeing the COI testimony come in. So 22 Commissioner Yee and then Commissioner Fernandez after 23 that. 24 COMMISSIONER YEE: Thank you, Chair. Yes, so	10	Redding, they're now going to be represented by someone
We will go to Commissioner Yee who will present his draft map to the Commission and some of the I mean, I'm really hoping that you'll give us the rationale for this and explain the reasoning for the changes given that this is a plan that we've all said we can live with. So know, as we go in through, I I just want to make sure want to make sure that we're also providing rationale. So and and certainly there's strong rationale for this, as I've been seeing the COI testimony come in. So Commissioner Yee and then Commissioner Fernandez after that. COMMISSIONER YEE: Thank you, Chair. Yes, so	11	in Fresno. So that's kind of a summary of that.
draft map to the Commission and some of the I mean, I'm really hoping that you'll give us the rationale for this and explain the reasoning for the changes given that this is a plan that we've all said we can live with. So know, as we go in through, I I just want to make sure want to make sure that we're also providing rationale. So and and certainly there's strong rationale for this, as I've been seeing the COI testimony come in. So Commissioner Yee and then Commissioner Fernandez after that. COMMISSIONER YEE: Thank you, Chair. Yes, so	12	CHAIR TOLEDO: Thank you, Commissioner Andersen.
15 I'm really hoping that you'll give us the rationale for 16 this and explain the reasoning for the changes given that 17 this is a plan that we've all said we can live with. So 18 know, as we go in through, I I just want to make sure 19 want to make sure that we're also providing rationale. 20 So and and certainly there's strong rationale for 21 this, as I've been seeing the COI testimony come in. So 22 Commissioner Yee and then Commissioner Fernandez after 23 that. 24 COMMISSIONER YEE: Thank you, Chair. Yes, so	13	We will go to Commissioner Yee who will present his
16 this and explain the reasoning for the changes given that 17 this is a plan that we've all said we can live with. So 18 know, as we go in through, I I just want to make sure 19 want to make sure that we're also providing rationale. 20 So and and certainly there's strong rationale for 21 this, as I've been seeing the COI testimony come in. So 22 Commissioner Yee and then Commissioner Fernandez after 23 that. 24 COMMISSIONER YEE: Thank you, Chair. Yes, so	14	draft map to the Commission and some of the I mean,
17 this is a plan that we've all said we can live with. So 18 know, as we go in through, I I just want to make sure 19 want to make sure that we're also providing rationale. 20 So and and certainly there's strong rationale for 21 this, as I've been seeing the COI testimony come in. So 22 Commissioner Yee and then Commissioner Fernandez after 23 that. 24 COMMISSIONER YEE: Thank you, Chair. Yes, so	15	I'm really hoping that you'll give us the rationale for
18 know, as we go in through, I I just want to make sure 19 want to make sure that we're also providing rationale. 20 So and and certainly there's strong rationale for 21 this, as I've been seeing the COI testimony come in. So 22 Commissioner Yee and then Commissioner Fernandez after 23 that. 24 COMMISSIONER YEE: Thank you, Chair. Yes, so	16	this and explain the reasoning for the changes given that
<pre>19 want to make sure that we're also providing rationale. 20 So and and certainly there's strong rationale for 21 this, as I've been seeing the COI testimony come in. So 22 Commissioner Yee and then Commissioner Fernandez after 23 that. 24 COMMISSIONER YEE: Thank you, Chair. Yes, so</pre>	17	this is a plan that we've all said we can live with. So
20 So and and certainly there's strong rationale for 21 this, as I've been seeing the COI testimony come in. So 22 Commissioner Yee and then Commissioner Fernandez after 23 that. 24 COMMISSIONER YEE: Thank you, Chair. Yes, so	18	know, as we go in through, I I just want to make sure
21 this, as I've been seeing the COI testimony come in. So 22 Commissioner Yee and then Commissioner Fernandez after 23 that. 24 COMMISSIONER YEE: Thank you, Chair. Yes, so	19	want to make sure that we're also providing rationale.
22 Commissioner Yee and then Commissioner Fernandez after 23 that. 24 COMMISSIONER YEE: Thank you, Chair. Yes, so	20	So and and certainly there's strong rationale for
23 that. 24 COMMISSIONER YEE: Thank you, Chair. Yes, so	21	this, as I've been seeing the COI testimony come in. So
24 COMMISSIONER YEE: Thank you, Chair. Yes, so	22	Commissioner Yee and then Commissioner Fernandez after
	23	that.
25 Commissioner Fernandez and I did work on this plan that	24	COMMISSIONER YEE: Thank you, Chair. Yes, so
	25	Commissioner Fernandez and I did work on this plan that

www.escribers.net | 800-257-0885

1	you see now. And it is along the same lines, exact same
2	lines that Commissioner Andersen just described. So as
3	you'll recall, in our draft we had a very, very, very,
4	very, very large district. And all are from Inyo all the
5	way to the Oregon border. At some point we were talking
6	about that as a mountain district and so forth. But as
7	we thought about it more, it was really just just too
8	big, so, and just too far.
9	So the swap. The swap is moving Amador North in
10	exchange for keeping Inyo, Mono, and Alpine with
11	Calaveras, Tuolumne, Mariposa, Madera, and part of
12	Fresno. So with the COI testimony, did not find any COI
13	testimony about Amador and Calaveras specifically. There
14	was a handful of COI testimony about Amador and the other
15	adjacent counties, Calaveras, Tuolumne, Mariposa. So we
16	would be breaking that COI. But only in one county,
17	Amador, and keeping Amador whole is the important thing.
18	So then the NORCAL district is only from Amador up. It
19	is still very, very large, of course, but California is a
20	large state, but at least not all the way down to Inyo.
21	And all those counties are kept whole.
22	CHAIR TOLEDO: Thank you, Commissioner Yee. Just a
23	quick question for you and also for Kennedy. Were
24	were you able to keep the changes localized to the
25	Eastern Sierra's or were there other districts that you



1	had to take in in order to accomplish this goal?
2	MS. WILSON: Yeah. So CALA-INYO NORCAL and CALA-
3	INYO were the only two that were affected. It didn't go
4	into the ECA or into Sacramento at all.
5	CHAIR TOLEDO: Appreciate that.
6	COMMISSIONER YEE: And the deviation actually
7	improved slightly.
8	CHAIR TOLEDO: Wow, that's impressive.
9	COMMISSIONER YEE: Yeah.
10	CHAIR TOLEDO: I I see we're all becoming
11	geospatial experts now. Let's see. Let's reach out to
12	Commission Fernandez, then Akutagawa.
13	COMMISSIONER FERNANDEZ: Definitely not a GIS expert
14	as Jaime and Kennedy know. But I just wanted to respond
15	because I know, Chair, that you said that the prior or
16	the the current one we have we can all live with. And
17	I think the majority of us voiced concern about how long
18	this district was. So I can definitely this is more
19	palatable for me.
20	CHAIR TOLEDO: Uh-huh.
21	COMMISSIONER FERNANDEZ: And hopefully it is for the
22	rest of the Commission. And it was good that it was a
23	simple a simple change. So thank you, Commissioner
24	Yee, for that, too. And for Kennedy. Thanks.
25	CHAIR TOLEDO: Thank you. Yeah, certainly. We all



1	said we could live it. Certainly, we all have some
2	not all but some of us raised concerns about the
3	the the district. And hopefully this is a much more
4	compact district. Certainly, that's a key criteria.
5	Commissioner Akutagawa, Andersen, Sadhwani.
6	COMMISSIONER AKUTAGAWA: Yeah. First off, I just
7	want to say thank you for the work on this. And and
8	I I feel better about it especially because we did
9	hear some testimony today that that that did
10	express some of the preferences. So I think that that
11	was helpful. We were just trying to be, as we have been
12	all along, responsive.
13	I just have a question in terms of the testimonies
14	that we've heard about the Native American tribes up in
15	the North Coast. You had mentioned that all the counties
16	were kept whole. So was can you maybe speak to a
17	little bit about how you managed to keep Siskiyou whole
18	and still also meet the needs of the Karuk Tribe, as well
19	as the other tribes that are in that area.
20	COMMISSIONER YEE: Right. So the Yurok are still
21	whole and Del Norte and Humboldt. The Karuk, we had
22	actually gotten some changes in testimony. And I don't
23	know if I can call on Commissioner Kennedy. Perhaps he
24	tracked that more closely than anyone.
25	CHAIR TOLEDO: Yes. So

www.escribers.net | 800-257-0885

COMMISSIONER YEE: But this does reflect the latest 1 2 COI testimony we received, even though it does not 3 include that corner of Humboldt. They requested to take 4 it out so that they would have a presence in both 5 districts basically. 6 CHAIR TOLEDO: Thank you. And I -- I can respond to 7 that. So the Karuk Tribe which we discussed, that -- on 8 Saturday. And we had to make difficult decisions. You 9 know, the first priority would have been to have their --10 their reservation with the coast. They also said that if 11 we couldn't do that, they at least wanted the portion of 12 the district and Humboldt County -- to remain with 13 Humboldt County as they have a strong connection with --14 with Humboldt County as well. 15 So that we were able to honor the compromise. Ιt 16 essentially was a compromise and provide them with --17 with what they needed. It wasn't their first choice, but 18 it was their second choice. 19 Commissioner Andersen, Commissioner Sadhwani. 20 VICE CHAIR ANDERSEN: Yeah, I was just going to --21 actually, a little bit back on the Alpine, Inyo, Mono. I 22 was hoping to hear from them today because it is sort of, 23 you know, their trade with Amador. I was hoping to hear 24 from in each -- each of those specific areas. A lot of 25 people are, like, well, I don't like the way it looks,



but I always like to go with who's being affected. 1 2 And unfortunately, I did not see that today. So but 3 this -- those, you know, that -- you heard why we did 4 that. So -- and it was a straightforward one swap for, 5 you know, those three for that one. But -- and -- and I 6 was at -- talking about another -- the next topic so --7 CHAIR TOLEDO: So let me just clarify with that. 8 VICE CHAIR ANDERSEN: -- I'll --9 CHAIR TOLEDO: So that was -- we did not hear from 10 them in public testimony. So they didn't not call in and we didn't receive too much feedback in written form. 11 12 That -- I just wanted to make sure --13 VICE CHAIR ANDERSEN: That -- that's --14 CHAIR TOLEDO: -- that the public understood what 15 was meant. All right. 16 VICE CHAIR ANDERSEN: Yeah. 17 CHAIR TOLEDO: Thank you, Commissioner Andersen. 18 And you had one more point I think you were going to 19 make. 20 VICE CHAIR ANDERSEN: Oh, that's for the next -- the 21 Vineyard --22 CHAIR TOLEDO: Oh. 23 VICE CHAIR ANDERSEN: -- and the -- this area. So 24 just to --25 CHAIR TOLEDO: Oh, oh, oh. Thank you.

315

www.escribers.net | 800-257-0885

cribers

1	So let's go to Commissioner Sadhwani.
2	COMMISSIONER SADHWANI: Yes, thanks. I I
3	apologize because there were so many additional drafts
4	that folks worked on that I haven't had a chance to
5	really wrap my head around all of them. In this one, in
6	general, I'm comfortable moving in this direction and
7	that long, huge district never sat well with me. But I
8	also had on my priority list the Vineyard issue. Does
9	this change, pulling in these counties such as Calaveras,
10	Amador, et cetera? Does that limit our options to make
11	changes in the to bring Vineyard in with Elk Grove?
12	Му
13	CHAIR TOLEDO: Yeah.
14	COMMISSIONER SADHWANI: understanding is we were
15	looking at some of those counties as potential swaps.
16	CHAIR TOLEDO: So Commissioner Fernandez had
17	initially raised that issue so we'll
18	COMMISSIONER FERNANDEZ: Yeah.
19	CHAIR TOLEDO: go to her.
20	COMMISSIONER FERNANDEZ: Yeah. It it doesn't
21	impact that. I I did not it's something to talk
22	about, for sure, but I have a new version that I worked
23	with Kennedy on that kind of just stayed within the
24	SSAC_STANIS, and Elk Grove, and the Stockton kind of. So
25	I did not write my version did not include Calaveras,



1	and Tuolumne, and Mariposa. However, that's something
2	that we should discuss based on the testimony that we
3	heard today. And also that has been if if you've been
4	able to read the COI in our database, there's been
5	feedback on that as well.
6	CHAIR TOLEDO: Thank you.
7	VICE CHAIR ANDERSEN: Yeah, I was
8	CHAIR TOLEDO: So yeah, and Vineyard is the next
9	area to be discussed. And then, after that we will be
10	going to to the Bay Area. No, because because of
11	the I'm going based on who is the line drawer to
12	are assigned to the things as opposed to, like, regions.
13	So so where are we right now? Commissioner
14	Andersen, and then Fernandez, and then we'll we'll hit
15	other well, then we'll find if we'll see if we have
16	general consensus on these two districts first.
17	VICE CHAIR ANDERSEN: Great. Thank you, Chair. I
18	just want to say something that's today we have, and I
19	hope for all the people who are still with us, or may not
20	have heard that or anything. We had a great thing happen
21	today that made me proud to be a Californian. The people
22	in the hills of Amador, Calaveras, Tuolumne heard that
23	their neighbor in Sacramento had trouble. The Vineyard,
24	they really wanted to be in. And they all kind of, you
25	know, I don't know if they did this together or what, but



1	many of them called in and said, hey, you know, in the
2	little foothills here, we've got stuff in common with the
3	guys in the valley and Stanislaus. So why not, you know,
4	take our area? And you know, that just shows you what
5	kind of people we have here in this state; it's not in
6	their economic interests, but it helps their neighbor.
7	And so they, you know, they offered that up, which I
8	really want to bring bring forward and say thank you
9	very much. I I don't know unfortunately if they
10	realize the amount they'd have to give up, but it was the
11	intent there, and I just think that's wonderful. Thank
12	you.
13	CHAIR TOLEDO: Well, we love to see neighborly love.
14	All right. So where are we? We are with
15	Commissioner Fernandez.
16	COMMISSIONER FERNANDEZ: No, I'm sorry. I was just
17	going to I was up for the Vineyard. So let's do this
18	(indiscernible).
19	CHAIR TOLEDO: Okay. So let's see if we have
20	general consensus on these two districts. These are Inyo
21	to Amador and then the the larger NORCAL district.
22	Any concerns with these districts?
23	COMMISSIONER YEE: Inyo I mean, Inyo, Mono,
24	Alpine for Amador.
25	CHAIR TOLEDO: Thank you. Thank you.

www.escribers.net | 800-257-0885

319 COMMISSIONER YEE: Yeah. 1 2 CHAIR TOLEDO: Appreciate the clarification. Commissioner Sadhwani? 3 4 COMMISSIONER SADHWANI: Yeah. I -- I mean, like I 5 said, yes but so I -- I -- my final yes on this is -- is 6 going to be in conjunction with the conversation about 7 Vineyard. Because I want to see where we're going to go 8 in that direction. So yeah --9 CHAIR TOLEDO: So what --10 COMMISSIONER SADHWANI: -- let's keep moving but 11 yes. 12 CHAIR TOLEDO: So you can live with us but we're --13 but also, we're going to talk about Vineyard and that may 14 change some -- some --15 COMMISSIONER SADHWANI: Yes. 16 CHAIR TOLEDO: Okay. 17 COMMISSIONER SADHWANI: I could live with a huge 18 long one that's what, the size of Kentucky or whatever? 19 CHAIR TOLEDO: Yeah. 20 COMMISSIONER SADHWANI: I could live with that too. 21 CHAIR TOLEDO: Yeah. I think we all did. We all 22 said we could, but we didn't particularly like it. 23 All right. So let's go to Vineyard, Sacramento. 24 MS. WILSON: And shall I go to Vineyard keeping this 25 change?



CHAIR TOLEDO: Let's -- for now, since we have 1 2 general consensus, let's keep the change and let's go to 3 Vineyard and see -- see changes out there. Potential 4 changes out there. 5 MS. WILSON: Okay. Thank you, Chair. Oh, am I 6 done? I'm going --7 CHAIR TOLEDO: You are. You are up. 8 MS. WILSON: Yes, right? Okay. I'm going. Okay. 9 And --10 CHAIR TOLEDO: Actually, you -- it's you and Commissioner Andersen who raised this issue so --11 12 MS. WILSON: Yeah. 13 CHAIR TOLEDO: -- we'll -- we'll have 14 conversation --15 MS. WILSON: Okay. 16 CHAIR TOLEDO: -- and discussion. 17 VICE CHAIR ANDERSEN: All right. Thank you. It --18 if you recall, I believe it was on Thursday we tried to 19 take a journey on bringing Vineyard and -- and it 20 honors -- what we're trying to do is honor the diversity 21 of Sacramento and the many cultural communities. 22 We heard from the -- our Asian, Punjabi, Hmong, and 23 Black communities and revolving around the schools, 24 family, college, and business. And when we talked about 25 this on Thursday, initially the Commission wanted to try



1	to keep all of the changes within Sacramento County. And
2	initially, we had gone into Folsom, but after thinking
3	about that, that's a very inappropriate place to be
4	pulling or population from because that is a suburb
5	community. And as you can see from the the district
6	below, the STANIS district below, it's a rural community.
7	So I went back and what Kennedy so this was my
8	iteration for today, but I'm thinking we might go back to
9	the one I had on Thursday because right now, in order to
10	keep everything self-contained somewhat within Sacramento
11	County and STANIS, what I ended up having to do was cut
12	Vineyard. As you can tell, I cut Vineyard at Excelsior
13	and Excelsior East of Excelsior is more of a
14	acreage there there are homes but it's more of
15	homes on acreage, so it's not that compact, condensed
16	community.
17	And then the only other area that was somewhat self-
18	contained was what we call Laguna West.
19	So Kennedy, if you move over to the West and that
20	is not a rural area. It's very condense. I think the
21	population was like 10,000. It's it's connected to
22	it is part of Elk Grove and the reason I drew the line
23	there is there is, like, a train track. So there is a
24	separation and they do call themselves Laguna West versus
25	Laguna. But however, based on the testimony today, I



1 oh, and then also what -- to come up with some more of 2 the population that we needed to make up for the negative 3 ten percent is we went into the STANIS and the San 4 Joaquin -- oops. Where are you? There. Thank you. 5 There we go. 6 The STANIS and the Stockton and what we did -- what 7 I did was take some of the unincorporated areas of some 8 of the communities that were already in the STANIS, such 9 as Lathrop and Manteca and then also Ripon. So we -- so 10 I cut across some of those areas to come up with the 11 population that we needed. But however, what I'm 12 wondering is based on the feedback that we received 13 today, I believe it would be more appropriate to pull 14 some of the communities from the neighbors and 15 potentially Calaveras maybe, Or maybe Amador. I'm not 16 sure. I looked up some of the towns instead of --17 instead of from Elk Grove that is a suburb of -- of 18 Sacramento. 19 And also, if possible, trying to keep Vineyard whole 20 also. So that's -- that's kind of the question that I 21 want to bring forward is which option do we want to go 22 with? Do we want to go with combining some suburban 23 communities with this rural district or go with the input 24 that we received not only in public input today verbally, 25 but also in our communities of interest in our database.



1 We also have some feedback there	regarding pulling
2 maybe just like, maybe, Coppe:	ropolis. And if you were
3 to turn on the terrain, you could	d see that not all of it
4 is foothills. There is some val	ley agricultural areas in
5 there as well.	
6 So before I we start mak:	ing changes, Chair,
7 should we I mean, my my red	commendation would be to
8 go with some of the more rural as	reas which makes sense.
9 CHAIR TOLEDO: So let's heat	r from Andersen and
10 Akutagawa and then we'll start lo	ooking at potential
11 locations.	
12 Commissioner Andersen, Akuta	agawa, and then
13 VICE CHAIR ANDERSEN: Thank	you, Chair. Yes, you
14 know, I	
15 CHAIR TOLEDO: and Turne:	r.
16 VICE CHAIR ANDERSEN: whe	en I when I heard that
17 offer today, I had a look at act	ually the area that was
18 suggested which was from the Don	Pedro Reservoir which is
19 actually at the is essentially	y at the Tuolumne-
20 Mariposa border, up through Coppe	eropolis, and I believe
21 essentially following all the way	y that up past Ione in
22 Amador.	
23 And because Commissioner Tu:	rner Commissioner
24 COMMISSIONER FERNANDEZ: Fe	rnandez.
25 VICE CHAIR ANDERSEN: Fe:	rnandez, thank you.

It is late.

T	It IS Tate.
2	You know, she's right. That is the flatter portion
3	of and so it is even valley area. However, and I'm
4	looking at the numbers and I correct me if this is
5	not this is as it was wrong, but Vineyard is like
6	44,000 people. And because of the numbers, which they
7	were, basically all of that had to come from someplace
8	else
9	CHAIR TOLEDO: Uh-huh.
10	VICE CHAIR ANDERSEN: because there wasn't enough
11	play anywhere. And unfortunately, the numbers in Amador,
12	Calaveras, and Tuolumne together are, like, 144,000. And
13	so basically, you'd have to take a third of each of those
14	counties. So you would you'd go much further in or
15	now, if considering Amador has actually moved away,
16	Calaveras is 45,000 people. So you'd basically have to
17	take the entire county and it's you know, that's why I
18	was saying when I I really appreciated that offer. It
19	was wonderful, but I don't think they realized the
20	numbers of how how large Vineyard is. Because, you
21	know, that's they don't think that way. Their entire
22	county is that size. So while I think we should have a
23	look at it, I think we'll be a bit, like I think we'll
24	be a bit taken aback
25	CHAIR TOLEDO: Okay.

	525
1	VICE CHAIR ANDERSEN: by how much we lose.
2	Because it isn't the valley then at all. It's really
3	CHAIR TOLEDO: Thank you. Thank you, Commissioner
4	Andersen.
5	And just because it's almost we're only a
6	couple and hour and so away from midnight a little
7	bit longer, but about an hour and a half from midnight,
8	I'm going to enforce a one-minute rule.
9	Kristian, if you could help me.
10	And so that we can get through all of the the
11	conversation. So all right.
12	Commissioner Akutagawa and then Turner, Fernandez,
13	and others.
14	COMMISSIONER AKUTAGAWA: I would like to see if
15	there's a way forward where more rural communities can be
16	put together. They I think we've heard lots of
17	testimony that rural communities want to stay together.
18	Just a question, and I don't know if it was possible
19	to do this. I think we heard quite a bit of COI
20	testimony from the Punjabi Sikh community, saying that
21	they wanted Manteca, Ripon, and I forgot. There was
22	one more. They wanted it to they wanted to either be
23	with Stockton
24	PUBLIC COMMENT MODERATOR: Thirty seconds.
25	COMMISSIONER AKUTAGAWA: or Stanislaus. So did
	a loribars

325

www.escribers.net | 800-257-0885

ecribers

	520
1	the numbers just not work, because they said they didn't
2	want to be with Lodi. So and they're with Lodi.
3	CHAIR TOLEDO: I think we can I think there'll be
4	a response to that as we go through.
5	Commissioner Turner, then Commissioner Fernandez.
6	COMMISSIONER TURNER: Yeah. I'm just wanting I
7	just wanted to say I am really glad that we're exploring
8	this. And while we're working it out, if we can also
9	look at Little Pocket. I'd like to see where that is to
10	see if we can bring that in with Vineyard as we're trying
11	to make this work.
12	CHAIR TOLEDO: And that community is called Little
13	Pocket?
14	COMMISSIONER TURNER: Yes.
15	CHAIR TOLEDO: Okay. Thank you.
16	Let's I have it on my list.
17	Commissioner Fernandez, then Commissioner Akutagawa.
18	COMMISSIONER FERNANDEZ: Yes, thank you, Chair. I
19	just wanted to respond and say that my my
20	recommendation isn't to just take from the Calaveras or
21	the Foothills. I also would still recommend that we take
22	some of the unincorporated areas in the Stockton area.
23	So that's going to it's not the entire extra five
24	percent will have to come from the Foothills community.
25	So I was trying to minimize that as well.



1	CHAIR TOLEDO: Thank you, Commissioner Fernandez.
2	Did did I hear you correctly that you have a
3	visualization for this version that or that you're
4	working on a visualization?
5	COMMISSIONER FERNANDEZ: So I have a quasi-
6	visualization and fortunately, Kennedy did take a
7	snapshot of what was presented on Thursday. So that
8	would be for the Sac-Elk Grove, West Sac, and Placer,
9	what that impact would be. And then then we would
10	take the information from this iteration that shows where
11	we would go into the unincorporated areas. And then we
12	would actually have to go into the Foothills to to
13	pick up more.
14	So it's we're close. Very close. I just
15	wasn't I didn't know we were going to go this
16	direction.
17	CHAIR TOLEDO: Got it. So it sounds like we're
18	very, very close.
19	VICE CHAIR ANDERSEN: Uh-huh.
20	CHAIR TOLEDO: Commissioner Akutagawa and
21	Fornaciari.
22	COMMISSIONER AKUTAGAWA: Yeah. Just real quick, I
23	wanted to also lift up I think is what Commissioner
24	Turner was referring to. There's some Black communities
25	in Sacramento that wanted to make sure that their COI was



1	going to be met. I also wanted to lift up that there is
2	an Afghan refugee community in Arden-Arcade and
3	Carmichael. And that's been also something that's been
4	part of COI testimony, and I know currently right now
5	they're separate. I don't know if there's a way a
6	path forward to bring them together. But just wanted to
7	bring that up too. Thank you.
8	CHAIR TOLEDO: Thank you.
9	So I do want to hear from Kennedy. But before that,
10	let's hear from Commissioner Fornaciari, and then after
11	that Kennedy to see what she what her thoughts are
12	on on all of these ideas about about putting
13	this aligning these interests and these COI's.
14	Commissioner Fornaciari.
15	COMMISSIONER FORNACIARI: Yeah. Just a couple
16	comments. As Commissioner Fernandez said, it's going to
17	have to be a balance of maybe a little bit of of
18	those Foothill counties. A little bit of probably I
19	mean, the East Vineyard. You know, we saw feedback that
20	East Vineyard is less populated. And I'll just offer,
21	Manteca and Lathrop are not rural communities. They
22	are
23	PUBLIC COMMENT MODERATOR: Thirty seconds.
24	COMMISSIONER FORNACIARI: They are highly populated
25	communities. So this is not a fully rural district

anyway and so balancing those trade-offs with
PUBLIC COMMENT MODERATOR: Fifteen seconds.
COMMISSIONER FORNACIARI: is reasonable.
CHAIR TOLEDO: Thank you, Commissioner Fornaciari.
Now Kennedy, can you tell us about reasonable trade-
offs and how we can put this district together without
causing too much of an architectural challenge?
MS. WILSON: So if you are okay with taking from
Amador and Calaveras, that is what we did have last time.
And you know, before there wasn't as much agreement on
it, but this is exactly what we had last time, and we
were able to balance it with taking from Amador and
Calaveras.
And I'm just putting in Commissioner Fernandez's
old the plan from from Thursday because I didn't
have it with your new changes from CALA_INYO and NOR_CAL.
So I'm not putting that in. I just am doing the last
district and then we'll be able to see oh, my
apologies. Let me go back on that. But I'm going to put
that in. But if we are able to take from Amador and
Calaveras, that is what balanced it before.
CHAIR TOLEDO: Does this district that we haven't
highlighted, did that include the Little Pocket
community?
MS. WILSON: So let's take a look because I know

that the Pocket area is right here where exactly Little 1 Pocket is. You know, I don't have, like, a neighborhood 2 layer. But as you can see, the Pocket area is here. I 3 4 would assume Little Pocket to be -- I -- somewhere over here. But -- so this is Little Pocket. 5 6 CHAIR TOLEDO: Oh, you found it. That's excellent. 7 MS. WILSON: So there's the big pocket and this is 8 the Little Pocket. So we could explore bringing this area in from Riverside Boulevard inwards. 9 10 CHAIR TOLEDO: Thank you. 11 All right. So let's see. Hands up. We have 12 Fernandez, Turner, Andersen. 13 Okay. Okay, Fernandez just has it up in case we 14 need her. So Turner and then Andersen. 15 16 COMMISSIONER TURNER: Yeah, did we -- Commissioner 17 Fernandez and Commission, did we look at moving Arden-18 Arcade from West Sac into West Placer to free up some 19 space? 20 COMMISSIONER FERNANDEZ: Arden-Arcade from -- I'm 21 sorry. One more time. 22 COMMISSIONER TURNER: Uh-huh. Arden-Arcade, moving 23 it from West Sac --24 COMMISSIONER FERNANDEZ: Oh. 25 COMMISSIONER TURNER: -- into Placer.



www.escribers.net | 800-257-0885

cribers

COMMISSIONER FERNANDEZ: Yes, it was -- the 1 2 population is too high. It is -- if you look on our sheet of the -- what is that sheet you gave us? 3 4 CHAIR TOLEDO: The reference? 5 COMMISSIONER FERNANDEZ: Yeah. It's one of the 6 higher --7 COMMISSIONER TURNER: Yeah. 8 COMMISSIONER FERNANDEZ: It's 95,000. Yeah. And 9 then Carmichael that is right next to it is 80,000. So 10 it was -- it was too high to move from one to the other. 11 CHAIR TOLEDO: Thank you so much. 12 Let's see. Commissioner Turner. Oh, you just went. 13 Commissioner Andersen. 14 VICE CHAIR ANDERSEN: Thank you. Yeah, with the 15 idea of --16 CHAIR TOLEDO: (Indiscernible). 17 VICE CHAIR ANDERSEN: -- trying to minimize how much 18 of the Gold Country we take, can you go ahead and get 19 those -- you know, the -- the unincorporated areas, you 20 know, say between Mather and Vineyard? You know, 21 actually put that into the rural area and the other one 22 on the West side of the -- yeah. Just a little further 23 South from where you are right now. 24 MS. WILSON: Sorry. I was looking at doing the 25 Little Pocket edition.

VICE CHAIR ANDERSEN: So --1 2 MS. WILSON: And then I --3 CHAIR TOLEDO: Oh. 4 MS. WILSON: -- if that's okay to -- or I don't --5 VICE CHAIR ANDERSEN: Okay. 6 MS. WILSON: You --7 VICE CHAIR ANDERSEN: I missed that. 8 MS. WILSON: -- were talking. 9 VICE CHAIR ANDERSEN: Little Pocket is going to move 10 into Sac, Elk Grove? 11 MS. WILSON: Yes, which I was going to also say it's 12 at a 4.84 percent so I can see what the numbers will do. 13 But that is --14 CHAIR TOLEDO: Okay. Let's highlight Little Pocket. 15 MS. WILSON: And one moment please. Bless you. 16 CHAIR TOLEDO: Jane. 17 VICE CHAIR ANDERSEN: Actually, it was my daughter. 18 So taking in the Little Pocket, one MS. WILSON: 19 block group here, it is -- it does put the Sac, Elk Grove 20 at a 5.1 deviation, which I'm not entirely sure if you 21 are 100 percent happy with the boundaries here. But we 22 could move these around a slight bit if you want to bring 23 Little Pocket in. 24 CHAIR TOLEDO: And Commissioner Fernandez, then 25 Commissioner Andersen.

1 COMMISSIONER FERNANDEZ: Okay. 2 Kennedy, can you zoom out just a little bit, please? 3 A little bit more. I'd like to see the bottom of this 4 district. Okay, can you move -- okay. Can you highlight 5 what the Sac -- okay. That's the Sac, Elk Grove. Part 6 of it too, right there where you -- go back. Right 7 there. We could potentially move that part out and put 8 it into the STANIS. Or I guess we could also --9 PUBLIC COMMENT MODERATOR: Thirty seconds. COMMISSIONER FERNANDEZ: -- put it into the -- the 10 11 West Placer. But that section right there that is 12 unincorporated. You see what I'm talking about? 13 MS. WILSON: Yes. 14 VICE CHAIR ANDERSEN: That was the area -- yes, that 15 was the area --16 COMMISSIONER FERNANDEZ: Yeah. 17 VICE CHAIR ANDERSEN: -- that I was hoping would go 18 to STANIS. 19 COMMISSIONER FERNANDEZ: Yeah. 20 VICE CHAIR ANDERSEN: And also the one down 21 between -- I guess it's Freeport and Elk Grove. That 22 chunk on the West side, that unincorporated area, to 23 minimize how much the Gold Country we take. 24 COMMISSIONER FERNANDEZ: Okay. Okay, I'm just going 25 to let you know that's sixty people, but we can do that.



1	VICE CHAIR ANDERSEN: Yeah. Well, I know. It
2	could could be the same area in the hills.
3	MS. WILSON: So if I do do you want to proceed
4	forward with bringing in Little Pocket? I would have to
5	make that change first.
6	COMMISSIONER FERNANDEZ: I would like to see it and
7	then
8	CHAIR TOLEDO: Can we have consensus of on
9	visualizing this? Yes. Okay, let's get it done and
10	let's find the swap. All right. Usually I prefer having
11	a place to swap first.
12	COMMISSIONER FERNANDEZ: There's a neck problem.
13	CHAIR TOLEDO: But we'll find something. Yeah,
14	there I see the neck.
15	COMMISSIONER FERNANDEZ: There's a neck, Dale. Did
16	you see the neck?
17	MS. WILSON: So I will go ahead in this
18	incorporated area. Would you like it with the South Sac
19	STANIS or West Placer Sac?
20	COMMISSIONER FERNANDEZ: I would like it with the
21	STANIS to try to minimize the impact, please. I believe
22	that's what Commissioner Andersen also mentioned.
23	CHAIR TOLEDO: Okay. Let's highlight that area of
24	all fifty people who live there.
25	COMMISSIONER AHMAD: Chair, can I

334



1	CHAIR TOLEDO: Yes, Commissioner Ahmad.
2	COMMISSIONER AHMAD: jump in?
3	CHAIR TOLEDO: So sorry, Commissioner Ahmad.
4	COMMISSIONER AHMAD: Ah, no worries. No worries. I
5	just I know we're moving along this exploration of
6	committing this change, but can I hear some reasoning as
7	to why this wouldn't be added to West Placer.
8	COMMISSIONER FERNANDEZ: Okay. The reason that
9	it does make sense to add to West Placer but we're also
10	going to have a negative ten percent in the district
11	right next to it, so we're trying to minimize cutting
12	into the foothill counties as much as possible.
13	COMMISSIONER AHMAD: And and when you say the
14	district right next to it, which one are you referring
15	to?
16	COMMISSIONER FERNANDEZ: It's the STANIS. It's the
17	Istan (phonetic) STANIS
18	COMMISSIONER AHMAD: The one with Wilton?
19	COMMISSIONER FERNANDEZ: Yes. Uh-huh.
20	COMMISSIONER AHMAD: Oh, okay. Okay. I just
21	COMMISSIONER FERNANDEZ: And that's all still part
22	of like, Wilton is still part of Sacramento County as
23	well.
24	CHAIR TOLEDO: Okay. But we do need population in
25	there. So let's let's commit this change because

335



1	there's literally I believe a hundred people. Oh,
2	let's do the unincorporated area below that as well.
3	COMMISSIONER FERNANDEZ: Right. To the Vineyard.
4	CHAIR TOLEDO: That that white space right
5	there
6	COMMISSIONER FERNANDEZ: Yes.
7	CHAIR TOLEDO: with probably another 200 people.
8	And let's find some numbers.
9	COMMISSIONER FERNANDEZ: Sorry. And while we're
10	doing that, there is that an unincorporated area
11	between Rancho Cordova and Folsom? I was just wondering
12	if you could grab that maybe too? But I don't know
13	exactly what it is.
14	CHAIR TOLEDO: All almost 500 people.
15	MS. WILSON: Yeah. So
16	CHAIR TOLEDO: There's I think there's a little
17	space right underneath it, too, near Vineyard.
18	MS. WILSON: And oh, yes, here. And it does
19	bring you to a 4.92. Still a little high but that does.
20	CHAIR TOLEDO: But it's it it makes we'll
21	take a let's we'll take it.
22	MS. WILSON: Okay. I will commit that change.
23	CHAIR TOLEDO: And then what's the next change
24	you're going to propose, Commissioner Fernandez?
25	COMMISSIONER FERNANDEZ: There's a little bit of

1 unincorporated area between Folsom and Rancho. I -- I 2 don't know if there's any population there honestly, but 3 we could try --4 CHAIR TOLEDO: Okay. Let's highlight it and --5 let's highlight it and put it in. 6 MS. WILSON: Okay. I will do. One moment. 7 CHAIR TOLEDO: Thank you. 8 And if we can start looking for places that actually 9 have more population, that would be helpful. We'll do it 10 but -- seventeen. One person. It's okay. It'll make 11 the lines look pretty (indiscernible). 12 COMMISSIONER FERNANDEZ: Yeah, there's only -- I 13 would recommend just keeping it how it is. 14 CHAIR TOLEDO: I guess -- so let -- let's -- let's 15 not accept this change because it makes our lines look 16 less. So in order to -- so I'm trying to figure out the 17 goal. What's our goal here --18 COMMISSIONER FERNANDEZ: So --19 CHAIR TOLEDO: -- in terms of how many people we 20 need --21 COMMISSIONER FERNANDEZ: Right. So --22 CHAIR TOLEDO: -- (indiscernible)? 23 VICE CHAIR ANDERSEN: -- the goal now -- so I -- I 24 guess the Sac-Elk Grove District. So if we go down to 25 the STANIS, right? That -- that's probably about ten --

337



oh, it's negative 9.56. 1 2 So Kennedy, the -- the one I sent today. The 3 iteration I sent today had picked up some of the 4 unincorporated areas in Stockton. So could you please 5 try to -- yes. With the French Camp and then right --6 oh, yeah. There you go. 7 MS. WILSON: They are taken in. 8 COMMISSIONER FERNANDEZ: Oh, you already did? Okay. 9 So then --10 MS. WILSON: Yeah. 11 COMMISSIONER FERNANDEZ: -- we've got negative 9.56 12 to find in the --13 CHAIR TOLEDO: I guess --14 COMMISSIONER FERNANDEZ: Oh, I'm sorry. One more 15 thing. If we want, we can cut into Vineyard into East of 16 Excelsior because that -- that is --17 CHAIR TOLEDO: Okay. 18 COMMISSIONER FERNANDEZ: Yeah. 19 CHAIR TOLEDO: Let's cut Vineyard. 20 COMMISSIONER FERNANDEZ: Yeah. 21 CHAIR TOLEDO: All right. East of Excelsior. Let's 22 see how many people are there. 23 COMMISSIONER FERNANDEZ: Yeah, and then just --24 yeah. Thank you. 25 CHAIR TOLEDO: All right. Thank you.

www.escribers.net | 800-257-0885

338

1 COMMISSIONER FERNANDEZ: All the way to Grant Line 2 Road --3 CHAIR TOLEDO: Excellent. 4 COMMISSIONER FERNANDEZ: -- please. Thank you, 5 Kennedy. 6 CHAIR TOLEDO: Let's share the pain --7 MS. WILSON: So I see Excelsior here, so just this 8 portion here of Vineyard? CHAIR TOLEDO: And anything that's required for 9 10 contiguity --11 COMMISSIONER FERNANDEZ: All the way down to Grant 12 Line please. 13 MS. WILSON: And that's in Elk Grove? COMMISSIONER FERNANDEZ: Yes. 14 15 MS. WILSON: Okay. So down to -- I believe here's 16 Grant Line. Okay. One moment. 17 CHAIR TOLEDO: Thank you. And let's hear folks in 18 the queue. 19 So Andersen, Akutagawa, and Sinay, while we're 20 highlighting this area -- oh, it's highlighted. So how 21 many people are here? We have about a 1,000, almost 22 2,000 people. All right. So let's commit this change. 23 And let's find another place to find population. 24 COMMISSIONER FERNANDEZ: Can I just make a 25 recommendation? I would also include -- you see right



1	there, Kennedy, on the yeah. Grant Line, yeah. Thank
2	you.
3	CHAIR TOLEDO: Thank you. That's let's I'm
4	looking around. It looks like we have consensus on this
5	so let's take it. And we still need about 8,000 more
6	people, if I remember correctly. Nope? Okay. How many
7	more do we need? So let's figure out how many we need.
8	In the meantime, let's hear from Andersen and Akutagawa.
9	Kennedy, can you speak to how many folks we need?
10	VICE CHAIR ANDERSEN: We'd love 20,000.
11	CHAIR TOLEDO: Okay. We need a lot. So let's find
12	a large community to cut. I'm going to I'm accepting
13	ideas from the floor.
14	COMMISSIONER FERNANDEZ: I would I would consider
15	maybe I can't even pronounce it.
16	VICE CHAIR ANDERSEN: Copperopolis.
17	COMMISSIONER FERNANDEZ: Copperopolis? Thank you.
18	It's really cool looking though, I'm just going to tell
19	you, the name.
20	VICE CHAIR ANDERSEN: You can have it.
21	CHAIR TOLEDO: All right. So let's hear from
22	Commissioner Andersen, Commissioner Akutagawa, and
23	Commissioner Kennedy as we start finding as we're
24	looking for 20,000 people to put into this district.
25	Commissioner Andersen.



	341
1	VICE CHAIR ANDERSEN: As I said, 20,000 people's a
2	lot. Yeah, Calaveras has the entire county is 35,000.
3	Tuolumne has 53,000.
4	CHAIR TOLEDO: Uh-huh.
5	VICE CHAIR ANDERSEN: Yeah. And and you're
6	you're taking, basically, you know, the chunk of the
7	the Gold Country and putting it in the in the valley.
8	Yeah, I'd I I I'm not sure. I mean, you can
9	take a lot a lot of people to to get there. You'd
10	probably have to go all the way up to Murphys and cross
11	all the way through that down to Buck Meadows which is
12	essentially the Gold Country.
13	That's where all the cities area. That's where
14	the
15	PUBLIC COMMENT MODERATOR: Thirty seconds.
16	VICE CHAIR ANDERSEN: Sonora, and the
17	actually, there's that, you know, that cool train thing
18	there. That's a it's a really neat area. But
19	CHAIR TOLEDO: Okay. Thank you. Any other
20	communities you'd suggest we cut?
21	COMMISSIONER FERNANDEZ: Yeah. I think if you just
22	try to connect it. Thank you.
23	CHAIR TOLEDO: We're at 24,000 people. And this
24	is I believe this is something that we looked at
25	earlier. It was very similar to what we looked at on



1 Saturday. 2 Commissioner Andersen --3 COMMISSIONER FERNANDEZ: And it -- oh. 4 CHAIR TOLEDO: Oh, no. Go ahead. Sorry. 5 COMMISSIONER FERNANDEZ: I was just going to say 6 right now it's at negative 3.44, but if we can maybe try 7 to minimize it for the -- yeah. 8 CHAIR TOLEDO: Okay. 9 COMMISSIONER FERNANDEZ: So now -- that's be great. 10 CHAIR TOLEDO: So if we can keep it to the required 11 number. 12 And then Andersen, Akutagawa, Kennedy, and Ahmad, 13 and Turner. 14 MS. WILSON: I'm sorry. What would you -- what 15 cities or -- would you like me to remove? Or what would 16 you like me to remove from, so I know where to start 17 or --18 COMMISSIONER FERNANDEZ: How big is Copperopolis? 19 I'm going to get that. Oh, it's 3,400. That might be too much. Uh-huh. Okay, yeah. I -- how about, like, 20 21 around that area, if you can get rid of that? That would 22 be great. Thank you so much. 23 VICE CHAIR ANDERSEN: Actually, again, it --24 Calaveras is the capital of -- the city is the capital of 25 a county. Maybe if you could give that back.



1 CHAIR TOLEDO: That's a good compromise, 2 Commissioner Andersen. Let's give that back and find 3 another community. Oh, it has been given back and --4 MS. WILSON: Rancho -- this is Rancho Calaveras. 5 VICE CHAIR ANDERSEN: Oh, yeah. I -- sorry. I -- I 6 see that now, thank you. 7 CHAIR TOLEDO: So we -- we have the population we 8 need to get into compliance. I'm going to let --9 VICE CHAIR ANDERSEN: Actually --10 CHAIR TOLEDO: Uh-huh. 11 VICE CHAIR ANDERSEN: -- could we see the terrain 12 which might help us in terms of where the line goes? 13 CHAIR TOLEDO: Absolutely. 14 Kennedy, can we see the terrain please? 15 And it does look like it's in the valley area. And 16 some -- of course, it's reaching the mountains. 17 Commissioner Andersen? 18 VICE CHAIR ANDERSEN: Yeah. Actually, you know, if 19 we could maybe -- excuse me. Pull it back up into Amador 20 a little bit and -- and go down -- down the -- you can 21 see sort of there's a slight ridge just West of 22 Copperopolis, if you could kind of go down that slice. 23 CHAIR TOLEDO: Thank you. That -- that's helpful. 24 Let's try to find population down. We'll take 25 population from wherever we can get it. Thanks for that

343



1 solution, Commissioner Andersen.

2	Commissioner Akutagawa?
3	COMMISSIONER AKUTAGAWA: I I looked at the I
4	guess, the PDF of the Afghan community, and they don't
5	take up all of Arden-Arcade and they don't take up all of
6	Carmichael. I'm wondering, Commissioner Fernandez, is
7	there a possibility that we could split Arden-Arcade,
8	Carmichael, and then maybe push it into that West
9	PLACER_SAC District, and then maybe even push part of
10	Rancho Cordova into this? That might make picking up
11	some of that population easier?-
12	CHAIR TOLEDO: I think we have the population,
13	right? No?
14	COMMISSIONER FERNANDEZ: Oh wait. No, we have the
15	population already.
16	CHAIR TOLEDO: Yeah. We've met population numbers.
17	COMMISSIONER FERNANDEZ: Oh, I see. Yeah. So maybe
18	after we do this one, if you want to go back up that'd be
19	great.
20	CHAIR TOLEDO: Okay. Let's see. I think we have
21	population here. I'm going to reach out to Commissioner
22	Ahmad, and then Turner, and then we'll have a
23	conversation about next steps.
24	COMMISSIONER AHMAD: Thank you, Chair. I just have
25	a question that I think I need clarity on.

	345
1	
	CHAIR TOLEDO: Uh-huh.
2	COMMISSIONER AHMAD: Right now, SAC_STANISLAUS, sits
3	at negative 9.21 as on the map prior
4	CHAIR TOLEDO: Uh-huh.
5	COMMISSIONER AHMAD: before these proposed
6	changes. And then Elk Grove, SAC Elk Grove, which is
7	behind the chart now, once that there you go, sits at
8	4.57. Why are we not trying to balance between those two
9	districts?
10	CHAIR TOLEDO: Commissioner Fernandez and others,
11	please answer please respond.
12	COMMISSIONER FERNANDEZ: Right. Initially, my
13	proposal was to do that, but as I was mentioning, the
14	part of Elk Grove that I would cut out is a very it's
15	part of the suburb areas. And we did hear input today
16	from the community as well as submitted through our in
17	our database, that they would prefer that to be with
18	to give up some of the Foothill communities and have the
19	suburb areas of the Sacramento area in their district
20	because the district is more rural.
21	CHAIR TOLEDO: So we're to keep rural communities a
22	whole.
23	COMMISSIONER AHMAD: So this is based off COI?
24	CHAIR TOLEDO: and trying to keep some of the
25	urban communities out of the rural areas, is what you're



saying. You're prioritizing the rural over the urban 1 2 areas? I'm just -- is that -- did I get that correctly? 3 Okay. The -- so that's the explanation and rationale. 4 Commissioner Andersen, then Commissioner Turner. 5 VICE CHAIR ANDERSEN: Yeah. Thank you. Could I --6 I'd really like to pare it down to as little as possible. 7 Like, if we could give, particularly above Copperopolis, 8 I think you kind of cut into half a city in -- actually 9 in that very area. And then even if we could give the --10 we have Rancho Calaveras, the other town next to it. You 11 know, if we could give that back. Any -- up by Plymouth, 12 if we could trim that area back, too. I mean, you're 13 giving over Ione, so I just -- I'm trying to keep up --14 MS. WILSON: (Indiscernible). 15 VICE CHAIR ANDERSEN: Go ahead. 16 MS. WILSON: Oh, sorry. When I give back Valley 17 Springs, it goes to a negative 5.26. 18 VICE CHAIR ANDERSEN: Okay. 19 CHAIR TOLEDO: So it looks like we -- deviation --20 we'd be out of deviation. 21 MS. WILSON: And that one here, this was a block, a 22 census block, that does have unfortunately a kind of 23 funky shape. But this one --24 VICE CHAIR ANDERSEN: Oh. 25 MS. WILSON: -- block, you know, the smallest unit

www.escribers.net | 800-257-0885

cribers

1	we can click from, it doesn't go into Copperopolis. It
2	actually is right on the edge of that city. But it does
3	make that contiguous unless I were to get rid of this
4	bottom part.
5	VICE CHAIR ANDERSEN: Oh, I see what you're saying.
6	And that's alone that doesn't do it. No, it's still
7	5.26.
8	MS. WILSON: I would have to add back Valley Springs
9	in which I could add back Valley Springs and get rid of
10	this down here.
11	VICE CHAIR ANDERSEN: Well yeah. I'm not sure on
12	that one. I you know, it yeah, I guess if you
13	have if you're adding Valley Springs, you know, you
14	might as well give the rest of that little bit back.
15	Although, I well, except I think, you know, there,
16	we're giving up keeping flat in, and taking hills out
17	so.
18	CHAIR TOLEDO: Thank you. Again, this is
19	VICE CHAIR ANDERSEN: That (indiscernible)
20	CHAIR TOLEDO: I think this is a compromise so.
21	MS. WILSON: I could try doing Copperopolis over
22	Valley Springs or choosing one of them. I'm not sure if
23	that will do it, but taking Copperopolis out, and then
24	putting Valley Springs in. I mean
25	CHAIR TOLEDO: So

1MS. WILSON: so yeah. One of those has to go2to meet the deviation.3CHAIR TOLEDO: All right. Let's hear from the4floor. So we've heard from Fernandez, Andersen. Let's5hear from Turner, Sinay, and Kennedy.6COMMISSIONER TURNER: Thank you, Chair. I was7wondering, Kennedy, can we zoom out, so we can see what8this district is looking like? And is there between9Stanislaus, Riverbank oh, okay. No, the other10district, we're already under as well. Okay. Thank you.11CHAIR TOLEDO: Thank you so much. Let's hear from12Commissioner Sinay, then Commissioner Kennedy,13Commissioner Sadhwani.14COMMISSIONER SINAY: So we had received input a15couple of times from the Rancho Cordova. Yeah, that one16city saying you can split us a little so that you can get17it done. Is there a reason why we're not doing what the18Mayor I think it was the Mayor. Commissioner19Akutagawa had brought it up before.20CHAIR TOLEDO: That's a good question. Rancho21Cordova, the mayor asking to be split. So Commissioner22Fernandez, can you please respond?23COMMISSIONER FERNANDEZ: He wasn't asking to be24split.25CHAIR TOLEDO: Oh.		540
 CHAIR TOLEDO: All right. Let's hear from the floor. So we've heard from Fernandez, Andersen. Let's hear from Turner, Sinay, and Kennedy. COMMISSIONER TURNER: Thank you, Chair. I was wondering, Kennedy, can we zoom out, so we can see what this district is looking like? And is there between Stanislaus, Riverbank oh, okay. No, the other district, we're already under as well. Okay. Thank you. CHAIR TOLEDO: Thank you so much. Let's hear from Commissioner Sinay, then Commissioner Kennedy, Commissioner Sadhwani. COMMISSIONER SINAY: So we had received input a couple of times from the Rancho Cordova. Yeah, that one city saying you can split us a little so that you can get it done. Is there a reason why we're not doing what the Mayor I think it was the Mayor. Commissioner Akutagawa had brought it up before. CHAIR TOLEDO: That's a good question. Rancho Cordova, the mayor asking to be split. So Commissioner Fernandez, can you please respond? COMMISSIONER FERNANDEZ: He wasn't asking to be split. 	1	MS. WILSON: so yeah. One of those has to go
 floor. So we've heard from Fernandez, Andersen. Let's hear from Turner, Sinay, and Kennedy. COMMISSIONER TURNER: Thank you, Chair. I was wondering, Kennedy, can we zoom out, so we can see what this district is looking like? And is there between Stanislaus, Riverbank oh, okay. No, the other district, we're already under as well. Okay. Thank you. CHAIR TOLEDO: Thank you so much. Let's hear from Commissioner Sinay, then Commissioner Kennedy, Commissioner Sadhwani. COMMISSIONER SINAY: So we had received input a couple of times from the Rancho Cordova. Yeah, that one city saying you can split us a little so that you can get it done. Is there a reason why we're not doing what the Mayor I think it was the Mayor. Commissioner Akutagawa had brought it up before. CHAIR TOLEDO: That's a good question. Rancho Cordova, the mayor asking to be split. So Commissioner Fernandez, can you please respond? COMMISSIONER FERNANDEZ: He wasn't asking to be split. 	2	to meet the deviation.
 hear from Turner, Sinay, and Kennedy. COMMISSIONER TURNER: Thank you, Chair. I was wondering, Kennedy, can we zoom out, so we can see what this district is looking like? And is there between Stanislaus, Riverbank oh, okay. No, the other district, we're already under as well. Okay. Thank you. CHAIR TOLEDO: Thank you so much. Let's hear from Commissioner Sinay, then Commissioner Kennedy, Commissioner Sadhwani. COMMISSIONER SINAY: So we had received input a couple of times from the Rancho Cordova. Yeah, that one city saying you can split us a little so that you can get it done. Is there a reason why we're not doing what the Mayor I think it was the Mayor. Commissioner Akutagawa had brought it up before. CHAIR TOLEDO: That's a good question. Rancho Cordova, the mayor asking to be split. So Commissioner Fernandez, can you please respond? COMMISSIONER FERNANDEZ: He wasn't asking to be split. 	3	CHAIR TOLEDO: All right. Let's hear from the
 COMMISSIONER TURNER: Thank you, Chair. I was wondering, Kennedy, can we zoom out, so we can see what this district is looking like? And is there between Stanislaus, Riverbank oh, okay. No, the other district, we're already under as well. Okay. Thank you. CHAIR TOLEDO: Thank you so much. Let's hear from Commissioner Sinay, then Commissioner Kennedy, Commissioner Sadhwani. COMMISSIONER SINAY: So we had received input a couple of times from the Rancho Cordova. Yeah, that one city saying you can split us a little so that you can get it done. Is there a reason why we're not doing what the Mayor I think it was the Mayor. Commissioner Akutagawa had brought it up before. Cordova, the mayor asking to be split. So Commissioner Fernandez, can you please respond? COMMISSIONER FERNANDEZ: He wasn't asking to be split. 	4	floor. So we've heard from Fernandez, Andersen. Let's
<pre>7 wondering, Kennedy, can we zoom out, so we can see what 8 this district is looking like? And is there between 9 Stanislaus, Riverbank oh, okay. No, the other 10 district, we're already under as well. Okay. Thank you. 11 CHAIR TOLEDO: Thank you so much. Let's hear from 12 Commissioner Sinay, then Commissioner Kennedy, 13 Commissioner Sadhwani. 14 COMMISSIONER SINAY: So we had received input a 15 couple of times from the Rancho Cordova. Yeah, that one 16 city saying you can split us a little so that you can get 17 it done. Is there a reason why we're not doing what the 18 Mayor I think it was the Mayor. Commissioner 19 Akutagawa had brought it up before. 20 CHAIR TOLEDO: That's a good question. Rancho 21 Cordova, the mayor asking to be split. So Commissioner 22 Fernandez, can you please respond? 23 COMMISSIONER FERNANDEZ: He wasn't asking to be 24 split.</pre>	5	hear from Turner, Sinay, and Kennedy.
 8 this district is looking like? And is there between 9 Stanislaus, Riverbank oh, okay. No, the other 10 district, we're already under as well. Okay. Thank you. 11 CHAIR TOLEDO: Thank you so much. Let's hear from 12 Commissioner Sinay, then Commissioner Kennedy, 13 Commissioner Sadhwani. 14 COMMISSIONER SINAY: So we had received input a 15 couple of times from the Rancho Cordova. Yeah, that one 16 city saying you can split us a little so that you can get 17 it done. Is there a reason why we're not doing what the 18 Mayor I think it was the Mayor. Commissioner 19 Akutagawa had brought it up before. 20 CHAIR TOLEDO: That's a good question. Rancho 21 Cordova, the mayor asking to be split. So Commissioner 22 Fernandez, can you please respond? 23 COMMISSIONER FERNANDEZ: He wasn't asking to be 24 split. 	6	COMMISSIONER TURNER: Thank you, Chair. I was
 9 Stanislaus, Riverbank oh, okay. No, the other 10 district, we're already under as well. Okay. Thank you. 11 CHAIR TOLEDO: Thank you so much. Let's hear from 12 Commissioner Sinay, then Commissioner Kennedy, 13 Commissioner Sadhwani. 14 COMMISSIONER SINAY: So we had received input a 15 couple of times from the Rancho Cordova. Yeah, that one 16 city saying you can split us a little so that you can get 17 it done. Is there a reason why we're not doing what the 18 Mayor I think it was the Mayor. Commissioner 19 Akutagawa had brought it up before. 20 CHAIR TOLEDO: That's a good question. Rancho 21 Cordova, the mayor asking to be split. So Commissioner 22 Fernandez, can you please respond? 23 COMMISSIONER FERNANDEZ: He wasn't asking to be 24 split. 	7	wondering, Kennedy, can we zoom out, so we can see what
10 district, we're already under as well. Okay. Thank you. 11 CHAIR TOLEDO: Thank you so much. Let's hear from 12 Commissioner Sinay, then Commissioner Kennedy, 13 Commissioner Sadhwani. 14 COMMISSIONER SINAY: So we had received input a 15 couple of times from the Rancho Cordova. Yeah, that one 16 city saying you can split us a little so that you can get 17 it done. Is there a reason why we're not doing what the 18 Mayor I think it was the Mayor. Commissioner 19 Akutagawa had brought it up before. 20 CHAIR TOLEDO: That's a good question. Rancho 21 Cordova, the mayor asking to be split. So Commissioner 22 Fernandez, can you please respond? 23 COMMISSIONER FERNANDEZ: He wasn't asking to be 24 split.	8	this district is looking like? And is there between
11CHAIR TOLEDO: Thank you so much. Let's hear from12Commissioner Sinay, then Commissioner Kennedy,13Commissioner Sadhwani.14COMMISSIONER SINAY: So we had received input a15couple of times from the Rancho Cordova. Yeah, that one16city saying you can split us a little so that you can get17it done. Is there a reason why we're not doing what the18Mayor I think it was the Mayor. Commissioner19Akutagawa had brought it up before.20CHAIR TOLEDO: That's a good question. Rancho21Cordova, the mayor asking to be split. So Commissioner22Fernandez, can you please respond?23COMMISSIONER FERNANDEZ: He wasn't asking to be24split.	9	Stanislaus, Riverbank oh, okay. No, the other
 Commissioner Sinay, then Commissioner Kennedy, Commissioner Sadhwani. COMMISSIONER SINAY: So we had received input a couple of times from the Rancho Cordova. Yeah, that one city saying you can split us a little so that you can get it done. Is there a reason why we're not doing what the Mayor I think it was the Mayor. Commissioner Akutagawa had brought it up before. CHAIR TOLEDO: That's a good question. Rancho Cordova, the mayor asking to be split. So Commissioner Fernandez, can you please respond? COMMISSIONER FERNANDEZ: He wasn't asking to be split. 	10	district, we're already under as well. Okay. Thank you.
 Commissioner Sadhwani. COMMISSIONER SINAY: So we had received input a couple of times from the Rancho Cordova. Yeah, that one city saying you can split us a little so that you can get it done. Is there a reason why we're not doing what the Mayor I think it was the Mayor. Commissioner Akutagawa had brought it up before. CHAIR TOLEDO: That's a good question. Rancho Cordova, the mayor asking to be split. So Commissioner Fernandez, can you please respond? COMMISSIONER FERNANDEZ: He wasn't asking to be split. 	11	CHAIR TOLEDO: Thank you so much. Let's hear from
 14 COMMISSIONER SINAY: So we had received input a 15 couple of times from the Rancho Cordova. Yeah, that one 16 city saying you can split us a little so that you can get 17 it done. Is there a reason why we're not doing what the 18 Mayor I think it was the Mayor. Commissioner 19 Akutagawa had brought it up before. 20 CHAIR TOLEDO: That's a good question. Rancho 21 Cordova, the mayor asking to be split. So Commissioner 22 Fernandez, can you please respond? 23 COMMISSIONER FERNANDEZ: He wasn't asking to be 24 split. 	12	Commissioner Sinay, then Commissioner Kennedy,
<pre>15 couple of times from the Rancho Cordova. Yeah, that one 16 city saying you can split us a little so that you can get 17 it done. Is there a reason why we're not doing what the 18 Mayor I think it was the Mayor. Commissioner 19 Akutagawa had brought it up before. 20 CHAIR TOLEDO: That's a good question. Rancho 21 Cordova, the mayor asking to be split. So Commissioner 22 Fernandez, can you please respond? 23 COMMISSIONER FERNANDEZ: He wasn't asking to be 24 split.</pre>	13	Commissioner Sadhwani.
<pre>16 city saying you can split us a little so that you can get 17 it done. Is there a reason why we're not doing what the 18 Mayor I think it was the Mayor. Commissioner 19 Akutagawa had brought it up before. 20 CHAIR TOLEDO: That's a good question. Rancho 21 Cordova, the mayor asking to be split. So Commissioner 22 Fernandez, can you please respond? 23 COMMISSIONER FERNANDEZ: He wasn't asking to be 24 split.</pre>	14	COMMISSIONER SINAY: So we had received input a
<pre>17 it done. Is there a reason why we're not doing what the 18 Mayor I think it was the Mayor. Commissioner 19 Akutagawa had brought it up before. 20 CHAIR TOLEDO: That's a good question. Rancho 21 Cordova, the mayor asking to be split. So Commissioner 22 Fernandez, can you please respond? 23 COMMISSIONER FERNANDEZ: He wasn't asking to be 24 split.</pre>	15	couple of times from the Rancho Cordova. Yeah, that one
18 Mayor I think it was the Mayor. Commissioner 19 Akutagawa had brought it up before. 20 CHAIR TOLEDO: That's a good question. Rancho 21 Cordova, the mayor asking to be split. So Commissioner 22 Fernandez, can you please respond? 23 COMMISSIONER FERNANDEZ: He wasn't asking to be 24 split.	16	city saying you can split us a little so that you can get
19 Akutagawa had brought it up before. 20 CHAIR TOLEDO: That's a good question. Rancho 21 Cordova, the mayor asking to be split. So Commissioner 22 Fernandez, can you please respond? 23 COMMISSIONER FERNANDEZ: He wasn't asking to be 24 split.	17	it done. Is there a reason why we're not doing what the
 CHAIR TOLEDO: That's a good question. Rancho Cordova, the mayor asking to be split. So Commissioner Fernandez, can you please respond? COMMISSIONER FERNANDEZ: He wasn't asking to be split. 	18	Mayor I think it was the Mayor. Commissioner
21 Cordova, the mayor asking to be split. So Commissioner 22 Fernandez, can you please respond? 23 COMMISSIONER FERNANDEZ: He wasn't asking to be 24 split.	19	Akutagawa had brought it up before.
<pre>22 Fernandez, can you please respond? 23 COMMISSIONER FERNANDEZ: He wasn't asking to be 24 split.</pre>	20	CHAIR TOLEDO: That's a good question. Rancho
23 COMMISSIONER FERNANDEZ: He wasn't asking to be 24 split.	21	Cordova, the mayor asking to be split. So Commissioner
24 split.	22	Fernandez, can you please respond?
	23	COMMISSIONER FERNANDEZ: He wasn't asking to be
25 CHAIR TOLEDO: Oh.	24	split.
	25	CHAIR TOLEDO: Oh.

348

www.escribers.net | 800-257-0885

ecribers

	349
1	
1	COMMISSIONER FERNANDEZ: He was like he's willing
2	to give it
3	CHAIR TOLEDO: He's suggesting?
4	COMMISSIONER FERNANDEZ: up. Right.
5	CHAIR TOLEDO: Okay.
6	COMMISSIONER FERNANDEZ: He also did not deal with
7	the SSAC-STANIS. He just dealt with the Sacramento
8	communities.
9	CHAIR TOLEDO: Oh, okay.
10	COMMISSIONER FERNANDEZ: And again, Rancho Cordova
11	is also a suburb. And they didn't want Folsom. And they
12	probably don't want I realize if a community is
13	willing to give themself up, but it's the same suburban-
14	type community.
15	CHAIR TOLEDO: Thank you, Commissioner Fernandez.
16	Thank you for explaining that and for clarifying.
17	Commissioner Turner, Commissioner Kennedy,
18	Commissioner Sadhwani. Okay. Commissioner Kennedy and
19	then Sadhwani.
20	COMMISSIONER KENNEDY: Thanks. so we still have
21	some to add to South SAC_STANIS. And but I was also
22	wanting to say, if we are adding this lowland population,
23	essentially, Valley population or almost Valley
24	population from Amador, Calaveras, could we should we
25	restore Vineyard and Elk Grove to be whole? Thanks.



CHAIR TOLEDO: Commissioner Fernand -- I mean,
 Sadhwani and then we'll go back to Fernandez and then
 Turner.

4 COMMISSIONER SADHWANI: Yeah, I'm trying to jump in 5 on this one here. So we're trying to keep Copperopolis, 6 I really just wanted to say Copperopolis. We're trying 7 to keep that whole and out of this district; is that kind 8 of the plan? Maybe? Yeah? Yeah? I mean, can we not 9 take that on? Can we go -- I mean, CAL INYO is also 10 overpopulated at 3.98 percent. Like, we could have this 11 strip running all the way down into Tuolumne if we wanted 12 to, just to pick up some more of that population and --13 MS. WILSON: And taking Copperopolis is all you need 14 to get to negative 4. So either Copperopolis or Valley 15 Springs within these two districts will get you to 16 negative --17 CHAIR TOLEDO: Thank you, Commissioner Sadhwani. So 18 let's highlight Copperopolis. I hope I said it right, 19 Copperopolis. And then let's go to Commissioner Turner, 20 then Andersen, and we'll make decisions after that. 21 COMMISSIONER TURNER: Yeah. I wanted to go back to

22 Commissioner Kennedy's comment because I think we only

23 took part of --

24 CHAIR TOLEDO: Oh.

25 COMMISSIONER TURNER: -- Vineyard. And if we take

cribers

1 the entirety of Vineyard and grab Copperopolis and tha 2 whole area straight down, will we be able to balance? 3 CHAIR TOLEDO: Oh, that's a great suggestion by 4 Kennedy, and also Turner. Do should we accept	
3 CHAIR TOLEDO: Oh, that's a great suggestion by	's
, , , , , , , , , , , , , , , , , , , ,	's
4 Kennedy, and also Turner. Do should we accept	's
	's
5 should we highlight this and then go back to so let	
6 get this highlighted and get a contiguous. And then	
7 let's go and look at Vineyard. And then we will take	it
8 one step at a time.	
9 VICE CHAIR ANDERSEN: Yeah. On this, could we tu	rn
10 the tray layer on because	
11 CHAIR TOLEDO: Yes.	
12 VICE CHAIR ANDERSEN: actually, he did off	you
13 know, he was saying from down Don	
14 CHAIR TOLEDO: Don Pedro.	
15 VICE CHAIR ANDERSEN: Don Pedro reservoir, whi	ch
16 is	
17 CHAIR TOLEDO: Uh-huh.	
18 VICE CHAIR ANDERSEN: which is down at the	
19 boar you can see and that is the flat where actuall	У
20 Ione is actually already up in the hills. It's that k	ind
21 of actually where from Comanche Village down through D	on
22 Pedro, lower is still in the valley.	
23 CHAIR TOLEDO: Thank you. So let's take a look a	t
24 that. It's	
25 VICE CHAIR ANDERSEN: Yeah.	

351

CHAIR TOLEDO: Yeah, Commissioner Fernandez. 1 Do you 2 have some refinement? 3 COMMISSIONER FERNANDEZ: I would recommend -- why 4 don't -- okay. If we would accept it and then only add 5 more if the Elk Grove, Vineyard requires it. 6 CHAIR TOLEDO: Okay. 7 COMMISSIONER FERNANDEZ: Does that makes sense? 8 CHAIR TOLEDO: Yes. COMMISSIONER FERNANDEZ: Give it some back. 9 10 CHAIR TOLEDO: Let's accept it. And then let's go 11 to Elk Grove and Vineyard and begin the process of 12 cutting. And we'll --13 MS. WILSON: And why don't --14 CHAIR TOLEDO: -- only accept as much as we need. 15 MS. WILSON: -- refinement. 16 CHAIR TOLEDO: You weren't hijacked. 17 VICE CHAIR ANDERSEN: I'm concerned about Plymouth. 18 CHAIR TOLEDO: Commissioner Andersen, you're --19 VICE CHAIR ANDERSEN: Yeah. 20 CHAIR TOLEDO: -- on mute. 21 VICE CHAIR ANDERSEN: Yeah. I'm sorry. I'm 22 concerned actually up at the top there, if we could zoom 23 in a little bit --24 CHAIR TOLEDO: Uh-huh. 25 VICE CHAIR ANDERSEN: -- you know, Plymouth and

www.escribers.net | 800-257-0885

cribers

Drytown, they'll they're on 49. But I'm wondering in
terms of that area
CHAIR TOLEDO: Uh-huh.
VICE CHAIR ANDERSEN: have we taken out yeah.
I'd rather go like straight across in that area North.
See where we're on the 16, but then yeah, essentially
go a little bit North of that to no.
CHAIR TOLEDO: So you'd like to
VICE CHAIR ANDERSEN: That area.
CHAIR TOLEDO: also you'd also like to cut
this area?
VICE CHAIR ANDERSEN: Well, not that huge, but just
from the that one is straight up. That
exactly that's (indiscernible) meant. If we're taking
a line, I kind of like to make it a clean line. But
we're not yep, take the yeah, you're headed in the
right direction, Kennedy.
CHAIR TOLEDO: Okay. We'll take every person we
can. So that's about a hundred people.
MS. WILSON: And so this block here on the border
just kind of is a
CHAIR TOLEDO: Oh.
MS. WILSON: bigger block, so yeah.
VICE CHAIR ANDERSEN: Yeah.
CHAIR TOLEDO: Okay. So let's go to Vineyard. And

1 Commissioner Fernandez, Commissioner Turner. 2 COMMISSIONER TURNER: Yeah --3 COMMISSIONER FERNANDEZ: Yeah. 4 COMMISSIONER TURNER: -- if you can just -- that 5 piece over there in Vineyard on the East that we took 6 out, could you see what that population is that goes from 7 Vineyard to Elk Grove, please? Thank you. And then the 8 bottom part of Elk Grove. That one's going to be a 9 little bit higher. And I think --10 CHAIR TOLEDO: About 2,000. 11 COMMISSIONER TURNER: -- we're done. 12 COMMISSIONER FERNANDEZ: Outstanding. 13 CHAIR TOLEDO: Okay. VICE CHAIR ANDERSEN: I'll be like Commissioner 14 15 Fornaciari. I can't -- he can't go to his hometown 16 anymore. I won't be able to go visit my cousins anymore. 17 CHAIR TOLEDO: All right. So let's see. I think 18 these -- this area is now complete. 19 Questions, concerns, comments. Commissioner 20 Fornaciari, I'm going to say general consensus on these. 21 COMMISSIONER FORNACIARI: I'm not going to be able 22 to visit my in-laws anymore. 23 CHAIR TOLEDO: Oh, no. 24 COMMISSIONER FERNANDEZ: You're welcome. 25 CHAIR TOLEDO: Uh-oh. Now, general consensus. I'm

354

looking for general consensus here. 1 2 VICE CHAIR ANDERSEN: Yes. 3 CHAIR TOLEDO: It's definitely a compromise. And 4 not -- no one's terribly happy with this, but let's 5 see --6 VICE CHAIR ANDERSEN: I think a lot --7 CHAIR TOLEDO: -- except I think --8 VICE CHAIR ANDERSEN: -- a lot of --9 CHAIR TOLEDO: -- a couple of people --10 VICE CHAIR ANDERSEN: -- a lot of --11 CHAIR TOLEDO: -- are very happy. 12 VICE CHAIR ANDERSEN: -- of people, a lot of, lot of 13 people made a sacrifice on this one. 14 CHAIR TOLEDO: I agree with you, Commissioner --15 VICE CHAIR ANDERSEN: A lot of people. 16 CHAIR TOLEDO: -- Andersen. All right. We're good 17 here. We're going to move on to -- we're actually going 18 back to Los Angeles to see what they were able to 19 accomplish out in the San Fernando Valley, and then we'll 20 come back to Oakland and Redwood City. Yes. 21 Commissioner --22 MS. WILSON: One second while we --23 CHAIR TOLEDO: -- Akutagawa. 24 MS. WILSON: -- search our computers. Just one 25 moment.

355

cribers

356 1 CHAIR TOLEDO: Thank you. 2 COMMISSIONER AKUTAGAWA: Before you do that, I had 3 asked about the Arden-Arcade --4 CHAIR TOLEDO: Oh. 5 COMMISSIONER AKUTAGAWA: -- and Carmichael. CHAIR TOLEDO: Sorry. 6 7 COMMISSIONER AKUTAGAWA: The COI there. 8 CHAIR TOLEDO: Arden-Arcade, COI. I believe there's 9 an Afghan community. 10 Yeah. And according to the COMMISSIONER AKUTAGAWA: 11 PDF of a COI, I guess, map of the area, it's only -- it 12 looks like it's the Northern part of Arden-Arcade and 13 part of Carmichael. It's not the whole entire area, so 14 just my question is, is there a way to bring in either a 15 portion of Carmichael, or in this case split Arden-Arcade 16 and Carmichael, and whether or not it goes to the Placer 17 District just to keep that COI whole? 18 CHAIR TOLEDO: Commissioner Sadhwani. 19 COMMISSIONER SADHWANI: Yeah. I hear you, 20 Commissioner Akutagawa. And if we go back actually 21 several days, that had been my initial suggestion when we 22 started this whole journey of trying to shift all of this 23 population around to get Vineyard in. I think at this 24 point, we haven't achieved it here, but let's keep it on 25 our list for Congress and Senate as we move forward.



That's my perspective on it. I hear you, though, and I'm
aware of the COI that we're breaking up but.
COMMISSIONER AKUTAGAWA: I mean, could we just see
what the COI looks like? Maybe that will also help, too.
COMMISSIONER SADHWANI: Yeah. I think there's a lot
of population in here, going to set off all
COMMISSIONER AKUTAGAWA: Yeah. They gave some
specific boundaries. And it doesn't look that large.
That's why I'm pushing it. Otherwise, I would just be
happy to move on. But it didn't look like that large,
but I don't know if, Kennedy, you have the if they
sent you a shapefile for this community.
CHAIR TOLEDO: Okay. So let's Kennedy, if you
have the shapefile, can we take a look at it?
MS. WILSON: I do not have that loaded into this
machine. But if you were able to tell me the boundaries,
I could
CHAIR TOLEDO: Commissioner Akutagawa, do you the
boundaries of the
COMMISSIONER AKUTAGAWA: Yeah.
CHAIR TOLEDO: the COI?
COMMISSIONER AKUTAGAWA: I'm just looking for that
right now. I had it and then now I don't
UNIDENTIFIED SPEAKER: I had it, but I can't find

www.escribers.net | 800-257-0885


1 COMMISSIONER AKUTAGAWA: -- yeah. 2 CHAIR TOLEDO: So --3 They sent a map. COMMISSIONER AKUTAGAWA: It was on 4 the -- it was in the database that we got. 5 CHAIR TOLEDO: Fabulous. Okay. 6 Commissioner Sinay. 7 COMMISSIONER SINAY: I appreciate all we're doing, 8 but I remember we started today's conversation with our 9 two or three top priorities. 10 CHAIR TOLEDO: Uh-huh. 11 COMMISSIONER SINAY: And I think it was actually one 12 or two priorities and some of us went up to three 13 including myself. But now, every time we go in 14 somewhere, we're looking up COIs again and we're starting 15 back at the what-ifs and adding. Can we stick to our 16 priorities and really try to get this done because we are 17 going to be here for another two, three hours if we keep 18 this way. 19 CHAIR TOLEDO: Yes. 20 COMMISSIONER SINAY: The time to look at --21 CHAIR TOLEDO: Yeah. Thank you. Commissioner --22 COMMISSIONER SINAY: -- at COIs and all that was 23 during the what-ifs. 24 CHAIR TOLEDO: That's true. So let's -- we have 25 three regions that are still on our priority list. We

	559
1	have Oakland; we have Redwood City; and we have the San
2	Gabriel Valley. Let's go back to the San Gabriel Valley
3	where we're having a switch. And then if we are able to
4	get the Afghan community
5	COMMISSIONER AKUTAGAWA: I have it now.
6	CHAIR TOLEDO: shapefile then to Kennedy, then
7	she can work on it.
8	COMMISSIONER AKUTAGAWA: Okay.
9	CHAIR TOLEDO: while we're finalizing the San
10	Gabriel Valley and then we can come back to at the end if
11	there's time. All right. So let's try to and I think
12	Oakland and Redwood City will be fast. The San Gabriel
13	Valley may not be so quick.
14	VICE CHAIR ANDERSEN: Could we do those then
15	quickly, maybe, please, please? Do Oakland and Redwood
16	City and knock them out?
17	CHAIR TOLEDO: No, let's just let's go to the San
18	Gabriel Valley because that's a
19	VICE CHAIR ANDERSEN: Okay.
20	CHAIR TOLEDO: that's a more difficult
21	conversation.
22	VICE CHAIR ANDERSEN: Okay. Okay.
23	CHAIR TOLEDO: We'll come back.
24	VICE CHAIR ANDERSEN: I might have to check out,
25	guys.

359

1 CHAIR TOLEDO: Oh, you want to -- you're not --2 MS. CLARK: Commissioners --3 CHAIR TOLEDO: -- hopefully, this will be a --4 MS. CLARK: I --5 CHAIR TOLEDO: -- quick conversation, it'll be here. 6 MS. CLARK: -- don't know if Commissioner Vazquez is 7 still on. 8 UNIDENTIFIED FEMALE SPEAKER: She's not. 9 MS. CLARK: Oh, she's not. Okay. So I will review 10 the changes that she made. And just a quick note is that 11 we did move Hidden Hills with the Westlake Village, 12 Agoura Hills, Calabasas, Topanga. So this is the only 13 switch that is not self-contained in San Fernando Valley. 14 And to accomplish that, we moved the line here in Bel 15 Air. It was -- Bel Air was already split in between the 16 Maui (ph.) East -- Malibu East Ventura District, and the 17 Westside District. And we just moved that to include Hidden Hills. 18 19 And the rest of the changes are as follows: This is 20 very similar in a lot of ways to the draft map that the 21 Commission got positive feedback on. This in SCV, it 22 includes Santa Clarita Valley with Granada Hills, Porter 23 Ranch, Chatsworth, Northridge. This district is at 1.95 24 percent deviation. 25 South San Fernando Valley includes Bell Canyon, West

360



1	Hills, Canoga Park, Winnetka, Woodland Hills, Tarzana,
2	and Encino, Sherman Oaks, HoSo (ph.). For population, we
3	included Greater Valley Glen. It also includes Valley
4	Village and Studio City. And that's 3.94 percent
5	deviation.
6	Central SFV includes the Northern part of Reseda.
7	For population, we had to split that a little bit. And
8	so that's Reseda, Lake Balboa, Van Nuys, North Hollywood,
9	including Greater Toluca Lake. Sun Valley area, this
10	dividing line along the 5 and includes Mission Hills and
11	includes Arleta. And then East San Fernando Valley
12	includes Sylmar, San Fernando, Pacoima, Burbank, this
13	Northern part, the City of Glendale, and Sum Lanta Hunga
14	(ph.).
15	CHAIR TOLEDO: Thank you, Jaime. Can you speak to
16	the changes that were made on the impact to goal? So did
17	this change any of the Black/Asian/Latino majority
18	districts? Are our numbers about the same? Are they
19	different? Did they did these changes change the
20	number of minority/majority districts?
21	MS. CLARK: Yeah. So in Central San Fernando Valley
22	District, the percent Latino CVAP is 50.08 percent. Now,
23	this is the only 50 percent plus Latino CVAP district in
24	San Fernando Valley. So that was a change. And this is
25	not a VRA area per your VRA council. And so

361



1	CHAIR TOLEDO: So we dropped from eleven-fifty
2	eleven Latino majority districts to ten with this change?
3	MS. CLARK: That's correct.
4	CHAIR TOLEDO: Thank you. A conversation let's
5	have a conversation about this. Let's Commissioner
6	Sadhwani.
7	COMMISSIONER SADHWANI: Yeah. I think these changes
8	seem reasonable to me. The only little thing I was going
9	to add, and full disclosure, I live next door in La
10	Canada (ph.) and used to still live in Glendale. La
11	Crescenta is a part of the Glendale School District. And
12	it seems like I don't know what the population exactly
13	is, but putting that little yellow bit of La Crescenta
14	into that district might make sense because they do share
15	a school district. But I have no skin in the game, so if
16	it doesn't happen, it doesn't happen.
17	CHAIR TOLEDO: Commissioner any other comments on
18	this?
19	Commissioner Turner.
20	COMMISSIONER TURNER: Yeah. Going back to, Jaime,
21	Central South I mean, Central San Fernando Valley.
22	I'm looking at can we Toluca Lake. Yeah. Can we
23	take it out?
24	MS. CLARK: Yes, and I had received previous
25	direction from the Commission to include Toluca Lake with

362

1 North Hollywood.

2	COMMISSIONER TURNER: Can we just remove it and see
3	what it does to the deviations and the CVAP?
4	(Pause)
5	MS. CLARK: So the where's my so this would
6	make the percent deviation of South SFV 6.76 percent and
7	the percent deviation of Central SFV 0.1 percent.
8	COMMISSIONER TURNER: Can you put the full block on
9	that shows all of the all of the CVAP area?
10	MS. CLARK: Did you want to see Latino CVAP?
11	COMMISSIONER TURNER: Yes, please. So it went
12	from without Toluca, it moved and it's a non-VRA area,
13	but it moved from fifty to what?
14	MS. CLARK: To 51.27.
15	COMMISSIONER TURNER: Okay. But then we're over.
16	Okay. Six and South so then okay. I don't have
17	anything else, but I don't like losing the other.
18	CHAIR TOLEDO: Yeah. I don't like it either, but
19	we'll have to see what we can come up with. And let's
20	see with Commissioner Kennedy, Commissioner Akutagawa,
21	and others.
22	COMMISSIONER KENNEDY: Yeah. Just noting that
23	instead of moving towards consolidating the North
24	Hollywood area, which is not just the nor the NoHo
25	Neighborhood Council, but Toluca Lake, Valley Glen, NoHo,



 North Hollywood Northeast, North Hollywood West, Valley Village, Van Nuys, all of that, just it seems to be less coherent than it was. Again CHAIR TOLEDO: Yeah. COMMISSIONER KENNEDY: if CHAIR TOLEDO: I agree. COMMISSIONER KENNEDY: we have to, we have to. CHAIR TOLEDO: Commissioner Akutagawa.
<pre>3 less coherent than it was. Again 4 CHAIR TOLEDO: Yeah. 5 COMMISSIONER KENNEDY: if 6 CHAIR TOLEDO: I agree. 7 COMMISSIONER KENNEDY: we have to, we have to.</pre>
 4 CHAIR TOLEDO: Yeah. 5 COMMISSIONER KENNEDY: if 6 CHAIR TOLEDO: I agree. 7 COMMISSIONER KENNEDY: we have to, we have to.
 5 COMMISSIONER KENNEDY: if 6 CHAIR TOLEDO: I agree. 7 COMMISSIONER KENNEDY: we have to, we have to.
6 CHAIR TOLEDO: I agree. 7 COMMISSIONER KENNEDY: we have to, we have to.
7 COMMISSIONER KENNEDY: we have to, we have to.
8 CHAIR TOLEDO: Commissioner Akutagawa.
9 COMMISSIONER AKUTAGAWA: Yeah. Just for
10 clarification, what is the CVAPs for East San Fernando
11 Valley again, especially the Latino one?
12 MS. CLARK: In this iteration, the Latino CVAP for
13 East San Fernando Valley, is 39.18 percent.
14 COMMISSIONER AKUTAGAWA: So then if you were to add
15 La Crescenta, it's probably going to go down even more.
16 Just the Santa Clarita Valley one, I think that that
17 includes what are what's the cities that are right
18 next to that central San Fernando Valley in that corner?
19 Yeah, like where your cursor is right now?
20 MS. CLARK: That's Northridge and North Hills West
21 Neighborhood Council.
22 COMMISSIONER AKUTAGAWA: And what's the deviations
23 for Santa Clarita Valley and well, it looks like
24 Central is about two points in other words, can you
25 maybe pick up that corner, that North Hills West and

1	maybe even that Northridge area to maybe bring up some of
2	that CVAP since there seems to be a you know, along
3	those edges, it might help bring that up without blowing
4	the deviation?
5	MS. CLARK: No.
6	COMMISSIONER AKUTAGAWA: Okay. Too many people?
7	Okay.
8	CHAIR TOLEDO: We did get quite a few a lot of
9	feedback from communities including and I want to say
10	dozens and dozens, scores of feedback from VICA (ph.),
11	which did that do a really good job of putting this
12	together. I'm sure that there might be you know, that
13	was business community. That was the community. That
14	was individuals in this area. I'm just wondering if
15	maybe we can take if we can take a look at the VICA
16	maps as we develop this. Commissioner Sadhwani, I know
17	you had your hand raised.
18	COMMISSIONER SADHWANI: Yeah. That was
19	CHAIR TOLEDO: Then Turner, then Kennedy.
20	COMMISSIONER SADHWANI: Yeah. That was exactly
21	going to be what I was going to say is you know, I
22	think this is one option for us. I see the VICA maps
23	that came in, and I feel like reorienting slightly,
24	having Glendale, Burbank still go
25	CHAIR TOLEDO: So

www.escribers.net | 800-257-0885

1	COMMISSIONER SADHWANI: westward could be another
2	option to kind of preserve the communities right there in
3	the central region of the Central Valley, going up
4	through Sylmar, San Fernando, Pacoima, et cetera, and
5	kind of reorienting us that way. (Indiscernible)
6	CHAIR TOLEDO: Thank you, Commissioner Sadhwani.
7	I'm wondering if you could work with Jaime over the next
8	couple of minutes to try to see if there's a way we can
9	kind of reorient in that direction, see if there's a
10	possibility. And while we go to Oakland and Redwood City
11	because I know we may have Commissioner Andersen maybe
12	leaving in a no, she's still there. She Linda,
13	she's there.
14	UNIDENTIFIED FEMALE SPEAKER: Oh.
15	CHAIR TOLEDO: Oh, I don't know she may stay if
16	we're working on Oakland. So but I but anyways.
17	So let's go to Oakland and Redwood City and have
18	Commissioner Sadhwani work on this offline. If
19	Commissioner Kennedy has a comment, any suggestions for
20	Commissioner Sadhwani and or feedback for Commissioner
21	Sadhwani, and Jaime, while we're
22	COMMISSIONER KENNEDY: Yeah. Thank you, Chair. I
23	don't know, Commissioner Sadhwani, if this is along the
24	lines of what you were saying, but if we brought that
25	line that's currently at the 5 to the West, and then



1picked up additional population for Central SFV in2Winnetka and Canoga Park, does what does that do to3our LCVAP in East SFV? I just get the sense that that4might help us if we did shift that line West from the 55and then push the Central SFV District a little bit to6the West. Thank you.7CHAIR TOLEDO: Good point, Commissioner Kennedy. And in8the meantime, let's switch line drawers. Let's go to the9Bay Area, where we have Redwood City and Oakland to look10at. And I know we have maps for those areas that have11been drawn, and so and for us to look at. I don't12think it'll take too long to come back to13COMMISSIONER SADHWANI: This, should not take long.14Thank you, Commissioner Sadhwani could work15meantime, we'll if Commissioner Sadhwani could work16with Jaime.17Thank you, Commissioner Sadhwani, for volunteering.18MS. WILSON: And one moment while we have19UNIDENTIFIED SPEAKER: Volun-told (ph.).20CHAIR TOLEDO: I volunteered her. Volun-told.21She's not going to like fight back that.22MS. WILSON: also excuse me. Really quickly.23CHAIR TOLEDO: Yeah.24MS. WILSON: Commissioner Akutagawa, do you have a25shapefile that you're able to send?		
 3 our LCVAP in East SFV? I just get the sense that that 4 might help us if we did shift that line West from the 5 5 and then push the Central SFV District a little bit to 6 the West. Thank you. 7 CHAIR TOLEDO: Good point, Commissioner Kennedy. And in 8 the meantime, let's switch line drawers. Let's go to the 9 Bay Area, where we have Redwood City and Oakland to look 10 at. And I know we have maps for those areas that have 11 been drawn, and so and for us to look at. I don't 12 think it'll take too long to come back to 13 COMMISSIONER SADHWANI: This, should not take long. 14 CHAIR TOLEDO: but and so but in the 15 meantime, we'll if Commissioner Sadhwani could work 16 with Jaime. 17 Thank you, Commissioner Sadhwani, for volunteering. 18 MS. WILSON: And one moment while we have 19 UNIDENTIFIED SPEAKER: Volun-told (ph.). 20 CHAIR TOLEDO: I volunteered her. Volun-told. 21 She's not going to like fight back that. 22 MS. WILSON: also excuse me. Really quickly. 23 CHAIR TOLEDO: Yeah. 24 MS. WILSON: Commissioner Akutagawa, do you have a 	1	picked up additional population for Central SFV in
4 might help us if we did shift that line West from the 5 5 and then push the Central SFV District a little bit to 6 the West. Thank you. 7 CHAIR TOLEDO: Good point, Commissioner Kennedy. And in 8 the meantime, let's switch line drawers. Let's go to the 9 Bay Area, where we have Redwood City and Oakland to look 10 at. And I know we have maps for those areas that have 11 been drawn, and so and for us to look at. I don't 12 think it'll take too long to come back to 13 COMMISSIONER SADHWANI: This, should not take long. 14 CHAIR TOLEDO: but and so but in the 15 meantime, we'll if Commissioner Sadhwani could work 16 with Jaime. 17 Thank you, Commissioner Sadhwani, for volunteering. 18 MS. WILSON: And one moment while we have 19 UNIDENTIFIED SPEAKER: Volun-told (ph.). 20 CHAIR TOLEDO: I volunteered her. Volun-told. 21 She's not going to like fight back that. 22 MS. WILSON: also excuse me. Really quickly. 23 CHAIR TOLEDO: Yeah. 24 MS. WILSON: Commissioner Akutagawa, do you have a	2	Winnetka and Canoga Park, does what does that do to
 and then push the Central SFV District a little bit to the West. Thank you. CHAIR TOLEDO: Good point, Commissioner Kennedy. And in the meantime, let's switch line drawers. Let's go to the Bay Area, where we have Redwood City and Oakland to look at. And I know we have maps for those areas that have been drawn, and so and for us to look at. I don't think it'll take too long to come back to COMMISSIONER SADHWANI: This, should not take long. CHAIR TOLEDO: but and so but in the meantime, we'll if Commissioner Sadhwani could work with Jaime. Thank you, Commissioner Sadhwani, for volunteering. MS. WILSON: And one moment while we have UNIDENTIFIED SPEAKER: Volun-told (ph.). CHAIR TOLEDO: I volunteered her. Volun-told. She's not going to like fight back that. MS. WILSON: also excuse me. Really quickly. CHAIR TOLEDO: Yeah. MS. WILSON: Commissioner Akutagawa, do you have a 	3	our LCVAP in East SFV? I just get the sense that that
 the West. Thank you. CHAIR TOLEDO: Good point, Commissioner Kennedy. And in the meantime, let's switch line drawers. Let's go to the Bay Area, where we have Redwood City and Oakland to look at. And I know we have maps for those areas that have been drawn, and so and for us to look at. I don't think it'll take too long to come back to COMMISSIONER SADHWANI: This, should not take long. CHAIR TOLEDO: but and so but in the meantime, we'll if Commissioner Sadhwani could work with Jaime. Thank you, Commissioner Sadhwani, for volunteering. MS. WILSON: And one moment while we have UNIDENTIFIED SPEAKER: Volun-told (ph.). CHAIR TOLEDO: I volunteered her. Volun-told. She's not going to like fight back that. MS. WILSON: also excuse me. Really quickly. CHAIR TOLEDO: Yeah. MS. WILSON: Commissioner Akutagawa, do you have a 	4	might help us if we did shift that line West from the 5
 CHAIR TOLEDO: Good point, Commissioner Kennedy. And in the meantime, let's switch line drawers. Let's go to the Bay Area, where we have Redwood City and Oakland to look at. And I know we have maps for those areas that have been drawn, and so and for us to look at. I don't think it'll take too long to come back to COMMISSIONER SADHWANI: This, should not take long. CHAIR TOLEDO: but and so but in the meantime, we'll if Commissioner Sadhwani could work with Jaime. Thank you, Commissioner Sadhwani, for volunteering. MS. WILSON: And one moment while we have UNIDENTIFIED SPEAKER: Volun-told (ph.). CHAIR TOLEDO: I volunteered her. Volun-told. She's not going to like fight back that. MS. WILSON: also excuse me. Really quickly. CHAIR TOLEDO: Yeah. MS. WILSON: Commissioner Akutagawa, do you have a 	5	and then push the Central SFV District a little bit to
 8 the meantime, let's switch line drawers. Let's go to the 9 Bay Area, where we have Redwood City and Oakland to look at. And I know we have maps for those areas that have 11 been drawn, and so and for us to look at. I don't 12 think it'll take too long to come back to 13 COMMISSIONER SADHWANI: This, should not take long. 14 CHAIR TOLEDO: but and so but in the 15 meantime, we'll if Commissioner Sadhwani could work 16 with Jaime. 17 Thank you, Commissioner Sadhwani, for volunteering. 18 MS. WILSON: And one moment while we have 19 UNIDENTIFIED SPEAKER: Volun-told (ph.). 20 CHAIR TOLEDO: I volunteered her. Volun-told. 21 She's not going to like fight back that. 22 MS. WILSON: also excuse me. Really quickly. 23 CHAIR TOLEDO: Yeah. 24 MS. WILSON: Commissioner Akutagawa, do you have a 	6	the West. Thank you.
 Bay Area, where we have Redwood City and Oakland to look at. And I know we have maps for those areas that have been drawn, and so and for us to look at. I don't think it'll take too long to come back to COMMISSIONER SADHWANI: This, should not take long. CHAIR TOLEDO: but and so but in the meantime, we'll if Commissioner Sadhwani could work with Jaime. Thank you, Commissioner Sadhwani, for volunteering. MS. WILSON: And one moment while we have UNIDENTIFIED SPEAKER: Volun-told (ph.). CHAIR TOLEDO: I volunteered her. Volun-told. She's not going to like fight back that. MS. WILSON: also excuse me. Really quickly. CHAIR TOLEDO: Yeah. MS. WILSON: Commissioner Akutagawa, do you have a 	7	CHAIR TOLEDO: Good point, Commissioner Kennedy. And in
10 at. And I know we have maps for those areas that have 11 been drawn, and so and for us to look at. I don't 12 think it'll take too long to come back to 13 COMMISSIONER SADHWANI: This, should not take long. 14 CHAIR TOLEDO: but and so but in the 15 meantime, we'll if Commissioner Sadhwani could work 16 with Jaime. 17 Thank you, Commissioner Sadhwani, for volunteering. 18 MS. WILSON: And one moment while we have 19 UNIDENTIFIED SPEAKER: Volun-told (ph.). 20 CHAIR TOLEDO: I volunteered her. Volun-told. 21 She's not going to like fight back that. 22 MS. WILSON: also excuse me. Really quickly. 23 CHAIR TOLEDO: Yeah. 24 MS. WILSON: Commissioner Akutagawa, do you have a	8	the meantime, let's switch line drawers. Let's go to the
11 been drawn, and so and for us to look at. I don't 12 think it'll take too long to come back to 13 COMMISSIONER SADHWANI: This, should not take long. 14 CHAIR TOLEDO: but and so but in the 15 meantime, we'll if Commissioner Sadhwani could work with Jaime. 17 Thank you, Commissioner Sadhwani, for volunteering. 18 MS. WILSON: And one moment while we have 19 UNIDENTIFIED SPEAKER: Volun-told (ph.). 20 CHAIR TOLEDO: I volunteered her. Volun-told. 21 She's not going to like fight back that. 22 MS. WILSON: also excuse me. Really quickly. 23 CHAIR TOLEDO: Yeah. 24 MS. WILSON: Commissioner Akutagawa, do you have a	9	Bay Area, where we have Redwood City and Oakland to look
12 think it'll take too long to come back to 13 COMMISSIONER SADHWANI: This, should not take long. 14 CHAIR TOLEDO: but and so but in the 15 meantime, we'll if Commissioner Sadhwani could work 16 with Jaime. 17 Thank you, Commissioner Sadhwani, for volunteering. 18 MS. WILSON: And one moment while we have 19 UNIDENTIFIED SPEAKER: Volun-told (ph.). 20 CHAIR TOLEDO: I volunteered her. Volun-told. 21 She's not going to like fight back that. 22 CHAIR TOLEDO: Yeah. 24 MS. WILSON: Commissioner Akutagawa, do you have a	10	at. And I know we have maps for those areas that have
 COMMISSIONER SADHWANI: This, should not take long. CHAIR TOLEDO: but and so but in the meantime, we'll if Commissioner Sadhwani could work with Jaime. Thank you, Commissioner Sadhwani, for volunteering. MS. WILSON: And one moment while we have UNIDENTIFIED SPEAKER: Volun-told (ph.). CHAIR TOLEDO: I volunteered her. Volun-told. She's not going to like fight back that. MS. WILSON: also excuse me. Really quickly. CHAIR TOLEDO: Yeah. MS. WILSON: Commissioner Akutagawa, do you have a 	11	been drawn, and so and for us to look at. I don't
14 CHAIR TOLEDO: but and so but in the 15 meantime, we'll if Commissioner Sadhwani could work with Jaime. 17 Thank you, Commissioner Sadhwani, for volunteering. 18 MS. WILSON: And one moment while we have 19 UNIDENTIFIED SPEAKER: Volun-told (ph.). 20 CHAIR TOLEDO: I volunteered her. Volun-told. 21 She's not going to like fight back that. 22 MS. WILSON: also excuse me. Really quickly. 23 CHAIR TOLEDO: Yeah. 24 MS. WILSON: Commissioner Akutagawa, do you have a	12	think it'll take too long to come back to
15 meantime, we'll if Commissioner Sadhwani could work with Jaime. 17 Thank you, Commissioner Sadhwani, for volunteering. MS. WILSON: And one moment while we have UNIDENTIFIED SPEAKER: Volun-told (ph.). CHAIR TOLEDO: I volunteered her. Volun-told. 21 She's not going to like fight back that. 22 MS. WILSON: also excuse me. Really quickly. 23 CHAIR TOLEDO: Yeah. 24 MS. WILSON: Commissioner Akutagawa, do you have a	13	COMMISSIONER SADHWANI: This, should not take long.
16 with Jaime. 17 Thank you, Commissioner Sadhwani, for volunteering. 18 MS. WILSON: And one moment while we have 19 UNIDENTIFIED SPEAKER: Volun-told (ph.). 20 CHAIR TOLEDO: I volunteered her. Volun-told. 21 She's not going to like fight back that. 22 MS. WILSON: also excuse me. Really quickly. 23 CHAIR TOLEDO: Yeah. 24 MS. WILSON: Commissioner Akutagawa, do you have a	14	CHAIR TOLEDO: but and so but in the
 17 Thank you, Commissioner Sadhwani, for volunteering. 18 MS. WILSON: And one moment while we have 19 UNIDENTIFIED SPEAKER: Volun-told (ph.). 20 CHAIR TOLEDO: I volunteered her. Volun-told. 21 She's not going to like fight back that. 22 MS. WILSON: also excuse me. Really quickly. 23 CHAIR TOLEDO: Yeah. 24 MS. WILSON: Commissioner Akutagawa, do you have a 	15	meantime, we'll if Commissioner Sadhwani could work
18 MS. WILSON: And one moment while we have 19 UNIDENTIFIED SPEAKER: Volun-told (ph.). 20 CHAIR TOLEDO: I volunteered her. Volun-told. 21 She's not going to like fight back that. 22 MS. WILSON: also excuse me. Really quickly. 23 CHAIR TOLEDO: Yeah. 24 MS. WILSON: Commissioner Akutagawa, do you have a	16	with Jaime.
 19 UNIDENTIFIED SPEAKER: Volun-told (ph.). 20 CHAIR TOLEDO: I volunteered her. Volun-told. 21 She's not going to like fight back that. 22 MS. WILSON: also excuse me. Really quickly. 23 CHAIR TOLEDO: Yeah. 24 MS. WILSON: Commissioner Akutagawa, do you have a 	17	Thank you, Commissioner Sadhwani, for volunteering.
20 CHAIR TOLEDO: I volunteered her. Volun-told. 21 She's not going to like fight back that. 22 MS. WILSON: also excuse me. Really quickly. 23 CHAIR TOLEDO: Yeah. 24 MS. WILSON: Commissioner Akutagawa, do you have a	18	MS. WILSON: And one moment while we have
21 She's not going to like fight back that. 22 MS. WILSON: also excuse me. Really quickly. 23 CHAIR TOLEDO: Yeah. 24 MS. WILSON: Commissioner Akutagawa, do you have a	19	UNIDENTIFIED SPEAKER: Volun-told (ph.).
 MS. WILSON: also excuse me. Really quickly. CHAIR TOLEDO: Yeah. MS. WILSON: Commissioner Akutagawa, do you have a 	20	CHAIR TOLEDO: I volunteered her. Volun-told.
 23 CHAIR TOLEDO: Yeah. 24 MS. WILSON: Commissioner Akutagawa, do you have a 	21	She's not going to like fight back that.
24 MS. WILSON: Commissioner Akutagawa, do you have a	22	MS. WILSON: also excuse me. Really quickly.
	23	CHAIR TOLEDO: Yeah.
25 shapefile that you're able to send?	24	MS. WILSON: Commissioner Akutagawa, do you have a
	25	shapefile that you're able to send?

	368
1	CHAIR TOLEDO: Oh, that's right. The shapefile for
2	the Afghan community in Sacramento.
3	COMMISSIONER AKUTAGAWA: I I'll try to look and
4	see. The PDF was the only one that I found, so I'll
5	look.
6	CHAIR TOLEDO: Thank you. And in the meantime,
7	let's get Tamina, who we haven't gotten a chance to work
8	with all day on online. And we're getting closer.
9	It's Bay Area, San Fernando Valley, and potentially
10	taking a look at a little bit of Sacramento and be and
11	we'll be done.
12	Hey, Tamina, welcome.
13	Oh, she can't hear us.
14	MS. RAMOS ALON: Good evening, everybody.
15	COMMISSIONER YEE: Hi, Tamina.
16	CHAIR TOLEDO: Hey, Tamina. You're so happy and you
17	have so much energy this evening.
18	COMMISSIONER YEE: Are you in a different time zone?
19	CHAIR TOLEDO: Are you in Hawaii?
20	COMMISSIONER YEE: I wish (indiscernible) there.
21	MS. RAMOS ALON: I'm just trying to be my best.
22	CHAIR TOLEDO: Oh, thank you. We always appreciate
23	you, and everybody else on staff, and the Commissioners.
24	Let's see. And the public who is sending in so much
25	feedback. All right. So let's go to Oakland.

1	MS. RAMOS ALON: Okay. Yes, Chair.
2	CHAIR TOLEDO: And we have Commissioner Yee, who has
3	his who's been able to work on the Oakland area and is
4	doing some cleanup.
5	COMMISSIONER YEE: Yes. The hometown hero/GOAT. So
6	we received quite a bit of feedback, including calls this
7	morning about the split in Rockridge, that's in North
8	Oakland. You see there in the yellow line what we had,
9	and that feedback was richly deserved. I don't know what
10	I was thinking. So we have moved the line.
11	The line now goes down Shattuck. From Shattuck over
12	to okay. From Shattuck crossing the Highway 24,
13	over to 51st Ave. This keeps the Kono community of
14	interest, which is actually also an Eritrean Ethiopian
15	community of interest whole with Oakland. Comes down
16	Broadway, and comes over 40th Ave, which turns into Monte
17	Vista, I believe, and over to the Piedmont border.
18	Follows the Piedmont border Southern border and
19	goes straight up Park Boulevard. Full disclosure, this
20	changes my district all the way to Highway 13, then comes
21	up on the Northern side of Joaquin Miller Park, and then
22	continues out as it was before. So this keeps Rockridge
23	whole.
24	I want to say about it. It does shift, so all
25	the all the Oakland Hills communities go with East
	and the second

	370
1	Pay Kaisor Hospital Oakland stays with Oakland
	Bay. Kaiser Hospital Oakland stays with Oakland.
2	Children's Hospital actually goes with East Bay.
3	CHAIR TOLEDO: Uh-huh.
4	COMMISSIONER YEE: Anything else to point out?
5	Yeah, the deviations look good. So we
6	feel Commissioner Andersen and I feel good about this.
7	CHAIR TOLEDO: Thank you. Anything you want to add
8	about the add to this, Commissioner Andersen?
9	Commissioner Kennedy?
10	VICE CHAIR ANDERSEN: Nope. It's great.
11	CHAIR TOLEDO: Nope. Okay. It's great. It looks
12	reasonable to me.
13	Commissioner Kennedy.
14	COMMISSIONER KENNEDY: Thank you, Chair. Just two
15	small cleanup items. On the Eastern edge of Piedmont, if
16	we could zoom in.
17	COMMISSIONER YEE: Such an eye you have.
18	COMMISSIONER KENNEDY: And some more.
19	COMMISSIONER YEE: Fine.
20	CHAIR TOLEDO: Incredible.
21	COMMISSIONER KENNEDY: There's a little that
22	little speck of yellow on the left side on the Eastern
23	edge of Piedmont.
24	CHAIR TOLEDO: Uh-huh.
25	COMMISSIONER YEE: Coming up Park Boulevard.

1	COMMISSIONER KENNEDY: Yeah. Yeah. Is that is
2	there population in on the left-hand side of that
3	road, there's a little strip of yellow. Yeah. Is that
4	that populated?
5	MS. RAMOS ALON: There are four people here, and
6	five people here.
7	COMMISSIONER KENNEDY: Yeah, I would suggest that we
8	move those to join the people on the other side of the
9	road.
10	COMMISSIONER YEE: Tamina, is that the Piedmont city
11	limit?
12	MS. RAMOS ALON: The Piedmont city limit is the
13	purple. So it's the Piedmont the yellow would
14	still be Oakland.
15	COMMISSIONER YEE: Right. Okay. Yeah. That's a
16	good move, then. Thank you, Commissioner Kennedy.
17	COMMISSIONER KENNEDY: And then at the Northern end
18	of the park on the Eastern edge of this district, I think
19	it was.
20	COMMISSIONER YEE: Oh, Joaquin Miller, perhaps?
21	COMMISSIONER KENNEDY: Yeah. There's that
22	little it almost looks like kangaroo ears or something
23	up at the top there. Again, that looks like part
24	of oh, I see. That's all Oakland.
25	CHAIR TOLEDO: Uh-huh.

371



372 1 COMMISSIONER YEE: Yeah. 2 COMMISSIONER KENNEDY: Okay. It still looks a bit 3 odd. 4 COMMISSIONER YEE: We were going for the park 5 boundary. But the park has actually expanded over time, 6 and so we're thinking that's why it probably crossed 7 over. If we took all of the park, then we would end up 8 with more to the streets to the Northwest, and we didn't 9 want to do that. 10 COMMISSIONER KENNEDY: Okay. Okay. 11 CHAIR TOLEDO: So just for counsel, does the neck 12 cause any problem here? 13 COMMISSIONER YEE: It's not -- it's --14 CHAIR TOLEDO: No population there. 15 COMMISSIONER YEE: -- (indiscernible) park there, 16 yeah. Although, I see a 12 there. 17 CHAIR TOLEDO: It's unpopulated. Okay. Great. Any 18 other changes for the Oakland area? Any other proposed 19 changes for the Oakland area? 20 VICE CHAIR ANDERSEN: Can we zoom out and just see 21 it again? 22 CHAIR TOLEDO: And also, I just wanted to ask if the 23 VICA folks are listening -- and I know they are always 24 listening, if you could send your shapefiles to Voters 25 FIRST email, that would be greatly appreciated. Thank



	373
1	you. As we're working through our maps in the San
2	Fernando Valley.
3	All right. The Oakland area looks good.
4	VICE CHAIR ANDERSEN: What's at the top of East Bay?
5	Oh, that's there that we did.
6	CHAIR TOLEDO: Rodeo
7	VICE CHAIR ANDERSEN: I remember.
8	CHAIR TOLEDO: Yeah.
9	VICE CHAIR ANDERSEN: I got it.
10	CHAIR TOLEDO: Excellent.
11	COMMISSIONER YEE: So I recommend we take
12	finalize this.
13	CHAIR TOLEDO: I am looking at the room, in
14	the in our portal. Everyone is in agreement, or at
15	least we have consensus a general consensus is what
16	I'm seeing. So let's move on to Redwood City. Let's
17	accept it. Let's move on to Redwood City. And then if
18	we have time, we'll go out to Sacramento.
19	COMMISSIONER YEE: Okay. The one unhappy split we
20	had in Redwood City was I'm sorry, in this district
21	was Redwood City. You'll recall, we tried to split the
22	Lamar Hill (ph.) parts of Redwood City from the flats.
23	So this is a proposal to make Redwood City whole. We do
24	that by taking in Pacifica to Half Moon Bay, into South
25	Penn (ph.) and also adjusting that line at Gato Santa



1	Cruz to shift a little bit of the unincorporated
2	population. And so this makes Redwood City whole.
3	So wondering if anyone has any thoughts about moving
4	Half Moon Bay with the South Bay communities of you
5	know, all the way down to Los Altos
6	PUBLIC COMMENT MODERATOR: Thirty seconds
7	COMMISSIONER YEE: Mountainview.
8	PUBLIC COMMENT MODERATOR: to break, Chair.
9	CHAIR TOLEDO: Thank you. And it does look like
10	they're in the county of San Mateo. Did we keep the
11	County of San Mateo whole? And we do need to go break in
12	a minute, so
13	COMMISSIONER YEE: Yeah.
14	CHAIR TOLEDO: you can if somebody knows the
15	answer to that. Well, we don't, right? We have a
16	portion in out of the district, but
17	MS. RAMOS ALON: The county of San Mateo is in three
18	districts, but this actually reduces, it used to be in
19	four; so now it is back in three.
20	CHAIR TOLEDO: That's good. So there's one fewer
21	cut. Looking around the room, any concern about this
22	change? We're getting a lot of consensus here, so let's
23	move let's accept this change, and then we'll go to
24	break, 15 minutes. And then after that, we'll go to
25	Sacramento if we have the shapefiles for the Afghan

374




community. Thank you. 1 2 COMMISSIONER YEE: Thank you, Tamina. 3 (Whereupon, a recess was held 9:53 p.m. until 4 10:10 p.m.) CHAIR TOLEDO: Welcome back to the California 5 Citizens Redistricting. We're in Sacramento exploring 6 7 some communities of interest focused on the Afghan 8 community in Sacramento. 9 Commissioner Akutagawa and Kennedy, can you 10 please --11 MS. WILSON: Yeah. 12 CHAIR TOLEDO: -- let -- just tell us a little bit 13 about this Afghan community in Sacramento, and where 14 they're located, and how many people are in this 15 district? 16 MS. WILSON: So here is the COI; I went ahead and 17 added it to West SAC just because the deviation is lower 18 here. So this would -- bringing it over to West Placer 19 would bring it too far over. We are at a 5.09. This 20 goes out to Manzanita Avenue, in their COI testimony I 21 read, and it said West of Manzanita Avenue. So that's 22 what we took in and followed their shapefile. I think we 23 could explore bringing this in and either putting La 24 Riviera or McClellan Park into West Placer SAC to balance 25 That's the short, and that's all I have to say. it.



CHAIR TOLEDO: Can you what are your thoughts
about the opportunities and the challenges of
putting of shifting these populations?
MS. WILSON: I think it's, you know, community
interest for your decision. But
CHAIR TOLEDO: Uh-huh.
MS. WILSON: but making a swap like it's at
5.09, so it's not very high. So taking one of these out
would do the trick.
CHAIR TOLEDO: So potentially taking out Rosemont or
swapping out Rosemont might do the trip trick; is that
what you're saying, or is it
MS. WILSON: Sorry, it's La Riviera.
CHAIR TOLEDO: Oh, La Riviera and McClellan Park.
MS. WILSON: Well, I just see those as kind of an
easy fix for one of these two to move out. They're both
not very big, but enough to bring the deviation down.
CHAIR TOLEDO: So we're looking at La Riviera or
McClellan Park as potential swaps. Thoughts from the
floor? Linda Commissioner Akutagawa, and then
Commissioner Fernandez, and then we'll oh, my my
face wasn't showing. Here we go.
COMMISSIONER AKUTAGAWA: I'll have Commissioner
Fernandez go first.
CHAIR TOLEDO: That's good.

1	COMMISSIONER AKUTAGAWA: I think got my question in,
2	so thanks.
3	CHAIR TOLEDO: Commissioner Fernandez, then.
4	COMMISSIONER FERNANDEZ: Yeah.
5	CHAIR TOLEDO: And then Commissioner Sinay.
6	COMMISSIONER FERNANDEZ: Thank you, Chair. I would
7	prefer not to move La Riviera, because that's somewhat
8	close to SAC State and some of the housing in that area.
9	Maybe McClellan Park might be a better swap. Is that
10	what you said, Kennedy, was McClellan Park or La Riviera?
11	Yeah, I would I would prefer to keep La Riviera where
12	it is. Thank you.
13	CHAIR TOLEDO: Thank you. Commissioner Sinay.
14	COMMISSIONER SINAY: I'll be honest. At this hour,
15	I do not remember what all the communities of interest
16	were, and there were a lot here; and we did a lot of work
17	to make sure we had different communities of interest
18	together.
19	CHAIR TOLEDO: Uh-huh.
20	COMMISSIONER SINAY: So my concern would be, if we
21	do anything, it's just going to mess up another one. I
22	just really want us to be careful, because I feel like we
23	worked really hard and really, really, really, really
24	long in this area, and that we may just do less harm if
25	we (audio interference).



1	CHAIR TOLEDO: Thank you. So Let's go to
2	Commissioner Akutagawa, then Fernandez.
3	COMMISSIONER AKUTAGAWA: I think we've been hearing
4	consistently about this particular COI. I think there
5	were some other COIs we weren't able to meet, but I think
6	this seems like this one, based on what I've read, that
7	we can accomplish now that we have the shapefiles, and
8	the addition is a lot smaller than the entirety of
9	Carmichael.
10	So you know, as much as we can, I think we've tried
11	to make sure that we've, you know, tried to keep the COIs
12	together. And this one seems like, for a refugee
13	community, it would be important for them to be able to
14	be together.
15	CHAIR TOLEDO: Commissioner
16	MS. WILSON: And
17	CHAIR TOLEDO: I'm sorry, Kennedy.
18	MS. WILSON: If I may, just from, you know,
19	testimony in courts I've worked with, I have seen
20	McClellan Park, North Highlands and Foothill Farms being
21	a COI.
22	CHAIR TOLEDO: So the so in fact, these
23	would it would be appropriate to put McClellan, North
24	Highlands, and Foothill, based on community of input
25	testimony is what you're saying?

378




1 MS. WILSON: Yes.

2 CHAIR TOLEDO: Potentially.

С	MC WIISON, Thatle week actorticlly byt
3	MS. WILSON: That's yeah, potentially, but
4	CHAIR TOLEDO: That the COIs are aligned. Okay.
5	MS. WILSON: yeah, that's a COI that I have seen.
6	CHAIR TOLEDO: Okay. Thank you. Commissioner
7	Fernandez, you have additional testimony or advice
8	COMMISSIONER FERNANDEZ: Yes.
9	CHAIR TOLEDO: suggestions?
10	COMMISSIONER FERNANDEZ: One of those. I'm glad you
11	gave me choices. Can you Kennedy, can you please zoom
12	into that area that you have highlighted? I didn't I
13	kind of cut the tail end of the boundaries.
14	MS. WILSON: Oh, yes, of course. So we have here at
15	the top is Winding Way, and then this is Manzanita Avenue
16	going down on the Eastern border, and then towards the
17	bottom we have Kenneth Avenue here and El Camino Avenue.
18	And then just following the COI that was sent in, I'm
19	just following their shapefile lines, but those are or
20	this is actually Fair Oaks Boulevard.
21	COMMISSIONER AKUTAGAWA: Right. The COI I read did
22	say Fair Oaks Boulevard.
23	MS. WILSON: Yes, and that's my apologies. Fair
24	Oaks Boulevard, not
25	COMMISSIONER AKUTAGAWA: Yes.

COMMISSIONER KENNEDY: -- well, and Manzanita Avenue 1 2 turns into Fair Oaks Boulevard. 3 COMMISSIONER AKUTAGAWA: Right. And that's what 4 they -- it was Fair Oaks and Eastern Manzanita, 5 so -- okay. MS. WILSON: So those ran into each other. 6 7 COMMISSIONER AKUTAGAWA: All right. Thank you. I 8 was just trying to make sure it wasn't running into a major -- okay. Thank you. 9 10 CHAIR TOLEDO: Commissioner Fernandez, what are your 11 thoughts about the swap? And others. 12 COMMISSIONER FERNANDEZ: Let me think. I would 13 honestly prefer to keep Carmichael together, 14 but -- because that's one -- somebody's playing, because 15 that's -- that is a separate COI also, is to keep the 16 communities full. So I'm --17 CHAIR TOLEDO: Jaime. 18 COMMISSIONER FERNANDEZ: -- either way at this 19 point. It's midnight. 20 CHAIR TOLEDO: -- so --21 COMMISSIONER FERNANDEZ: It's Tuesday. 22 CHAIR TOLEDO: -- okay. So let's hear from others. 23 Commissioner Sinay. 24 COMMISSIONER SINAY: Yeah. I think I'm going to say 25 the same thing as Commissioner Fernandez. I mean, we've



1	got a lot of testimony kind of saying keep Carmichael
2	together, keep Carmichael with Arden-Arcade together.
3	And I guess here we keep parts of both of those together.
4	And then we've got another I mean, I just feel like we
5	work part of why we worked so hard here was there was
6	this priority to keep cities whole, and that's why we
7	couldn't do that Viejo. And yes, I'm going to bring up
8	Viejo again. And so I just either way, but let's be
9	consistent. I mean, we can't
10	CHAIR TOLEDO: Thank you, Commissioner Sinay.
11	Commissioner Akutagawa.
12	COMMISSIONER AKUTAGAWA: I just want to remind
13	everybody that as much as we want to keep cities whole,
14	they're on the same level as COIs. And I believe what I
15	read is the reason to keep Carmichael with Arden-Arcade
16	was because of this refugee community. And so that's
17	what I read. So anyways, COIs and cities are on the same
18	level; they're number 4. So that's all I'll say.
19	CHAIR TOLEDO: Okay. Looking for general consensus
20	here. Okay. Anyone in opposition to this change? I'm
21	looking for opposition at this point. Or not. Is not
22	willing not able to live with this.
23	Commissioner Sinay.
24	COMMISSIONER SINAY: I'm not in opposition. I'm
25	just getting I just think we need I feel like when

www.escribers.net | 800-257-0885

1	I bring up communities of interest, people kind of go
2	over it really quickly, and it's not important. I do
3	feel that we're gotten to the point we are in the
4	12th hour, literally, and it's time, you know just
5	let's be more either we put in all the communities of
6	interest that everyone brings up, because when another
7	place is when they've been brought up, people ignore
8	them; or we just you know, this is really pretty late
9	into the process to try to look up every COI that we
10	might be missing, because we're going to be missing them.
11	I mean, you know, we San Pedro asked not to be
12	with Long Beach and they asked to be together. They
13	got they're not with Long Beach, necessarily, but
14	they're not together. I mean, we've been hacking, and
15	all over the place doing all sorts of things. So yes,
16	let's move forward on this. But let's also agree that
17	it's time not to dig deep into the COIs, but to just move
18	forward.
19	CHAIR TOLEDO: Thank you, Ms. Sinay or
20	Commissioner Sinay. And you know, it's hard when we're
21	balancing COIs and having to make difficult decisions.
22	I'm looking for general consensus here. No, I don't see
23	anyone particularly loving it or not you know, not
24	particularly opposed, so or not in opposition, I
25	should say. It's late, so I'm not as clear as I should

www.escribers.net | 800-257-0885

1	be.
2	So with that, I do see general consensus to move
3	forward as folks can live with this change. And it
4	potentially brings together the Afghan refugee
5	community or it does bring together the Afghan refugee
6	community. Fabulous. So with that, we will move back
7	down to Los Angeles, San Fernando Valley. It's the last
8	region to be looked up. And so we will thank you so
9	much, Kennedy. Thank you for staying with us, for
10	everything you do for us, and for helping us through the
11	Northern California Assembly Districts; really appreciate
12	it. Thank you, Karin, too, for all you do.
13	UNIDENTIFIED SPEAKER: Just hi. Just one moment,
14	please. Jaime is on the way over here. She's just
15	talking with Commissioner Sadhwani.
16	CHAIR TOLEDO: Excellent. Thank you so much. And
17	thank you all for everything you're doing. And we will
18	switch over.
19	Kennedy, anything you have to say before you go?
20	MS. WILSON: Good night.
21	CHAIR TOLEDO: Good night and have a good evening.
22	Sleep well. Thank you, again.
23	MS. WILSON: You, too.
24	CHAIR TOLEDO: So we're going to take a five-minute
25	break so that we can switch line drawers and get a glass

1	of water, maybe some caffeinated drinks, and then we'll
2	be right back. I do see that I do hear that there has
3	been some progress made in the San Fernando Valley, so
4	let's keep our fingers crossed. All right. We'll see
5	you in a couple of minutes.
6	(Pause)
7	CHAIR TOLEDO: Welcome back to the California
8	Citizens Redistricting Commission. We are looking at the
9	San at the San Fernando Valley region. This is our
10	final region before we complete our maps. And I believe
11	we have two versions of a map. So I will turn it over to
12	Jaime and Sara to walk us through all of the iterations
13	that they've been able to walk through over the last half
14	hour or so, and to present on the options.
15	COMMISSIONER SADHWANI: Yes. So I'll just start us
16	off, and then Jaime can walk us through some of the
17	options. I'll just note we were able to identify and
18	find the VICA shapefiles, thankfully. Unfortunately,
19	what we received seemed to be based on an older version
20	of our map, not on where we are right now with different
21	proportions of Glendale, it seemed.
22	So it didn't fit with what we had exactly. So
23	the it the proportions were still off, the
24	deviations were still off. So we took a stab at
25	reworking something. Yeah, let us know what you think.



1	We have two different versions. I think, notably, we
2	took Glendale, Burbank out of that that East SFV
3	district, which is, you know, where, you know, going up
4	to Sylmar, San Fernando, Pacoima.
5	In that area, you'll notice that that has most
6	certainly connected many of those communities of interest
7	that we've heard from, many essential workers and others.
8	It does still pair Glendale all the way out to Woodland
9	Hills. We offer two versions; neither is perfect, for
10	sure.
11	In the one that we're looking at right now and
12	I'll let Jaime talk more about it, we are certainly
13	cutting into Neighborhood Councils districts; and we are
14	doing so kind of close to the 101. And I recognize that
15	was not something anyone is asking for. But at the same
16	time, we're trying to work with what we have, and keep
17	the changes localized and meet all of our goals. So this
18	is one option.
19	And then a second option that we'll I'll let
20	Jaime go through this, and a second option that you're
21	going to see in just a second is going to take a look at
22	Woodland Hills, in particular, and bringing that in to
23	that central SFV.
24	So Jaime, do you want to walk us through some of
25	these options that we looked at?

ecribers

1	MS. CLARK: Sure. So for both options, SCV and East
2	SFV are the same; so I'm just going to sort of show those
3	first, and then move on to the other ones. So Santa
4	Clarita Valley with this is included with Granada Hills,
5	Northridge areas, Porter Ranch, Chatsworth, West Hills,
6	and Bell Canyon.
7	In East SFV, it's Sylmar, San Fernando, Mission
8	Hills, Pacoima, Arleta, Sun Valley, NoHo areas, Greater
9	Valley Glen, Sum Lanta Hunga, and Foothills Trails, and
10	includes the Burbank Airport. As Commissioner Sadhwani
11	noted, Glendale and Burbank are not with these other
12	communities along the 210.
13	And as such, this South SFV-based district includes
14	Glendale, North of 134, Burbank, except for the areas
15	around the airport, North Hollywood Neighborhood Council,
16	Greater Toluca Lake, Studio City, Sherman Oaks, South of
17	POSO. And then Encino, Tarzana, and Woodland Hills areas
18	South of the 101.
19	CHAIR TOLEDO: Uh-huh.
20	MS. CLARK: And then the other version, which I will
21	switch to right now one moment, please, while I load
22	that up, basically, is very similar in the South SFV
23	district. And instead of following the 101, it keeps
24	more Neighborhood Council areas full, but it includes
25	it includes Woodland Hills with the Central SFV-based

1 district. So you can see here --2 CHAIR TOLEDO: Thank you. 3 MS. CLARK: -- Woodland Hills, Warner Center is with 4 Central SFV. And Glendale and Burbank go out to Tarzana. 5 CHAIR TOLEDO: Thank you, Jaime. And Commissioner 6 Sadhwani. 7 Any comments on the floor? And I think we do have 8 three options. So the three options that we have is, 9 one, we have a map that we -- that the community didn't 10 particularly like, but that we had consensus on two days 11 ago. 12 And then we have these two additional that we're 13 working through. If we could, you know -- and it's 14 getting late, so let's try to see if we can find a 15 consensus on this. And maybe -- maybe the option is that 16 we stick with the ones we have approved now, and that 17 we -- we don't have to make a final decision on these 18 until the 18th of December, but we have general consensus 19 throughout the maps. And it is difficult at this late 20 hour to really make final decisions on this, 21 so -- Commissioner Sadhwani, what are your thoughts? 22 And the rest of the floor, what are your thoughts? 23 Because -- especially if we're going to be making such 24 important decisions in the final region, trying to redraw this whole area with -- now we -- we've lost a couple of 25



387

1 Commissioners as well.

2	COMMISSIONER SADHWANI: Yeah. I mean, I'm I
3	would be fine to like, let this region sit with anyone of
4	those versions, and happy to continue to work with Jaime.
5	We might maybe we'll get additional testimony as well
6	about different iterations. I mean, I think what I'm
7	hearing is that we're we are feeling really good about
8	Los Angeles underneath this.
9	CHAIR TOLEDO: Yes.
10	COMMISSIONER SADHWANI: And so whatever changes we
11	make need to be localized here. So I would feel totally
12	comfortable to continue working on this. But I see other
13	hands. So I'm happy to hear what other folks are
14	thinking. And yeah.
15	CHAIR TOLEDO: Commissioner Turner, Commissioner
16	Sinay.
17	COMMISSIONER TURNER: Yeah. I think the maps have
18	great potential. And I would just like to
19	understand Jaime, could you tell me between the two
20	presentations that were just made, what are the
21	differences, just the high level? I didn't get it. Not
22	what's different from
23	MS. CLARK: So the
24	COMMISSIONER TURNER: what we've had before;
25	what's the difference in those two?



1	MS. CLARK: so the difference in these two is that in
2	this version, Woodland Hills Warner Center is almost
3	entirely included with these central San Fernando Valley
4	areas that I'm circling with the hand right now
5	COMMISSIONER TURNER: Uh-huh.
6	MS. CLARK: whereas in the other version that we
7	saw, Glendale and Burbank go all the way out to the
8	sort of the edge of where I'm highlighting with the hand
9	now, and then these areas, which are North of the 101,
10	are included in central San Fernando Valley. So a
11	difference
12	COMMISSIONER TURNER: So
13	MS. CLARK: is that more Neighborhood Council
14	areas are split. And in this one, Woodland Hills Warner
15	Center is still split the split is smaller, and it's
16	with these central San Fernando Valley-based districts.
17	So yeah.
18	CHAIR TOLEDO: Commissioner Sinay.
19	COMMISSIONER SINAY: I was going to ask what I think
20	you just answered at the end, which is, there's less
21	splits in this version we're looking at right now than
22	the prior version. And if that's so what I would like
23	us to think about is actually
24	I hear what you're saying, Chair, but I would like
25	us to throw out the map that wasn't working and maybe

1	keep two of, you know, these two maps with this one that
2	has the least amount of splits in the map visualization
3	now so the iteration the map iteration so that
4	the community can give us input on this one. Because I
5	would rather us not leave one in the map tool and
6	continue to get input on the wrong, you know on the
7	map that we know they don't like, that at least if we're
8	on the right path or we can find out if we're on the
9	right path, but I don't want to leave the one that
10	they've already been critiquing, and we've already done
11	some work to fix.
12	CHAIR TOLEDO: Commissioner Turner.
13	COMMISSIONER TURNER: Yep, I totally agree. I think
14	that's where we cause confusion when we leave too many
15	things out.
16	CHAIR TOLEDO: Uh-huh.
17	COMMISSIONER TURNER: And it would be great if we
18	can even say what our favorite of these are, and then
19	just get the community to respond from that. Because the
20	other iterations are posted, they will see them, they'll
21	have that as an option, but perhaps we can say this is
22	what we're leaning towards. And I'd love to lean towards
23	the one with the fewer splits, but one of these two.
24	CHAIR TOLEDO: So let's compare the two. And I'm
25	going to look around the room to see if we have



consensus. Okay. Let's take a look at the two. 1 2 MS. CLARK: So we can't look at them side by side, 3 so just everybody take a good look at this one, and then 4 I'm going to switch to the other version. So just again, 5 highlighting the -- in this one, Woodland Hills Warner 6 Center is with these areas I'm circling, and Glendale and 7 Burbank only go out to Tarzana; so that's the difference, 8 so just commit that to memory, please. 9 CHAIR TOLEDO: Oh, that's a good idea. 10 COMMISSIONER SINAY: We're all going to be dreaming 11 this map now. 12 CHAIR TOLEDO: I lost it. It looks exactly the 13 same. 14 COMMISSIONER FERNANDEZ: Are you messing with 15 (indiscernible)? 16 MS. CLARK: No, I'm not trying to. 17 CHAIR TOLEDO: Now I feel like I'm in the optometry 18 office. Yeah, that's very different. 19 MS. CLARK: So here is -- again, this district, it's 20 these -- the areas I'm circling are the same in both 21 versions, and then this line goes down and follows the 22 highway, and this district goes from Glendale out to the 23 county border and includes this part of the Woodland 24 Hills area. So basically, this district is longer. 25 CHAIR TOLEDO: Uh-huh.



MS. CLARK: And in the other version, this district 1 2 includes this area; those are the differences. 3 COMMISSIONER SINAY: Can you put the other one back 4 on? 5 CHAIR TOLEDO: Uh-huh. MS. CLARK: One second, please. 6 7 COMMISSIONER SADHWANI: So while Jaime's doing that, 8 I'll just note, like, Woodland Hills -- from what I know of Woodland Hills, is -- it's pretty different than Van 9 10 Nuys and other areas in the central SFV area. And we've 11 heard testimony in the past about the differences that 12 exist within the San Fernando Valley, which is why these 13 maps -- you know, even as we were drawing them, we're 14 just trying to find solutions in a -- in the time that we 15 have. They give me a little bit of pause, and you know, 16 so I -- you know, this map that we're looking at here 17 brings in all of Woodland Hills; definitely a different 18 sort of profile from some of the other areas in the 19 central SFV region. But given the Glendale/Burbank 20 piece, right, that we have Glendale to contend with here 21 in this area, we -- Glendale can either go North or it 22 can go West. And so I think Commissioner Vazquez's map 23 had it going North; in this iteration, we have it 24 shifting westward. These are the things that we're kind 25 of playing around with and this was as much as we could

392



1	do in the time that we had, but certainly, I think I
2	know that we're scheduled on December 18th to come back
3	to not just Assembly, but Assembly, Senate, and Board of
4	Equalization, but if there's a desire to continue kind of
5	thinking about this, I think that could be an upper
6	this might be a reasonable place to spend a little time
7	on the 18th, and we could come back with some additional
8	ideas for this region if need be.
9	CHAIR TOLEDO: Yeah, and we can also ask the
10	community to provide additional ideas, including VICA,
11	who's been so active in this area.
12	So Commissioner Sinay, Commissioner Fornaciari.
13	It's best if they use their latest version of the
14	maps.
15	Commissioner Sinay
16	COMMISSIONER SINAY: I would like
17	CHAIR TOLEDO: and Fornaciari.
18	COMMISSIONER SINAY: I would like us to use this
19	map, and I would also like us to explore it because it
20	looks like East San Fernando Valley is at a negative, and
21	South San Fernando Valley is at a positive, if it's
22	possible to add more of Burbank I mean, to make
23	Burbank more whole. I know that might change it.
24	And I'm not saying now, Jaime, so you don't have to
25	worry; I'm just saying as we're exploring. But it would



	394
1	be great if we could I would say this map.
2	CHAIR TOLEDO: So you're suggesting we balance the
3	two the central SFV and the East SFV in terms of
4	population.
5	COMMISSIONER SINAY: Yes, but very specifically with
6	Burbank.
7	CHAIR TOLEDO: And very specifically with Burbank.
8	I get you.
9	All right. Commissioner Fornaciari.
10	COMMISSIONER FORNACIARI: Yeah, I was going to say I
11	would go with this map to get feedback on.
12	CHAIR TOLEDO: Uh-huh.
13	COMMISSIONER FORNACIARI: And Jaime, we owe you a
14	vacation.
15	CHAIR TOLEDO: We do, a big one. We'll take you to
16	our next vacation.
17	Commissioner Sadhwani, and then Commissioner
18	Kennedy.
19	COMMISSIONER SADHWANI: Yeah, I just wanted to note,
20	responding to Commissioner Sinay, the challenge with
21	Burbank is that it it's the gateway to Glendale; so
22	where Burbank goes, if it goes in whole, so must
23	Glendale. So that's the one thing that we're just trying
24	to play around with because of the geography of how
25	there the those two are so closely connected. And



1	they are, right? I mean, they certainly are very much
2	connected, also culturally as well, but that's definitely
3	one of the key pieces that we're thinking about.
4	CHAIR TOLEDO: Thank you.
5	Commissioner Kennedy, Commissioner Fornaciari.
6	COMMISSIONER KENNEDY: My own preference at this
7	point would be to continue with the current maps, but ask
8	the team working on it to continue to look at other
9	options and see what other options we have by the time we
10	get back to this on the 18th. Thank you.
11	CHAIR TOLEDO: Thank you.
12	Commissioner Fornaciari.
13	COMMISSIONER FORNACIARI: Just a question. Is this
14	210 over here, where I'm waving my mouse, is that correct
15	at this point, or does that that includes the changes
16	that they made earlier. Okay. Okay. Well, that's
17	something to think about. All right. Thank you.
18	CHAIR TOLEDO: Uh-huh.
19	Okay. So we need to come to some kind of general
20	consensus on it.
21	Commissioner Fernandez.
22	COMMISSIONER FERNANDEZ: I'm sorry, did I miss it in
23	the beginning?
24	Commissioner Sadhwani, were you recommending one of
25	them? And I apologize, you might have said it, but I

395

1 might have missed it.

COMMISSIONER SADHWANI: I mean, maybe this
splitsville one, right, where it's splitting through
along the 101, at least those areas are a little bit more
connected than the Woodland Hills one this one that
we're looking at. But I mean, either one, honestly,
whatever the Commission feels comfortable with, I'm
definitely happy to collect public comment on this area
and continue to work with Jaime to think about additional
potential options when we have more than twenty minutes
to do so.
CHAIR TOLEDO: Commissioner Fernandez.
COMMISSIONER FERNANDEZ: Well, I guess at this point
I'm kind of leaning towards this one or the other new one
only because the feedback so far has been the one we have
now is horrible. So I feel if we at least post, maybe
we're getting warmer, maybe we're getting colder, but at
least that gives us another gives us different
feedback.
CHAIR TOLEDO: Okay. Commissioner Fornaciari,
Commissioner Yee.
COMMISSIONER FORNACIARI: Yeah, I think that, you
know, now that now this is our constraint at this
point, right? I mean, this is the constraint. The
feedback we're going to get is within the constraint that



	397
1	we have, and so you know, I think that will help guide us
2	to get to a better place.
3	CHAIR TOLEDO: Thank you.
4	Commissioner Yee and Commissioner and rather,
5	Jaime.
6	COMMISSIONER YEE: Yeah, thanks to everyone who's
7	worked on this. You know, I'm thinking whatever we post,
8	we're going to get feedback, and it's going to be mixed,
9	you know? And if we post the other one, we'll get
10	feedback, and it's going to be mixed. So I'm looking for
11	help how and not being personally familiar with this
12	area looking for help. How am I going to weigh which
13	side of the mix to fall, you know? What principles, what
14	general things can we say about this area that are going
15	to help guide my thinking? You know, Commissioner
16	Sadhwani just mentioned some things about West Hills, for
17	instance. You know, just looking for some help to make
18	that decision.
19	CHAIR TOLEDO: Thank you, Commissioner.
20	Or rather, Commissioner Akutagawa, and then I think
21	we had Karin and Jaime who had something to say, too.
22	COMMISSIONER AKUTAGAWA: I was just going to ask
23	Commissioner Yee what kind of what kind of help are
24	you looking for that could be helpful?
25	COMMISSIONER YEE: You know, anything that could

1	help me you know, help me lean one way or the other.
2	I mean, you know, for instance, the Mulholland Drive, you
3	know? But I mean, this is the one input that's been so,
4	you know, clear and consistent. Well, that really helps,
5	right? Because I really just got started thinking. I
6	don't know, you know, whatever help is decided.
7	CHAIR TOLEDO: So let's see if Karin and Jaime have
8	some thoughts.
9	I think you're on mute.
10	MS. MAC DONALD: Yeah. Oh, very sorry. I didn't
11	realize you called on us.
12	Hello, Commissioners. I just need to just say
13	something, just realistically speaking, about continuing
14	to map on the Assembly and looking at your schedule and
15	of the schedule that we have been working. So when we're
16	not sitting in meetings, we are all working with at least
17	one of you. And for Jaime in particular, that has meant
18	working twenty-hour days right now, or eighteen-hour
19	days. So we're going to Congress tomorrow, and we're
20	going to be mapping with one or more of you on Congress
21	starting tomorrow. I don't know when there is time to
22	continue to work on the Assembly. I just don't know.
23	There's just not we just don't have the capacity. I'm
24	sorry. I mean, we're burning the candles on both ends
25	here, and we're really at the limit. It's, what, 12:37

escribers

1	right now. We've been working since this morning at 9, I
2	think, in meetings. And I know you also have long days,
3	but, you know, we're going to be mapping tonight. We're
4	putting maps together tonight, and then tomorrow morning
5	it's going to continue. So it's just really it's
6	unrealistic to think that there's going to be much more
7	happening on Assembly unless you take some days off.
8	Just wanted to throw that out there. And I know this is
9	not going to be a popular little statement here, and I
10	apologize. That's my job to be the unpopular one, so
11	there you go.
12	CHAIR TOLEDO: Thank you, Jaime Thank you, Karin,
13	rather.
14	Commissioner Fernandez, Commissioner Akutagawa.
15	COMMISSIONER FERNANDEZ: Yes. And I do agree with
16	Karin, so thank you for that. I think we have to make a
17	decision, because we've got to move on. And if there's
18	something, you know, that comes up that we can change
19	later that's somewhat quickly, that's great, but I would
20	recommend we go with the one right now that's on the
21	screen.
22	CHAIR TOLEDO: Okay. Commissioner Akutagawa,
23	Commissioner Turner.
24	COMMISSIONER AKUTAGAWA: Yeah, first off, Jaime and
25	Karin, thank you so much for just hanging in there with

ecribers

1 You know, while we're up late, you're up late, and us. 2 even later than us, too, so I wanted to first say that. Secondly, I do like this newer map better than the 3 4 previous maps. I think it -- there's pairings or 5 groupings that make more sense from a city's perspective, 6 and I think we can try to get some of the reactions from 7 there, and yeah. Thank you. 8 CHAIR TOLEDO: Commissioner Turner. 9 COMMISSIONER TURNER: Yes. Love, kisses, hugs. 10 Thank you, line drawers. I think this is the right map 11 for us to go forward with. 12 CHAIR TOLEDO: Okay. So let's just get general 13 consensus if this is the map that we're going to go with. 14 Looking around the room. I mean, whether we can live 15 with it -- the standard is whether we can live with it, 16 right? So let's say we can kind of live with it. I'll 17 live with it. All right. And I think -- let me just 18 make sure everyone else can live with it. Everyone else 19 is asleep, so I think for now we'll live with it, and 20 we'll decide on the 18th, right, whether this is the map 21 we're going to take. 22 All right. Moving forward. So Karin, I will ask 23 you if you could number the map -- number it across so 24 that we can try to nest the Assembly's district with the 25 State Senate.

www.escribers.net | 800-257-0885

cribers

1	MS. MAC DONALD: We can do that, and we'll do that
2	offline. And we will not be able to post that tomorrow
3	morning by 8 o'clock, obviously, so it's going to take a
4	couple of days doing, you know, all the various checks
5	and so forth. So we'll let you know tomorrow a good
6	estimate of when you can expect it, but I'm guessing a
7	couple of days with PDFs and all of that, if that works.
8	CHAIR TOLEDO: Thank you so much. And with that, we
9	will be adjourning. Thank you, everyone. Thank you,
10	staff. Thank you thank you, Karin and all the line
11	drawers. Thank you to everyone. Thank you to the public
12	who's still listening to us, and to the Commissioners.
13	We will be back tomorrow at, I believe, 11 a.m.
14	UNIDENTIFIED SPEAKER: Today.
15	COMMISSIONER TURNER: Chair?
16	CHAIR TOLEDO: Today. Today. We're back today at
17	11 o'clock.
18	COMMISSIONER TURNER: Chair?
19	CHAIR TOLEDO: Yes, thank you, Commissioner yes.
20	COMMISSIONER TURNER: Quick question for Kimberly.
21	The least amount of splits for San Fernando Valley was
22	decided, correct?
23	CHAIR TOLEDO: We decided to go with the map that
24	had the fewer
25	COMMISSIONER TURNER: That's right

CHAIR TOLEDO: -- splits. COMMISSIONER TURNER: -- Kimberly. Thank you. CHAIR TOLEDO: All right. So we will be moving forward, and we will have --we'll be meeting tomorrow, 11 a.m., working on the Congressional maps. Thank you all. And we will see each other -- get a good night's sleep, we'll see each other tomorrow. (Whereupon, the 2021 Citizens Redistricting Commission (CRC) meeting adjourned at 12:40 a.m.) cribers

	403
1	CERTIFICATE OF REPORTER
2	
3	I do hereby certify that the testimony in the
4	foregoing hearing was taken at the time and place therein
5	stated; that the testimony of said witnesses were
6	reported by me, a certified electronic court reporter and
7	a disinterested person, and was under my supervision
8	thereafter transcribed into typewriting.
9	
10	And I further certify that I am not of counsel or
11	attorney for either or any of the parties to said hearing
12	nor in any way interested in the outcome of the cause
13	named in said caption.
14	
15	IN WITNESS WHEREOF, I have hereunto set my hand this
16	28th day of December, 2021.
17	
18	
19	A
20	
21	PETER PETTY, Court Reporter
22	
23	
24	
25	
	ecribers

	404
1	CERTIFICATE OF TRANSCRIBER
2	
3	I do hereby certify that the testimony in the
4	foregoing hearing was taken at the time and place therein
5	stated; that the testimony of said witnesses were
6	transcribed by me, a certified transcriber and a
7	disinterested person, and was under my supervision
8	thereafter transcribed into typewriting.
9	And I further certify that I am not of counsel or
10	attorney for either or any of the parties to said hearing
11	nor in any way interested in the outcome of the cause
12	named in said caption.
13	I certify that the foregoing is a correct
14	transcript, to the best of my ability, from the
15	electronic sound recording of the proceedings in the
16	above-entitled matter.
17	
18	Low Rakton
19	LORI RAHTES, CDLT-108
20	
21	
22	
23	
24	
25	
	escribers
	www.escribers.net 800-257-0885