STATE OF CALIFORNIA

1

CITIZENS REDISTRICTING COMMISSION (CRC)

In the matter of:

CRC VISUALIZATION MEETING

Southern California

FRIDAY, OCTOBER 29, 2021

9:30 a.m.

Reported by:

Peter Petty

APPEARANCES

COMMISSIONERS Trena Turner, Chair Pedro Toledo, Vice-Chair Isra Ahmad, Commissioner Linda Akutagawa, Commissioner Jane Andersen, Commissioner Alicia Fernández, Commissioner Neal Fornaciari, Commissioner J. Ray Kennedy, Commissioner Sara Sadhwani, Commissioner Patricia Sinay, Commissioner Derric H. Taylor, Commissioner Angela Vázquez, Commissioner Russell Yee, Commissioner

STAFF

Alvaro E. Hernandez, Executive Director Ravindar Singh, Administrative Assistant Anthony Pane, Chief Counsel Marcy Kaplan, Director of Outreach Ashleigh Howick, Field Lead - Northern California Jose Eduardo Chavez, Field Lead - Central California Kimberly Briggs, Field Lead - Southern California, L.A. Andrew Amorao, Field Lead - Southern California, San Diego

<u>TECHNICAL CONTRACTORS</u> Kristian Manoff, AV Technical Director/Comment Moderator

LINE DRAWING TEAM

Kennedy Wilson, Q2 Data & Research, LLC Karin MacDonald, Q2 Data & Research, LLC Jaime Clark, Q2 Data & Research, LLC Tamina Ramos Alon, Q2 Data & Research, LLC Andrew Drechsler, Haystaq DNA John O'Neill - Haystaq DNA

VRA COUNSEL Strumwasser & Woocher

Dale Larson David Becker

Also Present

PUBLIC COMMENT Richard Scott Stratton Luz Gallegos, TODEC Legal Center Alana Noemi Kathy Tavoularis, City of Orange Ulah Meambor Jimena Unidentified Speaker Betty Wilson Maribel Mariquens Thomas Moore, City of Seal Beach Unidentified Speaker Unidentified Speaker Unidentified Speaker Martha Howard, Latina Association of Riverside County Eddie Torres, Inland Coalition for Immigrant Justice Steve Knoblock, City of San Clemente Kevin Muldoon, City of Newport Beach Unidentified Speaker: Amanda Hernandez Christine Row Jeremiah Unidentified Speaker Unidentified Speaker Jennifer Jones Helen Hutchison, League of Women Voters Casey Schoen Michael Perry Deanna Kitamura, Asian Americans Advancing Justice Darin Gale Wavne Juanita Salas Dan Carson, City of Davis Maritza Kate Laddish Unidentified Speaker Unidentified Speaker Lucas Zucker, CAUSE Nathan Unidentified Speaker Sky Allen, IE United Unidentified Speaker Analisa Vargas, CNC Joe Zosky Jose Rodriguez, City of National City



www.escribers.net | 800-257-0885

```
Also Present
```

PUBLIC COMMENT (continued)

Steve Van Dorn Theodora Johnson Unidentified Speaker Lori Shellenberger, California Common Cause Tom Tim McOsker Alejandro Flores Unidentified Speaker Adam Smith Sally Johnson Unidentified Speaker Tamika Bridgewater Adria Orr, Advancing Justice Asian Law Caucus Unidentified Speaker Mr. Hernandez Alejandra Ponce de Leon, Advancement Project California Unidentified Speaker Debra Lee Dowling Unidentified Speaker Unidentified Speaker Justin Rebekah Swanson, City of Hesperia Rischi Paul Sharma, City of Laguna Niguel Unidentified Speaker Brian Stuart Waldman, San Fernando Redistricting Commission Unidentified Speaker Unidentified Speaker

	5
INDEX	
	PAGE
Call to Order and Roll Call	5
Public Comment	179

	о
1	PROCEEDINGS
2	Friday, October 29, 2021 9:30 a.m.
3	CHAIR TURNER: Good morning, and welcome to our day
4	3 of our Visualization Meeting for the California
5	Redistricting Commission. I am acting chair, Trena
6	Turner, and excited for what we will accomplish today.
7	We left off yesterday having conversation in regards
8	to our visualizations for the Congressional maps. We
9	were in the Central Valley, just about to move into Los
10	Angeles. And we did receive more public comment on last
11	evening. I was really excited to hear.
12	And so before we move, we are going to stay just a
13	bit longer in the Central Valley. We had a couple of
14	commissioners that had some comments that they'd like to
15	make, and we're going to start with Commissioner Sadhwani
16	this morning.
17	COMMISSIONER SADHWANI: Oh. Okay.
18	CHAIR TURNER: Oh, oh.
19	COMMISSIONER SADHWANI: Do we need to do roll call,
20	or?
21	CHAIR TURNER: I did not do roll call. Is everybody
22	here? No, I'm just playing. Okay. I forgot roll call.
23	I'm trying to get on with this business. But yes,
24	please, let's do roll call.
25	FEMALE SPEAKER: Thank you.



1	MR. SINGH: Thank you, Madam Chair.
2	Commissioner Vazquez.
3	COMMISSIONER VAZQUEZ: Here, for the first time.
4	MR. SINGH: Commissioner Yee.
5	COMMISSIONER YEE: Here.
6	MR. SINGH: Commissioner Ahmad.
7	COMMISSIONER AHMAD: Here.
8	MR. SINGH: Commissioner Akutagawa.
9	COMMISSIONER AKUTAGAWA: Here.
10	MR. SINGH: Commissioner Andersen.
11	COMMISSIONER ANDERSEN: Here.
12	MR. SINGH: Commissioner Fernandez.
13	COMMISSIONER FERNANDEZ: Presente.
14	MR. SINGH: Commissioner Fornaciari.
15	COMMISSIONER FORNACIARI: Here.
16	MR. SINGH: Commissioner Kennedy.
17	COMMISSIONER KENNEDY: Here.
18	MR. SINGH: Commissioner Le Mons.
19	Commissioner Sadhwani.
20	COMMISSIONER SADHWANI: Here.
21	MR. SINGH: Commissioner Sinay.
22	COMMISSIONER SINAY: Here.
23	MR. SINGH: Commissioner Taylor.
24	COMMISSIONER TAYLOR: I am present.
25	MR. SINGH: Commissioner Toledo.



1 COMMISSIONER TOLEDO: Here.

2 MR. SINGH: And Commissioner Turner.

3 CHAIR TURNER: I am here.

MR. SINGH: Roll call is complete, Madam Chair. 4 5 CHAIR TURNER: Thank you. I tell you, it's hard to pull anything over on these commissioners. They are 6 7 sharp and ready. We are all present and accounted for. 8 We will now go, as indicated -- thank you for all of 9 your comments. I'd like for you to -- I'd like to 10 encourage you to keep comments coming. Please continue 11 to utilize -- please continue to utilize the tools that 12 we have on our website. We are receiving them real time, 13 as they come in.

8

14 As we continue through this process today, we are 15 looking at our Congressional visualizations. And we will 16 begin with Commissioner Sadhwani, and Commissioners, I'll 17 take hands after her.

18 COMMISSIONER SADHWANI: Great. Thank you so much. 19 So we had left off, before we went to public 20 comment, talking about the Central Valley, and so I 21 wanted to just come back to that region. We had kicked 22 off these several days with some maps from our VRA 2.3 council about some of our VRA obligations throughout the 24 state. And I want us to be really mindful about those as 25 we think about these maps.

cribers

1 I'm not certain that we're hitting all those 2 obligations yet, and in particular, there was some -there was actually some testimony last night that 3 4 resonated with me. We got a lot of testimony last night. 5 A lot of the concern is that we're going very long throughout the Central Valley. We're taking a north-6 7 south approach. And so I really wanted to think about the architecture of the Central Valley and our approach 8 9 there. In particular, and by my count, it was caller 10 number 34, who identified themselves as Cathy (ph.), and 11 Cathy had suggested that, you know, from Bakersfield all 12 the way up to the Stanislaus County border is a very 13 long, long region, and is there a way to make it more 14 compact? And so I want us to take a closer look. One of the other things David Becker had talked 15 16 about with us is having anchor points, and I think 17 this -- as I've been thinking about the map in general, I 18 think the Central Valley, while I think we've generally 19 thought about Los Angeles as being a place where we have 20 to, like, untie the knot, so to speak, and we've used 21 that language, I've been thinking, actually, that the 22 Central Valley is perhaps one of those areas where we 23 need to be spending a little bit more time and focus. 24 And that so much stems from the Central Valley, right? 25 It stems down into the Los Angeles, Southern California



1	region, as well as up into Sacramento and the Bay Area.
2	So my direction here is really around this
3	Bakersfield area, and I'd like to think about ways in
4	which we can make that VRA district, and I understand we
5	do have an obligation there, and making it more compact.
6	In particular, my thought here is that around
7	Bakersfield, that becomes our anchor, right, and other
8	things are going to flow from it. And in particular,
9	rather than having that huge north-south flow, can we
10	pull in those portions of Bakersfield with portions of
11	Kings and Tulare Counties?
12	I'm also really interested in finding out more about
13	Latino CVAP in Bakersfield. I'd love to take a closer
14	look at what those regions actually look like. I think
15	this "curl", as it's been referred to, I think that was a
16	term coming out of 2010. I'm curious if that's really
17	still our obligation, or if it's a slightly different
18	shape. When we look at the maps that were presented as
19	options and ideas for us from some advocacy groups, it
20	looks slightly different. Not so much of a rounded curve
21	or curl, but instead, almost more like a scoop, kind of
22	coming in through Bakersfield, and so I would be really
23	curious to take a closer look at that region, and
24	thinking about concentrating there, and then further
25	going up.

escribers

1 So if Bakersfield were that anchor, so to speak, 2 with that center point around those three counties, we are no longer having that north-south stretch, and we're 3 4 opening ourselves up to additional districts, 5 particularly in the Fresno area. And we've received quite a bit of testimony asking us, while, yes, we do 6 7 have VRA obligations for the protected Latino community 8 in that area, also keeping together some of the AAPI and 9 AMEMSA communities, in particular, the Hmong, the Arabic 10 speaking, as well as Punjabi Sikhs in the Fresno area. Ι 11 have some specific regions, if that's helpful. So I 12 think anchoring in Bakersfield, rethinking how our 13 approach to Fresno.

14 We also received a lot of testimony yesterday with 15 the concern of that other portion of Bakersfield going 16 all the way up, that green region there, all the way up 17 to, is it Tuolumne? Yep. All the way up here. I hear 18 that. I want to be responsive to those folks that were 19 calling in there, but I think this is going to become one 20 of the decision points for the Commission is, do we take 21 that region and continue that north-south divide, or do 22 we end up breaking it up and going further down into the 23 Antelope Valley? I'm not crazy about that idea. We 24 heard so much testimony from the Antelope Valley. I'm 25 really liking how that Antelope Valley, Santa Clarita



1 district is generally looking, and I think we're being 2 really responsive to the testimony that we've received, 3 but to me, that's the trade-off. I don't have a strong 4 opinion yet on it, but I'd be curious to hear thoughts 5 from others, so I'll stop. Thank you. CHAIR TURNER: Thank you, Commissioner Sadhwani. 6 7 Seeing no other hands, I'll also chime in. We also 8 heard on last evening quite a few callers that called in 9 in regards to Mountain House, Tracy, Manteca, and the 10 desire to not split that from San Joaquin County, and 11 that particularly in Mountain House, there is a satellite 12 college there, and I knew that, I forgot that, for Delta. 13 Delta College has a satellite, and they talked about 14 their connections with San Joaquin County, and the 15 importance of not having them split over the Altamont, 16 and so I would like to give direction that we put 17 Mountain House, Tracy, but also going down, looking 18 further at Manteca -- oh, Manteca's there, yeah, but just 19 adding in Mountain House and Tracy. 20 But also, back on the Assembly map, when we go back 21 and look at that again, we heard -- you covered Fresno, 22 that we do need to look at that area a little bit more as 23 well. And so I won't repeat that. 24 Commissioner Andersen? 25 COMMISSIONER ANDERSEN: Yeah. Thank you for this



www.escribers.net | 800-257-0885

1	whole conversation. I really do appreciate the fact that
2	we are looking at, what does anchor the entire maps, and
3	I completely agree that these VRA districts right through
4	the center of the Central Valley, they are an item that
5	we have to address, and they do cause other issues in
6	other areas, but I also wanted to include San Benito
7	County. It isn't just it's San Benito and the portion
8	of Monterey County, and with that in mind, and I hear
9	what Commissioner Sadhwani is saying about the, you know,
10	we're stretching north and south. Now, it does make
11	sense still in many, many areas, because that's the only
12	way, you know, there's the 101, there's the 5, there's
13	the 99, and they go north and south.
14	But there are the local areas spreading out, and we
15	were talking about the, you know, Fresno County, per se,
16	you know, there are areas and also Madera County.
17	These are, you know, those areas, they, you know, while
18	they're yes, they're the hills, some people want to be
19	separated from the valley, there is a lot to be said for
20	going in the county itself, in that kind of try and be
21	a little more compact area. And it does keep
22	specifically, like the, you know, the Mariposa, Tuolumne,
23	you know, those are areas that have they have a lot in
24	common, and do they have a lot in common with
25	Bakersfield? No, they don't.

1 So what I'd kind of like to do is just do an -- this 2 is an overview, and as I'm seeing a certain counties that have been continuously saying, most of the public 3 4 comments have been saying, please keep our areas 5 together. And if we could go just a little bit further north, I think the issues that we're grappling with are, 6 7 the Siskiyou get cut up or not, where there's the tribal lands up there, and then, you know, there's the postal, 8 9 maybe Trinity, it might be an issue back and forth. 10 Coming further down, we have Sierra and Nevada Counties, who have repeatedly say they'd like to stay 11 12 together. We have Placer and El Dorado Counties that 13 continuously say they'd like to stay together. Then we 14 have Butte, Yuba, and Sutter who also say they'd like to 15 stay together. And all of these, when I -- I'm just 16 doing a very quick listing here, but the reasons are, you 17 know, for fire issues, for, you know, economic issues, 18 they have central things in common. 19 Then we're also hearing about Yolo, Solano, and how 20 those two counties really want to stay together. That 21 also affects the entire Sacramento County, and parts of 22 San Joaquin. And then we have -- we've talked about the 23 postal many times. We have the wine countries of Eastern 24 Sonoma, Lake, Napa, little bit of Yolo, those are areas


25 we've talked about quite a bit.



www.escribers.net | 800-257-0885

cribers

1	And the reason I'm going through this is in terms of
2	I hope the line drawers for priority of these seem to
3	be what the commissioners and the public are saying.
4	These are areas that we'd like to keep together.
5	The Yolo, Solano, Sacramento, San Joaquin area, and
6	the delta portion of Contra Costa County are all areas
7	where we're trying to do some playing around with. And I
8	see, going down then, into the Central Valley, because
9	Merced is essentially the beginning of, like, essentially
10	the north end of our VRA areas, that puts Stanislaus, San
11	Joaquin, north as the areas we can play with.
12	Then, Amador, Calaveras, Tuolumne, and Mariposa are
13	all another those four counties are really, they want
14	to stay together. They are the heart of gold country.
15	They have cattle, as well as economic interests, which
16	mostly recreation. Then going Alpine, Mono, and Inyo,
17	also all three want to stay together. They have many
18	interests; they have self-government groups that are the
19	three counties.
20	We've already kind of talked about the Bay Area.
21	Going through that, which we'll shift that's like
22	L.A., you know, you shift that back and forth. The San
23	Benito/Monterey area, though, I think we really need to
24	discuss a little more because, you know, do we we've
25	heard Gilroy, Watsonville are part of that triangle with



Hollister, and that's, I think, an essential portion of the VRA district there, and so it causes things to go up and down.

I just brought all this up because I think those 4 5 are -- that's what I've been hearing from most of the commissioners and most of the public, and I'd appreciate 6 7 anyone who says, no, no, no, that's really not what I'm 8 hearing. But I think that would help the line drawers a 9 little bit, in terms of that sort of quick summary of, 10 these are areas we'd like to keep together that we're 11 caring about, and then we can have areas where we know 12 that we'll probably shift around. So I hope that is 13 successful, and I hope that also brings further 14 conversation one way or the other. Thank you. 15 Thank you, Commissioner Andersen. CHAIR TURNER: 16 Commissioner Fornaciari, please? 17 COMMISSIONER FORNACIARI: Thanks. Let's see. So yeah. This is a challenge, clearly, right? We've got 18 19 some obligations in the Central Valley that we have to 20 meet and treat those and anchors. You know, we're 21 treating some groupings of counties as kind of sacred 22 cows at this point, and I think we have to kind of get 2.3 comfortable maybe not doing that. 24 You know, when we talk about regrouping counties,

25 we're talking about moving 50,000 people at a time, you



2 Central Valley when we do stuff like that, and we have to 3 recognize and realize when we ask to move things, how 4 that's going to roll out. And so I'm just really going 5 to support Commissioner Sadhwani's comments that we need 6 to start with an anchor that we can agree on and move out 7 from there, and be comfortable with how the dominoes fall 8 from there, because we have VRA obligations that we have 9 to meet. 10 A couple of comments specifically related to 11 yesterday. I'll just echo Commissioner Turner's 12 comments. We really heard from Tracy, finally. The 13 mayor got on the phone, and a number of folks, and so, 14 you know, I've been trying to be pretty neutral about it, 15 even though I'm from Tracy, and what's best, but we're 16 hearing from Tracy what the city would like, and so I'm 17 hoping we can try to honor that, you know? It's a very 18 complex problem. 19 The other thing I want to get a little deeper on, 10 too, is Fresno. Interesting comments from Fresno. I 11 believe we have, in our Assembly map, we have Fresno as 22 just one Assembly district, but I thought there were some 23 interesting comments that I'd like to see if we can pull 24 the thread on regarding a VRA district sort of starting 25 in Fresno and emanating out from there, too. It seems	1	know? And that is basically rearchitecting the whole
recognize and realize when we ask to move things, how that's going to roll out. And so I'm just really going to support Commissioner Sadhwani's comments that we need to start with an anchor that we can agree on and move out from there, and be comfortable with how the dominoes fall from there, because we have VRA obligations that we have to meet. A couple of comments specifically related to yesterday. I'll just echo Commissioner Turner's comments. We really heard from Tracy, finally. The mayor got on the phone, and a number of folks, and so, you know, I've been trying to be pretty neutral about it, even though I'm from Tracy, and what's best, but we're hearing from Tracy what the city would like, and so I'm hoping we can try to honor that, you know? It's a very complex problem. The other thing I want to get a little deeper on, too, is Fresno. Interesting comments from Fresno. I believe we have, in our Assembly map, we have Fresno as just one Assembly district, but I thought there were some interesting comments that I'd like to see if we can pull the thread on regarding a VRA district sort of starting		know? And that's basically, rearchitecting the whole
4 that's going to roll out. And so I'm just really going 5 to support Commissioner Sadhwani's comments that we need 6 to start with an anchor that we can agree on and move out 7 from there, and be comfortable with how the dominoes fall 8 from there, because we have VRA obligations that we have 9 to meet. 10 A couple of comments specifically related to 11 yesterday. I'll just echo Commissioner Turner's 12 comments. We really heard from Tracy, finally. The 13 mayor got on the phone, and a number of folks, and so, 14 you know, I've been trying to be pretty neutral about it, 15 even though I'm from Tracy, and what's best, but we're 16 hearing from Tracy what the city would like, and so I'm 17 hoping we can try to honor that, you know? It's a very 18 complex problem. 19 The other thing I want to get a little deeper on, 10 too, is Fresno. Interesting comments from Fresno. I 11 believe we have, in our Assembly map, we have Fresno as 22 just one Assembly district, but I thought there were some 23 interesting comments that I'd like to see if we can pull 24 the thread on regarding a VRA district sort of starting	2	Central Valley when we do stuff like that, and we have to
5 to support Commissioner Sadhwani's comments that we need 6 to start with an anchor that we can agree on and move out 7 from there, and be comfortable with how the dominoes fall 8 from there, because we have VRA obligations that we have 9 to meet. 10 A couple of comments specifically related to 11 yesterday. I'll just echo Commissioner Turner's 12 comments. We really heard from Tracy, finally. The 13 mayor got on the phone, and a number of folks, and so, 14 you know, I've been trying to be pretty neutral about it, 15 even though I'm from Tracy, and what's best, but we're 16 hearing from Tracy what the city would like, and so I'm 17 hoping we can try to honor that, you know? It's a very 18 complex problem. 19 The other thing I want to get a little deeper on, 10 too, is Fresno. Interesting comments from Fresno. I 11 believe we have, in our Assembly map, we have Fresno as 22 just one Assembly district, but I thought there were some 23 interesting comments that I'd like to see if we can pull 24 the thread on regarding a VRA district sort of starting	3	recognize and realize when we ask to move things, how
 6 to start with an anchor that we can agree on and move out 7 from there, and be comfortable with how the dominoes fall 8 from there, because we have VRA obligations that we have 9 to meet. 10 A couple of comments specifically related to 11 yesterday. I'll just echo Commissioner Turner's 12 comments. We really heard from Tracy, finally. The 13 mayor got on the phone, and a number of folks, and so, 14 you know, I've been trying to be pretty neutral about it, 15 even though I'm from Tracy, and what's best, but we're 16 hearing from Tracy what the city would like, and so I'm 17 hoping we can try to honor that, you know? It's a very 18 complex problem. 19 The other thing I want to get a little deeper on, 10 too, is Fresno. Interesting comments from Fresno. I 11 believe we have, in our Assembly map, we have Fresno as 22 just one Assembly district, but I thought there were some 23 interesting comments that I'd like to see if we can pull 24 the thread on regarding a VRA district sort of starting 	4	that's going to roll out. And so I'm just really going
 from there, and be comfortable with how the dominoes fall from there, because we have VRA obligations that we have to meet. A couple of comments specifically related to yesterday. I'll just echo Commissioner Turner's comments. We really heard from Tracy, finally. The mayor got on the phone, and a number of folks, and so, you know, I've been trying to be pretty neutral about it, even though I'm from Tracy, and what's best, but we're hearing from Tracy what the city would like, and so I'm hoping we can try to honor that, you know? It's a very complex problem. The other thing I want to get a little deeper on, too, is Fresno. Interesting comments from Fresno. I believe we have, in our Assembly map, we have Fresno as just one Assembly district, but I thought there were some interesting comments that I'd like to see if we can pull the thread on regarding a VRA district sort of starting 	5	to support Commissioner Sadhwani's comments that we need
from there, because we have VRA obligations that we have to meet. A couple of comments specifically related to yesterday. I'll just echo Commissioner Turner's comments. We really heard from Tracy, finally. The mayor got on the phone, and a number of folks, and so, you know, I've been trying to be pretty neutral about it, even though I'm from Tracy, and what's best, but we're hearing from Tracy what the city would like, and so I'm hoping we can try to honor that, you know? It's a very complex problem. The other thing I want to get a little deeper on, too, is Fresno. Interesting comments from Fresno. I believe we have, in our Assembly map, we have Fresno as just one Assembly district, but I thought there were some interesting comments that I'd like to see if we can pull the thread on regarding a VRA district sort of starting	6	to start with an anchor that we can agree on and move out
 9 to meet. 10 A couple of comments specifically related to 11 yesterday. I'll just echo Commissioner Turner's 12 comments. We really heard from Tracy, finally. The 13 mayor got on the phone, and a number of folks, and so, 14 you know, I've been trying to be pretty neutral about it, 15 even though I'm from Tracy, and what's best, but we're 16 hearing from Tracy what the city would like, and so I'm 17 hoping we can try to honor that, you know? It's a very 18 complex problem. 19 The other thing I want to get a little deeper on, 10 too, is Fresno. Interesting comments from Fresno. I 11 believe we have, in our Assembly map, we have Fresno as 12 just one Assembly district, but I thought there were some 13 interesting comments that I'd like to see if we can pull 14 the thread on regarding a VRA district sort of starting 	7	from there, and be comfortable with how the dominoes fall
10A couple of comments specifically related to11yesterday. I'll just echo Commissioner Turner's12comments. We really heard from Tracy, finally. The13mayor got on the phone, and a number of folks, and so,14you know, I've been trying to be pretty neutral about it,15even though I'm from Tracy, and what's best, but we're16hearing from Tracy what the city would like, and so I'm17hoping we can try to honor that, you know? It's a very18complex problem.19The other thing I want to get a little deeper on,20too, is Fresno. Interesting comments from Fresno. I21believe we have, in our Assembly map, we have Fresno as22just one Assembly district, but I thought there were some23interesting comments that I'd like to see if we can pull24the thread on regarding a VRA district sort of starting	8	from there, because we have VRA obligations that we have
<pre>11 yesterday. I'll just echo Commissioner Turner's 12 comments. We really heard from Tracy, finally. The 13 mayor got on the phone, and a number of folks, and so, 14 you know, I've been trying to be pretty neutral about it, 15 even though I'm from Tracy, and what's best, but we're 16 hearing from Tracy what the city would like, and so I'm 17 hoping we can try to honor that, you know? It's a very 18 complex problem. 19 The other thing I want to get a little deeper on, 10 too, is Fresno. Interesting comments from Fresno. I 20 believe we have, in our Assembly map, we have Fresno as 22 just one Assembly district, but I thought there were some 23 interesting comments that I'd like to see if we can pull 24 the thread on regarding a VRA district sort of starting</pre>	9	to meet.
<pre>12 comments. We really heard from Tracy, finally. The 13 mayor got on the phone, and a number of folks, and so, 14 you know, I've been trying to be pretty neutral about it, 15 even though I'm from Tracy, and what's best, but we're 16 hearing from Tracy what the city would like, and so I'm 17 hoping we can try to honor that, you know? It's a very 18 complex problem. 19 The other thing I want to get a little deeper on, 20 too, is Fresno. Interesting comments from Fresno. I 21 believe we have, in our Assembly map, we have Fresno as 22 just one Assembly district, but I thought there were some 23 interesting comments that I'd like to see if we can pull 24 the thread on regarding a VRA district sort of starting</pre>	10	A couple of comments specifically related to
mayor got on the phone, and a number of folks, and so, you know, I've been trying to be pretty neutral about it, even though I'm from Tracy, and what's best, but we're hearing from Tracy what the city would like, and so I'm hoping we can try to honor that, you know? It's a very complex problem. The other thing I want to get a little deeper on, too, is Fresno. Interesting comments from Fresno. I believe we have, in our Assembly map, we have Fresno as just one Assembly district, but I thought there were some interesting comments that I'd like to see if we can pull the thread on regarding a VRA district sort of starting	11	yesterday. I'll just echo Commissioner Turner's
14 you know, I've been trying to be pretty neutral about it, 15 even though I'm from Tracy, and what's best, but we're 16 hearing from Tracy what the city would like, and so I'm 17 hoping we can try to honor that, you know? It's a very 18 complex problem. 19 The other thing I want to get a little deeper on, 20 too, is Fresno. Interesting comments from Fresno. I 21 believe we have, in our Assembly map, we have Fresno as 22 just one Assembly district, but I thought there were some 23 interesting comments that I'd like to see if we can pull 24 the thread on regarding a VRA district sort of starting	12	comments. We really heard from Tracy, finally. The
<pre>15 even though I'm from Tracy, and what's best, but we're 16 hearing from Tracy what the city would like, and so I'm 17 hoping we can try to honor that, you know? It's a very 18 complex problem. 19 The other thing I want to get a little deeper on, 20 too, is Fresno. Interesting comments from Fresno. I 21 believe we have, in our Assembly map, we have Fresno as 22 just one Assembly district, but I thought there were some 23 interesting comments that I'd like to see if we can pull 24 the thread on regarding a VRA district sort of starting</pre>	13	mayor got on the phone, and a number of folks, and so,
16 hearing from Tracy what the city would like, and so I'm 17 hoping we can try to honor that, you know? It's a very 18 complex problem. 19 The other thing I want to get a little deeper on, 20 too, is Fresno. Interesting comments from Fresno. I 21 believe we have, in our Assembly map, we have Fresno as 22 just one Assembly district, but I thought there were some 23 interesting comments that I'd like to see if we can pull 24 the thread on regarding a VRA district sort of starting	14	you know, I've been trying to be pretty neutral about it,
17 hoping we can try to honor that, you know? It's a very 18 complex problem. 19 The other thing I want to get a little deeper on, 20 too, is Fresno. Interesting comments from Fresno. I 21 believe we have, in our Assembly map, we have Fresno as 22 just one Assembly district, but I thought there were some 23 interesting comments that I'd like to see if we can pull 24 the thread on regarding a VRA district sort of starting	15	even though I'm from Tracy, and what's best, but we're
<pre>18 complex problem. 19 The other thing I want to get a little deeper on, 20 too, is Fresno. Interesting comments from Fresno. I 21 believe we have, in our Assembly map, we have Fresno as 22 just one Assembly district, but I thought there were some 23 interesting comments that I'd like to see if we can pull 24 the thread on regarding a VRA district sort of starting</pre>	16	hearing from Tracy what the city would like, and so I'm
19 The other thing I want to get a little deeper on, 20 too, is Fresno. Interesting comments from Fresno. I 21 believe we have, in our Assembly map, we have Fresno as 22 just one Assembly district, but I thought there were some 23 interesting comments that I'd like to see if we can pull 24 the thread on regarding a VRA district sort of starting	17	hoping we can try to honor that, you know? It's a very
too, is Fresno. Interesting comments from Fresno. I believe we have, in our Assembly map, we have Fresno as just one Assembly district, but I thought there were some interesting comments that I'd like to see if we can pull the thread on regarding a VRA district sort of starting	18	complex problem.
21 believe we have, in our Assembly map, we have Fresno as 22 just one Assembly district, but I thought there were some 23 interesting comments that I'd like to see if we can pull 24 the thread on regarding a VRA district sort of starting	19	The other thing I want to get a little deeper on,
22 just one Assembly district, but I thought there were some 23 interesting comments that I'd like to see if we can pull 24 the thread on regarding a VRA district sort of starting	20	too, is Fresno. Interesting comments from Fresno. I
<pre>23 interesting comments that I'd like to see if we can pull 24 the thread on regarding a VRA district sort of starting</pre>	21	believe we have, in our Assembly map, we have Fresno as
24 the thread on regarding a VRA district sort of starting	22	just one Assembly district, but I thought there were some
	23	interesting comments that I'd like to see if we can pull
25 in Fresno and emanating out from there, too. It seems	24	the thread on regarding a VRA district sort of starting
	25	in Fresno and emanating out from there, too. It seems



1	like there's a significant chunk of population in the
2	City of Fresno, and I imagine you all have looked at it,
3	but I'd just like to understand better, you know, what
4	the, you know, what the trade-offs might be in looking at
5	maybe Fresno, also, as kind of a South and East
6	Fresno or West Fresno I'm sorry as sort of a
7	starting point for a VRA district. So thanks.
8	CHAIR TURNER: Thank you, Commissioner Fornaciari.
9	Commissioner Fernandez, please?
10	COMMISSIONER FERNANDEZ: Thank you, Chair, and I
11	will try to be quick.
12	Yes, thank you, Commissioner Sadhwani, for starting
13	this discussion.
14	In terms of the north-south layout, and Kennedy,
15	this is you, right? Okay. And as we get to the Senate
16	districts, there's more of this north-south, and you've
17	got counties from Yolo all the way up to the Oregon
18	border, and they really do not have anything in common,
19	so we really do need to relook at how we're doing that.
20	I realize we have anchors, but I also feel that we really
21	need to respect and try to work with as much as we can in
22	terms of those communities that are related, do have
23	commonalities.
24	Thank you very much for Yolo and Solano for calling
25	yesterday. It made me very happy, and I know I've given



1 direction in the past that we need to keep Yolo and 2 Solano together, and I'm going to probably amend my 3 direction to ensure -- I was trying carve pieces of Yolo 4 out, and it's like, no, keep them together. Keep Yolo 5 and Solano. If we have to increase, we go to Napa or Colusa, and 6 7 the reason I say that is, those are farming and agriculture lands. I call it our flatlands. The only 8 9 thing that's not flat is when you get on the freeway. 10 You get a little bit of elevation there. But then once 11 you move past Colusa, you're talking about mountains in 12 completely different areas, so I'm saying it now. So 13 that's my new direction is to please do as much as we can 14 to keep Yolo and Solano together, and to rethink this 15 north-south configuration for the northern part of 16 California, because you're talking hundreds of miles and 17 completely different territories and completely different 18 priorities that each county has. And I realize the 19 numbers are lower, but we also need to do the best we can 20 to respect these communities and do the best we can. 21 Unfortunately, we can't please everyone, but let's try to 22 please as many as we can, and try to make it as fair as 23 possible. Thank you. 24 CHAIR TURNER: Thank you. 25 Commissioner Sinay?

cribers

1 COMMISSIONER SINAY: Thank you, everyone. Thank 2 you, Sara, for slowing us down and taking us back to the 3 Central Valley, and this is really what we're supposed to 4 do, is keep slowing each other down, and remember that 5 our obligations is, you know, number 2 is VRA. 6 Communities of interest falls down to number 4, and even 7 though we're human, and we're hearing humans, and so 8 therefore, we want to go in that direction, we do need to 9 start. 10 And that's kind of been my frustration from the 11 very, very, very beginning when we started this is, for 12 me, I wanted to anchor all the maps starting with VRA,
3 Central Valley, and this is really what we're supposed to 4 do, is keep slowing each other down, and remember that 5 our obligations is, you know, number 2 is VRA. 6 Communities of interest falls down to number 4, and even 7 though we're human, and we're hearing humans, and so 8 therefore, we want to go in that direction, we do need to 9 start. 10 And that's kind of been my frustration from the 11 very, very, very beginning when we started this is, for
 4 do, is keep slowing each other down, and remember that 5 our obligations is, you know, number 2 is VRA. 6 Communities of interest falls down to number 4, and even 7 though we're human, and we're hearing humans, and so 8 therefore, we want to go in that direction, we do need to 9 start. 10 And that's kind of been my frustration from the 11 very, very, very beginning when we started this is, for
<pre>5 our obligations is, you know, number 2 is VRA. 6 Communities of interest falls down to number 4, and even 7 though we're human, and we're hearing humans, and so 8 therefore, we want to go in that direction, we do need to 9 start. 10 And that's kind of been my frustration from the 11 very, very, very beginning when we started this is, for</pre>
6 Communities of interest falls down to number 4, and even 7 though we're human, and we're hearing humans, and so 8 therefore, we want to go in that direction, we do need to 9 start. 10 And that's kind of been my frustration from the 11 very, very, very beginning when we started this is, for
7 though we're human, and we're hearing humans, and so 8 therefore, we want to go in that direction, we do need to 9 start. 10 And that's kind of been my frustration from the 11 very, very, very beginning when we started this is, for
<pre>8 therefore, we want to go in that direction, we do need to 9 start. 10 And that's kind of been my frustration from the 11 very, very, very beginning when we started this is, for</pre>
<pre>9 start. 10 And that's kind of been my frustration from the 11 very, very, very beginning when we started this is, for</pre>
10 And that's kind of been my frustration from the 11 very, very, very beginning when we started this is, for
11 very, very, very beginning when we started this is, for
12 ma I wanted to another all the mana starting with VDA
12 me, i wanted to anchor all the maps starting with VRA,
13 having a better feel. And I still don't even though
14 we saw those maps, sorry David, but they didn't have the
15 county names of them. You got to kind of take three maps
16 and figure it all out. I still don't feel like we have
17 all the tools we need to be really good at this, and to
18 be able to anchor it in VRA and where the, you know
19 I'm still circling things and anyway.
20 So what I would like to suggest is that, David,
21 please go back and put the county names on the maps that
22 you sent us. I'm not sure if those are public now. I
23 know when I looked at them looked for them when you
24 were presenting them, we hadn't posted them publicly, and
25 they do need to be public documents, since we shared



1 them.

24

2	MR. LARSON: Commissioner Sinay, they are posted
3	COMMISSIONER SINAY: Okay.
4	MR. LARSON: and are the handouts for today.
5	COMMISSIONER SINAY: Thank you. Yeah. They weren't
6	posted when I looked for them. That's why I hadn't gone
7	back. So thank you that they are posted.
8	But I think it's important, anything that's given to
9	us, to please have the county names at least on it. I
10	mean, that's the bare.
11	And then the other piece I wanted to say is, and
12	I've been saying this, also, from the beginning, is when
13	we hear from the communities, it's usually Humboldt to
14	Marin. If you actually read the stuff from Del Norte,
15	Del Norte is okay going with Siskiyou and Trinity. And
16	Trinity, Shasta, and Tehama have school districts and
17	college districts together, so we've created this
18	artificial north-south because we've gotten a lot of
19	call-ins. We know some of that is politically motivated.
20	Some of it is true, that they are a coastal area, but
21	there is some moving around that we can do from the very
22	north, because that's kind of started the whole north-
23	south thing, so I do want us to be a little flexible.

I know I've heard a lot of you say, hey, but Del 25 Norte has to go up to Oregon. They called in yesterday



1	saying that the 101 isn't even working for them right
2	now. People have to go from Siskiyou to Humboldt to Del
3	Norte. And going up to Oregon, I live on a border, on
4	the other side, and so many of my friends, their life is
5	in Mexico, you know, so just crossing over to Mexico to
6	go to the doctor's and everything else. So I just wanted
7	to make the that some of the things that we're making
8	huge priorities are doable.

9 And so just to keep, you know, when the woman -when we spoke to one woman from Modoc, because I used to 10 11 do outreach in Modoc, Commissioner Yee and I, and she had 12 just gotten back from shopping in Oregon. She's like, 13 no, we don't even have supermarkets in our area. You 14 know, those borders, remember a lot of borders are 15 artificially made. We need to keep these borders, 16 because it's the State of California and we're doing 17 redistricting, but.

18 So I would like to go back to what I thought we 19 would be doing when we do redistricting, and is actually 20 highlighting the -- starting with kind of highlighting 21 the area that is VRA and overlaying that on top of the 22 maps, and then so we could see, oh, wait. Okay. We're 23 not meeting our obligations. We still have some 24 opportunities, or something similar to that. I'm still 25 feeling like we're just running around in different --



1	you know, trying to pull different pieces and making sure
2	we're okay.
3	So thank you, again, for slowing us down.
4	CHAIR TURNER: Thank you, Commissioner Sinay. That
5	was the plan, to continue in our Central Valley today.
6	And so I appreciate your comments.
7	We also want to hear from Karin, and then we'll go
8	to Commissioner Sadhwani.
9	MS. MAC DONALD: Thank you so much, Chair Turner.
10	And thank you very much for all of that input.
11	So we have been working for a few weeks now on this
12	particular orientation, and it sounds like you would like
13	to change the architecture here, and I would just like to
14	perhaps highlight a few things, and get some guidance of
15	where you really want to go with this, because just
16	changing the architecture there on the eastern side is
17	going to affect your coastal counties. It's going to
18	affect your wine region that you spent a lot of time
19	working on just a couple of days ago.
20	So essentially, you can't just go, you know, east to
21	west all of a sudden on one side of California. It's
22	going to affect the entire northern area, and that's also
23	why you just saw that I asked Tamina to come. Because I
24	think we really need to talk this through right now
25	because this is going to be a substantial change, and



1	just to let you know, you have seen from us
2	visualizations of east-west that you did not want to do,
3	and so what you're seeing on the map right now is
4	actually all based on your direction, so we got there
5	somehow, you know? We did get there somehow. We don't
6	make these decisions, right? And it ripples. So I think
7	there's perhaps certain sections that we can, you know,
8	look at and try to figure out whether we can, you know
9	just like Commissioner Andersen earlier said, you know,
10	that we can take some pockets, and perhaps try to make
11	some of these districts a little bit shorter or so. But
12	again, you have public input, public testimony, and you
13	gave direction for everything that is on this map. So we
14	need to know the degree to which you want to move in a
15	different direction to be able to move forward.
16	CHAIR TURNER: Um-hum. Thank you. Thank you,
17	Karin.
18	And with that, I want to say that I think that as we
19	move, as we get new information, things certainly are
20	changing. We get more comment as we present the
21	visualizations, and you all know that, and you told us
22	that, so we appreciate it. We appreciate that you are
23	trying to respond to what we're giving you, and we are
24	doing some shifting.
25	What this will cause, and so we have Kennedy, and



	25
1	Jaime, and Tamina, and line drawers prepared to, even
2	today, show us the visualizations that they've prepared
3	before we've given them this feedback. And so in the
4	moment, it's not going to shift. And so at this point,
5	we're going to take some more comments from
6	commissioners, but recognize, even as we move forward,
7	what they present to us will be what was before this
8	current conversation.
9	So from that perspective, it'll be an interesting
10	presentation, and I'd just like us to keep that in mind,
11	that it won't reflect any changes today for what we said
12	today, but they are taking notes to continue to explore.
13	Commissioner Sadhwani?
14	COMMISSIONER SADHWANI: Yeah. Just, you know, a
15	couple of thoughts. I wanted to, first of all, just
16	acknowledge Karin's, you know, your team and all of the
17	amazing work that you've done. And of course, this is
18	absolutely the reflection of our direction, and I think
19	one of the things that we're learning in this process is
20	that we're trying to figure out how to shift, how to
21	change, how to be responsive when new information becomes
22	available, or once we see something and say, oh, that

- 23 doesn't really work. So you know, I think that that --
- 24 and I absolutely agree that this is a reflection of what
- 25 we had said two weeks ago, and I think that now we're



1 still asking for additional changes, and that that's
2 okay.

On the VRA piece, you know, I just wanted to respond 3 4 a little bit to Commissioner Sinay. And I think, you 5 know, this has most certainly been a learning process for I can imagine, if ever I had to go through 6 me. redistricting again, which I don't think I ever will, I 7 would want to do it totally differently and have a whole 8 9 different set of tools available to me. But given what 10 we have, I just want to say, yes, VRA does serve as an 11 anchor to our maps, but we do still have -- I think, what 12 I'm seeing is, we still have agency over how those VRA 13 districts are drawn. And I think that when we started 14 this process, there was an expectation, like, they're 15 just going to magically appear, and a lot of that has 16 been done, and I think that that's what those maps that 17 David Becker had shown was that analysis. Like, these 18 are the places where we have obligations. But I think 19 what we're seeing here is, we can think about those 20 obligations differently. 21 And so I'll just reiterate, for me, that direction 22 is using Bakersfield -- and I'll agree with Commissioner 23 Fornaciari, if there are two anchors, it's Bakersfield 24 and Fresno, our obligations are so very clear there. And 25 (audio interference) really re-thinking the architecture



<pre>1 for those two districts in particular and flowing out 2 from them. 3 And I completely agree with Commissioner Andersen 4 about San Benito as well. And I didn't go there, becaus 5 I know that's more central coast-ish, but I completely 6 agree with all of those pieces, so thank you. 7 CHAIR TURNER: Thank you. Any other commissioners 8 before we move? Okay.</pre>	
 And I completely agree with Commissioner Andersen about San Benito as well. And I didn't go there, becaus I know that's more central coast-ish, but I completely agree with all of those pieces, so thank you. CHAIR TURNER: Thank you. Any other commissioners 	
 4 about San Benito as well. And I didn't go there, becaus 5 I know that's more central coast-ish, but I completely 6 agree with all of those pieces, so thank you. 7 CHAIR TURNER: Thank you. Any other commissioners 	
5 I know that's more central coast-ish, but I completely 6 agree with all of those pieces, so thank you. 7 CHAIR TURNER: Thank you. Any other commissioners	
 6 agree with all of those pieces, so thank you. 7 CHAIR TURNER: Thank you. Any other commissioners 	е
7 CHAIR TURNER: Thank you. Any other commissioners	
8 before we move? Okay.	
9 Karin?	
10 MS. MAC DONALD: Yeah. If I may, so having heard	
11 all of that, I just wanted to say, of course you can	
12 change the map. What I was trying to say is, there are	a
13 lot of decision points that you feel really strongly	
14 about that are in this map right now, so if we completel	У
15 go east-west, then all of that will go away. I mean, it	
16 will literally go away and you will have to start from	
17 scratch.	
18 Commissioner Sadhwani's direction to look at that	
19 particular, the architecture just in that area. That is	
20 something we can do. There are some specific decision	
21 points that we would need from you, which for example, w	е
22 heard Shafter shouldn't be split, for example.	
23 CHAIR TURNER: Say that again?	
24 MS. MAC DONALD: Shafter.	
25 CHAIR TURNER: Oh.	

1	MS. MAC DONALD: Can Shafter be split, you know, is
2	that okay? Because if we're going to come back with
3	something that looks completely differently, then you
4	know, next week we're going to have this conversation
5	when you say, well we told you not to split Shafter, but
6	we may have to split it, so I just want to highlight that
7	going forward. So is that going to be okay to split
8	Shafter, for example? And then, can Sunnyside go with
9	Southwest Fresno, for example? Or does it have to go
10	with Southwest Fresno? Or can it go is it okay not to
11	go with Southwest Fresno?
12	CHAIR TURNER: We're practicing with these masks,
13	and I'm not hearing all of your words. With what? With
14	Southwest Fresno?
15	MS. MAC DONALD: I'm sorry. Sunnyside.
16	CHAIR TURNER: Oh.
17	MS. MAC DONALD: Does it have to go with Southwest
18	Fresno, for example?
19	CHAIR TURNER: Show it to me on the map.
20	MS. MAC DONALD: So there's these kinds of decision
21	points that are going to make a difference in the
22	rotation down there, for example.
23	CHAIR TURNER: I wouldn't want to answer quickly. I
24	don't recall Sunnyside being named, so I'd have to go
25	back to the COI testimony and see if that was part of



1Southwest Fresno. I mean, I don't know if you're asking,2like, specifically right now, but I'd want to go back and3pull and see what was said about Sunnyside.4MS. MAC DONALD: Right.5CHAIR TURNER: I don't know if any of the other6commissioners, do you remember Sunnyside in the list7being named? Okay.8MS. MAC DONALD: I mean, perhaps more generally. Is9the direction to do what we have to do to change the10architecture down there?11CHAIR TURNER: I like that as a direction, yes.12COMMISSIONER SADHWANI: Yes.13MS. MAC DONALD: That's okay?14CHAIR TURNER: Okay.15MS. MAC DONALD: All right.16CHAIR TURNER: Okay. Commissioner Taylor?17COMMISSIONER TAYLOR: Thank you, Chair, and sorry I18didn't get my hand up quicker.19Just sort of in response to some of our thought20processes, or at least in response to my thought process,21I never looked at some of these issues as being border22issues or a specific line here or there. But my thought23process was always to meet community members' requests24for accessibility and how accessible we're drawing these25districts. I think that's something that we can and we		29
3 pull and see what was said about Sunnyside. 4 MS. MAC DONALD: Right. 5 CHAIR TURNER: I don't know if any of the other 6 commissioners, do you remember Sunnyside in the list 7 being named? Okay. 8 MS. MAC DONALD: I mean, perhaps more generally. Is 9 the direction to do what we have to do to change the 10 architecture down there? 11 CHAIR TURNER: I like that as a direction, yes. 12 COMMISSIONER SADHWANI: Yes. 13 MS. MAC DONALD: That's okay? 14 CHAIR TURNER: Okay. 15 MS. MAC DONALD: All right. 16 CHAIR TURNER: Okay. Commissioner Taylor? 17 COMMISSIONER TAYLOR: Thank you, Chair, and sorry I 18 didn't get my hand up quicker. 19 Just sort of in response to some of our thought 20 processes, or at least in response to my thought process, 21 I never looked at some of these issues as being border 22 issues or a specific line here or there. But my thought 23 process was always to meet community members' requests 24 for accessibility and how accessible we're drawing these	1	Southwest Fresno. I mean, I don't know if you're asking,
 MS. MAC DONALD: Right. CHAIR TURNER: I don't know if any of the other commissioners, do you remember Sunnyside in the list being named? Okay. MS. MAC DONALD: I mean, perhaps more generally. Is the direction to do what we have to do to change the architecture down there? CHAIR TURNER: I like that as a direction, yes. COMMISSIONER SADHWANI: Yes. MS. MAC DONALD: That's okay? CHAIR TURNER: Okay. MS. MAC DONALD: All right. CHAIR TURNER: Okay. Commissioner Taylor? COMMISSIONER TAYLOR: Thank you, Chair, and sorry I didn't get my hand up quicker. Just sort of in response to some of our thought processes, or at least in response to my thought process, I never looked at some of these issues as being border issues or a specific line here or there. But my thought process was always to meet community members' requests for accessibility and how accessible we're drawing these 	2	like, specifically right now, but I'd want to go back and
 CHAIR TURNER: I don't know if any of the other commissioners, do you remember Sunnyside in the list being named? Okay. MS. MAC DONALD: I mean, perhaps more generally. Is the direction to do what we have to do to change the architecture down there? CHAIR TURNER: I like that as a direction, yes. COMMISSIONER SADHWANI: Yes. MS. MAC DONALD: That's okay? CHAIR TURNER: Okay. MS. MAC DONALD: All right. CHAIR TURNER: Okay. Commissioner Taylor? COMMISSIONER TAYLOR: Thank you, Chair, and sorry I didn't get my hand up quicker. Just sort of in response to some of our thought processes, or at least in response to my thought process, I never looked at some of these issues as being border issues or a specific line here or there. But my thought process was always to meet community members' requests for accessibility and how accessible we're drawing these 	3	pull and see what was said about Sunnyside.
 commissioners, do you remember Sunnyside in the list being named? Okay. MS. MAC DONALD: I mean, perhaps more generally. Is the direction to do what we have to do to change the architecture down there? CHAIR TURNER: I like that as a direction, yes. COMMISSIONER SADHWANI: Yes. MS. MAC DONALD: That's okay? CHAIR TURNER: Okay. MS. MAC DONALD: All right. CHAIR TURNER: Okay. Commissioner Taylor? COMMISSIONER TAYLOR: Thank you, Chair, and sorry I didn't get my hand up quicker. Just sort of in response to some of our thought processes, or at least in response to my thought process, I never looked at some of these issues as being border issues or a specific line here or there. But my thought process was always to meet community members' requests for accessibility and how accessible we're drawing these 	4	MS. MAC DONALD: Right.
 being named? Okay. MS. MAC DONALD: I mean, perhaps more generally. Is the direction to do what we have to do to change the architecture down there? CHAIR TURNER: I like that as a direction, yes. COMMISSIONER SADHWANI: Yes. MS. MAC DONALD: That's okay? CHAIR TURNER: Okay. MS. MAC DONALD: All right. CHAIR TURNER: Okay. Commissioner Taylor? COMMISSIONER TAYLOR: Thank you, Chair, and sorry I didn't get my hand up quicker. Just sort of in response to some of our thought processes, or at least in response to my thought process, I never looked at some of these issues as being border issues or a specific line here or there. But my thought process was always to meet community members' requests for accessibility and how accessible we're drawing these 	5	CHAIR TURNER: I don't know if any of the other
 MS. MAC DONALD: I mean, perhaps more generally. Is the direction to do what we have to do to change the architecture down there? CHAIR TURNER: I like that as a direction, yes. COMMISSIONER SADHWANI: Yes. MS. MAC DONALD: That's okay? CHAIR TURNER: Okay. MS. MAC DONALD: All right. CHAIR TURNER: Okay. Commissioner Taylor? COMMISSIONER TAYLOR: Thank you, Chair, and sorry I didn't get my hand up quicker. Just sort of in response to some of our thought processes, or at least in response to my thought process, I never looked at some of these issues as being border issues or a specific line here or there. But my thought process was always to meet community members' requests for accessibility and how accessible we're drawing these 	6	commissioners, do you remember Sunnyside in the list
9 the direction to do what we have to do to change the architecture down there? 11 CHAIR TURNER: I like that as a direction, yes. 12 COMMISSIONER SADHWANI: Yes. 13 MS. MAC DONALD: That's okay? 14 CHAIR TURNER: Okay. 15 MS. MAC DONALD: All right. 16 CHAIR TURNER: Okay. Commissioner Taylor? 17 COMMISSIONER TAYLOR: Thank you, Chair, and sorry I 18 didn't get my hand up quicker. 19 Just sort of in response to some of our thought 20 processes, or at least in response to my thought process, 21 I never looked at some of these issues as being border 22 issues or a specific line here or there. But my thought 23 process was always to meet community members' requests 24 for accessibility and how accessible we're drawing these	7	being named? Okay.
 architecture down there? CHAIR TURNER: I like that as a direction, yes. COMMISSIONER SADHWANI: Yes. MS. MAC DONALD: That's okay? CHAIR TURNER: Okay. MS. MAC DONALD: All right. CHAIR TURNER: Okay. Commissioner Taylor? COMMISSIONER TAYLOR: Thank you, Chair, and sorry I didn't get my hand up quicker. Just sort of in response to some of our thought processes, or at least in response to my thought process, I never looked at some of these issues as being border issues or a specific line here or there. But my thought process was always to meet community members' requests for accessibility and how accessible we're drawing these 	8	MS. MAC DONALD: I mean, perhaps more generally. Is
 11 CHAIR TURNER: I like that as a direction, yes. 12 COMMISSIONER SADHWANI: Yes. 13 MS. MAC DONALD: That's okay? 14 CHAIR TURNER: Okay. 15 MS. MAC DONALD: All right. 16 CHAIR TURNER: Okay. Commissioner Taylor? 17 COMMISSIONER TAYLOR: Thank you, Chair, and sorry I 18 didn't get my hand up quicker. 19 Just sort of in response to some of our thought 20 processes, or at least in response to my thought process, 21 I never looked at some of these issues as being border 22 issues or a specific line here or there. But my thought 23 process was always to meet community members' requests 24 for accessibility and how accessible we're drawing these 	9	the direction to do what we have to do to change the
 12 COMMISSIONER SADHWANI: Yes. 13 MS. MAC DONALD: That's okay? 14 CHAIR TURNER: Okay. 15 MS. MAC DONALD: All right. 16 CHAIR TURNER: Okay. Commissioner Taylor? 17 COMMISSIONER TAYLOR: Thank you, Chair, and sorry I 18 didn't get my hand up quicker. 19 Just sort of in response to some of our thought 20 processes, or at least in response to my thought process, 21 I never looked at some of these issues as being border 22 issues or a specific line here or there. But my thought 23 process was always to meet community members' requests 24 for accessibility and how accessible we're drawing these 	10	architecture down there?
 MS. MAC DONALD: That's okay? CHAIR TURNER: Okay. MS. MAC DONALD: All right. CHAIR TURNER: Okay. Commissioner Taylor? COMMISSIONER TAYLOR: Thank you, Chair, and sorry I didn't get my hand up quicker. Just sort of in response to some of our thought processes, or at least in response to my thought process, I never looked at some of these issues as being border issues or a specific line here or there. But my thought process was always to meet community members' requests for accessibility and how accessible we're drawing these 	11	CHAIR TURNER: I like that as a direction, yes.
 14 CHAIR TURNER: Okay. 15 MS. MAC DONALD: All right. 16 CHAIR TURNER: Okay. Commissioner Taylor? 17 COMMISSIONER TAYLOR: Thank you, Chair, and sorry I 18 didn't get my hand up quicker. 19 Just sort of in response to some of our thought 20 processes, or at least in response to my thought process, 21 I never looked at some of these issues as being border 22 issues or a specific line here or there. But my thought 23 process was always to meet community members' requests 24 for accessibility and how accessible we're drawing these 	12	COMMISSIONER SADHWANI: Yes.
 MS. MAC DONALD: All right. CHAIR TURNER: Okay. Commissioner Taylor? COMMISSIONER TAYLOR: Thank you, Chair, and sorry I didn't get my hand up quicker. Just sort of in response to some of our thought processes, or at least in response to my thought process, I never looked at some of these issues as being border issues or a specific line here or there. But my thought process was always to meet community members' requests for accessibility and how accessible we're drawing these 	13	MS. MAC DONALD: That's okay?
 16 CHAIR TURNER: Okay. Commissioner Taylor? 17 COMMISSIONER TAYLOR: Thank you, Chair, and sorry I 18 didn't get my hand up quicker. 19 Just sort of in response to some of our thought 20 processes, or at least in response to my thought process, 21 I never looked at some of these issues as being border 22 issues or a specific line here or there. But my thought 23 process was always to meet community members' requests 24 for accessibility and how accessible we're drawing these 	14	CHAIR TURNER: Okay.
 17 COMMISSIONER TAYLOR: Thank you, Chair, and sorry I 18 didn't get my hand up quicker. 19 Just sort of in response to some of our thought 20 processes, or at least in response to my thought process, 21 I never looked at some of these issues as being border 22 issues or a specific line here or there. But my thought 23 process was always to meet community members' requests 24 for accessibility and how accessible we're drawing these 	15	MS. MAC DONALD: All right.
18 didn't get my hand up quicker. 19 Just sort of in response to some of our thought 20 processes, or at least in response to my thought process, 21 I never looked at some of these issues as being border 22 issues or a specific line here or there. But my thought 23 process was always to meet community members' requests 24 for accessibility and how accessible we're drawing these	16	CHAIR TURNER: Okay. Commissioner Taylor?
Just sort of in response to some of our thought processes, or at least in response to my thought process, I never looked at some of these issues as being border issues or a specific line here or there. But my thought process was always to meet community members' requests for accessibility and how accessible we're drawing these	17	COMMISSIONER TAYLOR: Thank you, Chair, and sorry I
20 processes, or at least in response to my thought process, 21 I never looked at some of these issues as being border 22 issues or a specific line here or there. But my thought 23 process was always to meet community members' requests 24 for accessibility and how accessible we're drawing these	18	didn't get my hand up quicker.
I never looked at some of these issues as being border issues or a specific line here or there. But my thought process was always to meet community members' requests for accessibility and how accessible we're drawing these	19	Just sort of in response to some of our thought
22 issues or a specific line here or there. But my thought 23 process was always to meet community members' requests 24 for accessibility and how accessible we're drawing these	20	processes, or at least in response to my thought process,
23 process was always to meet community members' requests 24 for accessibility and how accessible we're drawing these	21	I never looked at some of these issues as being border
24 for accessibility and how accessible we're drawing these	22	issues or a specific line here or there. But my thought
	23	process was always to meet community members' requests
25 districts. I think that's something that we can and we	24	for accessibility and how accessible we're drawing these
	25	districts. I think that's something that we can and we



1	should have in our thought process, and something that
2	should be consistent from district to district, and I
3	think in answering those calls for accessibility, it's
4	not contingent on whether or not community members always
5	avail themselves of that. I think it's part of our duty
6	to make this to seat our government in an accessible
7	manner. Thank you.
8	CHAIR TURNER: Thank you. Commissioner Andersen,
9	followed by Commissioner Kennedy?
10	COMMISSIONER ANDERSEN: Yes. Thank you. I just
11	want to say, you know, the this don't go north-south.
12	I think that's and also don't go east-west. I don't
13	believe that's the entire state. It's really, in the
14	Central Valley, we've kind of cut things that might be a
15	little bit too long. Commissioner Sadhwani is saying,
16	let's look at little bits east-west-ish in this area.
17	You know, there are sections where it makes perfect sense
18	to go north-south because, you know, we have sets of
19	mountains, so I think, you know and I hope the line
20	drawers are hearing this. There's a little discussion.
21	The line drawers? The area to go east-west is really in
22	the Central Valley-ish, not the entire state. So it's
23	just a and we're looking at our anchor points, really,
24	specifically. You know, how can we rearrange that?
25	And I understand we did, because originally, Merced




1	was an entire county, a solid line. And I thinks that's
2	where we're looking at playing. And I completely agree,
3	it's Bakersfield and Fresno. So I tried to be a little
4	more clear there. Thank you.
5	So the areas would be in the Central Valley is
6	the area to go a little bit more east-west. Don't go
7	completely north-south there. It's a more subtle thing.
8	It's not rearrange the entire architecture. There are
9	groups of counties that want to stay together for very
10	valid economic reasons, like Mr. (sic) Fernandez was
11	saying. And it's all around the state. So I think it's
12	just a little adjustment here is what we're talking
13	about. Thank you.
14	CHAIR TURNER: Thank you, Commissioner Andersen.
15	Karin?
16	MS. MAC DONALD: Yes. So the reason for why I was
17	talking about the coast was, and we're huddling here, as
18	you can tell, because we're trying to figure out what the
19	ripple is, so when you were talking about putting Yolo
20	with Solano now, that's actually going to end up
21	affecting the wine area and the East Bay. So it won't be
22	good. So there really are significant ripples. Probably
23	not San Francisco, but definitely, it's going to ripple
24	around into the East Bay. So is that something you do
25	want to explore by next week? I mean, we could see what



1	we could do, okay? We don't have, really, much time to
2	map, anyway, but
3	CHAIR TURNER: Commissioner Fernandez, you wanted to
4	answer her?
5	COMMISSIONER FERNANDEZ: Yes. In terms of this wine
6	country, I wasn't necessarily in agreement with that,
7	because I see all of that as being agriculture and
8	farming, so I don't want to I see it more as
9	agriculture, not necessarily two counties of wine
10	country. And I know that I'm in disagreement with some
11	of the commissioners, but I don't want it to be a
12	specific product in farming that's going to group
13	communities together, since I'm a community that does
14	more than just wine. We do tomatoes, corn, and as does
15	Yolo, does more than just wine.
16	So I'm not sure what you're looking for, in terms of
17	direction, but my direction would be Yolo and Solano. I
18	don't want to say I don't care about the wine countries,
19	because I do. I see it as a agriculture, which is very
20	important to me, so I group them all together not by
21	product or what they're growing, if that makes sense.
22	It's the same type of needs. Your water needs, your
23	farming, agriculture, broadband issues, too. I forgot to
24	bring that up yesterday.
25	CHAIR TURNER: Karin?

1	MS. CLARK: May I ask a question? The Yolo and
2	Solano or the Solano delta area? Which is your priority?
3	CHAIR TURNER: Commissioner Kennedy, did you want to
4	respond to that specific question? Because I have some
5	that do.
6	COMMISSIONER KENNEDY: Yeah. The others can go
7	ahead and respond to that first.
8	CHAIR TURNER: Okay.
9	COMMISSIONER KENNEDY: Thank you.
10	CHAIR TURNER: Commissioner Sadhwani, response to
11	that? Okay.
12	Commissioner Toledo?
13	COMMISSIONER TOLEDO: Yeah. I hear what
14	Commissioner Fernandez is saying, and I think, you know,
15	an agricultural district would make sense, that has Yolo,
16	potentially some Calusa, potentially the rural parts of
17	Solano County, right, the Dixon area, around there,
18	potentially some of the delta area, with some of the Napa
19	area makes sense to me. That's how it's traditionally
20	been. If having a it's a agricultural area. It's a
21	lot of farming community, a lot of farm workers, and
22	Latino community, so making sure that we're keeping that
23	together.
24	CHAIR TURNER: Thank you. Commissioner Kennedy?
25	COMMISSIONER KENNEDY: Thank you, Chair. Two



1	things. First of all, rather than saying or rather
2	than focusing on shifting from north-south to east-west,
3	I prefer to think of it as, let's see if we can raise,
4	you know, our game a bit on compactness. You know, if
5	people are saying, you know, what sense does a district
6	make if it goes all the way from Bakersfield to Los
7	Banos, is there a way to say, okay, we'll have a
8	Bakersfield-based VRA district that doesn't go beyond
9	Kern, Kings, and Tulare, and a Fresno-based VRA district
10	that doesn't go beyond Fresno, Madera, and Merced? I
11	think we can I think we can tighten up a bit on
12	compactness, basically.
13	Second, as far as wine versus agriculture, you know,
14	I'm fine treating it all as agricultural. All I was
15	trying to say yesterday was, it looked to me like we were
16	very, very close to having a potential wine country
17	district-sized area at the Assembly level. And perhaps
18	another Assembly-sized district that wasn't quite as much
19	focused on wine to the east of it. So just want to make
20	that clear. If there's a possibility of a wine-focused
21	area that is just kind of naturally Assembly-sized, I
22	would say let's go for it, but that's not to the
23	exclusion of other types of agriculture. Thank you.
24	CHAIR TURNER: Thank you, Commissioner Kennedy. And
25	I really appreciate your bringing us back and speaking of



1 this in terms of compactness.

2 Commissioner Sadhwani?

25

3 COMMISSIONER SADHWANI: Yep. Actually, most of my 4 comments were already said by Commissioner Kennedy and 5 Andersen, so thank you for that.

I was never suggesting switching the entire 6 7 architecture of the map from north-south to east-west, but simply those anchor points in the Central Valley. 8 9 Bakersfield, I think is the -- in particular, it's the 10 visualization, VCV Merced (indiscernible), but I think 11 it's the compactness piece that I'm looking for, and I 12 think we can rethink this area, pulling from Kings, 13 Tulare, and Kern. Again, I think that that curl of 14 Bakersfield needs to be reconsidered.

15 On the Yolo Solano piece, I'm open to seeing options 16 that the line drawers can come up with. Thank you. 17 CHAIR TURNER: Thank you. Commissioner Fernandez? 18 COMMISSIONER FERNANDEZ: Yes. Thank you, Chair. 19 They asked a question about Yolo versus delta, the piece 20 of delta that I am recommending that be included with it 21 is a population of, I believe, 10,000, and when we talk 22 about the delta that I'm referring to, it's from Rio 23 Vista north, not the other -- there's two pieces of 24 delta. So I'm referring to the one that is not as



heavily populated as your Pittsburg and all that other

	50
1	area, so hopefully, that clears it up. Okay. Thank you
2	so much.
3	And then also, in terms of east-west on the
4	northern, I definitely would be open to that as well.
5	You've actually done a pretty good job with it so far, so
6	thank you.
7	CHAIR TURNER: Thank you. Commissioner Sadhwani,
8	did I interrupt you in the middle? Do you have more?
9	No? Okay.
10	Commissioner Toledo?
11	COMMISSIONER TOLEDO: Thank you. Just going back to
12	a point that Commissioner Sadhwani said in terms of our,
13	you know in terms of how we analyze and think through
14	the VRA issues, we do have quite a bit of I mean, we
15	didn't get we have quite a bit of flexibility within
16	that, as long as we're adequately meeting the needs of
17	populations that need to be protected.
18	And with that, I think optimizing, you know, the
19	number of VRA seats is important in making sure that we
20	have districts that reflect the and allow for the
21	communities to elect people of their choosing.
22	And one of the things that comes back to me is
23	really looking at those CVAPs, right? And the percentage
24	of the percentages there, I mean, some of the
25	community input was to go lower on those CVAPs, even



1	though I mean, there's lots of options, lots of
2	flexibility. Want to make sure that communities have an
3	opportunity to effectively elect candidates of their
4	choice, but we do have some discretion, and I mean, these
5	are maps for ten years, and I want it to show that
6	individuals are fairly represented and choose whoever
7	they want to elect to office. So just bringing that back
8	up in terms of the CVAP numbers and thinking through the
9	Central Valley a little bit more. Thank you.
10	CHAIR TURNER: Thank you. Jaime?
11	MR. CLARK: Thank you. And thank you, everybody,
12	for this discussion.
13	A question that I have based on some of this
14	conversation around the Central Valley, and this is
15	specifically about Assembly size visualizations. So I
16	guess, a question around changing basically, if we're
17	calling the current area a curl, it's like, changing the
18	direction of the curl, right, from like a C to U, kind
19	of, is basically what the is being proposed. That
20	potentially, and we'd maybe do a little bit more mapping
21	on it, but that potentially would sort of split Antelope
22	Valley, and in Congressional as well, would potentially
23	split Antelope Valley, and in some instances, depending
24	on what other changes would want to be in L.A., could
25	also potentially split Antelope Valley and Victor Valley.



1 So just sort of flagging that.

2	And I guess, additionally, and some excuse me
3	and some questions also could be, like, including coastal
4	areas with Central Valley areas, like central coast and
5	Central Valley areas, so that's, I guess, also a question
6	that we have, if that's, like, a hard line for you or
7	not?
8	CHAIR TURNER: We will discuss it.
9	Commissioner Sadhwani?
10	COMMISSIONER SADHWANI: Yeah. You know, I had
11	mentioned this in my opening remarks. I think that this
12	is going to be one of those decision points for the
13	Commission to make. I don't know that we're prepared to
14	make it now. The way that we currently are visualizing
15	L.A. County with Antelope Valley, I really like, but that
16	being said, I also heard a ton of testimony yesterday
17	from folks calling in saying they don't like the idea of
18	parts of Kern going all the way up to Tuolumne. So for
19	me, I'm open to seeing what the options are, and I think
20	that that's for me, like, if Bakersfield becomes that
21	anchor point for us, then we can make some decisions
22	around what happens to the Antelope Valley, or the rest
23	of Kern with other places, right? I mean, we have, just
24	on the Assembly level, visualizations linking Kern to San
25	Bernadino. I mean, I'm not suggesting that that's what I



www.escribers.net | 800-257-0885

1	want to see. I'm saying I'm open to seeing what those
2	options are, if we took Bakersfield as that anchor.
3	I think, you know, from what I've seen from the
4	testimony, it looks like I'm just trying to come up
5	with, like, if this is a curl, then what's this other
6	thing? I'm looking at some of the pieces from other
7	folks, I was looking at some of the maps around the wards
8	of Bakersfield as well. It's almost more of like a
9	dollop, if you will. I don't know. I know what a good
10	word for it is, but it seems to come, like, more straight
11	down from Tulare into Bakersfield, but again, that's
12	where I would want to see what the CVAP is looking like
13	in the Bakersfield area, because I don't have a like,
14	this is based on elections from potentially ten years
15	ago. I don't have a sense of how the Latino community
16	has changed or grown over those ten years, but I think
17	that, potentially is the piece that seems to be missing,
18	at least from the data that I from what's available to
19	commissioners.
20	CHAIR TURNER: Thank you. Commissioner Akutagawa?
21	COMMISSIONER AKUTAGAWA: Yeah. Thank you. I, too,
22	am also interested in seeing the east-west, at least, for
23	visualization.
24	I wanted to ask Jaime a question for perhaps
25	clarification, but more for a sense of an example. You



1	said that if we make some of these potential changes of
2	this east-west orientation instead of the current north-
3	south, you said that we might be looking at splitting the
4	Antelope Valley, perhaps splitting Victorville. Can you
5	give us, like, can you just explain a little bit further,
6	like, what's an example? Like, I'm just not sure what
7	you mean by splitting the Antelope Valley.
8	MS. CLARK: Do you mean, like, what do I mean by the
9	Antelope Valley, in terms of, like, a definition, or
10	like, how it would be split?
11	COMMISSIONER AKUTAGAWA: Yeah. Like, do you have
12	a for example, I mean, obviously, it's not a for sure,
13	but are you saying that if we were to do an east-west
14	orientation, are you saying that
15	MS. CLARK: Yeah. Okay.
16	COMMISSIONER AKUTAGAWA: like, maybe Lancaster
17	and Palmdale will be separated from each other?
18	MS. CLARK: Yes.
19	COMMISSIONER AKUTAGAWA: I know that's not what
20	we're saying, but.
21	MS. CLARK: Yeah. Potentially, or and of course,
22	it would depend on how the Commission would want to split
23	Antelope Valley, so there's flexibility there, also, if
24	it was, like, do more of a split along the 4, or
25	something like that, where maybe multiple cities could be



1	split. It would kind of depend on how the Commission
2	directed that to go. Without, like, actually mapping it,
3	I don't have a more definitive answer than, like, at
4	least one city.
5	COMMISSIONER AKUTAGAWA: Okay. No, that's what I
6	wanted to just get a I knew that you wouldn't have a
7	definitive answer, but I
8	MS. CLARK: Yeah.
9	COMMISSIONER AKUTAGAWA: just wanted to
10	understand, like, are you talking about, like, you know,
11	big swaths, or are you talking about, like, certain
12	cities would be split?
13	MS. CLARK: Yeah. I'm sorry. I don't have I
14	don't have a more definitive answer. I don't think it
15	would be, like, a couple blocks or something like that.
16	I think it would be a little bit bigger than that, and of
17	course, it's something that Kennedy and I will
18	collaborate on together to since it's, like, Kern and
19	Los Angeles, that's sort of, like, an area we have
20	overlaps, so we'll work on that together to explore
21	exactly what it would mean.
22	COMMISSIONER AKUTAGAWA: And just one more
23	clarification, when you also say, you know, splitting,
24	you know, certain regions, are you talking about
25	splitting certain regions as they're currently, you know,



	42
_	
1	been presented as a visualization, or
2	MS. CLARK: I mean splitting areas that have been
3	defined as COIs.
4	COMMISSIONER AKUTAGAWA: Got it.
5	MS. CLARK: So like yeah.
6	COMMISSIONER AKUTAGAWA: Okay. Thank you.
7	CHAIR TURNER: Commissioner Sinay?
8	COMMISSIONER SINAY: I just wanted to answer the
9	line drawers. When you were asking questions about lines
10	and such. I think I said this yesterday, so I apologize
11	if I am repeating (indiscernible), but in order for us to
12	be able to do our work, there's six criteria. Counties,
13	lines, and city lines fall under the community of
14	interest, which is number 4. And I think as a
15	Commission, we've kind of looked at communities of
16	interest being, of those different ones they have in
17	there, community of interest takes A over B, you know,
18	and it's going to depend on what the community of
19	interest is.
20	As we have said, some communities of interest, we
21	know have been submitted that are veiled in politics,
22	others veiled in racism, others veiled in whatever, and
23	sometimes we're going to have to just work through that.
24	And sometimes we're just going to have to say there might
25	be a veil, but let's just take it as it is.



1	But I go back to something that Commissioner
2	Ahmed Ahmad, sorry, said to all of us a long, long,
3	time ago, and we're not here I'm not here for San
4	Diego County. I'm not even here for San Diego County and
5	Los Angeles County or Orange County, where I've worked
6	and lived and or San Francisco and San Mateo, where
7	I've worked and lived, I'm here for the 40 million
8	okay. I know it's less than 40 million now, but 40
9	million Californians, and I hope that everybody's happy
10	and angry at the maps. You know, I mean, we're not going
11	to make everybody happy, and if we did make everybody
12	happy, then there's something we did wrong. And I'm a
13	firm believer of that. That with 40 million people,
14	we're not going to make them all happy.
15	Yes, there's going to be people who are going to be
16	loud. We cannot, I mean, I'll say it again, we cannot
17	we need to always go back and make sure we're listening
18	to everybody, even the first person who called in, and
19	kind of measure it all together, and not just, who was
20	the last person to call in? Though I do appreciate what
21	the Commissioner the commissioners who are, like, oh,
22	finally, that region's called in, because I had felt that
23	way as well. But we need to keep pulling ourselves away
24	and being neutral about, especially regions where we live
25	in and such, and try to look at the big picture of the 40

escribers

www.escribers.net | 800-257-0885

1	million, and be able to make those hard decisions.
2	That's why we were selected, because we can do that. And
3	that's why there's 14 of us, because we each have to keep
4	reminding ourselves of that and supporting each other.
5	So that was a really long answer to say, yes, go
6	ahead and do splits and, you know, let's keep our 1
7	through 4 okay 1 through 6 criterias, but
8	remembering, you know, what our obligations are.
9	And we're going to have to split, because our first
10	obligation is equal sizes, and there's no way to do equal
11	sizes when you look at these counties and cities and
12	stuff.
13	CHAIR TURNER: Thank you. Commissioner Yee?
14	COMMISSIONER YEE: Yes. Returning to the VRA
15	districts, I think I'd like to hear some combination of
16	the line drawers and Mr. Becker give us some more
17	concrete idea of how to proceed, then. You know, how do
18	you exercise the flexibility we have in creating those
19	VRA districts? You know, of course, we had to look at
20	CVAPs and so on, but I mean, concretely, in terms of, how
21	we're going to proceed with that, and in terms of timing,
22	when we're going to proceed with that? I think I need to
23	hear more.
24	MR. BECKER: I'll try to I'll try to address that
25	as much as best I can. So where we've advised that



minority populations require certain districts to be drawn to protect their voting rights under the Voting Rights Act, you have a lot of discretion in how those districts are drawn, so long as -- so long as you don't sew, crack, or PAC minority voting rights so as to limit their ability to elect candidates of choice in the number of districts where they can have them.

That being said, I mean, what we can't tell you is, 8 9 here is the magical hypothetical district you should draw. You'll need to draw districts, and we'll be able 10 11 to tell you, yeah, that -- based on the -- based on the 12 voting behavior, that looks like that's a district that 13 will protect minorities, consistent with the Voting 14 Rights Act. And we've already -- we've already given 15 some advice along those lines.

16 I'd also just add, there are areas where there are 17 minority concentrations where the (indiscernible) pre-18 conditions don't all apply, as we discussed. And that 19 doesn't mean that those minorities are unprotected, it 20 just means they require less protection under the Voting 21 Rights Act, and they require -- and don't require a 22 particular district to be drawn. 2.3 But there are other districting principles that

24 apply, and it may very well be that there are districts 25 that are majority minority that aren't VRA districts,



just because there are communities of interest there that happen to overlap and that can be used there. So I, you know, when we're talking about the Central Valley, there are clearly Voting Rights Act considerations there, as we've indicated for Latino populations. Similar in Southern California from L.A., Orange, San Bernadino, Riverside, Imperial, and San Diego.

There's even an area where there are significant 8 9 Asian -- considerations with regard to the Asian 10 populations in Los Angeles area. That doesn't mean that 11 there aren't -- because of more concentrations of people 12 happen to live, that there won't be high concentrations 13 in some districts that are not necessarily districts that 14 had to be drawn for VRA compliance. And I just want to 15 stress that again, because there are areas that have very 16 significant minority populations. We've discussed this. 17 A great example is the peninsula in the South Bay of the 18 Bay Area, where there are very high concentrations of 19 Asian voters, but not much racially polarized voting. 20 There is a -- it's really a -- it's a place where the 21 Voting Rights Act, or the promise of the Voting Rights 22 Act is really played out, that people are not voting 23 solely based on race. 24 And so there might not need to be particular

25 districts drawn, but it might very well be that a



1	district drawn happens to be a majority Asian, and as
2	long as it as long as it's traditional redistricting
3	principles that have been applied, communities of
4	interest, and other things that you have before you,
5	that's entirely appropriate.
6	I don't know if that answered your question,
7	completely, Commissioner Yee, and I'm happy to go into
8	more detail if you had something some follow-up.
9	COMMISSIONER YEE: Right. That's all good. And
10	I'm, you know, looking at the Central Valley especially,
11	I mean, you guys, with the line drawers and with our
12	input, did create us a visualization here that we're
13	looking at, and discussing, and weighing, and considering
14	altering, so I'm just trying to get a handle on, okay,
15	how do we weight all the considerations that went into
16	what we see now, and then at what point and how do we
17	introduce new considerations, some of the things
18	Commissioner Sadhwani and others have suggested to create
19	alternate visualizations?
20	MR. BECKER: So I think Commissioner Sadhwani is
21	right. You have a lot of agency here. It is not just
22	related to the Voting Rights Act. The Voting Rights Act
23	is actually a limitation to some degree.
24	I'll just also say, you've got what we're looking
25	at right now is Congressional districts, correct? There



1 is a significant amount of deviation that's going to need 2 to be fixed in there which gives you some ability to 3 move. Equal population is the number one criteria in the State of California and constitutionally. And for 4 5 Congressional districts, that means as close to equal as possible. That means if you need to split cities and 6 7 counties and even communities of interest you can do that 8 because equal population takes precedence over all other 9 criteria. 10 So what I might do is -- I think this is where we 11 should be right now given the instruction given to the 12 line drawers. I think this is more of a kind of a

13 starting or middle point, and now we should start getting 14 to the point where if, for instance -- if for instance, 15 you wanted to confirm whether or not the Merced Fresno 16 area is a VRA area, which I have to go back to the maps, 17 but my recollection is there were VRA considerations 18 there absolutely. And whether it was possible to unpack 19 particularly the Fresno Tulare district a little bit and 20 create better population equality while also perhaps 21 creating some -- that wouldn't be the only place; there 22 might be other places -- where you might be able to 23 satisfy Voting Rights Act considerations in that Merced 24 Fresno area.

25

I think that would also be an appropriate direction.

cribers

48

1 I think there's also likely some way to move into San 2 Benito and Monterey to the west to take in some of the 3 population there and allow the Merced Fresno district to also creep over to the west somewhere. 4 5 I am -- but you're the commissioners. These are just some brain-storming ideas that you might want to 6 7 direct the line drawers to look at. Recognizing, also, that when you get closer to the 8 9 coast, you're probably elongating a district because the 10 coast can't go anywhere. You can't go any further west 11 there, so you might end up having an elongated district 12 out there. But because every decision you make has a 13 domino effect on the rest. 14 But there are no significant Voting Rights Act 15 considerations once you get beyond that San Benito 16 Monterey area on the western coast. 17 COMMISSIONER YEE: Right so in terms of workflow we 18 can sit here and talk about Mountain House and Tracy 19 let's say and think about the boundaries and think about 20 just the raw populations. 21 But when it comes to talking VRA district, we have 22 to consider a lot more things, right, and in much more 23 detail, and I'm just not fully grasping how to manage 24 that detail altogether right here in coming up with 25 possible variations on the VRA districts.



www.escribers.net | 800-257-0885

cribers

1 2 MR. BECKER: I'm mean, you're still at a point where 3 you can ask line drawers to experiment with some things. 4 Obviously, these are not close to final because the 5 deviations are not quite there yet, so I would use that 6 opportunity. 7 What we know is that there are significant Hispanic populations in San Benito and on the kind of eastern edge 8 9 of Monterey County. That may be helpful if we want to 10 abide by Voting Rights Act considerations. 11 And then if we started with an anchor through the 12 Central Valley here and then radiated out and then also a 13 separate anchor for maybe the southern part of California 14 which we discussed. 15 That will probably lead you to pretty solid 16 compliance with the Voting Right Act while leaving you 17 enough flexibility to take in a variety of community of 18 interest testimony on districts that where the Voting 19 Rights Act does not require a particular district to 20 drawn. 21 COMMISSIONER YEE: Thank you. 22 ACTING CHAIR TAYLOR: Thank you, Commissioner Yee 23 and Mr. Becker, for that. At this point, we're going to 24 take quick break to do some shifting. Just a quick 25 break. Let's see. It is 10:35, we'll be back at 10:45.



www.escribers.net | 800-257-0885

1 Thank you.

2 (Whereupon, a recess was held from 10:35 a.m. until 3 10:45 a.m.)

ACTING CHAIR TAYLOR: Okay. Thank you for that time while we shifted some things around. Commissioners and Californians, what we are going to do at this point is to move into our Los Angeles Congressional maps.

I'd like for us to recognize going in and there will 8 9 be some additional shifts that I want to name. As we 10 move, we are fluid. We are responding to comments that 11 we're receiving, public input, and I'm excited about that 12 that we are trying to again drawn the best visualizations 13 to allow our public to respond to those visualizations. 14 So with that, the presentations that we have again, 15 are reflective of what we've said in the past so it will

16 not reflect the changes.

17 So we are going to still present the balance of the 18 Congressional maps for Los Angeles and for Southern 19 California to allow more responses, and at that, time we 20 are going to get a summary only for Senate based on what 21 the line drawers believe that they are hearing and 22 direction.

23 We will not go through Senate maps because they will 24 not reflect what we're currently thinking. They're still 25 reflective of the old thought process so it makes no



1sense to do that. So out time today we're going to2through our Congressional maps, respond.3We will get a general thought about how to think how4we're currently thinking about Senate. The mappers will5tell us what they are hearing and then we will open up6for public comment at that point, which will conclude our7session.8So it will depend on how long it takes us to get9through the Congressional maps. And so at this point, we10are going to be in the hands of Jamie11MS. CLARK: Just one moment, please.12Hello, thank you.13I'm going to go through the set of visualizations14for Congressional-sized visualizations for Los Angeles15county. This is page 41, and I am just going to follow16the order of the handout.17So this is page 41 of the handout. It includes the18Antelope Valley and Santa Clarita Valley, and I'm going19to zoom in. It does, for population, pick up Granada20Hills North and Porter Ranch and the San Fernando Valley.21This, again, for population. The rest of the22borders of this visualization are the county line with24Then next we're going to page 42.25This visualization includes neighborhood in San		52
3We will get a general thought about how to think how4we're currently thinking about Senate. The mappers will5tell us what they are hearing and then we will open up6for public comment at that point, which will conclude our7session.8So it will depend on how long it takes us to get9through the Congressional maps. And so at this point, we10are going to be in the hands of Jamie11MS. CLARK: Just one moment, please.12Hello, thank you.13I'm going to go through the set of visualizations14for Congressional-sized visualizations for Los Angeles15county. This is page 41, and I am just going to follow16the order of the handout.17So this is page 41 of the handout. It includes the18Antelope Valley and Santa Clarita Valley, and I'm going19to zoom in. It does, for population, pick up Granada20Hills North and Porter Ranch and the San Fernando Valley.21This, again, for population. The rest of the22borders of this visualization are the county line with23Ventura, Kern, San Bernadino counties.24Then next we're going to page 42.	1	sense to do that. So out time today we're going to
4 we're currently thinking about Senate. The mappers will 5 tell us what they are hearing and then we will open up 6 for public comment at that point, which will conclude our 7 session. 8 So it will depend on how long it takes us to get 9 through the Congressional maps. And so at this point, we 10 are going to be in the hands of Jamie 11 MS. CLARK: Just one moment, please. 12 Hello, thank you. 13 I'm going to go through the set of visualizations 14 for Congressional-sized visualizations for Los Angeles 15 county. This is page 41, and I am just going to follow 16 the order of the handout. 17 So this is page 41 of the handout. It includes the 18 Antelope Valley and Santa Clarita Valley, and I'm going 19 to zoom in. It does, for population, pick up Granada 20 Hills North and Porter Ranch and the San Fernando Valley. 21 This, again, for population. The rest of the 22 borders of this visualization are the county line with 23 Ventura, Kern, San Bernadino counties. 24 Then next we're going to page 42.	2	through our Congressional maps, respond.
 tell us what they are hearing and then we will open up for public comment at that point, which will conclude our session. So it will depend on how long it takes us to get through the Congressional maps. And so at this point, we are going to be in the hands of Jamie MS. CLARK: Just one moment, please. Hello, thank you. I'm going to go through the set of visualizations for Congressional-sized visualizations for Los Angeles county. This is page 41, and I am just going to follow the order of the handout. So this is page 41 of the handout. It includes the Antelope Valley and Santa Clarita Valley, and I'm going to zoom in. It does, for population, pick up Granada Hills North and Porter Ranch and the San Fernando Valley. This, again, for population. The rest of the borders of this visualization are the county line with Ventura, Kern, San Bernadino counties. Then next we're going to page 42. 	3	We will get a general thought about how to think how
 for public comment at that point, which will conclude our session. So it will depend on how long it takes us to get through the Congressional maps. And so at this point, we are going to be in the hands of Jamie MS. CLARK: Just one moment, please. Hello, thank you. I'm going to go through the set of visualizations for Congressional-sized visualizations for Los Angeles county. This is page 41, and I am just going to follow the order of the handout. So this is page 41 of the handout. It includes the Antelope Valley and Santa Clarita Valley, and I'm going to zoom in. It does, for population, pick up Granada Hills North and Porter Ranch and the San Fernando Valley. This, again, for population. The rest of the borders of this visualization are the county line with Ventura, Kern, San Bernadino counties. Then next we're going to page 42. 	4	we're currently thinking about Senate. The mappers will
 session. So it will depend on how long it takes us to get through the Congressional maps. And so at this point, we are going to be in the hands of Jamie MS. CLARK: Just one moment, please. Hello, thank you. I'm going to go through the set of visualizations for Congressional-sized visualizations for Los Angeles county. This is page 41, and I am just going to follow the order of the handout. So this is page 41 of the handout. It includes the Antelope Valley and Santa Clarita Valley, and I'm going to zoom in. It does, for population, pick up Granada Hills North and Porter Ranch and the San Fernando Valley. This, again, for population. The rest of the borders of this visualization are the county line with Ventura, Kern, San Bernadino counties. Then next we're going to page 42. 	5	tell us what they are hearing and then we will open up
8So it will depend on how long it takes us to get9through the Congressional maps. And so at this point, we10are going to be in the hands of Jamie11MS. CLARK: Just one moment, please.12Hello, thank you.13I'm going to go through the set of visualizations14for Congressional-sized visualizations for Los Angeles15county. This is page 41, and I am just going to follow16the order of the handout.17So this is page 41 of the handout. It includes the18Antelope Valley and Santa Clarita Valley, and I'm going19to zoom in. It does, for population, pick up Granada20Hills North and Porter Ranch and the San Fernando Valley.21This, again, for population. The rest of the22borders of this visualization are the county line with23Ventura, Kern, San Bernadino counties.24Then next we're going to page 42.	6	for public comment at that point, which will conclude our
 9 through the Congressional maps. And so at this point, we are going to be in the hands of Jamie MS. CLARK: Just one moment, please. 12 Hello, thank you. 13 I'm going to go through the set of visualizations 14 for Congressional-sized visualizations for Los Angeles 15 county. This is page 41, and I am just going to follow 16 the order of the handout. 17 So this is page 41 of the handout. It includes the 18 Antelope Valley and Santa Clarita Valley, and I'm going 19 to zoom in. It does, for population, pick up Granada 20 Hills North and Porter Ranch and the San Fernando Valley. 21 This, again, for population. The rest of the 22 borders of this visualization are the county line with 23 Ventura, Kern, San Bernadino counties. 24 Then next we're going to page 42. 	7	session.
10 are going to be in the hands of Jamie 11 MS. CLARK: Just one moment, please. 12 Hello, thank you. 13 I'm going to go through the set of visualizations 14 for Congressional-sized visualizations for Los Angeles 15 county. This is page 41, and I am just going to follow 16 the order of the handout. 17 So this is page 41 of the handout. It includes the 18 Antelope Valley and Santa Clarita Valley, and I'm going 19 to zoom in. It does, for population, pick up Granada 10 Hills North and Porter Ranch and the San Fernando Valley. 21 This, again, for population. The rest of the 22 borders of this visualization are the county line with 23 Ventura, Kern, San Bernadino counties. 24 Then next we're going to page 42.	8	So it will depend on how long it takes us to get
 MS. CLARK: Just one moment, please. Hello, thank you. I'm going to go through the set of visualizations for Congressional-sized visualizations for Los Angeles county. This is page 41, and I am just going to follow the order of the handout. So this is page 41 of the handout. It includes the Antelope Valley and Santa Clarita Valley, and I'm going to zoom in. It does, for population, pick up Granada Hills North and Porter Ranch and the San Fernando Valley. This, again, for population. The rest of the borders of this visualization are the county line with Ventura, Kern, San Bernadino counties. Then next we're going to page 42. 	9	through the Congressional maps. And so at this point, we
 Hello, thank you. I'm going to go through the set of visualizations for Congressional-sized visualizations for Los Angeles county. This is page 41, and I am just going to follow the order of the handout. So this is page 41 of the handout. It includes the Antelope Valley and Santa Clarita Valley, and I'm going to zoom in. It does, for population, pick up Granada Hills North and Porter Ranch and the San Fernando Valley. This, again, for population. The rest of the borders of this visualization are the county line with Ventura, Kern, San Bernadino counties. Then next we're going to page 42. 	10	are going to be in the hands of Jamie
13I'm going to go through the set of visualizations14for Congressional-sized visualizations for Los Angeles15county. This is page 41, and I am just going to follow16the order of the handout.17So this is page 41 of the handout. It includes the18Antelope Valley and Santa Clarita Valley, and I'm going19to zoom in. It does, for population, pick up Granada20Hills North and Porter Ranch and the San Fernando Valley.21This, again, for population. The rest of the22borders of this visualization are the county line with23Ventura, Kern, San Bernadino counties.24Then next we're going to page 42.	11	MS. CLARK: Just one moment, please.
14 for Congressional-sized visualizations for Los Angeles 15 county. This is page 41, and I am just going to follow 16 the order of the handout. 17 So this is page 41 of the handout. It includes the 18 Antelope Valley and Santa Clarita Valley, and I'm going 19 to zoom in. It does, for population, pick up Granada 20 Hills North and Porter Ranch and the San Fernando Valley. 21 This, again, for population. The rest of the 22 borders of this visualization are the county line with 23 Ventura, Kern, San Bernadino counties. 24 Then next we're going to page 42.	12	Hello, thank you.
15 county. This is page 41, and I am just going to follow 16 the order of the handout. 17 So this is page 41 of the handout. It includes the 18 Antelope Valley and Santa Clarita Valley, and I'm going 19 to zoom in. It does, for population, pick up Granada 20 Hills North and Porter Ranch and the San Fernando Valley. 21 This, again, for population. The rest of the 22 borders of this visualization are the county line with 23 Ventura, Kern, San Bernadino counties. 24 Then next we're going to page 42.	13	I'm going to go through the set of visualizations
16 the order of the handout. 17 So this is page 41 of the handout. It includes the 18 Antelope Valley and Santa Clarita Valley, and I'm going 19 to zoom in. It does, for population, pick up Granada 20 Hills North and Porter Ranch and the San Fernando Valley. 21 This, again, for population. The rest of the 22 borders of this visualization are the county line with 23 Ventura, Kern, San Bernadino counties. 24 Then next we're going to page 42.	14	for Congressional-sized visualizations for Los Angeles
 So this is page 41 of the handout. It includes the Antelope Valley and Santa Clarita Valley, and I'm going to zoom in. It does, for population, pick up Granada Hills North and Porter Ranch and the San Fernando Valley. This, again, for population. The rest of the borders of this visualization are the county line with Ventura, Kern, San Bernadino counties. Then next we're going to page 42. 	15	county. This is page 41, and I am just going to follow
 18 Antelope Valley and Santa Clarita Valley, and I'm going 19 to zoom in. It does, for population, pick up Granada 20 Hills North and Porter Ranch and the San Fernando Valley. 21 This, again, for population. The rest of the 22 borders of this visualization are the county line with 23 Ventura, Kern, San Bernadino counties. 24 Then next we're going to page 42. 	16	the order of the handout.
19 to zoom in. It does, for population, pick up Granada 20 Hills North and Porter Ranch and the San Fernando Valley. 21 This, again, for population. The rest of the 22 borders of this visualization are the county line with 23 Ventura, Kern, San Bernadino counties. 24 Then next we're going to page 42.	17	So this is page 41 of the handout. It includes the
 Hills North and Porter Ranch and the San Fernando Valley. This, again, for population. The rest of the borders of this visualization are the county line with Ventura, Kern, San Bernadino counties. Then next we're going to page 42. 	18	Antelope Valley and Santa Clarita Valley, and I'm going
This, again, for population. The rest of the borders of this visualization are the county line with Ventura, Kern, San Bernadino counties. Then next we're going to page 42.	19	to zoom in. It does, for population, pick up Granada
22 borders of this visualization are the county line with 23 Ventura, Kern, San Bernadino counties. 24 Then next we're going to page 42.	20	Hills North and Porter Ranch and the San Fernando Valley.
 23 Ventura, Kern, San Bernadino counties. 24 Then next we're going to page 42. 	21	This, again, for population. The rest of the
24 Then next we're going to page 42.	22	borders of this visualization are the county line with
	23	Ventura, Kern, San Bernadino counties.
25 This visualization includes neighborhood in San	24	Then next we're going to page 42.
	25	This visualization includes neighborhood in San



1	Fernando Valley, including Sylmar, the City of San
2	Fernando, Pacoima, Foothill Trails District, Sun Valley,
3	Pacoima, Mission Hills, North Hills, Lake Balboa, Reseda,
4	Van Nuys, North Hollywood, Panorama City, et cetera.
5	Next is page 43.
6	This visualization includes the rest of San Fernando
7	Valley for the most part. Granada Hills, North Ridge,
8	Chatsworth, West Hills, Bell Canyon, Woodland Hills,
9	Tarzana, Encino, Sherman Oaks, Studio City, also
10	including Hollywood Hills, Bel Air, Palisades, and then
11	in sort of this very western Los Angeles area including
12	Hidden Hills, Calabasas, Topanga, and Malibu.
13	Yesterday the Commission gave Tamina direction to
14	include Calabasas with Agoura Hills and Westlake Village.
15	And this visualization, that is based in Ventura county,
16	so just noting that. That balances very well and works
17	out. Thank you.
18	Moving down the coast, this is page 44. This
19	visualization includes West Hollywood, Beverly Hills,
20	Westwood and Westside neighborhoods, Santa Monica,
21	Venice, moving down through Marina Del Ray, El Segundo,
22	Manhattan Beach, Redondo Beach, Torrance, Lomita, Rolling
23	Hills, Palos Verdes.
24	And next, we are going to page 45. Kind of going
25	back up, going to zoom in.


This visualization page 45 of the Congressional
 district's handout. This includes Burbank, Glendale,
 Eagle Rock, Glassell Park, Hollywood United Neighborhood
 Council, Atwater, Los Feliz area, Echo Parks, Silver
 Lake, East Hollywood areas, Koreatown, Greater Wilshire,
 and Mid City West.

And next page 46. This visualization includes South
Robertson, Pico, Mid City, West Adams, Palms, Mar Vista,
Culver City, Del Ray, View Park, Ladera Heights, Park
Mesa, Inglewood, West Monarch, West Athens, Lennox,
Hawthorne, Del Aire, Lawndale areas.

12 And next we are going to page 47, please. This 13 visualization we collaborated with your VRA team on. 14 This includes Westlake areas, Downtown, and this was a community of interest that this was called like Downtown 15 16 and Skid Row. It's includes this area, Pico Union. I'm 17 going to zoom in to see the detail on this here. It's 18 sort of eastern part of Olympic Park. No, I'm sorry. Ιt 19 is eastern part of Olympic Park and also this is sort of 20 a Jefferson Park area includes South Central Neighborhood 21 Council, Zapata-King, and then also includes Huntington 22 Park, Florence-Firestone, and the northern part of Watts. 2.3 Next, moving down to the Harbor Gateway areas. This 24 visualization includes San Pedro, Wilmington, Gardena, 25 the Harbor Gateway Cities, Carson, West Carson, Compton,



1	West Rancho Dominguez, and East Rancho Dominguez,
2	Willowbrook, the southern part of Watts, and these areas
3	along the 110. This is Empowerment Congress Southeast
4	and CANNDU Neighborhood Council areas.
5	Next, moving to the Long Beach area. This is page
6	49. Just going in page order.
7	This includes the entirety of the city of Long
8	Beach, Signal Hill, Lakewood, Bellflower, Hawaiian
9	Gardens, Cypress, Los Alamitos and Rossmoor. Cypress,
10	Los Alamitos and Rossmoor are in Orange county, and none
11	of those cities are split in this visualization.
12	And we are going to page 50 next. This is another
13	visualization we worked with your team VRA team on. It
14	includes Paramount, Lynwood, Southgate, Bell Gardens,
15	Downy, Pico Rivera, West Whittier, South Whittier, East
16	Whittier, Santa Fe Springs, La Mirada, Artesia, Cerritos,
17	and Norwalk.
18	And we are going to page 51 next. This
19	visualization, again, one that we worked with your VRA
20	team on. It includes Highland Park area, LA-32
21	Neighborhood Council sort of El Sereno area, Lincoln
22	Heights, Boyle Heights, East Los Angeles, Vernon, Bell,
23	Maywood, Commerce, Montebello, South San Gabriel, San
24	Gabriel, Rosemead, Monterey Park, Alhambra.
25	And next we are going to page 52. Another area that



we worked with your VRA team on. This visualization
 includes Azusa, Irwindale, Covina, West Covina, Baldwin
 Park, El Monte, North El Monte, South El Monte, Whittier,
 La Habra Heights, Hacienda Heights, Heart of the City of
 Industry, South San Jose Hills, La Puente, Valinda, these
 areas.

7 I did want to note that during our last round of visualizations, there was a comment or a request from 8 9 commissioners to explore these being more of an east to 10 west -- sort of having a more east to west structure or 11 architecture. And I did attempt that. It did require 12 like Zapata-King and other neighborhoods in L.A. to be 13 with Hacienda Heights for population purposes. And when 14 I looked sort of at changing things around balancing it 15 out a little more it essentially was looking a lot like 16 these two eastern and west versions. So I just wanted to 17 name that, and let you know that I tried. 18 And next going to page 53, please, 210 corridor.

19 This is my last visualization presenting today. So this 20 includes a lot of the areas of the Angeles National 21 Forest. It goes from Sunland-Tajunga, La Crescenta, La 22 Canada, Altadena, all of the city of Pasadena, South 23 Pasanda, San Mario, Arcadia, Monrovia, Bradbury Duarte, 24 Glendora, San Dimas, all the way out to Clairmont and the 25 county limit -- county line here of Los Angeles County.



1	And then in San Bernardino County includes Brightwood,
2	Little Creek, northern parts of Rancho Cucamonga,
3	northern parts of Upland and San Antonio Heights. This
4	is sharing a border with a district visualization in San
5	Bernadino County that has some VRA considerations.
6	ACTING CHAIR TAYLOR: And that's it, Jamie?
7	MS. CLARK: Yes, that's it.
8	ACTING CHAIR TAYLOR: Thank you so much.
9	MS. CLARK: Thank you.
10	ACTING CHAIR TAYLOR: We appreciate it, and a
11	reminder to those that are viewing that you can for sure
12	also submit your feedback on these visualizations real
13	time on our website at www.wedrawthelineca.org and so we
14	just want to make sure that you are participating with
15	us. Thank you so much for that.
16	And at this time, Commissioners will take additional
17	feedback for Los Angeles area. Commissioner Sadhwani?
18	Oh, wait I'm sorry. Before we do that, we do have a
19	scheduled required break that we need to take, so we are
20	going to do that now, and we will be back at 11:15.
21	Thank you.
22	(Whereupon, a recess was held from 11:15 a.m. until
23	11:15 a.m.)
24	ACTING CHAIR TAYLOR: Thank you, and welcome back
25	from break. We just heard visualizations coming from



1	Jamie from our line drawer in Los Angeles, and at this
2	point, we are going to give feedback to what we've heard
3	from the Los Angeles Congressional visualizations.
4	And we'll start with Commissioner Sadhwani.
5	COMMISSIONER SADHWANI: Thank you, Chair. And thank
6	you, Jamie, for working on these. This is a really great
7	starting point, and definitely, as you mentioned, the
8	pushing things east-west in comparison of the north-south
9	and that hourglass that had existed previously,
10	definitely an improvement.
11	I have lots of thoughts here, but I actually want to
12	start on this visualization named VCD East of LA.
13	This is marked as a VRA district and that bright
14	yellow I believe according to the PDFs, this is a sixty
15	percent Latino CVAP. So I'm really concerned here that
16	we are overpacking this district.
17	In addition, a couple of pieces. One, I think we're
18	crossing a lot of COI testimony that we've received
19	particularly from the Asian American community in some of
20	this San Gabriel Valley areas that are brought into this
21	district.
22	Secondly, I'm just not sure that these neighborhoods
23	belong together. So what I'd like to think and for
24	me, when I look at this District and the reason I want to
25	start here, is much like the Central Valley where for me



ecribers

1	it feels like Bakersfield. And if we get that right a
2	lot is going to flow from Bakersfield.
3	I think if we get this east L.A. area right where we
4	clearly, very clearly, have a VRA obligation for a
5	protected community. I think if we get this right, a lot
6	more flows from it. And I don't think we are there quite
7	yet.
8	So for me, I would want us to work on taking out
9	parts of Alhambra, Monterey Park, the Rosemead, the San
10	Gabriel, maybe leave in Montebello, maybe take it out.
11	I'm not sure. I think Montebello could potentially
12	connect like with that Pico Rivera area a little bit
13	better, but I could also see it staying in, so I'm
14	definitely open to playing around with that. And instead
15	kind of anchoring east L.A., Boyle Heights further into
16	some of these northern areas like Glassell Park. Hang
17	on. I've got some notes here. Possibly up to Eagle
18	Rock. Do we have Pico Union I think Pico Union is
19	already included in here, isn't' it? Is Pico Union in
20	there?
21	ACTING CHAIR TAYLOR: No.
22	MS. CLARK: Pico Union is in the one next door.
23	COMMISSIONER SADHWANI: Okay. So I think extending
24	out that way towards Pico Union perhaps could be an
25	option for us here. Echo Park, Eagle Rock, Glassell

escribers

1 Park, possibly even coming up into Atwater Village like 2 that northern way. I'm using my -- exactly, like that. I think the big question for me if we were to 3 4 reorient this east L.A. District, is we would certainly 5 need some more population. And I think the question mark for me is does that come from Koreatown, and I'm really 6 7 open to hearing other people's thoughts on this. 8 Certainly, we've also received a lot of testimony 9 about keeping Koreatown with other API communities of 10 interest. Hang on one second. I think I have them in 11 front of me somewhere here. Chinatown, Filipinotown, 12 Cape Town, Little Tokyo, and Thai Town, keeping those 13 whole and together. 14 So I think either we include all of that within such 15 a district or we have to think about a different solution 16 there. But I don't think this east L.A. anchor is with 17 Alhambra, San Gabriel, Rosemead, Monterey Park. I think 18 that that's moving into something separate and different, 19 and so I'd like to see this more geared towards a 20 downtown area. And again, for me, this would be a major 21 anchor point in which we stream out from it, and I want 22 to be really cautious about not overpacking this 23 district. I hope that's clear enough. Thank you. 24 ACTING CHAIR TAYLOR: Yes, Jamie. 25 Thank you, and thank you Commissioner MS. CLARK:

60



1	Sadhwani for that feedback. And certainly happy to
2	explore this option, and you know, certainly part of this
3	area not being included is receiving previous direction
4	to not include it with sort of Lincoln Heights, Boyle
5	Heights, East Los Angeles area. Happy to look at that.
6	And also, the I'm just going to zoom out a little
7	bit. And so basically talking about these four areas,
8	maybe these five visualizations. And given that they're
9	sort of a whole block of VRA consideration areas here, I
10	guess sort of wondering if you have and if not, that's
11	okay, and I will look at it. Wondering if you have other
12	thoughts.
13	This essentially would kind of be like under
14	populating this area in Burbank, under populating this
15	area in the central L.A., and then moving, it sounds
16	like, this entire area which is a higher population I
17	think out. Yeah, I'm just sort of wondering what you are
18	envisioning?
19	COMMISSIONER SADHWANI: Yes, I do I do actually.
20	So a couple of pieces. As we move further like southeast
21	into the VRA areas that have been identified for VRA.
22	Again, I think, thinking about how do we how do we
23	have communities work together and not against each
24	other, right. And so we have obviously the Latino
25	community being protected in these regions, and yet



1	strong testimony from this area, and we looked at this
2	yesterday with the Assembly going out to Rowland Heights,
3	Diamond Bar, Walnut, and can that be brought into a
4	district that would include that I'm pointing to a
5	screen that you can't see but the Whittier, Pico
6	Rivera, all the way down potentially even into La Mirada,
7	Norwalk, Cerritos. Could we look it at that direction
8	there so that it might still be a Latino's VRA district?
9	But it could also keep together those API COIs that we've
10	received and heard really strongly from.
11	MS. CLARK: Just a clarifying question about that.
12	So you are envisioning something kind of going like La
13	Mirada area to Diamond Bar and then also something along
14	605 corridor-ish?
15	COMMISSIONER SADHWANI: Yes. I'm thinking east of
16	the 605.
17	MS. CLARK: And then okay. So then
18	COMMISSIONER 1: But probably ending around that
19	Montebello is that the 110 that's flowing there?
20	MS. CLARK: Yeah
21	COMMISSIONER SADHWANI: Yep.
22	MS. CLARK: So then
23	COMMISSIONER SADHWANI: around 110.
24	COMMISSIONER 1: So then it would be like Downey,
25	Paramount, South Gate; these areas with Montebello or



1	maybe going up here because I'm just thinking about
2	population also.
3	COMMISSIONER SADHWANI: Yes, and I think that's
4	where it beings to get a little bit more murky for me
5	too.
6	But I think yes, most likely, and I think there's a
7	lot of COIs from that Watts, Inglewood. It starts
8	streaming into all the way over to the coastline. And I
9	think there's some work to be done there too, right.
10	We've heard I think even last night someone called in
11	talking about Torrance and Gardena
12	ACTING CHAIR TAYLOR: Gardena.
13	COMMISSIONER SADHWANI: Yes. So I think that
14	there's some movements over in that area. And that's why
15	I'm thinking, like if we get the east L.A. piece right
16	like, I don't think there's any question about the fact
17	that we have some responsibilities in the east L.A. area.
18	If we get that right, a lot can stream from it.
19	And that's where I think that there's some changes
20	in the architecture that I'd like to kind of play around
21	with and see what our options are and just being really
22	cautious to not overpack because right now, that east of
23	L.A. visualization feels overpacked to me with a sixty
24	percent Latino CVAP.
25	I think for example the Black Hub had offered some



1	testimony about communities that are connected through
2	West Adams as well, right, so I think that could
3	potentially go into that district that's currently
4	Central L.A. I have more notes there, but I'll let
5	others weigh in because I'm sure others will have some
6	other ideas there but happy to continue this conversation
7	as well. Thank you.
8	ACTING CHAIR TAYLOR: Thank you, Commissioner
9	Sadhwani. Commissioner Akutagawa?
10	COMMISSIONER AKUTAGAWA: Yeah, thank you,
11	Commissioner Sadhwani for starting here, and I appreciate
12	and I agree with your comment about anchoring or starting
13	here as a way to anchor and then have look at the way
14	the other districts are visualizations or potential
15	districts can eventually flow out.
16	I have a lot of notes on this area and I do agree
17	with what you said about I'll start with the east of
18	L.A. one.
19	I do agree with everything that you've said. I
20	think that when I looked at this, there are three
21	distinct communities of interest that are grouped
22	into one. And they don't necessarily share common
23	identities. And so based on what she is saying,
24	if you were to use Highland Park, El Sereno,
25	Arroyo Seco, Cypress Park, Lincoln Heights, East



1 L.A., Boyle Heights as your anchor, I would agree 2 to with what Commissioner Sadhwani said about adding Koreatown to this visualization. I would 3 also have us look at adding Echo Park and -- Echo 4 5 Park to this visualization, as well as the portion. So if we add Koreatown, then that means 6 7 we would add Westlake North, Westlake South, Boyle 8 Heights. 9 MS. CLARK: Boyle Heights is in there right now. 10 COMMISSIONER AKUTAGAWA: Is it in there? MS. CLARK: Yeah. 11 12 COMMISSIONER AKUTAGAWA: Okay. 13 MS. CLARK: It's his downtown area. 14 COMMISSIONER AKUTAGAWA: Sorry. I'm just looking at 15 both the Central L.A. and the east of L.A. notes that 16 I --17 MS. CLARK: Yeah. 18 COMMISSIONER AKUTAGAWA: -- so could you just zoom 19 in a little bit more on that so that we can see it a little bit more clearly in that section? That corner 20 21 section, yeah. 22 Yeah. And then I'd also like to see -- is the 23 Historic Cultural North included? 24 MS. CLARK: Yes. Oh, it's with Downtown. 25 COMMISSIONER AKUTAGAWA: Okay.



	00
1	MS. CLARK: So adding
2	COMMISSIONER AKUTAGAWA: Yeah. I would
3	MS. CLARK: in that
4	COMMISSIONER AKUTAGAWA: Yeah I would as I
5	said, I would also encourage including the Historic
6	Cultural Neighborhood Council, as well as the Historic
7	Cultural North Neighborhood Council. What that would do
8	is bring in some similar communities. I would also
9	encourage that we look at is the Elysian Valley
10	Riverside.
11	MS. CLARK: That's with the Burbank/Glendale area.
12	COMMISSIONER AKUTAGAWA: Okay. I would even
13	encourage us to take a look at possibly adding that if
14	you need more population, as well as Pico-Union, adding
15	that to it.
16	MS. CLARK: Thank you.
17	COMMISSIONER AKUTAGAWA: And then I'd also then
18	like to
19	MS. CLARK: Before we move on, I apologize.
20	COMMISSIONER AKUTAGAWA: Okay.
21	MS. CLARK: When saying adding Koreatown, we have
22	our Koreatown neighborhood council definition, and then
23	also COI submissions for neighbor or one specific COI
24	submission for the boundaries of Koreatown. They are not
25	the same. And the Koreatown COI submission goes into



1 areas that have been defined as greater Wilshire by that 2 neighborhood council boundary and also by members of the public. Just wondering which version you would like me 3 4 to be using? 5 COMMISSIONER AKUTAGAWA: I think for the purposes right now -- and I guess -- I think for the purposes 6 7 right now, I would just say, let's stick with the neighborhood council. I think -- yeah. Let's stick with 8 9 that and see what the population numbers look like. 10 Okay. Can I move on to -- or I guess it's still 11 kind of related to the same visualization of this East 12 L.A. one, so that means we need to do something with -- I 13 think it was Rosemead, Monterey Park, Alhambra, San 14 Gabriel -- South San Gabriel, and Montebello. On that 15 particular one, I think what -- I want to point us -- I 16 want to point us to what we also discussed around the 17 Assembly district in that region and the cities that were 18 grouped together in the Assembly district visualization 19 that we looked at the other day. And on that note then, 20 I would like us to look at including San Marino, East San 21 Gabriel, Temple City, and Arcadia, and taking them away 22 from the foothill cities. They're less foothill, more 2.3 aligned with the San Gabriel Valley. 24 And then if you need, then, for additional 25 population -- and I think this gets to -- this one's kind



1	of all over the place. I think I'd also then, like us
2	to look at if you included I think this is where
3	Commissioner Sadhwani is right. Montebello is a mixed,
4	very diverse city, heavily Latino, but also with a
5	with an Asian population there as well, too. I think
6	maybe for the sake of looking at population, we could
7	include them. They could also go in with the Harbor
8	Gateway cities like Commerce and Pico Rivera. We could
9	also look at including El Monte and South El Monte.
10	Okay. And perhaps I don't know if this makes sense to
11	also include South Pasadena, as well, too. Any
12	questions? Okay. Thank you. And I will stop here and
13	let someone else comment on others I have other
14	comments on other maps.
15	ACTING CHAIR TURNER: Are there any other comments
16	on the current maps? Commissioner Vazquez?
17	COMMISSIONER VAZQUEZ: Yes. Thank you. I think
18	Commissioner Akutagawa got most of my potential
19	direction. I just also wanted to say that I think
20	especially for this East San Gabriel Valley portion that
21	I do think Rowland Heights, potentially Walnut, could be
22	included. With respect to some of the additions with San
23	Marino, East San Gabriel, Temple City, Arcadia,
24	especially if population becomes an issue, I would maybe
25	use I guess mostly for Arcadia I would use the 210




1 as a border in Arcadia for looking at population.

2	I'm curious to see how something like South Pasadena
3	impacts the western portion of this district. I'm not
4	sure that it works there completely. Definitely, I would
5	not include any portion of Pasadena in those
6	visualizations. And I think and just lastly, I wanted
7	to echo I think Montebello is probably one of the more
8	contested San Gabriel Valley regions as to whether they
9	go more South Bay or whether they go whether they're
10	more San Gabriel Valley Proper, so I would that may be
11	actually a decision point at some point as to whether it
12	makes sense to split Montebello. Thank you.
13	ACTING CHAIR TURNER: Thank you, Commissioner
14	Vazquez. Commissioner Sadhwani?
15	COMMISSIONER SADHWANI: Yeah. Just in terms of like
16	that I think I'm trying to remember what
17	Commissioner Akutagawa mentioned Alhambra, San
18	Gabriel, South Pass taking them out somehow. So for
19	me, if I'm understanding what you're saying, Commissioner
20	Akutagawa, I think I disagree with that. My thought in
21	removing Alhambra, Monterey Park, San Gabriel out of what
22	is currently what we're currently looking at east of
23	L.A., is to tie them more specifically to those foothill
24	cities. I think we had had some interesting testimony
25	regarding the taking kids to recreational areas in the



1	mountains, and using those neighborhoods as a gateway
2	into the Angeles National Forest. So for me, it was
3	actually having some of those connected to that larger
4	210 corridor district that we're seeing.
5	So in other words, having it dip down a little bit
6	more. I think that can maintain some of those AAPI COIs
7	that have been mentioned. In fact, I think there was
8	some collaboration in some of the groups that had been
9	presenting to connect the West San Gabriel Valley,
10	Alhambra, Arcadia, Monterey Park, Rosemead, San Gabriel,
11	South Pass, and Temple City along that 210 corridor.
12	Oh, sorry, the one other piece that I had originally
13	raised my hand about can we zoom in and take a closer
14	look at downtown L.A.? I think in all places in general,
15	we've been trying to really maintain the neighborhood
16	council district borders. Downtown L.A., I'm trying to
17	wrap my head around, because we've had a lot of
18	conflicting testimony about various portions that fall
19	within downtown L.A., including things like Little Tokyo,
20	Skid Row, et cetera. So to me, is downtown L.A. its own
21	neighborhood council? I don't see it being identified on
22	the map here as an NC.
23	MS. CLARK: Yep, it is.
24	COMMISSIONER SADHWANI: It is?
25	MS. CLARK: It's a neighborhood council area. Yeah.



COMMISSIONER SADHWANI: Okay.
MS. CLARK: And it follows sort of where the hand is
going there.
COMMISSIONER SADHWANI: Got it. Got it. And
Historic Cultural Neighborhood Council is like the Arts
District. And is Little Tokyo included in that maybe?
Oh, I
MS. CLARK: In the Historic Cultural North, so north
of
COMMISSIONER AKUTAGAWA: No, Little Tokyo is in
Historic Cultural Neighborhood Council, along with
Chinatown, and
MS. CLARK:(indiscernible) with Chinatown.
COMMISSIONER AKUTAGAWA: the Arts District.
COMMISSIONER SADHWANI: This might be the only place
where I might want to entertain possibly breaking up some
of those neighborhood councils. I'm sure they're not
going to be pleased about that, but we have so much kind
of conflicting testimony in these areas. Or maybe we
just need to think creatively about them, that maybe
downtown Los Angeles connects with South Central, but
Historic Cultural and Historic Cultural North is
connected more so into Echo Park and out all the way to
Koreatown, so to speak. Keeping some of those COIs
together. I think that's where I'm just trying to wrap



1	my head around how to connect them. And I'm pretty
2	familiar, actually, with all of these areas. I'm just
3	trying to figure those out.
4	MS. CLARK: Commissioner Sadhwani?
5	COMMISSIONER SADHWANI: Yep?
6	MS. CLARK: I can display the COIs for this area to
7	sort of and that might just, I guess, a different
8	framing of like what is downtown.
9	COMMISSIONER SADHWANI: Yeah. Okay.
10	MS. CLARK: Okay.
11	COMMISSIONER SADHWANI: I didn't know that was an
12	option for us, Jaime.
13	MS. CLARK: Yeah. So this is a COI that's been
14	defined as downtown L.A.
15	COMMISSIONER SADHWANI: Um-hum.
16	MS. CLARK: And then, this one is I hope you can
17	see it with the yellow overlay but this is like Skid
18	Row, sort of like Central Downtown Los Angeles.
19	COMMISSIONER SADHWANI: Got it. And did we have any
20	of the AAPI COIs as polygons?
21	MS. CLARK: One moment, please.
22	COMMISSIONER SADHWANI: In that area, because I know
23	we've received testimony I think they even called in
24	last night, talking about Chinatown, Little Tokyo, and
25	keeping those together Filipinotown Thai Town is a



1 little further out.

2	MS. CLARK: I have yeah, I have Thai Town here.
3	COMMISSIONER SADHWANI: Right.
4	MS. CLARK: Koreatown.
5	COMMISSIONER SADHWANI: Right.
6	MS. CLARK: And this is the Greater Wilshire area,
7	so that's sort of the area I was discussing.
8	COMMISSIONER SADHWANI: Um-hum.
9	MS. CLARK: I do have the Filipinotown COI I added
10	to a map I was working on more recently, and so not on
11	this one, but that's was that Commissioner oh, I
12	thought I heard I do have that. It's just not on this
13	map, I apologize.
14	COMMISSIONER SADHWANI: Towards like that Historic
15	Cultural North and Echo Park kind of area I'm trying
16	to think about like where the Philipino Workers Center is
17	and stuff. I'm assuming that's kind of where the
18	Filipinotown is Historic Filipinotown is.
19	MS. CLARK: I haven't seen that defined
20	COMMISSIONER SADHWANI: Okay.
21	MS. CLARK: geographically in Airtable. I will
22	do another look for that.
23	COMMISSIONER SADHWANI: No worries.
24	MS. CLARK: And I hadn't seen that like as its own
25	shape, yet.

	74
1	COMMISSIONER SADHWANI: Okay. Perfect.
2	MS. CLARK: Again, I will look one more time, just
3	to double-check, and if it is in there, then I will add
4	it to the map absolutely.
5	COMMISSIONER SADHWANI: Awesome. Thank you very
6	much.
7	ACTING CHAIR TURNER: Thank you. Commissioner
8	Sinay.
9	COMMISSIONER AKUTAGAWA: Can I respond to
10	Commissioner Sadhwani?
11	ACTING CHAIR TURNER: Yes.
12	COMMISSIONER AKUTAGAWA: So Commissioner Sadhwani,
13	I'm going to have to respectfully disagree with you about
14	what you said about combining those San Gabriel Valley
15	communities with the foothills. I grew up in that area
16	and it is very different from the foothill communities.
17	I understand what is being proposed. I guess before we
18	go there, I would prefer to see how we can keep more of
19	those I guess using some of the other terminology
20	like those on the Valley floor to be grouped together
21	versus grouped with the foothill communities. They are
22	very different than those who live in areas
23	particularly if you go south of Huntington Drive very
24	different. And so I would and then the further north
25	you go in towards the 210, I mean, just having grown up



1	there, I would never have seen myself in alignment with
2	any of those communities there.
3	COMMISSIONER SADHWANI: If I may, I would just say,
4	I don't disagree with you. I think those are very
5	different communities, but I'm basing it not on my
6	personal perspective but on COI testimony. So I think
7	that would be the only difference there.
8	COMMISSIONER AKUTAGAWA: I think we've also received
9	COI testimony also I mean, it's conflicting. I think
10	that that's the issue here, is that it's conflicting
11	testimony, because there's different things that we've
12	seen.
13	ACTING CHAIR TURNER: Thank you. And the hands
14	weren't lowered, so I'm not sure about the order, but
15	okay. Commissioner Vazquez?
16	COMMISSIONER VAZQUEZ: Yes. Just also wanted to
17	respond and clarify that at least my direction was in
18	thinking about creating a West San Gabriel Valley
19	visualization that excluded things to the west of East
20	L.A. that really how I was visualizing this is that I
21	wanted to keep Alhambra, San Gabriel, Rosemead, with the
22	San Gabriel Valley in some iteration and that, if
23	necessary in drawing this new visualization of the San
24	Gabriel Valley, West San Gabriel Valley, that if
25	necessary, we could include San Marino, San Gabriel,



1	Temple City, and the southern portion of Arcadia. But
2	that yeah, I don't necessarily think that that's
3	because Alhambra has a ton in common with particularly
4	at the higher income portions of Arcadia, et cetera. As
5	you get closer to those hills and the 210 as you go more
6	north, you get very quickly it becomes a much
7	wealthier set of community. San Marino, in particular
8	even, is a pretty high-income community as compared to, I
9	would say, places like Alhambra and as you go into
10	Monterrey Park, et cetera.
11	ACTING CHAIR TURNER: Thank you. Commissioner
12	Sinay?
13	COMMISSIONER SINAY: Just staying in that area and
14	building on what was and I don't know this area as
15	well, but my question was, Azusa's kind of been pulled
16	out of the foothills and I didn't know of that one could
17	serve, kind of that I thought we got some COI
18	testimony around Azusa. Or even it might have been
19	Commissioner Kennedy had said it. I can't remember what
20	we heard about Azusa, but it just felt like all of a
21	sudden, they were pulled out of that corridor, and I was
22	curious to see those of you who know that area better
23	what you're thinking.
24	ACTING CHAIR TURNER: Commissioner Vazquez and
25	Andersen?

1	COMMISSIONER VAZQUEZ: Yes. Very familiar with that
2	area. It's very different from the rest of the
3	surrounding foothill communities. High numbers of
4	immigrants and second and third generation Latinx
5	families. So Azusa, in particular, is pretty different
6	than Glendora, who is right next door. So they make
7	sense to be with more of the working-class immigrant
8	communities in the San Gabriel Valley, in my opinion.
9	ACTING CHAIR TURNER: And did you want to add,
10	Commissioner Andersen?
11	COMMISSIONER ANDERSEN: Yeah, I do, actually. It
12	was about Azusa. Yes, that's correct in terms of who
13	lives there. However, they're a gateway community into
14	the mountains, and they actually have we had COI
15	testimony and a presentation, actually, from and I
16	can't recall the group's name but they specialize in
17	getting immigrants into using the San Gabriel Valley.
18	And they specifically asked, if at all possible, can we
19	be with the foothills? Because they have programs, they
20	have camps that take people from the San Gabriel the
21	Valley floor up into the mountains all the time. So that
22	was my one item. I was hoping to say, can we possibly
23	pull Azusa and put it with the 210 corridor group? And I
24	just well, I had one other comment to talk about, but
25	I can wait.

ACTING CHAIR TURNER: It's actually your turn next,
 followed by Commissioner Taylor.

3	COMMISSIONER ANDERSEN: Okay. Then, my one other
4	comment was, I also agree Commissioner Sadhwani
5	mentioned I thought we were trying I don't know if
6	there's a possibility this is a Congressional
7	district, so more people but was there an Asian CVAP
8	in this area? And I recall quite a few COI testimony,
9	including Walnut, Diamond Bar, Rowland Heights, with the
10	Hacienda Heights, Industry that sort of area was even
11	possibly West Covina in terms of for expanding that area.
12	I thought that had a lot more of Asian sort of a
13	community of interest with a lot of testimony about that
14	area. So I was sort of surprised not to see that
15	included in any special opportunity district, at least.
16	I'd like to see that explored, please.
17	ACTING CHAIR TURNER: Thank you. Commissioner
18	Taylor?
19	COMMISSIONER TAYLOR: Thank you, Chair. I find
20	Commissioner Sadhwani's take on this very interesting.
21	She brings up one of the COIs that's very unifying in
22	recreation and where we work. I think this community
23	works all over the place. Montebello, Alhambra,
24	Pasadena, Altadena those communities tend to live,
25	work, and recreate throughout this region, so when we



www.escribers.net | 800-257-0885

78

1	look at it beyond just where they reside, there's a lot
2	of unifying communities of interest that they share. I
3	think Temple City and Montebello can be swing locations
4	that have multiple community of interest that ties to the
5	surrounding communities. I'm looking at the numbers of
6	it. North of the 210 is slightly overpopulated, so it'd
7	be ideal to take away. Over Glassell, Silver Lake we
8	need to, ideally, take a small amount of population away
9	from there. So I think some of Commissioner Sadhwani's
10	ideas can be entertained to get more optimal numbers.
11	Thank you.
12	ACTING CHAIR TURNER: Thank you, Commissioner
13	Taylor. With that, Jaime, do you have any other
14	clarifying questions for the commissioners?
15	MS. CLARK: No. Thank you. It's a lot to work
16	with, and again, we'll continue to work with your VRA
17	team to create visualizations for next time.
18	ACTING CHAIR TURNER: Beautiful. Commissioner
19	Taylor, you have more? Commissioner Sinay?
20	COMMISSIONER SINAY: Thank you. I wanted to look at
21	the Harbor Gateway visualization. And I know they're
22	very excited. We've got a lot of thank yous for that
23	one. But I was wondering if because Watts is not
24	included in this one, correct?
25	MS. CLARK: The southern part of Watts is included.



1COMMISSIONER SINAY: Okay. So I wanted to see if we2could, actually, make it all of Watts in here. Let me3step back. Do we have a reason why we couldn't?4MS. CLARK: I believe that that was having to do5with the potential VRA consideration area to the north.6COMMISSIONER SINAY: Okay. I was just asking7because do we and I know I think do we know8what the percentage is that we are trying to strive9because it feels like a lot of the districts the VRA10districts here, are packed for the the numbers are11really high for Latinos. And it feels like we could play12around a little bit more up on those and allow Watts to13be together with Compton, which has come up often in that14Harbor Gateway.15MR. LARSON: So I can share that one part that16Dr. Gall is currently looking at is the appropriate CVAP17percentage in various proposed visualizations here that18would sufficiently give effective voting opportunity, so19we can't, at this point, say what that percentage is in20any one place, but we are analyzing that right now.21THE COURT REPORTER: Excuse me, this is the court22me, LARSON: This is Dale Larson.		
3 step back. Do we have a reason why we couldn't? MS. CLARK: I believe that that was having to do 5 with the potential VRA consideration area to the north. COMMISSIONER SINAY: Okay. I was just asking because do we and I know I think do we know 8 what the percentage is that we are trying to strive 9 because it feels like a lot of the districts the VRA 10 districts here, are packed for the the numbers are 11 really high for Latinos. And it feels like we could play 12 around a little bit more up on those and allow Watts to 13 be together with Compton, which has come up often in that 14 Harbor Gateway. 15 MR. LARSON: So I can share that one part that 16 Dr. Gall is currently looking at is the appropriate CVAP 17 percentage in various proposed visualizations here that 18 would sufficiently give effective voting opportunity, so 19 we can't, at this point, say what that percentage is in 20 any one place, but we are analyzing that right now. 21 THE COURT REPORTER: Excuse me, this is the court 22 reporter. Who was just speaking?	1	COMMISSIONER SINAY: Okay. So I wanted to see if we
 MS. CLARK: I believe that that was having to do with the potential VRA consideration area to the north. COMMISSIONER SINAY: Okay. I was just asking because do we and I know I think do we know what the percentage is that we are trying to strive because it feels like a lot of the districts the VRA districts here, are packed for the the numbers are really high for Latinos. And it feels like we could play around a little bit more up on those and allow Watts to be together with Compton, which has come up often in that Harbor Gateway. MR. LARSON: So I can share that one part that Dr. Gall is currently looking at is the appropriate CVAP percentage in various proposed visualizations here that would sufficiently give effective voting opportunity, so we can't, at this point, say what that percentage is in any one place, but we are analyzing that right now. THE COURT REPORTER: Excuse me, this is the court reporter. Who was just speaking? 	2	could, actually, make it all of Watts in here. Let me
with the potential VRA consideration area to the north. COMMISSIONER SINAY: Okay. I was just asking because do we and I know I think do we know what the percentage is that we are trying to strive because it feels like a lot of the districts the VRA districts here, are packed for the the numbers are really high for Latinos. And it feels like we could play around a little bit more up on those and allow Watts to be together with Compton, which has come up often in that Harbor Gateway. MR. LARSON: So I can share that one part that Dr. Gall is currently looking at is the appropriate CVAP percentage in various proposed visualizations here that would sufficiently give effective voting opportunity, so we can't, at this point, say what that percentage is in any one place, but we are analyzing that right now. THE COURT REPORTER: Excuse me, this is the court reporter. Who was just speaking?	3	step back. Do we have a reason why we couldn't?
 COMMISSIONER SINAY: Okay. I was just asking because do we and I know I think do we know what the percentage is that we are trying to strive because it feels like a lot of the districts the VRA districts here, are packed for the the numbers are really high for Latinos. And it feels like we could play around a little bit more up on those and allow Watts to be together with Compton, which has come up often in that Harbor Gateway. MR. LARSON: So I can share that one part that Dr. Gall is currently looking at is the appropriate CVAP percentage in various proposed visualizations here that would sufficiently give effective voting opportunity, so we can't, at this point, say what that percentage is in any one place, but we are analyzing that right now. THE COURT REPORTER: Excuse me, this is the court reporter. Who was just speaking? 	4	MS. CLARK: I believe that that was having to do
7 because do we and I know I think do we know 8 what the percentage is that we are trying to strive 9 because it feels like a lot of the districts the VRA 10 districts here, are packed for the the numbers are 11 really high for Latinos. And it feels like we could play 12 around a little bit more up on those and allow Watts to 13 be together with Compton, which has come up often in that 14 Harbor Gateway. 15 MR. LARSON: So I can share that one part that 16 Dr. Gall is currently looking at is the appropriate CVAP 17 percentage in various proposed visualizations here that 18 would sufficiently give effective voting opportunity, so 19 we can't, at this point, say what that percentage is in 20 any one place, but we are analyzing that right now. 21 THE COURT REPORTER: Excuse me, this is the court 22 reporter. Who was just speaking?	5	with the potential VRA consideration area to the north.
8 what the percentage is that we are trying to strive 9 because it feels like a lot of the districts the VRA 10 districts here, are packed for the the numbers are 11 really high for Latinos. And it feels like we could play 12 around a little bit more up on those and allow Watts to 13 be together with Compton, which has come up often in that 14 Harbor Gateway. 15 MR. LARSON: So I can share that one part that 16 Dr. Gall is currently looking at is the appropriate CVAP 17 percentage in various proposed visualizations here that 18 would sufficiently give effective voting opportunity, so 19 we can't, at this point, say what that percentage is in 20 any one place, but we are analyzing that right now. 21 THE COURT REPORTER: Excuse me, this is the court 22 reporter. Who was just speaking?	6	COMMISSIONER SINAY: Okay. I was just asking
9 because it feels like a lot of the districts the VRA districts here, are packed for the the numbers are really high for Latinos. And it feels like we could play around a little bit more up on those and allow Watts to be together with Compton, which has come up often in that Harbor Gateway. MR. LARSON: So I can share that one part that Dr. Gall is currently looking at is the appropriate CVAP percentage in various proposed visualizations here that would sufficiently give effective voting opportunity, so we can't, at this point, say what that percentage is in any one place, but we are analyzing that right now. THE COURT REPORTER: Excuse me, this is the court reporter. Who was just speaking?	7	because do we and I know I think do we know
districts here, are packed for the the numbers are really high for Latinos. And it feels like we could play around a little bit more up on those and allow Watts to be together with Compton, which has come up often in that Harbor Gateway. MR. LARSON: So I can share that one part that Dr. Gall is currently looking at is the appropriate CVAP percentage in various proposed visualizations here that would sufficiently give effective voting opportunity, so we can't, at this point, say what that percentage is in any one place, but we are analyzing that right now. THE COURT REPORTER: Excuse me, this is the court reporter. Who was just speaking?	8	what the percentage is that we are trying to strive
11 really high for Latinos. And it feels like we could play 12 around a little bit more up on those and allow Watts to 13 be together with Compton, which has come up often in that 14 Harbor Gateway. 15 MR. LARSON: So I can share that one part that 16 Dr. Gall is currently looking at is the appropriate CVAP 17 percentage in various proposed visualizations here that 18 would sufficiently give effective voting opportunity, so 19 we can't, at this point, say what that percentage is in 20 any one place, but we are analyzing that right now. 21 THE COURT REPORTER: Excuse me, this is the court 22 reporter. Who was just speaking?	9	because it feels like a lot of the districts the VRA
around a little bit more up on those and allow Watts to be together with Compton, which has come up often in that Harbor Gateway. MR. LARSON: So I can share that one part that Dr. Gall is currently looking at is the appropriate CVAP percentage in various proposed visualizations here that would sufficiently give effective voting opportunity, so we can't, at this point, say what that percentage is in any one place, but we are analyzing that right now. THE COURT REPORTER: Excuse me, this is the court reporter. Who was just speaking?	10	districts here, are packed for the the numbers are
be together with Compton, which has come up often in that Harbor Gateway. MR. LARSON: So I can share that one part that Dr. Gall is currently looking at is the appropriate CVAP percentage in various proposed visualizations here that would sufficiently give effective voting opportunity, so we can't, at this point, say what that percentage is in any one place, but we are analyzing that right now. THE COURT REPORTER: Excuse me, this is the court reporter. Who was just speaking?	11	really high for Latinos. And it feels like we could play
Harbor Gateway. MR. LARSON: So I can share that one part that Dr. Gall is currently looking at is the appropriate CVAP percentage in various proposed visualizations here that would sufficiently give effective voting opportunity, so we can't, at this point, say what that percentage is in any one place, but we are analyzing that right now. THE COURT REPORTER: Excuse me, this is the court reporter. Who was just speaking?	12	around a little bit more up on those and allow Watts to
15 MR. LARSON: So I can share that one part that 16 Dr. Gall is currently looking at is the appropriate CVAP 17 percentage in various proposed visualizations here that 18 would sufficiently give effective voting opportunity, so 19 we can't, at this point, say what that percentage is in 20 any one place, but we are analyzing that right now. 21 THE COURT REPORTER: Excuse me, this is the court 22 reporter. Who was just speaking?	13	be together with Compton, which has come up often in that
16 Dr. Gall is currently looking at is the appropriate CVAP 17 percentage in various proposed visualizations here that 18 would sufficiently give effective voting opportunity, so 19 we can't, at this point, say what that percentage is in 20 any one place, but we are analyzing that right now. 21 THE COURT REPORTER: Excuse me, this is the court 22 reporter. Who was just speaking?	14	Harbor Gateway.
<pre>17 percentage in various proposed visualizations here that 18 would sufficiently give effective voting opportunity, so 19 we can't, at this point, say what that percentage is in 20 any one place, but we are analyzing that right now. 21 THE COURT REPORTER: Excuse me, this is the court 22 reporter. Who was just speaking?</pre>	15	MR. LARSON: So I can share that one part that
18 would sufficiently give effective voting opportunity, so 19 we can't, at this point, say what that percentage is in 20 any one place, but we are analyzing that right now. 21 THE COURT REPORTER: Excuse me, this is the court 22 reporter. Who was just speaking?	16	Dr. Gall is currently looking at is the appropriate CVAP
<pre>19 we can't, at this point, say what that percentage is in 20 any one place, but we are analyzing that right now. 21 THE COURT REPORTER: Excuse me, this is the court 22 reporter. Who was just speaking?</pre>	17	percentage in various proposed visualizations here that
20 any one place, but we are analyzing that right now. 21 THE COURT REPORTER: Excuse me, this is the court 22 reporter. Who was just speaking?	18	would sufficiently give effective voting opportunity, so
21 THE COURT REPORTER: Excuse me, this is the court 22 reporter. Who was just speaking?	19	we can't, at this point, say what that percentage is in
22 reporter. Who was just speaking?	20	any one place, but we are analyzing that right now.
	21	THE COURT REPORTER: Excuse me, this is the court
23 MR. LARSON: This is Dale Larson.	22	reporter. Who was just speaking?
	23	MR. LARSON: This is Dale Larson.
24 COMMISSIONER SINAY: Okay. Because it just to	24	COMMISSIONER SINAY: Okay. Because it just to
25 me, it just feels like we have it really packed, as	25	me, it just feels like we have it really packed, as




1	others have said, and that the Harbor Gateway has a
2	potential to be an right now it's an opportunity area
3	for Latinos, but it could also be another CVAP for
4	Latinos, as well as uniting the Watts and Compton, as
5	we've been asked, and kind of that 110, east of the 110.
6	So I'd like us to explore that as much as possible.
7	And then I wanted to go over to the Inglewood.
8	We've heard that Inglewood and the LAX the airport,
9	are really connected. And I know we took LAX is
10	actually in the coastal one, but I was wondering if there
11	was a way that if it could be connected with
12	Inglewood, as the community had asked.
13	MS. CLARK: I apologize. If which area could be
14	connected with Inglewood?
15	COMMISSIONER SINAY: LAX.
16	MS. CLARK: Oh, so here's something
17	COMMISSIONER SINAY: Yeah.
18	MS. CLARK: for you all.
19	COMMISSIONER SINAY: I knew that there was going to
20	be something there, so that's why
21	MS. CLARK: There's like a little stretch of
22	shoreline that could
23	COMMISSIONER SINAY: Yeah.
24	MS. CLARK: connect these sort of bay cities.
25	COMMISSIONER SINAY: Yep.



1	MS. CLARK: And then connect LAX itself to the east.
2	I didn't go out on a limb and present that to you on my
3	own, but can definitely take a look at that.
4	COMMISSIONER SINAY: So I've spent lots of hours
5	skating that that was pretty rollerblades skating
6	it and biking it. It's basically just the bike path and
7	Rottweiler I mean, not Rottweiler Beach. But I know
8	which beaches and stuff. They are very different even
9	though I mean people do people on the beach side is
10	considered South Bay and LAX is considered L.A. So it
11	wouldn't be completely off I just wanted I was just
12	thinking how that was one of the requests, so I would
13	leave it up to my commissioners if they think that looks
14	too funny. But it is it is kind of like a bridge,
15	right?
16	And then the other one was we did hear going to
17	Torrance, in the South Bay area. We did hear that
18	Gardena and Torrance have kind of an don't kind of
19	they do have an API community, and that API community
20	there is getting stronger. And there's a lot there's
21	also a strong Latino community. There's a very good
22	Peruvian restaurant there in Gardena. So if there's a
23	way so if there was a way to combine them, moving
24	Gardena into the South Bay, and then if we can go up to
25	the top part of that purple one.



1	Crossing the 405 is pushing it for a coastal
2	community in the West L.A. area. And I know you're going
3	to ask me, so where do you want to put them, but this is
4	where we've had I know that we completely I think
5	we skipped the whole Valley, didn't we? But this is kind
6	of that whole issue again where we have gone south of
7	Mulholland on the Valley and we were asked not to go
8	free-falling there and it is a true boundary for that
9	community. And Bel Air in Westwood are UCLA actually
10	straddles Bel Air and Westwood, so the northern, western
11	part of UCLA is up there in the and then Westwood is
12	the frontside. So it just feels like those communities
13	that are west of I mean, that are south of Mulholland
14	and east of the 405 kind of belong more with the I
15	don't know if the Burbank area but they don't
16	belong where they're at right now, which is a terrible
17	answer to you. Well, and
18	MS. CLARK: I'm
19	COMMISSIONER SINAY: Yes?
20	MS. CLARK: If I may?
21	COMMISSIONER SINAY: I'm not
22	MS. CLARK: Oh, I'm sorry. Go ahead.
23	COMMISSIONER SINAY: Well, I guess I said,
24	Mulholland and then north of Santa Monica where you had
25	it, because I was going to leave a triangle kind of, but



```
1 go ahead. I'm sorry.
```

2	MS. CLARK: Thank you so much for all of that. And
3	just kind of zooming out. If we move Gardena out of this
4	Harbor Gateway-based visualization, this is going to be
5	underpopulated. We would need to do a trade somewhere.
6	COMMISSIONER SINAY: Watts isn't enough, right? The
7	other half of Watts?
8	MS. CLARK: I do not believe so.
9	COMMISSIONER SINAY: Yeah.
10	MS. CLARK: I will explore that. And that could
11	also leave this underpopulated, especially as we're sort
12	of narrowing down to Congressional district-sized
13	deviations.
14	COMMISSIONER SINAY: Okay.
15	MS. CLARK: And then this would be overpopulated, so
16	it's kind of moving population up to the northern part
17	and not really pulling from anywhere to the south.
18	COMMISSIONER SINAY: Well, and that's where I would
19	say I was wondering if we could pull from the Gateway.
20	UNIDENTIFIED SPEAKER: Yes.
21	COMMISSIONER SINAY: I mean, I just feel like
22	there's a lot of overpopulated areas I mean, Latino
23	you know to the so just as we were pushing some
24	just kind of figuring out, is there honestly, is there
25	a fifth CVAP? I mean, a fifth VRA district in that one

escribers

www.escribers.net | 800-257-0885

84

1	or not? I don't know if we've got the numbers, but just
2	with the overpopulation I'm looking at.
3	MS. CLARK: We'll absolutely continue working with
4	your VRA team on that. And then I guess that kind of
5	brings us generally to San Fernando
6	COMMISSIONER SINAY: Yeah.
7	MS. CLARK: Valley area, which we haven't talked
8	about.
9	COMMISSIONER SINAY: Exactly. That's
10	MS. CLARK: And of course, this in mapping it is an
11	interesting area because it's somewhat more densely
12	populated area and it's near a lot of areas that are a
13	lot less densely populated. So making big changes in
14	this area would potentially cause geographically bigger
15	changes in other areas. And I Commissioner Sinay,
16	it's absolutely not like not trying to put you in the
17	hot seat. It's not a question directed towards you
18	specifically, but just if there's general feedback from
19	anybody about this visualization. Haven't heard a lot
20	about it, which sometimes means that people are happy
21	with it, so just sort of wondering with a lot I mean,
22	and honestly, a lot of the changes that have been
23	requested today would eventually, certainly, impact this
24	area.
25	COMMISSIONER SINAY: I turned off my mic on purpose

1	to step back and let my colleagues step in.
2	ACTING CHAIR TURNER: Thank you, Commissioner Sinay.
3	Commissioner Akutagawa, followed by Commissioner
4	Fernandez and Andersen?
5	COMMISSIONER AKUTAGAWA: Yeah. Let's see. Let me
6	start at the Harbor Gateway since Commissioner Sinay
7	brought that one up. I know you asked about maybe trying
8	to put all of Watts in. What about adding in all of
9	Lynwood, because I saw some COI testimony requesting
10	Lynwood to be put together with Compton, Willowbrook
11	that area. And just the thought there to bring it up to
12	the, perhaps the deviation that you would want, which may
13	then also then going in the same direction that she
14	was going, there was that COI testimony about a portion
15	of Gardena, not necessarily needing all of Gardena, but a
16	portion of Gardena to be perhaps pulled in with that
17	shoreline visualization potentially. But we'd have to
18	look at the COI testimony to see. They gave some very
19	specific boundaries for that. And I think it was kind of
20	like that southern boundary of Gardena there. So that's
21	another thought there.
22	Then moving up that shoreline towards the Malibu,
23	San Fernando Valley, and then Antelope Valley I think
24	that in that Malibu visualization, it includes Bel Air
25	which is a little odd because I think that also includes

ecribers

1	parts of the San Fernando Valley. Is that correct, if
2	I'm seeing it correctly?
3	MS. CLARK: Yep, that's correct.
4	COMMISSIONER AKUTAGAWA: Okay. So I just wanted to
5	clarify that. And so we've also received a lot of
6	continued COI testimony about the south of Mulholland
7	that that's the dividing line. I'm wondering as we
8	relook at Bakersfield and some of the ripple effects
9	maybe relooking at this Malibu, San Fernando Valley
10	portion may help I don't know, I'm just thinking out
11	loud right now that it may help to recenter this
12	district so that you could make that cutoff at
13	Mulholland, as was requested.
14	I also want to note that you did include Sherman
15	Oaks, but it's hard to see, but we've been receiving
16	continued testimony COI testimony that they call
17	themselves POSO I guess part of Sherman Oaks or
18	something like that is I think their name and they
19	wanted to be included as part of Sherman Oaks. So
20	keeping that in mind, is there a way that we can try to
21	honor that if that's possible with some of these other
22	changes, potentially, if you try to keep the Valley north
23	of Mulholland?
24	I also have another question going up, then, towards
25	the Antelope Valley, and there is the addition of Porter



1	Ranch and Granada Hills to the Antelope Valley
2	visualization there. Down in that yeah, that little
3	corner yes, right there. Again, I'm just wondering if
4	with some of the potential changes that we might be
5	relooking at for the Bakersfield area, if there's a way
6	to bring Porter Ranch and Granada Hills back into the San
7	Fernando Valley.
8	MS. CLARK: I think that the way that that
9	population change would go would be maybe moving further
10	into San Fernando Valley.
11	COMMISSIONER AKUTAGAWA: Okay.
12	MS. CLARK: And yeah, again, those were included for
13	population, and there had been COI testimony and also
14	commission direction to, if needed for population, have
15	these areas with Santa Clarita Valley. And that's why
16	those specific ones, and San Fernando Valley, are in
17	there.
18	COMMISSIONER AKUTAGAWA: Got it. Okay.
19	MS. CLARK: But can definitely look at all of this.
20	COMMISSIONER AKUTAGAWA: Okay. All right. Yeah, so
21	that calculus all there. All right. Can we go to the
22	Long Beach Harbor visualization? Just out of curiosity,
23	I did see some COI testimony indicating that Seal Beach,
24	Los Alamitos, Rossmoor and Cypress were fairly connected
25	together. If you needed to bring up that standard



deviation, would Seal Beach have enough population to bring it up closer to zero? MS. CLARK: I think it would we absolutely can look at that. Can absolutely look at that. Thank you. I think it could fit. COMMISSIONER AKUTAGAWA: Okay. I know that there's been mixed testimony on that. I think it was just to see whether or not that made sense. And then moving to the Gateway Cities so if South Whittier, East Whittier, La Mirada, Norwalk, Artesia, and Cerritos were removed, possibly even West Whittier as well, too. And you added I don't know I know we got mixed testimony on this too, but I was just thinking, if you added Vernon, Maywood and Bell to this visualization, given some of the other changes that you'll be making to the east of L.A. visualization. Would that work? MS. CLARK: I am not 100-percent sure. I have a hunch; we might be talking about removing more population from these sets of districts than we're talking about adding in. So I'm just sort of as an overall I'm		
 MS. CLARK: I think it would we absolutely can look at that. Can absolutely look at that. Thank you. I think it could fit. COMMISSIONER AKUTAGAWA: Okay. I know that there's been mixed testimony on that. I think it was just to see whether or not that made sense. And then moving to the Gateway Cities so if South Whittier, East Whittier, La Mirada, Norwalk, Artesia, and Cerritos were removed, possibly even West Whittier as well, too. And you added I don't know I know we got mixed testimony on this too, but I was just thinking, if you added Vernon, Maywood and Bell to this visualization, given some of the other changes that you'll be making to the east of L.A. visualization. Would that work? MS. CLARK: I am not 100-percent sure. I have a hunch; we might be talking about removing more population from these sets of districts than we're talking about 	1	deviation, would Seal Beach have enough population to
 look at that. Can absolutely look at that. Thank you. I think it could fit. COMMISSIONER AKUTAGAWA: Okay. I know that there's been mixed testimony on that. I think it was just to see whether or not that made sense. And then moving to the Gateway Cities so if South Whittier, East Whittier, La Mirada, Norwalk, Artesia, and Cerritos were removed, possibly even West Whittier as well, too. And you added I don't know I know we got mixed testimony on this too, but I was just thinking, if you added Vernon, Maywood and Bell to this visualization, given some of the other changes that you'll be making to the east of L.A. visualization. Would that work? MS. CLARK: I am not 100-percent sure. I have a hunch; we might be talking about removing more population from these sets of districts than we're talking about 	2	bring it up closer to zero?
 I think it could fit. COMMISSIONER AKUTAGAWA: Okay. I know that there's been mixed testimony on that. I think it was just to see whether or not that made sense. And then moving to the Gateway Cities so if South Whittier, East Whittier, La Mirada, Norwalk, Artesia, and Cerritos were removed, possibly even West Whittier as well, too. And you added I don't know I know we got mixed testimony on this too, but I was just thinking, if you added Vernon, Maywood and Bell to this visualization, given some of the other changes that you'll be making to the east of L.A. visualization. Would that work? MS. CLARK: I am not 100-percent sure. I have a hunch; we might be talking about removing more population from these sets of districts than we're talking about 	3	MS. CLARK: I think it would we absolutely can
6 COMMISSIONER AKUTAGAWA: Okay. I know that there's 7 been mixed testimony on that. I think it was just to see 8 whether or not that made sense. And then moving to the 9 Gateway Cities so if South Whittier, East Whittier, La 10 Mirada, Norwalk, Artesia, and Cerritos were removed, 11 possibly even West Whittier as well, too. And you 12 added I don't know I know we got mixed testimony on 13 this too, but I was just thinking, if you added Vernon, 14 Maywood and Bell to this visualization, given some of the 15 other changes that you'll be making to the east of L.A. 16 visualization. Would that work? 17 MS. CLARK: I am not 100-percent sure. I have a 18 hunch; we might be talking about removing more population 19 from these sets of districts than we're talking about	4	look at that. Can absolutely look at that. Thank you.
been mixed testimony on that. I think it was just to see whether or not that made sense. And then moving to the Gateway Cities so if South Whittier, East Whittier, La Mirada, Norwalk, Artesia, and Cerritos were removed, possibly even West Whittier as well, too. And you added I don't know I know we got mixed testimony on this too, but I was just thinking, if you added Vernon, Maywood and Bell to this visualization, given some of the other changes that you'll be making to the east of L.A. visualization. Would that work? MS. CLARK: I am not 100-percent sure. I have a hunch; we might be talking about removing more population from these sets of districts than we're talking about	5	I think it could fit.
8 whether or not that made sense. And then moving to the 9 Gateway Cities so if South Whittier, East Whittier, La 10 Mirada, Norwalk, Artesia, and Cerritos were removed, 11 possibly even West Whittier as well, too. And you 12 added I don't know I know we got mixed testimony on 13 this too, but I was just thinking, if you added Vernon, 14 Maywood and Bell to this visualization, given some of the 15 other changes that you'll be making to the east of L.A. 16 visualization. Would that work? 17 MS. CLARK: I am not 100-percent sure. I have a 18 hunch; we might be talking about removing more population 19 from these sets of districts than we're talking about	6	COMMISSIONER AKUTAGAWA: Okay. I know that there's
9 Gateway Cities so if South Whittier, East Whittier, La 10 Mirada, Norwalk, Artesia, and Cerritos were removed, 11 possibly even West Whittier as well, too. And you 12 added I don't know I know we got mixed testimony on 13 this too, but I was just thinking, if you added Vernon, 14 Maywood and Bell to this visualization, given some of the 15 other changes that you'll be making to the east of L.A. 16 visualization. Would that work? 17 MS. CLARK: I am not 100-percent sure. I have a 18 hunch; we might be talking about removing more population 19 from these sets of districts than we're talking about	7	been mixed testimony on that. I think it was just to see
10 Mirada, Norwalk, Artesia, and Cerritos were removed, 11 possibly even West Whittier as well, too. And you 12 added I don't know I know we got mixed testimony on 13 this too, but I was just thinking, if you added Vernon, 14 Maywood and Bell to this visualization, given some of the 15 other changes that you'll be making to the east of L.A. 16 visualization. Would that work? 17 MS. CLARK: I am not 100-percent sure. I have a 18 hunch; we might be talking about removing more population 19 from these sets of districts than we're talking about	8	whether or not that made sense. And then moving to the
11 possibly even West Whittier as well, too. And you 12 added I don't know I know we got mixed testimony on 13 this too, but I was just thinking, if you added Vernon, 14 Maywood and Bell to this visualization, given some of the 15 other changes that you'll be making to the east of L.A. 16 visualization. Would that work? 17 MS. CLARK: I am not 100-percent sure. I have a 18 hunch; we might be talking about removing more population 19 from these sets of districts than we're talking about	9	Gateway Cities so if South Whittier, East Whittier, La
12 added I don't know I know we got mixed testimony on 13 this too, but I was just thinking, if you added Vernon, 14 Maywood and Bell to this visualization, given some of the 15 other changes that you'll be making to the east of L.A. 16 visualization. Would that work? 17 MS. CLARK: I am not 100-percent sure. I have a 18 hunch; we might be talking about removing more population 19 from these sets of districts than we're talking about	10	Mirada, Norwalk, Artesia, and Cerritos were removed,
13 this too, but I was just thinking, if you added Vernon, 14 Maywood and Bell to this visualization, given some of the 15 other changes that you'll be making to the east of L.A. 16 visualization. Would that work? 17 MS. CLARK: I am not 100-percent sure. I have a 18 hunch; we might be talking about removing more population 19 from these sets of districts than we're talking about	11	possibly even West Whittier as well, too. And you
14 Maywood and Bell to this visualization, given some of the 15 other changes that you'll be making to the east of L.A. 16 visualization. Would that work? 17 MS. CLARK: I am not 100-percent sure. I have a 18 hunch; we might be talking about removing more population 19 from these sets of districts than we're talking about	12	added I don't know I know we got mixed testimony on
<pre>15 other changes that you'll be making to the east of L.A. 16 visualization. Would that work? 17 MS. CLARK: I am not 100-percent sure. I have a 18 hunch; we might be talking about removing more population 19 from these sets of districts than we're talking about</pre>	13	this too, but I was just thinking, if you added Vernon,
<pre>16 visualization. Would that work? 17 MS. CLARK: I am not 100-percent sure. I have a 18 hunch; we might be talking about removing more population 19 from these sets of districts than we're talking about</pre>	14	Maywood and Bell to this visualization, given some of the
MS. CLARK: I am not 100-percent sure. I have a hunch; we might be talking about removing more population from these sets of districts than we're talking about	15	other changes that you'll be making to the east of L.A.
18 hunch; we might be talking about removing more population 19 from these sets of districts than we're talking about	16	visualization. Would that work?
19 from these sets of districts than we're talking about	17	MS. CLARK: I am not 100-percent sure. I have a
	18	hunch; we might be talking about removing more population
20 adding in. So I'm just sort of as an overall I'm	19	from these sets of districts than we're talking about
	20	adding in. So I'm just sort of as an overall I'm
21 not 100-percent sure.	21	not 100-percent sure.
22 COMMISSIONER AKUTAGAWA: Okay. Okay.	22	COMMISSIONER AKUTAGAWA: Okay. Okay.
23 MS. CLARK: And by removing these areas, could you	23	MS. CLARK: And by removing these areas, could you
24 clarify what you mean?	24	clarify what you mean?
25 COMMISSIONER AKUTAGAWA: Putting them together with	25	COMMISSIONER AKUTAGAWA: Putting them together with

	90
1	the with potentially the San Gabriel Valley.
2	MS. CLARK: Okay. I understand. Thank you.
3	COMMISSIONER AKUTAGAWA: Does that yeah.
4	MS. CLARK: Yeah. I understand.
5	COMMISSIONER AKUTAGAWA: I mean so if you needed
6	more population, possibly Commerce and Montebello would
7	make sense with this grouping. They've also indicated
8	some affinities as well, too, so. Okay.
9	Last comment: This is about the 210 corridor one.
10	It's a little interesting on this one because you have
11	Wrightwood in there. I guess it's all part of the
12	mountain/forest areas, but Wrightwood is a ski area, and
13	then together with some of the more hotter foothill
14	areas, too. I think I'm just asking about this, and then
15	if it makes more sense to there's not really a good
16	place, but I
17	MS. CLARK: Okay.
18	COMMISSIONER AKUTAGAWA: was just
19	MS. CLARK: Yeah. If I may, my understanding is
20	that there's different testimony about Wrightwood if
21	it goes more with that forest area, if it goes with
22	Victor Valley, and this is it's not super-densely,
23	high-population area. I think it could potentially go
24	with either. It's just here in this visualization.
25	COMMISSIONER AKUTAGAWA: Okay.



1	MS. CLARK: And I think yeah. And also something
2	that the Commission could certainly explore during live
3	line drawing and considering other changes that are being
4	proposed.
5	COMMISSIONER AKUTAGAWA: Okay. Thank you.
6	COMMISSIONER TAYLOR: Excuse me, Chair. Can I
7	directly address that?
8	ACTING CHAIR TURNER: Yes, please.
9	COMMISSIONER TAYLOR: So I think if you look at
10	like Wrightwood some of those areas are affected by
11	L.A. County Emergency Services, so that could be a tie-in
12	to those areas that who services those communities,
13	where do they draw their services from? Yeah, so
14	that's it just where are they drawing their services
15	from would best serve those community members?
16	ACTING CHAIR TURNER: Thank you. And Commissioner
17	Sinay and Akutagawa, if you'd lower your hands?
18	Commissioner Fernandez and Andersen following.
19	COMMISSIONER FERNANDEZ: Thank you, Chair. Very
20	quickly you might have already said this on page
21	42, which is the San Fernando Valley one, it is a high
22	Latino, so I'm wondering, is it not a VRA because of
23	crossover voting? Just wanted to confirm whether or not
24	that was the case.
25	COMMISSIONER SADHWANI: I don't think David Becker

escribers

	92
1	is with us, but if I recall, he had said, no, it wasn't.
2	ACTING CHAIR TURNER: We have Sal with us.
3	COMMISSIONER FERNANDEZ: Dale
4	ACTING CHAIR TURNER: Dale with us.
5	COMMISSIONER FERNANDEZ: is with us.
6	MR. LARSON: Sorry. I'm just checking our notes.
7	Hang on one second.
8	COMMISSIONER FERNANDEZ: He has a mask on today, so
9	kind of looked like Sal.
10	MR. LARSON: What is the existing Congressional
11	district there number?
12	MS. CLARK: 29th.
13	MR. LARSON: Yeah, so our initial analysis here is
14	that there's still an outstanding question as to the
15	third Gingles pre-condition. So first two are likely
16	met, but third is likely not met at this point.
17	COMMISSIONER FERNANDEZ: Thank you.
18	ACTING CHAIR TURNER: Commissioner Fernandez, you
19	good? Commissioner Andersen, followed by Commissioner
20	Sadhwani.
21	COMMISSIONER ANDERSEN: Thank you, Chair. Yeah, I'd
22	like to just echo the sentiments of all the people who
23	were calling in about the San Fernando Valley. And I
24	understand we did go into if our population shifted
25	down, with some of the changes, though, I believe, we



1 will be shifting back again, because if we take Echo Park 2 out of -- what's that -- Glen Burr, then we need more 3 people. And I'm thinking the Bel Air or Beverly Hills --4 that area could certainly go with say Hollywood and a few 5 things like that. I'd like to see us look at that -- to relook at that 6 7 again, but also the whole idea of Malibu and how we deal 8 with the line between Los Angeles County and Ventura 9 County, I think we also need to look at as we're shifting 10 population since -- remember this is all being driven by 11 getting our VRA districts. So if we need to shift over 12 that way, I think we should please keep that in mind. 13 Thank you. 14 MS. CLARK: Yeah. Thank you. And this certainly is 15 an area that the Commission has seemed to have a lot of 16 flexibility with in terms of sort of orientation. 17 ACTING CHAIR TURNER: Thank you. MS. CLARK: And I absolutely will keep that in mind. 18 19 ACTING CHAIR TURNER: Commissioner Sadhwani, please? 20 COMMISSIONER SADHWANI: Thank you. I want to go 21 back southward toward the 405 corridor, Central L.A. and 22 Harbor Gateway. I think we're missing some of that key 23 testimony that we've received from black communities of 24 interest in this area, and we're slicing and dicing and 25 cutting them up. Just let me say, we've had some



competing testimony between Harbor Gateway, as well as
 keeping Compton, Watts, Inglewood, Hawthorne, Gardena,
 and other areas together.

4 I think that there's a strong case for that Harbor 5 Gateway that we've heard, but going back to that east of L.A. piece, I think as we are reconsidering that as that 6 7 initial anchor in Los Angeles, if we were to remove some of these -- some of these neighborhood councils --8 9 Zapata-King, South-Central, Empowerment Congress, et 10 cetera, I think that those could be built in with 11 Inglewood, Lennox, Hawthorne, Lawndale, and even parts of 12 Torrance. I think we've had competing testimony for 13 Torrance. Some have said, keep it whole; some have said, 14 keep portions of it whole; separate it from the coastal 15 parts of Torrance because of a, I believe, a Pacific 16 Islander and AAPI communities that might also be there. 17 And I'm thinking if we can reorient here and just be a 18 little bit more mindful of some of those black COIs 19 testimony that we've received. In particular, I think 20 one of the issues might be Culver City. So we currently 21 have Culver City as a part of this 405 corridor piece. 22 I'm wondering if we started swapping parts of Torrance 23 for Culver City and then pulling into Zapata-King -- is 24 Empowerment Congress in that yellow in the Central L.A., 25 or is that -- I can't really tell which --



1	MS. CLARK: Yes, yeah. Again, it's one of the areas
2	that we worked with the
3	COMMISSIONER SADHWANI: Yep.
4	MS. CLARK: VRA Council on.
5	COMMISSIONER SADHWANI: And I'm wondering if like
6	from what is this? The 10 Freeway? That's south of
7	the 10 Freeway. If we start pulling from some of those
8	components there. I know West Adams was also a part of
9	some of that COI testimony that we've received. Just to
10	maintain some of the communities of interest testimony
11	that we've received from the African American Community.
12	I'm going to take a look at what those options are, and
13	I'm thinking that a part of it is that swap between
14	Culver City and parts of Torrance in order to maintain
15	some of these other areas. I don't know if that was
16	entirely clear, but I hope so.
17	ACTING CHAIR TURNER: Jaime?
18	MS. CLARK: I understand. Thank you.
19	COMMISSIONER SADHWANI: Perfect. Thank you.
20	ACTING CHAIR TURNER: Commissioner Sinay, and
21	Akutagawa?
22	COMMISSIONER SINAY: I'm glad Jaime understood.
23	Commissioner Sadhwani, so are you looking at kind of
24	going east at the top of that Gateway going east?
25	COMMISSIONER SADHWANI: At the top of Gateway?



	96
1	COMMISSIONER SINAY: The blue. You were talking
2	about swapping Culver City, and so I was just trying to
3	figure out, are you still
4	COMMISSIONER SADHWANI: Yeah. Oh, go ahead. Sorry.
5	COMMISSIONER SINAY: No, I was trying to understand
6	if you were trying to keep Inglewood, Lynwood, Watson
7	Watts, sorry, and Compton together, or
8	COMMISSIONER SADHWANI: I think, let's take a look
9	at what our options are. Right?
10	COMMISSIONER SINAY: Okay.
11	COMMISSIONER SADHWANI: So we've heard really
12	strongly from the Gateway folks with the San Pedro ports
13	that they see themselves as connecting northward. I hear
14	that. What that does, though, is cut up some of the
15	black COIs that we've also received. And so I think what
16	I'm trying to play around with here is, like, some of
17	that COI testimony has suggested keeping Gardena there
18	with Hawthorne. And again, here I might need if staff
19	can go back and take a closer look at some of that
20	testimony would it make sense for Harbor Gateway to
21	if we took Gardena out, would it make sense for Harbor
22	Gateway to move further north into that Zapata-King area?
23	COMMISSIONER SINAY: Okay.
24	COMMISSIONER SADHWANI: Including parts of Watts as
25	well? Would that be enough population for us? Because



1	that would also help us keep together Gardena, Hawthorne,
2	Lawndale, Inglewood, and I think even moving down into
3	Torrance, if we swapped Torrance and Culver City. I
4	think I don't know I don't have all the populations
5	in front of me I think if we swapped Culver City and
6	connected that with, like, the Marina del Rey sort of
7	areas isn't that what they were asking for when they
8	called in yesterday that they wanted to be with
9	westside communities? That would potentially alleviate
10	some of the Beverly Hills, Westwood areas that are
11	currently a part of that coastal district.
12	MS. CLARK: Could I ask a clarifying this
13	actually made me realize I do have a clarifying
14	question for you.
15	COMMISSIONER SADHWANI: I probably have some
16	clarifying questions, too, but yes. Go ahead.
17	MS. CLARK: So then if you're removing these areas
18	from the visualization called Central L.A
19	COMMISSIONER SADHWANI: Yeah.
20	MS. CLARK: are you sort of looking at like this
21	as one of the potential VRAs?
22	COMMISSIONER SADHWANI: Yes.
23	MS. CLARK: That's like the population trade there.
24	COMMISSIONER SADHWANI: Exactly. So if you recall,
25	the first comment I made was about having an anchor on



1	East L.A., and having it go up into Echo Park, Glassell
2	Park, possibly Capetown, et cetera. So that would be
3	that tradeoff.
4	MS. CLARK: Okay. Thanks.
5	COMMISSIONER SINAY: Okay. Now yes, I still have
6	a comment. Thank you, Chair. So I wanted to go back to
7	the Valley, and I was looking
8	MS. CLARK: I'm sorry; which valley, please?
9	COMMISSIONER SINAY: I'm about to tell you. The
10	Malibu/San Fernando Valley visualization. The original
11	Valley Girls. Page 43. And I know that what I'm about
12	to say contradicts what was told yesterday, but we were
13	approaching it from pink to yeah, we were approaching
14	it from the central I mean the, yeah, the central
15	coast and we did receive testimony, and thinking
16	through the fires that Malibu sorry that Malibu,
17	Westlake, Agoura Hills, Calabasas, and Topanga, and one
18	of those is not in but anyway, they do work closely
19	with fires and they're part of the Council of Government,
20	and I know that yesterday there was a conversation of
21	moving Calabasas out of you know. But I just
22	wantedjust to remind us that we had heard that a few
23	times just that those that area works closely together
24	for fires and I was so.
25	MS. CLARK: Can I ask a follow-up question, please?



1 COMMISSIONER SINAY: Yes. 2 MS. CLARK: For that, would you rather have -- would you rather have these areas all with this sort of like 3 4 Ventura County-based area and potentially -- haven't 5 looked at the numbers exactly, but I have a hunch -- it would maybe split the Piru to Oxnard COI? 6 7 COMMISSIONER SINAY: No. MS. CLARK: So leave it here --8 9 COMMISSIONER SINAY: Yeah. 10 MS. CLARK: -- as opposed to --11 COMMISSIONER SINAY: Yeah. 12 MS. CLARK: Okay. Thank you. 13 COMMISSIONER SINAY: And then my other question was, 14 if we needed -- if we were moving in Westlake and Agoura 15 Hills into the -- what I have is green -- okay, you have 16 it as green, too -- that Bell Canyon could go to the 17 pink. I didn't know if that was a fair trade or not. 18 MS. CLARK: So as is, Calabasas can go with the 19 Ventura County-based visualization; no problem. And then 20 Bell Canyon we can also move if you wish. 21 COMMISSIONER SINAY: Well, I couldn't remember why 22 we wanted to move Calabasas the other way, and I guess 23 when I was studying the maps last night I was like, wait, 24 I heard that we moved Calabasas, and I know that there 25 was an explanation, but I just had -- I had circled it

99



1	because I kept thinking of the Council on Governments and
2	the fire testimony we got. So maybe someone could remind
3	me why we're moving Calabasas.
4	ACTING CHAIR TURNER: Commissioner Sinay, just to
5	note that Calabasas should be in the west when I think it
6	was Woodland had called in last night, but I
7	COMMISSIONER AKUTAGAWA: Did
8	ACTING CHAIR TURNER: don't have a reason.
9	COMMISSIONER AKUTAGAWA: I thought that there I
10	also saw COI testimony that asked that Calabasas, Agoura
11	Hills, and Westlake Village, they share similar, I think,
12	Council of Government work together and
13	COMMISSIONER SINAY: The Council of Government
14	includes Malibu, because we got that last week when they
15	were looking at the maps, and so I was just
16	ACTING CHAIR TURNER: As well as keeping Calabasas
17	with unincorporated Calabasas?
18	COMMISSIONER SINAY: I was just trying to figure
19	out so I could understand okay, if we were moving
20	Calabasas because there's Westlake Village and Agoura
21	Hills, and Calabasas, but then that separates the any
22	reason we have Malibu there, I guess is what I'm saying.
23	That the reason Malibu was there was to work with those
24	communities, but those communities are going to be in
25	another Congressional district. So Malibu doesn't make



1	sense there. And it might just be that I'm putting it
2	out there in case we still need to play around with it.
3	ACTING CHAIR TURNER: And I'm not I don't recall
4	what staff we have on I lost my sticky telling me for
5	this time of day but if staff can pull up testimony
6	specific to Malibu to see if we have anyone that's sent
7	in public comment about Malibu.
8	COMMISSIONER SINAY: We have a lot from Simi Valley
9	saying no to Malibu.
10	ACTING CHAIR TURNER: Outside of if we can
11	exclude that we've got that outside of the Simi
12	Valley comments. It will be Jose. Thank you. While
13	we're waiting, did you want to move to something
14	different? Okay, Commissioner Akutagawa?
15	COMMISSIONER AKUTAGAWA: Yeah, I just real quick,
16	Jaime, I just realized that I wanted to perhaps ask you
17	to look at one other thing around the Antelope Valley. I
18	forgot to mention this when I spoke last. In the
19	Assembly District, I believe we moved up and included
20	California City, Mohave, and Rosamond in the Assembly.
21	So again, I know that you're going to be relooking at
22	that Bakersfield area. I just wanted to ask the what
23	if you were to move up and include that portion similar
24	to what is in the current Assembly District
25	Visualization what would be the ripple effects from



1	there. Instead of going south into the San Fernando
2	Valley, which we heard conflicting testimony as to
3	whether or not some people wanted to go south versus
4	going north, and so I wanted to ask about that since we
5	do have an Assembly District that we did look at that
6	visualization, and that might also serve as a basis. So
7	that's what
8	MS. CLARK: Yeah, this
9	COMMISSIONER SINAY: Oh, go ahead.
10	MS. CLARK: I'm sorry.
11	COMMISSIONER SINAY: Go ahead.
12	MS. CLARK: Just to clarify, I think that the
13	population ripple would be taking some of Antelope Valley
14	and putting that more in like a Kern County-based area,
15	so then this purple visualization would be
16	underpopulated, and that's why we would have to dip
17	further. So it would be the area to the north, sort of
18	driving that change further south.
19	COMMISSIONER AKUTAGAWA: Got it. Okay. Thank you.
20	I guess we'll wait to see the next set of visualizations.
21	MS. CLARK: We'll try not to do that.
22	COMMISSIONER AKUTAGAWA: One last thing and I
23	know I'm going to
24	ACTING CHAIR TURNER: Before you move Jose, you
25	want to respond?

www.escribers.net | 800-257-0885

there is COI available that would that are asking to support visualizations that would keep Santa Monica and Malibu in the same district, as they have long history together, sharing geography and demographic similarities. They also share school districts, as well as industry. The cities of Beverly Hills, Culver City, Malibu, Santa Monica, and West Hollywood, which is also different COIs,		
3 support visualizations that would keep Santa Monica and 4 Malibu in the same district, as they have long history 5 together, sharing geography and demographic similarities. 6 They also share school districts, as well as industry. 7 The cities of Beverly Hills, Culver City, Malibu, Santa 8 Monica, and West Hollywood, which is also different COIs,	1	MR. CHAVEZ: Hi, Chair. Hi, Commissioners. Yes, so
 Malibu in the same district, as they have long history together, sharing geography and demographic similarities. They also share school districts, as well as industry. The cities of Beverly Hills, Culver City, Malibu, Santa Monica, and West Hollywood, which is also different COIs, 	2	there is COI available that would that are asking to
5 together, sharing geography and demographic similarities. 6 They also share school districts, as well as industry. 7 The cities of Beverly Hills, Culver City, Malibu, Santa 8 Monica, and West Hollywood, which is also different COIs,	3	support visualizations that would keep Santa Monica and
6 They also share school districts, as well as industry. 7 The cities of Beverly Hills, Culver City, Malibu, Santa 8 Monica, and West Hollywood, which is also different COIs,	4	Malibu in the same district, as they have long history
7 The cities of Beverly Hills, Culver City, Malibu, Santa 8 Monica, and West Hollywood, which is also different COIs,	5	together, sharing geography and demographic similarities.
8 Monica, and West Hollywood, which is also different COIs,	6	They also share school districts, as well as industry.
	7	The cities of Beverly Hills, Culver City, Malibu, Santa
9 combined with the West Los Angeles areas (indiscernible)	8	Monica, and West Hollywood, which is also different COIs,
s conterned with the west has imperes dread, (indiscerning);	9	combined with the West Los Angeles areas, (indiscernible)
10 overlay would create a Congressional area representing	10	overlay would create a Congressional area representing
11 the homes of many that rely and work in the entertainment	11	the homes of many that rely and work in the entertainment
12 industry, and community that is large LGBT+ LGBTQ+	12	industry, and community that is large LGBT+ LGBTQ+
13 community.	13	community.
14 ACTING CHAIR TURNER: Thank you, Jose.	14	ACTING CHAIR TURNER: Thank you, Jose.
15 MR. CHAVEZ: Um-hum.	15	MR. CHAVEZ: Um-hum.
16 ACTING CHAIR TURNER: I'm sorry. Go ahead,	16	ACTING CHAIR TURNER: I'm sorry. Go ahead,
17 Commissioner Akutagawa.	17	Commissioner Akutagawa.
18 COMMISSIONER AKUTAGAWA: Okay. I'm going to	18	COMMISSIONER AKUTAGAWA: Okay. I'm going to
19 contradict myself from what I just asked earlier, Jaime,	19	contradict myself from what I just asked earlier, Jaime,
20 and I don't know if this is going to be more to be	20	and I don't know if this is going to be more to be
21 directed to John on the Long Beach Harbor, I'd	21	directed to John on the Long Beach Harbor, I'd
22 actually like to do something different. Instead of	22	actually like to do something different. Instead of
23 adding Seal Beach, I'd like to actually remove Rossmoor,	23	adding Seal Beach, I'd like to actually remove Rossmoor,
24 Los Alamitos, and Cypress, and then to see kind of along	24	Los Alamitos, and Cypress, and then to see kind of along
25 the lines of the other like the L.A. Harbor Gateway	25	the lines of the other like the L.A. Harbor Gateway



1 District that flows north. If we were remove from the 2 current visualization the Long Beach Harbor one, remove 3 Rossmoor, Los Alamitos, and Cypress, and then add Paramount, South Gate, Bell Gardens, Bell, Cudahy, and 4 5 Maywood, depending on how far north you can go to achieve the population that you need. So it would be a longer 6 7 district kind of adjacent to or just right next to the Harbor Gateway visualization. 8

9 As I was listening to what Commissioner Sinay was 10 talking about, perhaps that might be also a way to keep 11 some communities of interest together, too. And then 12 also move communities from Orange County as we've gotten 13 conflicting testimony, move some of those communities 14 back into Orange County, or into an Orange County 15 potential district. Thank you.

16 CHAIR TURNER: Thank you, Commissioner. Okay, 17 Commissioners. Seeing no other comments, we are about 18 two minutes away from lunch, I think. 15 minutes away? 19 Cool. Well, then we're going to go ahead and get Oh. started with our visualizations for Southern California 20 21 from John. And John, please take it away. 22 Sure. Just give me a moment to share MR. O'NEILL: 23 my screen.

24 CHAIR TURNER: Commissioner Akutagawa.

25 MR. O'NEILL: Okay. We're going to start up in San

www.escribers.net | 800-257-0885

cribers

	105
1	Bernadino, work our way south through Riverside over to
2	Orange County, and then down into San Diego. There's
3	going to be three jumps in the slide numbers, but other
4	than that, we'll mostly be able to go sequentially.
5	So we're going to start off on page 70, I believe.
6	So this would be this Beaumont/Victor Valley district
7	here in blue. There was a commissioner request
8	THE COURT REPORTER: Excuse me.
9	MR. O'NEILL: Oh, go for it.
10	THE COURT REPORTER: This is the court reporter. Is
11	this John O'Neill speaking?
12	MR. O'NEILL: Yeah. Let me turn on my video.
13	Sorry. Or did you have another request, or is that good?
14	THE COURT REPORTER: Nope. That's sufficient.
15	Thank you.
16	MR. O'NEILL: All right. Sorry about that, and
17	thanks for catching that. So starting off with this
18	first district with a previous visualization in this
19	area, we had received a commissioner request to keep the
20	Victor Valley whole. We'd also received community of
21	interest testimony about that, and this district does
22	that.
23	We had also received from out of community of
24	interest testimony from folks in the San Bernadino
25	community not to be breaking this boundary going north or

1 west, and this district also reflects that request as 2 well. Moving to the south, this is going to be our first 3 4 This is on page 56. This is the district titled jump. 5 SECA for Southeastern California. This is similar in the northern -- in the San Bernadino portion to versions of a 6 7 district like this that you've seen -- a visualization like this that you've seen before here in Coachella 8 9 Valley. 10 I'll note that there had been some differing -- we 11 had received a lot of community interest testimony 12 requesting Imperial County be kept with southeastern Coachella Valley, but there was some disagreement about 13 14 the exact order. This particular configuration does not 15 include Indio and Indio Hills. The version you saw 16 yesterday did include Indio/Indio Hills for the Assembly, 17 and with the Senate, it just includes Indio but not Indio 18 Hills. So that's one where if the commissioners have a 19 preference, that would be good to know. 20 And this also reflects community of interest 21 testimony requesting that Chula Vista, South San Diego, 22 and Imperial County be kept together. Moving to the next 23 page, which is page 57, is district titled for Pomona, 24 Ontario, and Fontana. It's here in yellow, signifying 25 that this -- a strong yellow signifying that this is one



1 of those areas of potential VRA considerations.

2	Continuing to the next page, 58, is a district
3	titled RIASB: Rialto, San Bernadino. One thing I'll
4	just note here is that this configuration does include
5	Highland wholly with San Bernadino, which had been a
6	request, a commissioner request.
7	Moving to the south and moving to the next page,
8	page 59, there's a visualization here titled Riverside,
9	Moreno Valley, Perris, RIVMORPER. There was a
10	commissioner question, I believe, during the
11	presentations last week about some of the public
12	testimony we've received about keeping Riverside City,
13	Moreno Valley, and Perris whole and together, and so this
14	is one visualization which does do that. And again, this
15	and the preceding district are both shaded in a strong
16	yellow signifying that these are areas where there's
17	potential VRA considerations.
18	And this is our last jump. Moving to page 69, we're
19	going to be looking at a district which is in green.
20	It's called MORCOA, Morongo Basin/Coachella Valley. And
21	again, that's on page 69. And so one thing I'll just
22	note with this district is that, for population reasons,
23	it does reach farther south and west than some of the
24	other configurations of a district like this that we've

25 seen.

Moving to the preceding page, page 68, we have a district titled Southwest Riverside. And so I'll just note that we've, of course, have received requests from commissioners to not cross this boundary into Orange between Orange and Riverside.

In this particular configuration, it does, but based 6 7 on the guidance I received yesterday to take a look at including Chino Hills with this Riverside portion, that 8 9 might actually be a swap that would be able to eliminate 10 that overlap right here in a pretty straightforward way. 11 Moving to the preceding page, page 67, there's a 12 district for Orange County/South Inland. Commissioner 13 direction on a prior visualization in this area was to 14 remove portions of Santa Ana and include cities to the 15 south, specifically Laguna Woods, Aliso Viejo, Laguna 16 Hills, Ladera Ranch, Coto de Caza, most of which were 17 included in this configuration. And this also satisfies 18 some community of interest testimony that we received 19 asking to keep Irvine and Tustin whole.

20 Moving again to the preceding page, so page 66. 21 This district in blue is titled OCSBLA. This reflects a 22 commissioner request based on a previous visualization to 23 be splitting Anaheim between Anaheim Valley and Anaheim 24 Hills, including Anaheim Hills with regions like Yorba 25 Linda Placentia.

108

www.escribers.net | 800-257-0885

cnber

1 Moving to the preceding page again, page 65, this 2 district is -- or this visualization is titled SANANAANA, Santa Ana Anaheim. And again, this also reflects some 3 4 commissioner input that we received based -- I received based on the previous set of visualizations two weeks 5 ago. So commissioners expressed concern about the number 6 7 of times that Santa Ana had been split. So I reduced that to two in these Congressional-sized visualizations. 8 9 Moving again to the preceding page, this district -page 64. This district is title North OC Coast. 10 There 11 was a commissioner request to modify a prior North OC 12 Coast visualization to extend further south to include 13 communities like Costa Mesa and Newport Beach and to 14 exclude communities which were farther inland and north 15 like Buena Park. And this also satisfies a commissioner 16 request based on a previous set of visualizations to keep Garden Grove whole. 17 18 Moving again to the preceding page, this is page 63, 19 South OC/North San Diego. This is a district which is 20 similar to what we saw yesterday in terms of 21 incorporating some of the southern Orange County 22 communities and the northern San Diego communities, but 23 this also incorporates commissioner guidance and request 24 to include more of these San Diego coastal communities, 25 so Carlsbad, Encinitas, Solana Beach, and Delmar.



1	
1	Moving to the preceding page again. This page 62.
2	We have a district title for San Marcos, Escondido,
3	Poway. Two things I'll just note here, this is we did
4	receive some community of interest testimony requesting
5	that Poway Unified School District be kept whole.
6	And one other thing which I'll note here is just
7	commissioner, two weeks ago, requested that Miramar be
8	kept whole and kept with the West Side. That's an error
9	in this map. That would be straightforward to include
10	Miramar with the West Side and keep it whole as it is
11	here.
12	Continuing to the preceding page, this is page 61,
13	titled SDCOAST, and it is this district here in light
14	yellow. This is the district that Miramar base would be
15	added to, and this also reflects commissioner requests to
16	include Fairbanks Ranch and is it Rancho Santa Fe with a
17	coastal district.
18	And then turning to the final page, this is the
19	visualization here in green
20	MS. ANDERSON: Actually, John.
21	MR. O'NEILL: Oh. Go ahead.
22	MS. ANDERSON: Quick clarification on
23	MR. O'NEILL: Of course.
24	MS. ANDERSON: Does Imperial Beach, does that
25	actually go to the border?



1	MR. O'NEILL: Oh yes. Yes. So this actually
2	this does extend. This particular configuration does
3	extend south to include Imperial Beach.
4	MS. ANDERSON: So we actually have technically two
5	Congressional districts there at the border, then.
6	MR. O'NEILL: That would be the case, yes.
7	MS. ANDERSON: Yeah. Thank you.
8	MR. O'NEILL: With the final district, this is on
9	page 60, final visualization here. This is in green
10	titled SESDELC, Southeast San Diego/El Cajon. And this
11	similar to another district or another configuration that
12	you all saw yesterday with the Assembly-sized
13	visualizations, this incorporates a fair amount of
14	community of interest submissions that we had received
15	keeping many of these communities in Paradise Hills or
16	Southeast San Diego together with some of the cities to
17	the or communities to the northeast. And given that
18	this is a Congressional district and has a larger
19	population, it was able to keep together more of those
20	community of interest submissions.
21	That was, very quickly, the visualizations that I
22	had for Congressional districts. One thing I'll just
23	mention is that some of these districts also incorporated
24	some of the communities of interest or commissioner
25	guidance that I had received that were also incorporated



<pre>1 into the Assembly visualizations that I presented 2 yesterday, but I figured I would skip over that since 3 you've all heard all of those, and I didn't want to take 4 up too much of your time. 5 CHAIR TURNER: Thank you, John. I appreciate your 6 presentation of visualizations. At this time, we'll hear 7 from commissioners, starting with Commissioner Vazquez. 8 COMMISSIONER VAZQUEZ: Thank you, Chair. These are 9 questions first a couple of questions for John. 10 Looking at the San Bernadino metro area, I would say. 11 Yes, right thereabouts. I was wondering if you could</pre>
<pre>3 you've all heard all of those, and I didn't want to take 4 up too much of your time. 5 CHAIR TURNER: Thank you, John. I appreciate your 6 presentation of visualizations. At this time, we'll hear 7 from commissioners, starting with Commissioner Vazquez. 8 COMMISSIONER VAZQUEZ: Thank you, Chair. These are 9 questions first a couple of questions for John. 10 Looking at the San Bernadino metro area, I would say.</pre>
4 up too much of your time. 5 CHAIR TURNER: Thank you, John. I appreciate your 6 presentation of visualizations. At this time, we'll hear 7 from commissioners, starting with Commissioner Vazquez. 8 COMMISSIONER VAZQUEZ: Thank you, Chair. These are 9 questions first a couple of questions for John. 10 Looking at the San Bernadino metro area, I would say.
5 CHAIR TURNER: Thank you, John. I appreciate your 6 presentation of visualizations. At this time, we'll hear 7 from commissioners, starting with Commissioner Vazquez. 8 COMMISSIONER VAZQUEZ: Thank you, Chair. These are 9 questions first a couple of questions for John. 10 Looking at the San Bernadino metro area, I would say.
6 presentation of visualizations. At this time, we'll hear 7 from commissioners, starting with Commissioner Vazquez. 8 COMMISSIONER VAZQUEZ: Thank you, Chair. These are 9 questions first a couple of questions for John. 10 Looking at the San Bernadino metro area, I would say.
<pre>7 from commissioners, starting with Commissioner Vazquez. 8 COMMISSIONER VAZQUEZ: Thank you, Chair. These are 9 questions first a couple of questions for John. 10 Looking at the San Bernadino metro area, I would say.</pre>
8 COMMISSIONER VAZQUEZ: Thank you, Chair. These are 9 questions first a couple of questions for John. 10 Looking at the San Bernadino metro area, I would say.
9 questions first a couple of questions for John. 10 Looking at the San Bernadino metro area, I would say.
10 Looking at the San Bernadino metro area, I would say.
11 Yes, right thereabouts. I was wondering if you could
12 share both the what's the deviation for that Colton,
13 Grand Terrace, Rancho, San Bernadino, Highland? What's
14 it currently right now, the deviation?
15 MR. O'NEILL: This is the RIASB?
16 COMMISSIONER VAZQUEZ: Yes.
17 MR. O'NEILL: So Commissioner Fornaciari had
18 requested to show Congressional deviations with the raw
19 numbers.
20 COMMISSIONER VAZQUEZ: Oh, I see.
21 MR. O'NEILL: So that district is 122 people below
22 population.
23 COMMISSIONER VAZQUEZ: Got it.
24 MR. O'NEILL: So I apologize. I should have
25 clarified that. I thought the other mappers had done

1 that as well. 2 COMMISSIONER VAZQUEZ: Got it. Thank you. That's 3 very helpful. And so the district -- or the 4 visualization to the right, the BEAVICVAL, that Big Bear 5 piece. 6 MR. O'NEILL: Yes. 7 COMMISSIONER VAZQUEZ: So that's positive, that's 8 overpopulated by 4,500. 9 MR. O'NEILL: That's right. 10 COMMISSIONER VAZQUEZ: Okay. Thank you. And then 11 do you have the CVAP for Latino voters for that BEA 12 district? 13 MR. O'NEILL: Andrew, could you check that slide? 14 It'd be page 70. 15 COMMISSIONER VAZQUEZ: I'm sorry. I don't have my 16 materials in front of me. 17 MR. DRECHSLER: Thank you. The Latino CVAP is 35.19 18 The Black CVAP is 8.86 percent. Asian CVAP is percent. 19 3.74 percent. And indigenous CVAP is 1.18 percent. And 20 white CVAP is 50.56 percent. 21 COMMISSIONER VAZQUEZ: Okay. 22 MR. DRECHSLER: Oh. This is Andrew Drechsler. 23 Turning on my camera. Sorry. 24 COMMISSIONER VAZQUEZ: Great. Thank you. So I 25 think my question is if -- or my direction -- and I

113



1	understand this will cause ripple effects, but I'd like
2	to see included in the IRRIASE visualization I had
3	requested this at some point in early iterations, but
4	there's a portion of Redlands, a big portion of Redlands,
5	that's known locally as Northside Redlands.
6	It's literally north side of train tracks that is
7	very high Latino residents. It's much more working class
8	and even low income. And my concern is that by including
9	them with the rest of Redland, they're not actually being
10	included with communities of interest that maybe they
11	should be.
12	You don't have freeways or anything, but it's
13	really it's like where you see it there we go.
14	That big line right there, yes, up through the airport.
15	So I'm hoping that that won't add too much too much
16	additional population that it won't cause too much ripple
17	effect. But this feels, at least for me, especially for
18	a Congressional district, pretty important to try to keep
19	that community that little community with folks who
20	maybe share more experiences with them.
21	MR. DRECHSLER: I'd have to check it, but I think
22	you're right. I don't think there's a lot of population
23	there, and I think that would be straightforward to add
24	in.
25	COMMISSIONER VAZQUEZ: Great. Thank you.

ecribers

	115
1	CHAIR TURNER: Thank you, Commissioner Vazquez.
2	Let's see. How are we doing on lunch time?
3	MR. MANOFF: It is lunch time, Chair.
4	CHAIR TURNER: Thank you so much. Okay. So we will
5	pick up with Ms. Akutagawa. Are you finished
6	Commissioner Vazquez? With Commissioner Akutagawa,
7	Commissioner Yee, Commissioner Toledo when we return. We
8	will be back at 1:30.
9	(Whereupon, a recess was held from 12:45 p.m.
10	until 1:34 p.m.)
11	CHAIR TURNER: Good afternoon and welcome back. I
12	hope you all enjoyed a wonderful lunch. When we went to
13	lunch, we were just at the point of receiving
14	commissioner response to the Southern California
15	visualizations that were rendered by John, our mapper,
16	and we do have hands up, but to set the expectation for
17	the balance of the day for our public, I just wanted to
18	say that once we complete the visualization comments for
19	Southern California, we will, Commissioners, the what
20	do you call them?
21	We will need to review and approve the posted
22	directions that's been given over the last several days.
23	So we'll do that. And with that, I want to announce that
24	we will go into a time of we'll hear general feedback
25	from the mappers in regards to the Senate visualizations,



1	and it will be generalized feedback because, of course,
2	we know what has been prepared reflects previous
3	sentiment.
4	So we'll get general feedback, have some generalized
5	comments about what we're hoping to see with Senate, and
6	then we do review and approve our posted directions to
7	the line drawers for October 23rd, 27th, 28th, and if
8	available, for the 29th. And at that time, we will open
9	it up for public comment for our agenda items two and
10	three.
11	And so with that, we do have hands raised. It's
12	going to be Commissioner Akutagawa followed by
13	Commissioner Yee.
14	COMMISSIONER AKUTAGAWA: Thank you. All right.
15	Thank you. I'd like to ask about I guess I'll start
16	with the Santa Ana and Anaheim visualization. And I'm
17	going to ask a similar question that I asked about the
18	Assembly district one. I know that we've gotten several
19	COI input testimonies about the Little Arabia district in
20	Anaheim, and I believe the COI testimony also saw that
21	that portion also extended a little bit into Stanton as
22	well, too. Is it possible to see that? Yeah. Thank
23	you.
24	Okay. So the majority of it is in Anaheim, then.
25	MR. O'NEILL: Yes, that's right.



	117
1	COMMISSIONER AKUTAGAWA: Okay.
2	MR. O'NEILL: This very portion in Buena Park and a
3	bit of northeastern Stanton.
4	COMMISSIONER AKUTAGAWA: I know that we also
5	received some COI input testimony about and it's hard
6	to see from these maps, but is Santa Ana whole in this
7	visualization here?
8	MR. O'NEILL: Yes. In this visualization, Santa Ana
9	is whole.
10	COMMISSIONER AKUTAGAWA: Okay. I think I'd like to
11	ask I know we received several COI testimony about the
12	Vietnamese community and other Asian
13	MR. O'NEILL: Yep. I just
14	COMMISSIONER AKUTAGAWA: communities.
15	MR. O'NEILL: pulled it up.
16	COMMISSIONER AKUTAGAWA: Okay.
17	MR. O'NEILL: One from a Vietnamese-American
18	submission
19	COMMISSIONER AKUTAGAWA: Okay.
20	MR. O'NEILL: that does split Santa Ana.
21	COMMISSIONER AKUTAGAWA: And I'm looking at the
22	standard deviation. I was going to ask if could
23	perhaps and maybe this is also I think if I recall
24	correctly, I don't think that this what is the
25	Westminster, Garden Grove, Midway City, Fountain Valley



area concerned a VRA district? Because I was going to 1 2 ask if we could pull in that western portion of Santa Ana 3 that was identified by several COI inputs as a -- more of 4 an Asian area, if we could also pull them in. And 5 then --MR. O'NEILL: So the Santa Ana/Anaheim district is 6 7 currently underpopulated, and the northern Orange County Coast district is currently overpopulated. 8 9 COMMISSIONER AKUTAGAWA: I see. 10 MR. O'NEILL: So it initially contained a portion 11 here of Garden Grove. You'll notice that the population 12 figures here are very similar in opposite directions. So 13 I just un-split Garden Grove, which is moving 35,000 14 people -- was in that area that was originally split, but 15 add those districts, it's much closer to balanced. 16 COMMISSIONER AKUTAGAWA: Okay. 17 MR. DRECHSLER: And to answer your question, neither 18 of these districts are VRA considerations. 19 COMMISSIONER AKUTAGAWA: They are not? 20 MR. O'NEILL: Oh, yes. Thank you, Andrew. 21 COMMISSIONER AKUTAGAWA: Okay. Because on the 22 last -- one of the last visualizations I requested, I 23 also requested pulling back into Orange County Rossmoor, 24 Los Alamitos, and Cypress with the intent of moving out 25 Westminster, Stanton, Garden Grove, Midway City, Fountain

118



1	Valley. I don't know if would those cities plus those
2	portions of Anaheim and Santa Ana, whether or not that
3	would enable a Congressional district?
4	I know we also got COI testimony about Latino
5	districts in portions of Buena Park and South Fullerton
6	as well, too, and portions of Placentia to pick up more
7	of the population numbers. I think right now I'm just
8	asking.
9	MR. O'NEILL: Commissioner Akutagawa, I apologize.
10	Do you mind defining exactly where you were saying this
11	would be, what would be comprised potentially in that?
12	COMMISSIONER AKUTAGAWA: In the north Orange
13	NOCCOAST, I guess
14	MR. O'NEILL: Yes.
15	COMMISSIONER AKUTAGAWA: pulling in Rossmoor, Los
16	Alamitos, and
17	MR. O'NEILL: Cypress.
18	COMMISSIONER AKUTAGAWA: Cypress.
19	MR. O'NEILL: So that'd be about
20	COMMISSIONER AKUTAGAWA: Unless it's
21	MR. O'NEILL: 60, 70,000
22	COMMISSIONER AKUTAGAWA: better
23	MR. O'NEILL: here.
24	COMMISSIONER AKUTAGAWA: Unless it's better
25	actually, it might be actually better I'm sorry. Now



1	that I'm looking at it, it might be better to go the
2	opposite way, maybe to pull in Rossmoor, Los Alamitos,
3	Cypress together with La Palma and Buena Park. I don't
4	know if it makes it more complicated.
5	I know that Los Alamitos, Rossmoor, and Seal Beach
6	all we received testimony that all three of them want
7	to be together. And Cypress is kind of in the middle.
8	It could be there; it could not be there.
9	John, do you need more?
10	MR. O'NEILL: Sorry. So is the question about
11	adding those communities potentially to this North OC
12	Coast and potentially also adding this portion of Santa
13	Ana?
14	COMMISSIONER AKUTAGAWA: Yeah. The small portion
15	that
16	MR. O'NEILL: Okay.
17	COMMISSIONER AKUTAGAWA: has
18	MR. O'NEILL: What would you be thinking of losing
19	from that community from this visualization, then,
20	because that would add quite a bit of population.
21	COMMISSIONER AKUTAGAWA: I was actually thinking
22	them going further down the coast and creating more of a
23	coastal district, still. And then I know that we also
24	there was testimony about Costa Mesa, Irvine, and Tustin
25	being closer together.

www.escribers.net | 800-257-0885

1	Because I'm also looking for ways to pull in more of
2	the south Orange County cities back into Orange County
3	instead of with San Diego, and then also separating that
4	Inland, Orange County, Rancho Santa Margarita, Trabuco,
5	Williams, Canyon, Silverado similar to what the
6	discussion we had around the Assembly districts, pulling
7	them back into Orange County, or at least separating them
8	from Riverside because of the testimony.
9	And we've gotten a lot of new testimony, too, about
10	the Cleveland National Forest being a dividing area in
11	which they don't neither side, both the Riverside
12	testimonies and the Orange County testimonies both said
13	that they don't belong together. And so, looking for
14	ways to restructure that part.
15	MR. O'NEILL: So with these communities here
16	specifically, which are included with the Riverside
17	COMMISSIONER AKUTAGAWA: Yeah.
18	MR. O'NEILL: visualization
19	COMMISSIONER AKUTAGAWA: John
20	MR. O'NEILL: I do think
21	COMMISSIONER AKUTAGAWA: is your mic at your
22	mouth?
23	MR. O'NEILL: I can get closer.
24	COMMISSIONER AKUTAGAWA: Okay.
25	MR. O'NEILL: These communities here in Orange



1	County with this Cleveland National Forest, more rural
2	area, those potentially could be added into this Orange
3	County/Inland district or some other Orange County
4	district if Chino Hills were added to this Riverside-
5	based district and some population were shifted.
6	COMMISSIONER AKUTAGAWA: Yeah.
7	MR. O'NEILL: That's one way
8	COMMISSIONER AKUTAGAWA: Perhaps we could
9	MR. O'NEILL: to address that.
10	COMMISSIONER AKUTAGAWA: remove Chino Hills from
11	that, and maybe if you were to include Yorba Linda with
12	that I'm also conscious that I think Santa Ana and
13	Anaheim, I want to I know that the Latinos CVAP as it
14	stands right now is at about 48 percent, which I think is
15	potentially comfortable as a VRA district.
16	And I think this was also you said that that was
17	not identified as a VRA district, I think.
18	MR. DRECHSLER: That's correct.
19	COMMISSIONER AKUTAGAWA: Okay.
20	MR. DRECHSLER: Yep.
21	MR. O'NEILL: One other thing that you had been
22	asking about, Commissioner Akutagawa, was here with this
23	district which spans southern Orange County and northern
24	Orange sorry southern Orange County and northern
25	San Diego County. Again, this is similar to what we saw



1 with the Assembly visualizations.

2	COMMISSIONER AKUTAGAWA: Uh-huh.
3	MR. O'NEILL: The primary constraint that's pushing
4	this San Diego to having a district that reaches up into
5	southern Orange County is that we have here a
6	visualization of a district here on the eastern side
7	which incorporates a number of the tribal areas. And so
8	that means that once we've included three total
9	population San Diego potential Congressional
10	visualization Congressional-sized visualizations here,
11	we wind up with not quite enough to get to a full
12	Congressional district with this remainder. And then
13	based on the previous guidance I'd received from the
14	commission, I wasn't reaching up into Riverside here
15	toward Temecula and some of these other communities, so
16	that means that because there's this constraint here to
17	the east, the only place to reach is into southern Orange
18	County, so that's something which could certainly be
19	adjusted if the Commission wanted me to take a different
20	approach to either which tribal areas were included or
21	including this whole tribal area in a separate district,
22	than the Imperial County district.
23	COMMISSIONER AKUTAGAWA: Okay, then
24	MR. O'NEILL: Yeah.
25	COMMISSIONER AKUTAGAWA: Okay. Given that

	124
1	constraint, then one of the other requests that I was
2	going to make of you
3	CHAIR TURNER: Is it in the same area, Commissioner
4	Akutagawa?
5	COMMISSIONER AKUTAGAWA: Yeah, it would
6	CHAIR TURNER: Okay.
7	COMMISSIONER AKUTAGAWA: it would impact south
8	Orange County and that northern San Diego, perhaps, like
9	yesterday, removing Rainbow and Fallbrook and Bonsall
10	from that visualization. I think it might have been
11	Commissioner Sinay that said yesterday maybe finding a
12	way where maybe it's a little bit more balanced and the
13	split is shared. In this case, I am also thinking
14	that I think one of the concerns is that the south
15	Orange County communities don't want to be, I think,
16	consumed by a northern San Diego-driven district. Sorry
17	to say that, but I think I'm just trying to see if
18	COMMISSIONER SINAY: All of it all the people
19	representing that have always been from Orange County.
20	COMMISSIONER AKUTAGAWA: Yeah, so I'm just trying to
21	see if we could find a balance, perhaps, on that.
22	CHAIR TURNER: Commissioner Akutagawa, there are
23	other hands that want to comment on what you're saying
24	COMMISSIONER AKUTAGAWA: Okay.
25	CHAIR TURNER: and they have their hands up, so I



	125
1	want to make sure you
2	COMMISSIONER AKUTAGAWA: Okay. Thank you.
3	CHAIR TURNER: Was it Commissioner Yee, are you
4	on this same topic? Okay. Then I just want to check
5	down, Commissioner Toledo, on this topic, on this same
6	area discussion?
7	COMMISSIONER TOLEDO: In the area that she was just
8	talking about.
9	CHAIR TURNER: Okay. Yes.
10	COMMISSIONER TOLEDO: If that's appropriate.
11	CHAIR TURNER: Yes.
12	COMMISSIONER TOLEDO: So in general, just for all of
13	the maps, just some general guidance, even for this one,
14	just to try to keep the, especially for the VRA areas,
15	(indiscernible) some around where they are not to go any
16	lower because I know we're giving a lot of comments and
17	feedback, but to try to keep them where they're at if not
18	a little bit higher when possible, not lower. And for
19	the Santa Ana opportunity district that's identified
20	here, potentially adding the City of Stanton would be a
21	good move since it does have the area of interest that's
22	Asian opportunity but also wouldn't change the
23	demographics too much. And it does look like we're
24	missing 35,000 people, so we do have to add additional
25	areas around it, so potentially some of Fullerton and



1 some of the Tustin area. If that's the case and we put 2 those in, we may need to take some of the Orange areas 3 out, but that gives us some opportunities, so that's just 4 general guidance. Thank you very much, Chair. 5 CHAIR TURNER: Um-hum. And Commissioner Sinay, on that area? 6 7 Yes, thank you. I really like COMMISSIONER SINAY: that district the way it is, and I like the idea of 8 9 Stanton, and for the same reasons that Commissioner 10 Toledo said, I think it is an opportunity district, and 11 we should keep opportunity districts and see when we can 12 grow them into VRA districts. Also, as I mentioned 13 earlier, Santa Ana, Orange, and Anaheim are three of the 14 lowest income cities in Orange County where there is a 15 lot of investment taking place, and they're working 16 collaboratively to bring up the low income communities 17 and living wages. They're doing a lot of different --18 not necessarily living wage, but those three being in the 19 same district whole would actually allow them to continue 20 that work. So I would rather not see Santa Ana split. 21 CHAIR TURNER: Before we go back to the top, 22 Commissioner Akutagawa, did you have more on that? 2.3 COMMISSIONER AKUTAGAWA: I'm comfortable with that. 24 I'm also even thinking if it would be odd to -- here's 25 another solution. I do agree that, perhaps, then pulling



1	Stanton in with Anaheim and Santa Ana and Orange and
2	Villa Park would work better, less complicated.
3	I just want to ask the line drawers then if, let's
4	say, for example, Garden Grove, Westminster, maybe
5	Fountain Valley if you connected it through Cypress to
6	Buena Park and Fullerton sharing some similar
7	demographics and then connected Yorba Linda and, perhaps,
8	Placentia with that, that inland, and removing Chino
9	Hills to Riverside. Would that be an option? That would
10	still honor, I think, the different communities of
11	interest in that area.
12	MR. O'NEILL: That might be (indiscernible). I'd
13	have to take a look at it, though. I couldn't say off
14	hand because there's a couple of changes there.
15	COMMISSIONER AKUTAGAWA: Okay.
16	CHAIR TURNER: Thank you. Commissioner Yee?
17	COMMISSIONER YEE: Are we ready to move on to a
18	different area? Okay, I'd like to take a look at
19	southeastern San Bernardino County. That bit that comes
20	up from Riverside County. And I think we covered this a
21	little bit in the Assembly plan, but I'm wondering why
22	not continue with these Riverside border all the way to
23	Arizona. There's a little bit of population in Needles,
24	I know, but as it is a visualization follows Highway 62,
25	it looks like to the border rather than the county border



1	itself, and then it comes up to Needles. So yeah, just
2	wondering why we're doing that. If we shifted it to the
3	county border itself, we would lose a little bit of
4	population going the wrong way, but we would respect the
5	border. So just wondering what the thought was there?
6	MR. O'NEILL: If I could just ask, which was the
7	district you were wondering about?
8	COMMISSIONER YEE: So looking at the right side
9	there, the part that comes up, yeah.
10	MR. O'NEILL: This portion right here?
11	COMMISSIONER YEE: Yeah.
12	COMMISSIONER YEE: So this is a request from
13	Commissioner Kennedy. So it reaches up to Needles, and
14	it also includes a portion of an Indian reservation here,
15	but I believe he was saying that this encompassed, was it
16	the Colorado River watershed potentially? I would defer
17	to him, though, on exactly what it was that was being
18	captured, though.
19	COMMISSIONER YEE: Okay. That's fine. Thanks.
20	CHAIR TURNER: Thank you. Commissioner Sinay?
21	COMMISSIONER SINAY: Thank you. So the line drawer
22	had asked us two questions to help us think through to
23	give us, if we wanted more flexibility, we had to answer
24	one of two questions or ignore them both. So the two
25	questions were do we want to still continue to keep the



1 tribal lands all together with the VRA district because 2 in this area Orange County and San Diego and Imperial, there is one -- there's that bottom corner, it's a whole 3 4 VRA district. So that is one question. 5 And then the second question that was asked was are we willing -- do we still want to say don't cross into 6 Riverside? I would say I'm okay crossing into Riverside, 7 and the reason being that we actually have gotten mixed 8 9 testimony. Some people see that if we cross into 10 Riverside, then I would make sure that we keep Rainbow, 11 Pala, Bonsall, all unincorporated areas with Escondido, that whole 15 corridor. The justification would be 12 13 you're keeping that whole 15 corridor together because 14 that's the communities of interest that we've heard. Ι 15 don't know if we need to go -- so I'm going to answer 16 that one. 17 On the tribal lands, I think when it comes to tribal 18 lands, I would say the Congressional district might be 19 the most important district to have them all together 20 versus State Senate or State Assembly, but I would be 21 curious to hear what my colleagues say because I think 22 when the line drawers say here's two questions, we 23 probably should start by answering those two questions so 24 that the line drawer -- so we all know if we have the 25 flexibility or not. So I'm going to put the two -- I



1 want to make sure that before we go on to another part of 2 the map, we answer the two questions so we know how we 3 can play with the map.

4 CHAIR TURNER: Thank you. Commissioner Kennedy? 5 COMMISSIONER KENNEDY: Thank you, Chair. You know the issue with going over that Riverside County line and 6 7 taking in Temecula is Temecula really is the anchor city for that entire region of Riverside County. So if you 8 9 take Temecula, you can't just take Temecula because what 10 you do if you take just Temecula is you have shattered 11 that entire corridor. If, as Commissioner Sinay says, 12 you want to have a 15 corridor district and you want to 13 balance the population between the Riverside County 14 element of it and the San Diego County element of it, 15 then that might be something to be discussed, but you 16 can't just take Temecula and certainly not just a piece 17 of Temecula. If we put the terrain level on, you'd see 18 Temecula and Murrieta, French Valley, Lake Elsinore, all 19 of that is kind of flatlands along the 15, and then 20 between Temecula and Rainbow, you go up this huge hill, 21 so it's a very different world crossing that county line. 22 And as to Commissioner Yee's earlier inquiry 23 regarding the county line versus Highway 62, I think 24 where there's a small divergence I don't see that 25 sticking with the highway rather than the county line





1 would necessarily make sense. I mean if we're supposed 2 to try to keep counties whole, then I'd be perfectly fine taking that small sliver of yellow between Highway 62 and 3 the county line and shifting it to the blue district, but 4 5 yes, the idea east of there was to have kind of the Colorado River Valley in a single district all the way 6 7 from the Nevada line and making sure to include that 8 entire reservation up there at the very top all the way 9 down to the Mexican border.

10 I will repeat the comment from yesterday to John. 11 Please check for disadvantaged unincorporated communities 12 in the sphere of influence of the City of Needles and 13 make sure that those are included with Needles. When 14 we're slicing very close to cities that don't have 15 adjacent incorporated cities, I think we always need to 16 be looking for those unincorporated communities that are formally part of the city's sphere of influence. So just 17 18 to be careful of that.

On the broader question of reservations, obviously the number one priority is not to split any single reservation. If we need to discuss putting a dividing line between two reservations, we can certainly look at that. I would prefer not to do that, but recognize that it may be necessary in some places, as between the Morongo Band and the Agua Caliente. As long as the



1	Morongo reservation is entire on one side of the line and
2	the Agua Caliente lands are entire, complete, on the
3	other side of the line, then so be it. Thank you.
4	CHAIR TURNER: John?
5	MR. O'NEILL: Commissioner Kennedy, could you, in
6	terms of just clarification. I may have misheard. The
7	little yellow the part of San Bernardino County that
8	you want was it the little sliver at the bottom that
9	you wanted with
10	COMMISSIONER KENNEDY: Yeah.
11	MR. O'NEILL: Okay. Thank you.
12	COMMISSIONER KENNEDY: And again, just to make sure
13	that the disadvantaged unincorporated communities that
14	are part of Needles sphere of influence are included with
15	Needles, and don't cut exactly at Needles city limits
16	because there are areas that are formally part of its
17	sphere of influence
18	MR. O'NEILL: Yes. Understood.
19	COMMISSIONER KENNEDY: that would need to be with
20	it.
21	CHAIR TURNER: Thank you. Commissioner Andersen?
22	COMMISSIONER ANDERSEN: Thank you. Yeah, on the
23	SCCA, I really would like to keep all the tribal lands in
24	there, and I also like the Colorado River basin in that
25	area because this is a Congressional district, and those

132



<pre>1 certainly have Congressional impacts. That's where they 2 need the representative. That's at the right level. So 3 I would really like to keep that. 4 Then also, what Commissioner Kennedy said about 5 let's keep the area adjacent to the direct city limits of 6 Needles together, I would like that to be a general 7 direction to all the line drawers for rural cities. 8 Don't cut the line right at that city border, 9 particularly in a rural city because there's a lot of 10 population that are around little rural cities that are 11 basically part of the rural city, but they aren't 12 officially in city limits. We tend to, when it's more</pre>
3 I would really like to keep that. 4 Then also, what Commissioner Kennedy said about 5 let's keep the area adjacent to the direct city limits of 6 Needles together, I would like that to be a general 7 direction to all the line drawers for rural cities. 8 Don't cut the line right at that city border, 9 particularly in a rural city because there's a lot of 10 population that are around little rural cities that are 11 basically part of the rural city, but they aren't 12 officially in city limits. We tend to, when it's more
4 Then also, what Commissioner Kennedy said about 5 let's keep the area adjacent to the direct city limits of 6 Needles together, I would like that to be a general 7 direction to all the line drawers for rural cities. 8 Don't cut the line right at that city border, 9 particularly in a rural city because there's a lot of 10 population that are around little rural cities that are 11 basically part of the rural city, but they aren't 12 officially in city limits. We tend to, when it's more
5 let's keep the area adjacent to the direct city limits of 6 Needles together, I would like that to be a general 7 direction to all the line drawers for rural cities. 8 Don't cut the line right at that city border, 9 particularly in a rural city because there's a lot of 10 population that are around little rural cities that are 11 basically part of the rural city, but they aren't 12 officially in city limits. We tend to, when it's more
6 Needles together, I would like that to be a general direction to all the line drawers for rural cities. 8 Don't cut the line right at that city border, 9 particularly in a rural city because there's a lot of 10 population that are around little rural cities that are 11 basically part of the rural city, but they aren't 12 officially in city limits. We tend to, when it's more
7 direction to all the line drawers for rural cities. 8 Don't cut the line right at that city border, 9 particularly in a rural city because there's a lot of 10 population that are around little rural cities that are 11 basically part of the rural city, but they aren't 12 officially in city limits. We tend to, when it's more
8 Don't cut the line right at that city border, 9 particularly in a rural city because there's a lot of 10 population that are around little rural cities that are 11 basically part of the rural city, but they aren't 12 officially in city limits. We tend to, when it's more
9 particularly in a rural city because there's a lot of 10 population that are around little rural cities that are 11 basically part of the rural city, but they aren't 12 officially in city limits. We tend to, when it's more
10 population that are around little rural cities that are 11 basically part of the rural city, but they aren't 12 officially in city limits. We tend to, when it's more
<pre>11 basically part of the rural city, but they aren't 12 officially in city limits. We tend to, when it's more</pre>
12 officially in city limits. We tend to, when it's more
12 developed areas and situ line goes directly into the
13 developed areas, once city line goes directly into the
14 next city line, so there isn't that that sort of
15 unincorporated area, but I would like us, particularly
16 for small cities and rural areas, to really look at where
17 we're drawing those boundaries, particularly when we're
18 getting population. Let's not lose a community around
19 that.
20 And then in terms of going into Riverside, I agree
21 with Commissioner Kennedy, you can't just take Temecula.
22 It is that whole area. And I was wondering if we don't
23 want San Clemente as part of the area in to dominate
24 the San Diego section of that. Can we go up well, I
25 guess there's no population essentially, unless we do



1	take those cities all the way up in Temecula, 15, so I
2	don't quite have an answer for us on that one, so.
3	CHAIR TURNER: Okay.
4	COMMISSIONER ANDERSEN: Sorry about that.
5	CHAIR TURNER: Commissioner Toledo?
6	COMMISSIONER TOLEDO: Yeah, just two things. So I
7	just wanted to hear what the trade offs are of keeping
8	the Native American communities, the tribal communities
9	as a whole and/or any of the direction that we're
10	currently giving up, is there, I mean certainly
11	flexibility, but I'm just also wondering about CVAP if we
12	want, because it is a VRA area, making sure that the CVAP
13	remains at a level that currently is and we're not
14	diluting it anymore.
15	MR. O'NEILL: With these areas specifically that
16	were included in the community of interest map that we
17	received identifying tribal area in eastern San Diego and
18	Riverside, these are very low population areas, so adding
19	or removing a portion or even a good sizable chunk of
20	this, these areas wouldn't have a significant effect, I
21	don't think, on whatever that potential VRA district
22	might be. So this is a low-population area.
23	One other thing, just to your question about trade-
24	offs, in the event that this portion, for example, were
25	not included in this district, SCCA, and were included



1	with some other district, this is a low-population area.
2	This area, as well, up here in Riverside, this is low
3	population. I think Sage is about 3,000 maybe. Hemet,
4	San Jacinto up here, those do have a bit more population,
5	but it's maybe 20, 30, 50,000, that sort of a thing as
6	opposed to Temecula, 100,000 or so, and then some of
7	these other communities. So this is much more densely
8	populated. So if commissioners did want me to redraw the
9	district here that reaches up into Riverside, if it were
10	incorporating Temecula, it would probably incorporate
11	Temecula and maybe one more city. If it were reaching
12	farther to the east, it would need to reach up much more
13	to incorporate more population here, as well.
14	COMMISSIONER TOLEDO: Follow-up to that, would
15	MR. O'NEILL: Yeah.
16	COMMISSIONER TOLEDO: you be able to keep the
17	CVAPs around the same levels, or
18	MR. O'NEILL: So that would not have significant
19	effect on this SCCA district or the CVAP levels because
20	this population is not heavily populated.
21	COMMISSIONER TOLEDO: Thank you.
22	CHAIR TURNER: Commissioner Sinay, and then
23	Commissioner Akutagawa?
24	COMMISSIONER SINAY: Thank you, Chair. I wanted to
25	start with San Bernardino and Riverside because just like

1	with Los Angeles, there are significant VRA areas, and I
2	want to make sure that we have them right, and we're
3	taking that we are doing what we need to do in those
4	areas before we move out to Orange County and San Diego.
5	And they felt good to me, but I just wanted us all just
6	to take that moment to really think through, do we have
7	the right kind of VRA anchors here, or is there any I
8	know we moved some things around, but I just wanted to
9	slow down and just take a look at that.
10	MR. O'NEILL: So just so I'm clear, the question on
11	the table is are the current visualizations accurately
12	reflecting the proper VRA solution for that area?
13	COMMISSIONER SINAY: It's kind of an open question,
14	not just for legal counsel, but for my colleagues, as
15	well, is are we yes, we can check the box, but it's
16	more than can we check the box. Have we taken, I don't
17	want to say full advantage, but are we looking at our
18	obligations and really taking them to the full extent.
19	If I'm trying to channel Commissioner Sadhwani, and
20	I'm not doing a very good job, so whatever Commissioner
21	Sadhwani said about Los Angeles, I want to make sure that
22	we and Central Valley, that we also do it in San
23	Bernardino and Riverside because this is one of our
24	critical growing areas in California.
25	MR. LARSON: To that point, I would simply say that



www.escribers.net | 800-257-0885

1	these visualizations represent one potential way to
2	handle some of the VRA considerations in this area. And
3	I would repeat what we've told the commissioners before,
4	that you do have some control over how to resolve a VRA
5	consideration, and to the extent commissioners want to
6	suggest alternatives here, we would be more than happy to
7	go back and look at the numbers and try different ways of
8	doing it.
9	MR. O'NEILL: Could I make one just very quick
10	comment about one of these districts?
11	CHAIR TURNER: Yes, if you speak into the mic.
12	MR. O'NEILL: All right. All right. Here we go.
13	So one thing that we heard earlier today, I believe from
14	Commissioner Vazquez, was about potentially incorporating
15	some of this portion of northern Redlands into this
16	potential VRA district here. Something that we've heard
17	in community of interest testimony and something that I
18	believe Commissioner Kennedy has also brought up in
19	previous meetings was about whether Grand Terrace here
20	could potentially be included with Redlands or some of
21	these areas to the east. If I make that adjustment here
22	with northern Redlands, that would add some population to
23	this district. I think this is Loma Linda, which is
24	maybe about 25,000 people. It might be possible to move
25	Loma Linda into the district to the east and move Grand



1	Terrace into the district to the east if we then pick up
2	that population from northern Redlands. I just wanted to
3	note that that's one a couple of requests from
4	commissioners might actually come together to make them
5	all happy and the communities, as well.
6	CHAIR TURNER: Thank you, John. Commissioner
7	Akutagawa?
8	COMMISSIONER AKUTAGAWA: John, would you be able to
9	show us some of the COI testimony blocks in these areas
10	that might help to better understand various options, I
11	guess?
12	MR. O'NEILL: So with the southern district here,
13	with Riverside, we did receive some submissions
14	requesting Perris, Moreno Valley, and Riverside to be
15	kept together. I'll just note it's these three cities,
16	and those are kept together. With these communities here
17	in San Bernardino, let me just check right now to see
18	what I have for communities I've just currently pulled
19	in.
20	COMMISSIONER AKUTAGAWA: I think in particular we
21	heard from some of the black communities that have been
22	growing out here that they noted their community of
23	interest.
24	CHAIR TURNER: And as a reminder to the
25	commissioners, as well, that we have a notification from

1 Marcy earlier that reminds us that one of the documents 2 that we asked for that places the COI testimony with the 3 visualization is available for us to look at, and it's 4 just a matter of can we get to it quick enough, but we 5 will be able to look at that. A new column has been 6 added.

7 MR. O'NEILL: So just to show a few examples of communities of interest, the first one will be a little 8 9 tricky to see because it's in yellow, but you can see 10 here this is the portion that excluded from these 11 communities, so this Alta Loma and Rancho Cucamonga, as 12 well as northern Upland, and so this community had 13 requested to be -- or sorry, an individual from this 14 community had requested to keep their community with some 15 of the more rural areas to the north, as well as they 16 asked to be with some areas to the east, but that wasn't 17 entirely possible. A similar submission, a different 18 definition of what this community is, but those are some 19 areas that were excluded. 20 And then looking at this Pomona, Ontario, Fontana 21 visualization, here was a community of interest 22 submission we received entitled Pomona Valley. 2.3 Differences between the submission and the district, of 24 course, would be that the visualization, of course, would

escribers

be that Fontana is split in the visualization, and a

25

1	portion of Upland is included in the visualization, which
2	is not the case with the community of interest
3	submission.
4	And there were one or two others here that I wanted
5	to show. One that we received quite a few submissions
6	about was keeping Rialto and Fontana together. That was
7	something that I found challenging while also meeting the
8	guidance I'd received from the VRA attorneys.
9	CHAIR TURNER: Thank you. Commissioner Vazquez?
10	COMMISSIONER VAZQUEZ: Yeah, I just wanted to
11	endorse the strategic thinking about including the north
12	side of Redlands in with this San Bernardino VRA district
13	in that particularly Loma Linda may be better suited
14	community of interest wise with Redlands, Mentone,
15	Yucaipa, Oak Glen, et cetera.
16	CHAIR TURNER: Thank you. Commissioner Kennedy?
17	COMMISSIONER KENNEDY: Thank you, Chair. Yeah,
18	further to that, I just wanted to remind us that the main
19	issue with Grand Terrace, or the main challenge with
20	Grand Terrace is its surrounded on three sides, all of
21	it's San Bernardino County's side is Colton, so the only
22	way to remove Grand Terrace from that without messing
23	with Colton is to come through that very northern strip
24	of Riverside County, yeah, through Highgrove, so we all
25	need to keep that in mind. So I'm all for linking Grand

140



1	Terrace with Loma Linda and most of Redlands, but we have
2	to understand that that means we're going to be coming
3	through that northern strip of Riverside County. Thank
4	you.
5	CHAIR TURNER: That's good stuff. Commissioner
6	Sinay?
7	COMMISSIONER SINAY: I was going to share some
8	comments we got on this visualization from the public,
9	but when I'm looking at it, well, what it says is keep
10	San Bernardino City, Colton, Grand Terrace, and part of
11	Rialto together, and we do have that right now. But it
12	was kind of a concern for making sure that you're keeping
13	communities of color together and with a voice, but I see
14	that that has happened.
15	CHAIR TURNER: Thank you. I see no hands.
16	John, do you need anything else from us?
17	FEMALE SPEAKER: There's a hand back here.
18	CHAIR TURNER: I don't see any. Okay,
19	Commissioner there are hands now. Magic words, say no
20	hands. Tada, we have hands. Commissioner Akutagawa?
21	And then Commissioner Sinay?
22	COMMISSIONER AKUTAGAWA: Yeah, I just have a
23	question. I know that we talked about this earlier, but
24	the I mean, you have like Big Bear, Running Springs, I
25	mean these are the mountainous areas of San Bernardino,




	142
1	and I think it was said that there was mixed testimony
2	about Wrightwood, and then I also saw testimony about
3	keeping Wrightwood together with Phelan, and I think
4	it's
5	MR. O'NEILL: Pinon Hills, I think.
6	COMMISSIONER AKUTAGAWA: No, yeah. Pinon Hills,
7	yeah. I'm wondering if it might make more sense to pull
8	Wrightwood in so that then at least all of the more
9	mountainous winter sport areas might be together. I
10	mean, it's an interesting mix because you have
11	Victorville and Apple Valley, which are the desert areas
12	together with the more mountain areas, but at least if
13	they're all together, maybe
14	MR. O'NEILL: There's 4,000 people in Wrightwood.
15	It would be very straightforward.
16	COMMISSIONER AKUTAGAWA: Okay.
17	MR. O'NEILL: And consistent, as you noted, with
18	some of the community of interest testimony that we
19	received.
20	COMMISSIONER AKUTAGAWA: Yeah, one last thing. I
21	guess just going back to what you were asking about in
22	terms of the tribal lands. I do agree. I mean, I think
23	it's important that we keep them whole as much as
24	possible and not split reservation land, and I appreciate
25	what Commissioner Kennedy said that if you had to split

142

1	two different tribal lands together, at least that's
2	not great, but it's better than splitting a reservation
3	itself. I do want to just ask, though, in terms of my
4	request to separate out the Orange County inland, Orange
5	County canyon area from Riverside, that particular area
6	is going to need to pick up additional population. I
7	just want to I think I just want to just circle back
8	on that
9	MR. O'NEILL: You're
10	COMMISSIONER AKUTAGAWA: and just understand what
11	you understand.
12	MR. O'NEILL: Sure. You're referring to this area
13	right here?
14	COMMISSIONER AKUTAGAWA: Yes.
15	MR. O'NEILL: Okay. So that wouldn't have any sort
16	of effects here to the south, as I would see it. What I
17	would expect I would do is add Chino Hills, for example,
18	right here
19	COMMISSIONER AKUTAGAWA: Okay.
20	MR. O'NEILL: to this district, potentially some
21	other population from this more northern district. But
22	quite frankly, Chino Hills is probably about equivalent
23	to these areas. This district this visualization or
24	some other visualization in this area would then need to
25	reach down probably a little bit farther south to pick up

143



1	some population. So right now, I think it's just the
2	eastern portion of Orange that's trying to zoom in
3	COMMISSIONER AKUTAGAWA: Okay. So then
4	MR. O'NEILL: so you can see the light post.
5	COMMISSIONER AKUTAGAWA: are you saying then that
6	you would reach down into perhaps Yorba Linda and Anaheim
7	Hills?
8	MR. O'NEILL: This Yorba Lina/Anaheim Hills
9	visualization would probably reach down to pick up this
10	population of Eastern Orange. And then this OC Southern
11	Inland, would extend over to pick up this whole area.
12	COMMISSIONER AKUTAGAWA: Okay.
13	MR. O'NEILL: So that would be the circle.
14	COMMISSIONER AKUTAGAWA: Okay. Thank you.
15	MR. O'NEILL: Yep.
16	CHAIR TURNER: Commissioner Sinay?
17	COMMISSIONER SINAY: I just wanted to check if we
18	were ready to go to San Diego kind of southern Orange
19	and
20	CHAIR TURNER: Yes.
21	COMMISSIONER SINAY: Okay. So again, I'd like to
22	start at the very bottom, since that's our anchor
23	community or VRA community. And is there a
24	possibility it is kind of surprising with the large
25	Latino and Asian community and in San Diego that we

144




1	only have one VRA and not necessarily been an opportunity
2	Congressional districts. So is there a possibility of
3	I don't know how strong the CVAP needs to be for well,
4	my thought here is can we take let me see. I kind
5	of connect Imperial Beach, San Ysidro with National City
6	and Bonito? Is it Bonito or Bonita. Connect them all
7	together kind of in the existing you know, in the
8	existing green. And I'll tell you what I was thinking of
9	taking out. But would that change the CVAP too much for
10	the VRA community if we took
11	MR. O'NEILL: I'd certainly be eager to hear if the
12	VRA attorney had any comments on that. Well, we can take
13	a look at it and run the numbers there and see how it
14	looks.
15	COMMISSIONER SINAY: Okay.
16	MR. BECKER: Okay.
17	COMMISSIONER SINAY: So let me just finish my idea
18	on this one so that you have everything.
19	MR. O'NEILL: Sure. Thank you.
20	COMMISSIONER SINAY: So the idea here would be, you
21	know, Imperial Beach, National City, San Ysidro. Bonita
22	would move into the green as well. Jamul would move into
23	the green. Sorry. I'm not doing it based on name but
24	colors. And then El Cajon, you know, again, we may split
25	El Cajon, the canyon, from the hills, and the hills would



1 move in with the blue.

2	MR. O'NEILL: Commissioner Sinay, could I ask a
3	quick qualifying question clarifying question on that?
4	Previously I took a look just to check where that
5	division might be, and it seemed as though this road
6	seemed to fairly accurately describe the is that
7	correct?
8	COMMISSIONER SINAY: It seems right.
9	MR. O'NEILL: Okay.
10	COMMISSIONER SINAY: I mean, I'm
11	MR. O'NEILL: Perfect.
12	COMMISSIONER SINAY: I would have to do some
13	research, but I think that seems about right.
14	MR. O'NEILL: Look at satellite image, that seemed
15	to be where the division was?
16	COMMISSIONER SINAY: And then I think we've talked
17	about this before. If we need you know, we're if
18	we need to move things still, we've got that line between
19	the yellow and the green that's a little flexible on
20	that on the other side, the light yellow.
21	MR. O'NEILL: Right.
22	COMMISSIONER SINAY: So those were kind of where I
23	was on my thinking on that one.
24	MR. O'NEILL: Okay. Thank you.
25	COMMISSIONER SINAY: And the idea, again, matching



<pre>1 what Commissioner Toledo said, we want to keep the VRA, 2 but I'm just trying to see if there is an opportunity 3 create another opportunity district. 4 CHAIR TURNER: Thank you, Commissioner Sinay. Do 5 you have more? 6 COMMISSIONER SINAY: I do, but I was trying to step 7 back in case others had something. 8 CHAIR TURNER: Okay. Right now it's just you. Go 9 for it. 10 COMMISSIONER SINAY: Oh, okay. Thank you. 11 CHAIR TURNER: Uh-huh. 12 COMMISSIONER SINAY: And then if we could go up to 13 the north now? So here I still think that Rainbow, 14 Bonsall, Fallbrook do better being with Escondido and 15 Vista and all the unincorporated areas in that area. You 16 know, the idea of kind of a representative representing 17 Encinitas and representing Rainbow is kind of would be 18 very different. One is very rural and one is very high 19 affluent coastal. So if it's possible to move those 20 into with Escondido, that would be great. And then if 21 we need to move if there is as possibility, you know, 22 I agree with Commissioner Akutagawa. 23 And I misspoke. There has been representative on 24 the State Assembly side, but on Congressional and 25 Congressional as well, where it flip flops between San</pre>		
<pre>create another opportunity district. create another opportunity district. CHAIR TURNER: Thank you, Commissioner Sinay. Do you have more? COMMISSIONER SINAY: I do, but I was trying to step back in case others had something. CHAIR TURNER: Okay. Right now it's just you. Go for it. COMMISSIONER SINAY: Oh, okay. Thank you. CHAIR TURNER: Uh-huh. COMMISSIONER SINAY: And then if we could go up to the north now? So here I still think that Rainbow, Bonsall, Fallbrook do better being with Escondido and Vista and all the unincorporated areas in that area. You know, the idea of kind of a representative representing Encinitas and representing Rainbow is kind of would be very different. One is very rural and one is very high affluent coastal. So if it's possible to move those into with Escondido, that would be great. And then if we need to move if there is as possibility, you know, I agree with Commissioner Akutagawa. And I misspoke. There has been representative on the State Assembly side, but on Congressional and</pre>	1	what Commissioner Toledo said, we want to keep the VRA,
 4 CHAIR TURNER: Thank you, Commissioner Sinay. Do 5 you have more? 6 COMMISSIONER SINAY: I do, but I was trying to step 7 back in case others had something. 8 CHAIR TURNER: Okay. Right now it's just you. Go 9 for it. 10 COMMISSIONER SINAY: Oh, okay. Thank you. 11 CHAIR TURNER: Uh-huh. 12 COMMISSIONER SINAY: And then if we could go up to 13 the north now? So here I still think that Rainbow, 14 Bonsall, Fallbrook do better being with Escondido and 15 Vista and all the unincorporated areas in that area. You 16 know, the idea of kind of a representative representing 17 Encinitas and representing Rainbow is kind of would be 18 very different. One is very rural and one is very high 19 affluent coastal. So if it's possible to move those 20 into with Escondido, that would be great. And then if 21 we need to move if there is as possibility, you know, 22 I agree with Commissioner Akutagawa. 23 And I misspoke. There has been representative on 24 the State Assembly side, but on Congressional and 	2	but I'm just trying to see if there is an opportunity
you have more? COMMISSIONER SINAY: I do, but I was trying to step back in case others had something. CHAIR TURNER: Okay. Right now it's just you. Go for it. COMMISSIONER SINAY: Oh, okay. Thank you. CHAIR TURNER: Uh-huh. COMMISSIONER SINAY: And then if we could go up to the north now? So here I still think that Rainbow, Bonsall, Fallbrook do better being with Escondido and Vista and all the unincorporated areas in that area. You know, the idea of kind of a representative representing Encinitas and representing Rainbow is kind of would be very different. One is very rural and one is very high affluent coastal. So if it's possible to move those into with Escondido, that would be great. And then if we need to move if there is as possibility, you know, I agree with Commissioner Akutagawa. And I misspoke. There has been representative on the State Assembly side, but on Congressional and	3	create another opportunity district.
 COMMISSIONER SINAY: I do, but I was trying to step back in case others had something. CHAIR TURNER: Okay. Right now it's just you. Go for it. COMMISSIONER SINAY: Oh, okay. Thank you. CHAIR TURNER: Uh-huh. COMMISSIONER SINAY: And then if we could go up to the north now? So here I still think that Rainbow, Bonsall, Fallbrook do better being with Escondido and Vista and all the unincorporated areas in that area. You know, the idea of kind of a representative representing Encinitas and representing Rainbow is kind of would be very different. One is very rural and one is very high affluent coastal. So if it's possible to move those into with Escondido, that would be great. And then if we need to move if there is as possibility, you know, I agree with Commissioner Akutagawa. And I misspoke. There has been representative on 	4	CHAIR TURNER: Thank you, Commissioner Sinay. Do
 back in case others had something. CHAIR TURNER: Okay. Right now it's just you. Go for it. COMMISSIONER SINAY: Oh, okay. Thank you. CHAIR TURNER: Uh-huh. COMMISSIONER SINAY: And then if we could go up to the north now? So here I still think that Rainbow, Bonsall, Fallbrook do better being with Escondido and Vista and all the unincorporated areas in that area. You know, the idea of kind of a representative representing Encinitas and representing Rainbow is kind of would be very different. One is very rural and one is very high affluent coastal. So if it's possible to move those into with Escondido, that would be great. And then if we need to move if there is as possibility, you know, I agree with Commissioner Akutagawa. And I misspoke. There has been representative on the State Assembly side, but on Congressional and 	5	you have more?
 CHAIR TURNER: Okay. Right now it's just you. Go for it. COMMISSIONER SINAY: Oh, okay. Thank you. CHAIR TURNER: Uh-huh. COMMISSIONER SINAY: And then if we could go up to the north now? So here I still think that Rainbow, Bonsall, Fallbrook do better being with Escondido and Vista and all the unincorporated areas in that area. You know, the idea of kind of a representative representing Encinitas and representing Rainbow is kind of would be very different. One is very rural and one is very high affluent coastal. So if it's possible to move those into with Escondido, that would be great. And then if we need to move if there is as possibility, you know, I agree with Commissioner Akutagawa. And I misspoke. There has been representative on the State Assembly side, but on Congressional and 	6	COMMISSIONER SINAY: I do, but I was trying to step
 for it. COMMISSIONER SINAY: Oh, okay. Thank you. CHAIR TURNER: Uh-huh. COMMISSIONER SINAY: And then if we could go up to the north now? So here I still think that Rainbow, Bonsall, Fallbrook do better being with Escondido and Vista and all the unincorporated areas in that area. You know, the idea of kind of a representative representing Encinitas and representing Rainbow is kind of would be very different. One is very rural and one is very high affluent coastal. So if it's possible to move those into with Escondido, that would be great. And then if we need to move if there is as possibility, you know, I agree with Commissioner Akutagawa. And I misspoke. There has been representative on the State Assembly side, but on Congressional and 	7	back in case others had something.
 10 COMMISSIONER SINAY: Oh, okay. Thank you. 11 CHAIR TURNER: Uh-huh. 12 COMMISSIONER SINAY: And then if we could go up to 13 the north now? So here I still think that Rainbow, 14 Bonsall, Fallbrook do better being with Escondido and 15 Vista and all the unincorporated areas in that area. You 16 know, the idea of kind of a representative representing 17 Encinitas and representing Rainbow is kind of would be 18 very different. One is very rural and one is very high 19 affluent coastal. So if it's possible to move those 20 into with Escondido, that would be great. And then if 21 we need to move if there is as possibility, you know, 22 I agree with Commissioner Akutagawa. 23 And I misspoke. There has been representative on 24 the State Assembly side, but on Congressional and 	8	CHAIR TURNER: Okay. Right now it's just you. Go
11 CHAIR TURNER: Uh-huh. 12 COMMISSIONER SINAY: And then if we could go up to 13 the north now? So here I still think that Rainbow, 14 Bonsall, Fallbrook do better being with Escondido and 15 Vista and all the unincorporated areas in that area. You 16 know, the idea of kind of a representative representing 17 Encinitas and representing Rainbow is kind of would be 18 very different. One is very rural and one is very high 19 affluent coastal. So if it's possible to move those 20 into with Escondido, that would be great. And then if 21 we need to move if there is as possibility, you know, 22 I agree with Commissioner Akutagawa. 23 And I misspoke. There has been representative on 24 the State Assembly side, but on Congressional and	9	for it.
12COMMISSIONER SINAY: And then if we could go up to13the north now? So here I still think that Rainbow,14Bonsall, Fallbrook do better being with Escondido and15Vista and all the unincorporated areas in that area. You16know, the idea of kind of a representative representing17Encinitas and representing Rainbow is kind of would be18very different. One is very rural and one is very high19affluent coastal. So if it's possible to move those20into with Escondido, that would be great. And then if21we need to move if there is as possibility, you know,22I agree with Commissioner Akutagawa.23And I misspoke. There has been representative on24the State Assembly side, but on Congressional and	10	COMMISSIONER SINAY: Oh, okay. Thank you.
13 the north now? So here I still think that Rainbow, 14 Bonsall, Fallbrook do better being with Escondido and 15 Vista and all the unincorporated areas in that area. You 16 know, the idea of kind of a representative representing 17 Encinitas and representing Rainbow is kind of would be 18 very different. One is very rural and one is very high 19 affluent coastal. So if it's possible to move those 20 into with Escondido, that would be great. And then if 21 we need to move if there is as possibility, you know, 22 I agree with Commissioner Akutagawa. 23 And I misspoke. There has been representative on 24 the State Assembly side, but on Congressional and	11	CHAIR TURNER: Uh-huh.
14 Bonsall, Fallbrook do better being with Escondido and 15 Vista and all the unincorporated areas in that area. You 16 know, the idea of kind of a representative representing 17 Encinitas and representing Rainbow is kind of would be 18 very different. One is very rural and one is very high 19 affluent coastal. So if it's possible to move those 20 into with Escondido, that would be great. And then if 21 we need to move if there is as possibility, you know, 22 I agree with Commissioner Akutagawa. 23 And I misspoke. There has been representative on 24 the State Assembly side, but on Congressional and	12	COMMISSIONER SINAY: And then if we could go up to
15 Vista and all the unincorporated areas in that area. You 16 know, the idea of kind of a representative representing 17 Encinitas and representing Rainbow is kind of would be 18 very different. One is very rural and one is very high 19 affluent coastal. So if it's possible to move those 20 into with Escondido, that would be great. And then if 21 we need to move if there is as possibility, you know, 22 I agree with Commissioner Akutagawa. 23 And I misspoke. There has been representative on 24 the State Assembly side, but on Congressional and	13	the north now? So here I still think that Rainbow,
16 know, the idea of kind of a representative representing 17 Encinitas and representing Rainbow is kind of would be 18 very different. One is very rural and one is very high 19 affluent coastal. So if it's possible to move those 20 into with Escondido, that would be great. And then if 21 we need to move if there is as possibility, you know, 22 I agree with Commissioner Akutagawa. 23 And I misspoke. There has been representative on 24 the State Assembly side, but on Congressional and	14	Bonsall, Fallbrook do better being with Escondido and
17 Encinitas and representing Rainbow is kind of would be 18 very different. One is very rural and one is very high 19 affluent coastal. So if it's possible to move those 20 into with Escondido, that would be great. And then if 21 we need to move if there is as possibility, you know, 22 I agree with Commissioner Akutagawa. 23 And I misspoke. There has been representative on 24 the State Assembly side, but on Congressional and	15	Vista and all the unincorporated areas in that area. You
18 very different. One is very rural and one is very high 19 affluent coastal. So if it's possible to move those 20 into with Escondido, that would be great. And then if 21 we need to move if there is as possibility, you know, 22 I agree with Commissioner Akutagawa. 23 And I misspoke. There has been representative on 24 the State Assembly side, but on Congressional and	16	know, the idea of kind of a representative representing
<pre>19 affluent coastal. So if it's possible to move those 20 into with Escondido, that would be great. And then if 21 we need to move if there is as possibility, you know, 22 I agree with Commissioner Akutagawa. 23 And I misspoke. There has been representative on 24 the State Assembly side, but on Congressional and</pre>	17	Encinitas and representing Rainbow is kind of would be
20 into with Escondido, that would be great. And then if 21 we need to move if there is as possibility, you know, 22 I agree with Commissioner Akutagawa. 23 And I misspoke. There has been representative on 24 the State Assembly side, but on Congressional and	18	very different. One is very rural and one is very high
21 we need to move if there is as possibility, you know, 22 I agree with Commissioner Akutagawa. 23 And I misspoke. There has been representative on 24 the State Assembly side, but on Congressional and	19	affluent coastal. So if it's possible to move those
I agree with Commissioner Akutagawa. And I misspoke. There has been representative on the State Assembly side, but on Congressional and	20	into with Escondido, that would be great. And then if
And I misspoke. There has been representative on the State Assembly side, but on Congressional and	21	we need to move if there is as possibility, you know,
24 the State Assembly side, but on Congressional and	22	I agree with Commissioner Akutagawa.
	23	And I misspoke. There has been representative on
25 Congressional as well, where it flip flops between San	24	the State Assembly side, but on Congressional and
	25	Congressional as well, where it flip flops between San



1	Diego and Orange County in this area. Keeping it equal
2	numbers kind of on the coast with Camp Pendleton in the
3	middle, would is always is best. If we do figure
4	out how to move more south, then I would just continue to
5	go instead of moving straight south, I would go from
6	Del Mar, go inland on the 56th, kind of that little
7	triangle that's sticking up there. I would take parts of
8	that.
9	And then the other comment we got, I'm not sure
10	it was the San Diego Country Estate if that can be
11	with with Ramona. That fits. And we got one today
12	that just asked, you know, Jamul is the rural area, but
13	Jamul feels like it's more associated with El Cajon in
14	that area or Spring Valley. So there is an opportunity,
15	if we have the space, to to move. I know that one
16	won't change the CVAP, I don't believe.
17	MR. O'NEILL: Yeah, these are all low population
18	areas?
19	COMMISSIONER SINAY: Yeah.
20	MR. O'NEILL: It's still possible.
21	COMMISSIONER SINAY: So I thank you for letting me
22	chat, everybody.
23	CHAIR TURNER: Well, we appreciate you chatting.
24	Commissioner Akutagawa?
25	COMMISSIONER AKUTAGAWA: Yeah. Can I want to ask

1	Commissioner Sinay a question. In terms of that south OC
2	North San Diego, you said something about a triangle.
3	Are you talking about moving Del Mar into the SD Coast
4	visualization? Is that what you're saying?
5	COMMISSIONER SINAY: I believe they're already in
6	there. Del Mar's already in there. But if the San if
7	the Orange County parts keeps if we need to go further
8	south, because Orange County is going further south, then
9	we can go inland.
10	COMMISSIONER AKUTAGAWA: Yeah. I think Del Mar is
11	part of the South Orange County North San Diego are
12	you trying to say
13	COMMISSIONER SINAY: Okay. I'm sorry. No, that
14	was my the conversation I was having thank you,
15	sorry was to expand north if we need to go further
16	south from the north, then don't go south, but go inland
17	at that point.
18	MR. O'NEILL: One
19	COMMISSIONER SINAY: But Del Mar can go either way.
20	MR. O'NEILL: One clarifying question I would just
21	have is in this visualization, Vista is split between
22	these two just visualizations
23	COMMISSIONER SINAY: Yes, thank you for reminding
24	me.
25	MR. O'NEILL: we've have gotten different



1	testimony on where Vista ought to go. But if you have a
2	preference about keeping it more with one or the other.
3	Could you
4	COMMISSIONER SINAY: You know, that's a great
5	question. I would almost I think we if we asked
6	everybody in Vista, we'd probably get a 50/50 response.
7	They're very connected to Oceanside and then parts are
8	very connected to Carlsbad and San Marcos. I tend to
9	want to say connect them with Oceanside, just to give
10	Oceanside's kind of different from Carlsbad and
11	Encinitas, and so that would allow that would kind of
12	balance the district a little bit. So that would it's
13	just my guess, but I'm sure we'll get some calls.
14	MR. O'NEILL: Thank you.
15	COMMISSIONER AKUTAGAWA: I guess yeah. And
16	that's why I wanted to ask the question. So I'd like to
17	suggest to your point, Commissioner Sinay, I was going to
18	ask if we can move originally, I was going to ask if
19	we can move Encinitas down going south to the San Diego
20	coast visualization, because the South OC North San Diego
21	has more to give, in terms of its overpopulation, and the
22	San Diego coast has a little bit less population. But I
23	do hear what you're saying.
24	Carlsbad, to me, is kind of like that middle ground,
25	where it's kind of Camp Pendleton, but not Camp



1	Pendleton, and it's more San Diego, but it's not really
2	San Diego. It's very north county.
3	COMMISSIONER SINAY: So what I would say is if
4	you're going to well, Del Mar, Solana Beach, Ranchero,
5	Santa Fe, Encinitas, and Carlsbad are all one school
6	district, and there is a lot of moving between all of
7	them, especially along the coast; Del Mar, Solana Beach,
8	Encinitas, and South Carlsbad. So South Carlsbad is
9	different than North Carlsbad. If you were going to add
10	anything, I would start with Del Mar. I mean the closer
11	you are to the City of San Diego, the more connection you
12	have with the city of San Diego. If you were to put
13	Solana Beach or Encinitas with the city of San Diego,
14	they would say we would move we moved, appear to be,
15	away from the city if Encinitas. I mean from the city of
16	San Diego.
17	COMMISSIONER AKUTAGAWA: Kind of like what we see in
18	Orange County.
19	COMMISSIONER SINAY: Yeah. So Del Mar is kind of
20	the right next to Del Mar is still the city of San
21	Diego, but so I would start from the southern tip
22	going up, if I'm answering your question.
23	COMMISSIONER AKUTAGAWA: Okay. So all right.
24	John, is that enough? I was because I was going to
25	suggest and if you took Carlsbad to Del Mar, then you



	LJZ
1	could add all of Vista to Oceanside, and I think the
2	population numbers wouldn't be it would still kind of
3	be close to balancing out. So John, are we good enough
4	for you to move forward?
5	MR. O'NEILL: Yep. I feel good.
6	CHAIR TURNER: Okay.
7	COMMISSIONER AKUTAGAWA: Chair, one last the last
8	one. This is about the Brea area. Again, I just want to
9	note, again, we continue to get testimony about the
10	inclusion of Hacienda Heights with Rowland Heights, and I
11	don't see them included in this particular visualization.
12	Sorry. I'm just trying to get to that page. So I wanted
13	to just note if we could look at that. I know that we
14	also talked about restructuring some of those
15	visualizations in the San Gabriel Valley, but I know that
16	people were very clear that Hacienda Heights, Rowland
17	Heights, and Diamond Bar are all interconnected together
18	and that they wanted to stay together.
19	And with that said, if it helps La Habra Heights,
20	which is that little pink corner there down, yeah,
21	between Hacienda Heights and Rowland Heights, I don't
22	know if it helps to include them or if it's I think
23	they're also one of those that can kind of go either way.
24	But I just want to just note that we received quite a bit
25	of testimony around Hacienda Heights being together with

ecribers

1 Rowland Heights and Diamond Bar. Thank you.

2 CHAIR TURNER: Very helpful. Thank you. Thank you for that. So where we are currently -- thank you, John. 3 4 Where we are currently, is we're going to move now for a 5 general overview of the Senate. And I keep stretching -or stressing general overview. The line drawers at this 6 7 point, they've heard a lot of -- not me. Not me. The line drawers or mappers have heard a lot of feedback from 8 9 us, some of which has shifted, based on what we've 10 previously said, therefore, is not in alignment with the 11 current visualizations, even for our Senate. And for 12 sure, our mappers will need to go back and work together. 13 John will not be able to do his work outside of Jamie, 14 outside of Jamie working with Kennedy, outside of Kennedy 15 working with Tamina. They're going to try and put 16 together what we've said for our One California to make 17 it match together like the perfect puzzle that it will 18 be. 19 So at this time, for the Senate Area Commissioners, the mappers are going to give us general overview of what

20 the mappers are going to give us general overview of what 21 they've heard. We will not be able to see it. They're 22 going to tell us what they're going to be attempting for 23 the Senate in each of the areas. And if there's 24 something drastically different that we want a name for 25 them, we can do that so that they can start this process





1 of changing the visualization so that we'll have 2 something viable and something that's solid -- a little 3 more solid for next week. 4 And so we can start -- we'll start with Tamina. I 5 see black pants. We'll start with Tamina and work our

way down. So commissioners, we're listening and taking

7 notes at this point. Thank you.

6

MS. ALON: Good afternoon, commissioners. 8 For the 9 court reporter, I am Tamina Alon, not Karin Mac Donald, 10 but I'm now putting up my screen, so I appear on Zoom as 11 Karin right now. I'm going to review the -- a couple of 12 themes that I'll be looking at for the Senate -- for the 13 north -- for the coastal areas, that you have given me 14 direction in your feedback during Congress and Assembly. 15 So I'm going to be looking at keeping the Humboldt, 16 Karaoke, and Siskiyou Karaoke tribal lands together and 17 using the Humboldt square instead of taking half of 18 Siskiyou County. I'm going to be looking at keeping the 19 north coast together from Del North south through Sonoma 20 and/or Marin, but not including Lake, keeping Lake 21 together with Napa and the wine and agricultural areas, 22 reducing the Santa Rosa split, keeping Yolo with East 2.3 Solano and the delta areas.

For the East Bay, I will be looking at keepingOakland whole, looking at the Sacramento Delta area and





cribers

1	the Tri-Valley up to San Ramon. I will be not I
2	will be looking at not crossing the Oakland Hills. I
3	will be looking at keeping San Mateo with San Mateo
4	cities within San Mateo County, instead of going down the
5	coastline, Santa Cruz with the city of Los Gatos and to
6	take that trade moving the line near Redwood City a
7	little bit to north to accommodate for that population.
8	I'll be looking at moving Arroyo Grande north with San
9	Luis Obispo County and moving Montecito with Santa
10	Barbara County and trading Moorpark and Somis if that is
11	required. I'll be looking at keeping Calabasas with the
12	Ventura area and keeping Santa Barbara and Ventura
13	Islands together.
14	CHAIR TURNER: Thank you, Tamina. Karin, were you
15	going to add something?
16	MS. MAC DONALD: No.
17	CHAIR TURNER: Okay. Thank you. Are there
18	reactions to what we've just heard before we move to the
19	next section or something that we believe at a high level
20	was is off or different or missed? We just have two
21	hands, Commissioner Fernandez and Commissioner Andersen.
22	COMMISSIONER FERNANDEZ: Yes. Thank you, Chair.
23	Tamina, I think you said and I did change it this
24	morning, so I'm going to apologize for that. I think you
25	mentioned Yolo with East Solano, and my new direction



1	today was Yolo with all of Solano. And it's needed for
2	numbers and to include the delta areas, the northern
3	delta areas and to go into Napa and/or Calusa, yeah, in
4	terms of numbers needed.
5	CHAIR TURNER: Thank you.
6	COMMISSIONER FERNANDEZ: Thank you.
7	CHAIR TURNER: Commissioner Andersen?
8	COMMISSIONER ANDERSEN: Yeah, thank you. In terms
9	of now this is Senate considerations; is that correct?
10	CHAIR TURNER: That's right.
11	COMMISSIONER ANDERSEN: Okay. And the Sonoma Wine
12	Country, the Lake you know, the Wine Country of
13	Sonoma, Wine Country of Lake, Napa, and the little
14	portion of the Wine County of Yolo we were talking about,
15	that remains the other the and then that fits in
16	with what Commissioner Fernandez was saying about the
17	Yolo, Solano, and the Delta. I think though Vallejo has
18	to be cut out of Solano just because of population for a
19	Senate district. And I think that could go up into the
20	portion of the Napa Sonoma or more it might go down
21	with the out to Bay Point area.
22	Then for Senate districts, it was a long you did
23	mention following the hills the East Bay hills
24	respecting the ridge there. Yeah. And then so going
25	along the bay there. But then I don't believe I heard



	157
1	the other area would be the Tri-City.
2	CHAIR TURNER: She mentioned it.
3	COMMISSIONER FERNANDEZ: I did.
4	COMMISSIONER ANDERSEN: Well, okay. And I missed
5	that one. Great. Thank you.
6	CHAIR TURNER: Commissioner Yee?
7	COMMISSIONER YEE: Yes, in the Tri-Valley area, I
8	think you mentioned, Tamina, going up to San Ramon. If
9	at all possible, it would be good to go all the way up to
10	Danville, I think. That's usually considered part of the
11	Tri-Valley. But I know population may not allow.
12	CHAIR TURNER: Thank you, Commissioner Yee. Tamina,
13	thank you.
14	MS. ALON: Thank you, Commissioner.
15	CHAIR TURNER: Kennedy? Okay. And at this time,
16	Kennedy will give us a high level of what she's heard
17	from us for Senate what she will attempt based on new
18	direction that we gave for Senate. Thank you.
19	MS. WILSON: Thank you, Chair. So I will start in
20	the north. We have Tamina going over Siskiyou and taking
21	Humboldt instead of slicing Siskiyou, removing Yolo from
22	the north and making sure to keep Butte, Sutter, and Yuba
23	together, working to keep this is now moving over to
24	the eastern side. We would work to keep Sierra Nevada,
25	Placer, El Dorado together, keeping Calaveras, Tuolumne,



1	possibly Mariposa together. And then moving into
2	Sacramento, moving Folsom, Rancho Murrieta out over to
3	the eastern side, removing West Sacramento from
4	Sacramento, if necessary. Keeping out Grove with parts
5	of Sacramento. Keeping Stockton whole, moving Mountain
6	House and Tracy back into San Joaquin area, keeping those
7	more inland than going out. Moving down working to keep
8	Merced whole, moving into Fresno, trying to minimize
9	splits in the city of Fresno and the country of Fresno,
10	keeping together trying to keep together neighborhoods
11	of Sunnyside, West Park, Southwest Fresno, Northwest
12	Fresno, Old Fig Gardena and then keeping Northeast and
13	Clovis together. Then working with the VRA lawyers to
14	try to reconfigure what we can in this area, as well.
15	I trying to get rid of the curl.
16	CHAIR TURNER: I'll just comment. I love that
17	direction and what you're going to attempt, and
18	hopefully, you're successful with it. Beautiful. Seeing
19	no hands, we're going to move to Jamie.
20	COMMISSIONER ANDERSEN: Sorry. Could I before
21	that, the idea of keeping Merced whole, I don't believe
22	that it was looked at going those VRA districts, keeping
23	them compact where possible. It doesn't necessarily mean
24	that you had to keep Merced whole if just in terms of
25	compactness. Thank you.

CHAIR TURNER: Thank you for that addition. We're
 ready, Jamie, thank you.

3	MS. CLARK: Thank you. For Assembly, there really
4	wasn't a ton of big direction, and so just sort of based
5	on today, sort of continuing the direction to keep the
6	Boyle Heights, Lincoln Heights, El Sereno, East Los
7	Angeles area together in the San Gabriel Valley, seems
8	like the direction is now to look at more north to south
9	orientations for districts. Of course, continue to work
10	with the VRA team on that area specifically, as well as
11	other areas of L.A. and to, of course, look at Latino
12	populations, as well as respecting Asian COIs and COIs
13	from black communities in Los Angeles counties, as well.
14	CHAIR TURNER: Sorry, I hit the wrong button, and
15	lost almost lost my Commissioner Akutagawa?
16	COMMISSIONER AKUTAGAWA: And just for clarification,
17	are you just talking about just the L.A. area or are you
18	also speaking about the entirety that includes like
19	Antelope Valley and some of those other areas and the
20	South Bay?
21	MS. CLARK: I was that was sort of a general
22	overview for L.A. County. Those are really big changes.
23	And in terms of like Antelope Valley, yeah, I can
24	definitely look at trying to not include areas of San
25	Fernando Valley. And South Bay, it was like movement

www.escribers.net | 800-257-0885

cribers


1	different direction with movement, in terms of like
2	Gardena and Hawthorne or Englewood, Gardena, and
3	Torrance, potentially splitting Torrance. I think a lot
4	of that would maybe be driven by potential VRA areas, so
5	going to definitely try and iron those out first, and
6	then move on to other areas of Los Angeles County.
7	COMMISSIONER AKUTAGAWA: Okay. I Okay. Thank
8	you. I I'm two things. One, can I just also say
9	that as you're looking at some of these Senate districts,
10	there were some odd combinations, like, for example,
11	there was say it says SDNELA, which is it looks
12	like it includes some of the more affluent parts of L.A.,
13	along with like all the way down to Bell, which was a
14	little odd. And you already acknowledged the one in the
15	Antelope Valley. It just kind of dips down into the San
16	Fernando Valley, which was also weird. Clarification
17	question for you. This the South Robertson
18	neighborhood council, because it's hard to see on the
19	map, does that include Century City?
20	MS. CLARK: So just to clarify, for the Senate
21	visualization, it's Antelope Valley and Victor Valley
22	together, which was a request from the commission from
23	last time and that it doesn't no part of Corrin County
24	like dips into
25	COMMISSIONER AKUTAGAWA: Oh, I'm sorry.

1 MS. CLARK: Antelope Valley. 2 COMMISSIONER AKUTAGAWA: My mistake. I mean the 3 Santa Clarita Valley; it dips into the San Fernando 4 Valley. It's SC VS 5 MS. CLARK: Yeah. 6 COMMISSIONER AKUTAGAWA: And that's the one that 7 you're talking about that you would 8 MS. CLARK: This was I guess I was just talking 9 about general direction that I received 10 COMMISSIONER AKUTAGAWA: Yeah, so 11 MS. CLARK: today so far. 12 COMMISSIONER AKUTAGAWA: Thank you. 13 CHAIR TURNER: Thank you. And we and yes. And 14 we do recognize that a lot of this is new information 15 that's received, and so we're wanting to give general. 16 But what you're doing, Commissioner Akutagawa is to make 17 comMISSIONER AKUTAGAWA: Yes. I just 20 CHAIR TURNER: Okay. 21 COMMISSIONER AKUTAGAWA: Yes. I just want to also 22 COMMISSIONER AKUTAGAWA: Yeah, I just want to also 23 point ask that question. Is South does South 24 CHAIR TURNER: Or just say if you want it		
 3 Santa Clarita Valley; it dips into the San Fernando 4 Valley. It's SC VS 5 MS. CLARK: Yeah. 6 COMMISSIONER AKUTAGAWA: And that's the one that 7 you're talking about that you would 8 MS. CLARK: This was I guess I was just talking 9 about general direction that I received 10 COMMISSIONER AKUTAGAWA: Yeah, so 11 MS. CLARK: today so far. 12 COMMISSIONER AKUTAGAWA: Thank you. 13 CHAIR TURNER: Thank you. And we and yes. And 14 we do recognize that a lot of this is new information 15 that's received, and so we're wanting to give general. 16 But what you're doing, Commissioner Akutagawa is to make 17 sure in the new generalization that that's not missed, 18 right? 19 COMMISSIONER AKUTAGAWA: Yes. I just 20 CHAIR TURNER: Okay. 21 COMMISSIONER AKUTAGAWA: Yeah, I just want to also 22 point ask that question. Is South does South 23 Robertson neighborhood council include Century City? 24 CHAIR TURNER: Or just say if you want it included, 	1	MS. CLARK: Antelope Valley.
 Valley. It's SC VS MS. CLARK: Yeah. COMMISSIONER AKUTAGAWA: And that's the one that you're talking about that you would MS. CLARK: This was I guess I was just talking about general direction that I received COMMISSIONER AKUTAGAWA: Yeah, so MS. CLARK: today so far. COMMISSIONER AKUTAGAWA: Thank you. CHAIR TURNER: Thank you. And we and yes. And we do recognize that a lot of this is new information that's received, and so we're wanting to give general. But what you're doing, Commissioner Akutagawa is to make sure in the new generalization that that's not missed, right? COMMISSIONER AKUTAGAWA: Yes. I just CHAIR TURNER: Okay. COMMISSIONER AKUTAGAWA: Yeah, I just want to also point ask that question. Is South does South Robertson neighborhood council include Century City? CHAIR TURNER: Or just say if you want it included, 	2	COMMISSIONER AKUTAGAWA: My mistake. I mean the
5 MS. CLARK: Yeah. 6 COMMISSIONER AKUTAGAWA: And that's the one that 7 you're talking about that you would 8 MS. CLARK: This was I guess I was just talking 9 about general direction that I received 10 COMMISSIONER AKUTAGAWA: Yeah, so 11 MS. CLARK: today so far. 12 COMMISSIONER AKUTAGAWA: Thank you. 13 CHAIR TURNER: Thank you. And we and yes. And 14 we do recognize that a lot of this is new information 15 that's received, and so we're wanting to give general. 16 But what you're doing, Commissioner Akutagawa is to make 17 sure in the new generalization that that's not missed, 18 right? 19 COMMISSIONER AKUTAGAWA: Yes. I just 20 CHAIR TURNER: Okay. 21 COMMISSIONER AKUTAGAWA: Yeah, I just want to also 22 point ask that question. Is South does South 23 Robertson neighborhood council include Century City? 24 CHAIR TURNER: Or just say if you want it included,	3	Santa Clarita Valley; it dips into the San Fernando
 COMMISSIONER AKUTAGAWA: And that's the one that you're talking about that you would MS. CLARK: This was I guess I was just talking about general direction that I received COMMISSIONER AKUTAGAWA: Yeah, so MS. CLARK: today so far. COMMISSIONER AKUTAGAWA: Thank you. CHAIR TURNER: Thank you. And we and yes. And we do recognize that a lot of this is new information that's received, and so we're wanting to give general. But what you're doing, Commissioner Akutagawa is to make sure in the new generalization that that's not missed, right? COMMISSIONER AKUTAGAWA: Yes. I just CHAIR TURNER: Okay. COMMISSIONER AKUTAGAWA: Yeah, I just want to also point ask that question. Is South does South Robertson neighborhood council include Century City? CHAIR TURNER: Or just say if you want it included, 	4	Valley. It's SC VS
 you're talking about that you would MS. CLARK: This was I guess I was just talking about general direction that I received COMMISSIONER AKUTAGAWA: Yeah, so MS. CLARK: today so far. COMMISSIONER AKUTAGAWA: Thank you. CHAIR TURNER: Thank you. And we and yes. And we do recognize that a lot of this is new information that's received, and so we're wanting to give general. But what you're doing, Commissioner Akutagawa is to make sure in the new generalization that that's not missed, right? COMMISSIONER AKUTAGAWA: Yes. I just CHAIR TURNER: Okay. COMMISSIONER AKUTAGAWA: Yeah, I just want to also point ask that question. Is South does South Robertson neighborhood council include Century City? CHAIR TURNER: Or just say if you want it included, 	5	MS. CLARK: Yeah.
 MS. CLARK: This was I guess I was just talking about general direction that I received COMMISSIONER AKUTAGAWA: Yeah, so MS. CLARK: today so far. COMMISSIONER AKUTAGAWA: Thank you. CHAIR TURNER: Thank you. And we and yes. And we do recognize that a lot of this is new information that's received, and so we're wanting to give general. But what you're doing, Commissioner Akutagawa is to make sure in the new generalization that that's not missed, right? COMMISSIONER AKUTAGAWA: Yes. I just CHAIR TURNER: Okay. COMMISSIONER AKUTAGAWA: Yeah, I just want to also point ask that question. Is South does South Robertson neighborhood council include Century City? CHAIR TURNER: Or just say if you want it included, 	6	COMMISSIONER AKUTAGAWA: And that's the one that
 about general direction that I received COMMISSIONER AKUTAGAWA: Yeah, so MS. CLARK: today so far. COMMISSIONER AKUTAGAWA: Thank you. CHAIR TURNER: Thank you. And we and yes. And we do recognize that a lot of this is new information that's received, and so we're wanting to give general. But what you're doing, Commissioner Akutagawa is to make sure in the new generalization that that's not missed, right? COMMISSIONER AKUTAGAWA: Yes. I just CHAIR TURNER: Okay. COMMISSIONER AKUTAGAWA: Yeah, I just want to also point ask that question. Is South does South Robertson neighborhood council include Century City? CHAIR TURNER: Or just say if you want it included, 	7	you're talking about that you would
 10 COMMISSIONER AKUTAGAWA: Yeah, so 11 MS. CLARK: today so far. 12 COMMISSIONER AKUTAGAWA: Thank you. 13 CHAIR TURNER: Thank you. And we and yes. And 14 we do recognize that a lot of this is new information 15 that's received, and so we're wanting to give general. 16 But what you're doing, Commissioner Akutagawa is to make 17 sure in the new generalization that that's not missed, 18 right? 19 COMMISSIONER AKUTAGAWA: Yes. I just 20 CHAIR TURNER: Okay. 21 COMMISSIONER AKUTAGAWA: Yeah, I just want to also 22 point ask that question. Is South does South 23 Robertson neighborhood council include Century City? 24 CHAIR TURNER: Or just say if you want it included, 	8	MS. CLARK: This was I guess I was just talking
 MS. CLARK: today so far. COMMISSIONER AKUTAGAWA: Thank you. CHAIR TURNER: Thank you. And we and yes. And we do recognize that a lot of this is new information that's received, and so we're wanting to give general. But what you're doing, Commissioner Akutagawa is to make sure in the new generalization that that's not missed, right? COMMISSIONER AKUTAGAWA: Yes. I just CHAIR TURNER: Okay. COMMISSIONER AKUTAGAWA: Yeah, I just want to also point ask that question. Is South does South Robertson neighborhood council include Century City? CHAIR TURNER: Or just say if you want it included, 	9	about general direction that I received
12COMMISSIONER AKUTAGAWA: Thank you.13CHAIR TURNER: Thank you. And we and yes. And14we do recognize that a lot of this is new information15that's received, and so we're wanting to give general.16But what you're doing, Commissioner Akutagawa is to make17sure in the new generalization that that's not missed,18right?19COMMISSIONER AKUTAGAWA: Yes. I just20CHAIR TURNER: Okay.21COMMISSIONER AKUTAGAWA: Yeah, I just want to also22point ask that question. Is South does South23Robertson neighborhood council include Century City?24CHAIR TURNER: Or just say if you want it included,	10	COMMISSIONER AKUTAGAWA: Yeah, so
 CHAIR TURNER: Thank you. And we and yes. And we do recognize that a lot of this is new information that's received, and so we're wanting to give general. But what you're doing, Commissioner Akutagawa is to make sure in the new generalization that that's not missed, right? COMMISSIONER AKUTAGAWA: Yes. I just CHAIR TURNER: Okay. COMMISSIONER AKUTAGAWA: Yeah, I just want to also point ask that question. Is South does South Robertson neighborhood council include Century City? CHAIR TURNER: Or just say if you want it included, 	11	MS. CLARK: today so far.
<pre>14 we do recognize that a lot of this is new information 15 that's received, and so we're wanting to give general. 16 But what you're doing, Commissioner Akutagawa is to make 17 sure in the new generalization that that's not missed, 18 right? 19 COMMISSIONER AKUTAGAWA: Yes. I just 20 CHAIR TURNER: Okay. 21 COMMISSIONER AKUTAGAWA: Yeah, I just want to also 22 point ask that question. Is South does South 23 Robertson neighborhood council include Century City? 24 CHAIR TURNER: Or just say if you want it included,</pre>	12	COMMISSIONER AKUTAGAWA: Thank you.
15 that's received, and so we're wanting to give general. 16 But what you're doing, Commissioner Akutagawa is to make 17 sure in the new generalization that that's not missed, 18 right? 19 COMMISSIONER AKUTAGAWA: Yes. I just 20 CHAIR TURNER: Okay. 21 COMMISSIONER AKUTAGAWA: Yeah, I just want to also 22 point ask that question. Is South does South 23 Robertson neighborhood council include Century City? 24 CHAIR TURNER: Or just say if you want it included,	13	CHAIR TURNER: Thank you. And we and yes. And
But what you're doing, Commissioner Akutagawa is to make sure in the new generalization that that's not missed, right? COMMISSIONER AKUTAGAWA: Yes. I just CHAIR TURNER: Okay. COMMISSIONER AKUTAGAWA: Yeah, I just want to also point ask that question. Is South does South Robertson neighborhood council include Century City? CHAIR TURNER: Or just say if you want it included,	14	we do recognize that a lot of this is new information
<pre>17 sure in the new generalization that that's not missed, 18 right? 19 COMMISSIONER AKUTAGAWA: Yes. I just 20 CHAIR TURNER: Okay. 21 COMMISSIONER AKUTAGAWA: Yeah, I just want to also 22 point ask that question. Is South does South 23 Robertson neighborhood council include Century City? 24 CHAIR TURNER: Or just say if you want it included,</pre>	15	that's received, and so we're wanting to give general.
<pre>18 right? 19 COMMISSIONER AKUTAGAWA: Yes. I just 20 CHAIR TURNER: Okay. 21 COMMISSIONER AKUTAGAWA: Yeah, I just want to also 22 point ask that question. Is South does South 23 Robertson neighborhood council include Century City? 24 CHAIR TURNER: Or just say if you want it included,</pre>	16	But what you're doing, Commissioner Akutagawa is to make
19 COMMISSIONER AKUTAGAWA: Yes. I just 20 CHAIR TURNER: Okay. 21 COMMISSIONER AKUTAGAWA: Yeah, I just want to also 22 point ask that question. Is South does South 23 Robertson neighborhood council include Century City? 24 CHAIR TURNER: Or just say if you want it included,	17	sure in the new generalization that that's not missed,
20 CHAIR TURNER: Okay. 21 COMMISSIONER AKUTAGAWA: Yeah, I just want to also 22 point ask that question. Is South does South 23 Robertson neighborhood council include Century City? 24 CHAIR TURNER: Or just say if you want it included,	18	right?
21 COMMISSIONER AKUTAGAWA: Yeah, I just want to also 22 point ask that question. Is South does South 23 Robertson neighborhood council include Century City? 24 CHAIR TURNER: Or just say if you want it included,	19	COMMISSIONER AKUTAGAWA: Yes. I just
<pre>22 point ask that question. Is South does South 23 Robertson neighborhood council include Century City? 24 CHAIR TURNER: Or just say if you want it included,</pre>	20	CHAIR TURNER: Okay.
23 Robertson neighborhood council include Century City? 24 CHAIR TURNER: Or just say if you want it included,	21	COMMISSIONER AKUTAGAWA: Yeah, I just want to also
24 CHAIR TURNER: Or just say if you want it included,	22	point ask that question. Is South does South
	23	Robertson neighborhood council include Century City?
25 just name that for them.	24	CHAIR TURNER: Or just say if you want it included,
	25	just name that for them.

1 COMMISSIONER AKUTAGAWA: Actually, I would prefer to 2 exclude the Westside Neighborhood Council. And if South Robertson does include Century City, I would like to see 3 4 that removed. I think it does not -- it does not align 5 with the remainder of that west of 110 visualization. MS. CLARK: And you would rather have it go with --6 7 COMMISSIONER AKUTAGAWA: I think it would be better suited with the L.A. Bay --8 9 MS. CLARK: Okay. Yeah. With the Beverly Hills. 10 COMMISSIONER AKUTAGAWA: The L.A. Bay Area is what I think is what it's called. And I think the other 11 12 conversations you already heard about the San Gabriel 13 Valley and East L.A., so thank you. 14 CHAIR TURNER: Commissioner Andersen? 15 COMMISSIONER ANDERSEN: Yeah, thank you. I just 16 wanted to make sure, as you're looking at the potential 17 VRA districts, that we also have a consideration of the 18 historically African American district -- historic 19 districts in terms of making sure can they be opportunity 20 districts in that area -- in that section. 21 CHAIR TURNER: Thank you. 22 COMMISSIONER ANDERSEN: Thank you. 23 MS. CLARK: And I guess I -- just a general point of 24 clarification is that last week the San Fran -- San 25 Gabriel Valley area, I did receive direction to have the



1	districts more oriented east to west, and today that was
2	very different, and the direction I got was north to
3	south. So just I guess, wondering if what the
4	thoughts are on that.
5	CHAIR TURNER: Commissioner Sinay?
6	COMMISSIONER SINAY: I don't I wasn't going to
7	speak to that one.
8	CHAIR TURNER: Okay. Commissioner Vasquez, were you
9	going to speak to that or Commissioner Vasquez, and we'll
10	come back to you, Sinay?
11	COMMISSIONER VASQUEZ: Yes. Today I think there was
12	some north-south in discussing East L.A. as an anchor,
13	but that it East L.A that was because East L.A.
14	and the areas and it that we were asking to be included
15	in East L.A. as an anchor are not considered part of the
16	San Gabriel Valley. And so the east I think the east
17	to west version of a San Gabriel Valley district that
18	starts really at Alhambra and goes east potentially,
19	again, picking up some of the foothill communities but
20	not all of the foothill communities for population, I
21	think it's directing I think the feedback today was
22	attempting to direct what is currently visualized as San
23	Gabriel Valley directing that east.
24	So picking up also then Hacienda Heights, Rowland
25	Heights, Diamond Bar, et cetera what we we just would



1	like, at least what I understood, is that we'd like
2	really that whole visualization move shifted east as what
3	we consider the San Gabriel Valley. Is that helpful?
4	Does that answer your question?
5	MS. CLARK: Kind of.
6	COMMISSIONER VASQUEZ: MS. CLARK: So I guess last
7	week there seemed to be interest in having those
8	visualizations be more like very east to west. Right now
9	they're sort of next right next to each other. And
10	last week there was interest in like a very two very
11	east to west districts. And that was that is not the
12	direction I received today. So just wondering for Senate
13	to explore keep exploring it east to west. That's how
14	this visualization is. It's very east to west oriented
15	visualizations today, and I guess, wondering if I should
16	make that north to south instead.
17	MS. CLARK: I would if I'm trying if I'm
18	synthesizing in my brain, everything I've heard about the
19	San Gabriel Valley, it may be that it is the VRA
20	considerations are so fine-tuned, when it comes to
21	Assembly districts that, we may have sort of different
22	but much differently oriented maps in the same area for
23	Senate and Congressional, just because those have to have
24	more population.
25	So I would bifurcate sort of the feedback that we

1	have given around Assembly and sort of set that aside for
2	those particular maps and then move forward with Senate
3	and Congressional districts as another set of feedback,
4	if that's helpful.
5	COMMISSIONER VASQUEZ: Right. Thank you. Yes.
6	CHAIR TURNER: Thank you. Trying to see where the
7	hands were normalized. There we go. Commissioner Sinay?
8	COMMISSIONER SINAY: Thank you. I ask this every
9	time, but I'm going to ask it again. Regarding Long
10	Beach. We haven't even talked about Long Beach today,
11	but it has come up in a lot of the some of the
12	comments that we received. Keeping Long Beach whole, is
13	that keeping us from exploring additional opportunity
14	districts or VRA districts?
15	MS. CLARK: I think the short answer is no, not
16	really. No.
17	COMMISSIONER SINAY: What's that?
18	MS. CLARK: Yeah, and we can take a look, of course.
19	COMMISSIONER SINAY: Thank you.
20	CHAIR TURNER: Commissioner Akutagawa?
21	COMMISSIONER AKUTAGAWA: Sorry. Wanted to just
22	respond to your question, Jamie. And I would agree with
23	what Commissioner Vasquez said about the bifurcation. In
24	terms of the Assembly districts being smaller, we could
25	make a much more easily created east-west district. So



1 you have the East San Gabriel Valley and the West San 2 Gabriel Valley. And I think that that worked in that 3 east-west kind of direction.

4 I think given the numbers, she as has also stated, 5 it does become a little bit more complicated. I think looking at -- I guess, looking at some of the -- both the 6 7 COI testimony as well as just also, you know, just 8 understanding the cities that are together -- and we've 9 heard that cities like Alhambra, Monterey Park, San 10 Gabriel, Rosemead, in particular, should be kept together 11 or we've heard -- we've seen testimony around that. Ι 12 would also -- and I think this is where it gets tricky. 13 And Commissioner Vasquez also brought this up too. Areas 14 like San Marino and Arcadia are much more affluent than 15 say the areas like Alhambra or Monterrey Park or even San 16 Gabriel and most definitely Rosemead. And so -- yet 17 there are some common interests in term of the shops and 18 the shopping that goes on, the eating places, the kind of 19 cultural activities that also go on in some of those 20 areas.

21 So I think there's a visualization for foothill 22 districts, and I think pulling some of those not right at 23 the foothills cities maybe into this visualization may 24 help. I would also say that cities that go east of the 25 605, as you get further north, like Irwin Gale, Azusa,



1	Glendora, San Dimas, are fairly different, but I think
2	as as you look at having to expand, I would actually
3	recommend that you look not as far as the 210, but
4	perhaps in up to the Valley Boulevard in that area and
5	then you and you look further south.
6	Because along that San Gabriel Valley District, as
7	you get into like La Puente, as you get into Valinda,
8	West Covina, those are also all areas that have a lot of
9	alignment with that larger community, so I don't know
10	if it's kind of like a more of a big rectangle, I
11	guess. So you're kind of expanding up and down and then
12	also to the side. So it looks more like a yeah, a big
13	rectangle. I don't know if that helps you.
14	But stopping at Hacienda Heights, because, again,
15	referring to the COI testimony, I think that's where
16	there's a request to then keep that more to the east with
17	Rowland Heights and Diamond Bar.
18	CHAIR TURNER: Thank you. Commissioner Sinay?
19	COMMISSIONER SINAY: I just want to say first of
20	all, I want to thank the public, because they are
21	submitting a lot of really good thinking around the
22	visualizations, and some of the areas that we've been
23	struggling with a little bit, they have been submitting
24	input. So I hope that we all of us commissioners can
25	find nooks of time to read though them. But also, line



	TOO
1	drawers are stuck, there are some more communities of
2	interest that some visualization comments are really
3	strong.
4	CHAIR TURNER: Thank you for that. And I just
5	wanted to add, beyond finding time at the end to read
6	through, they are actually popping up right as you're
7	submitting them. So we are seeing them live in real time
8	and making adjustments and comments based on what we're
9	seeing. So I did want to name that as well.
10	Commissioner Akutagawa?
11	COMMISSIONER AKUTAGAWA: Okay. So I want to say to
12	the mappers to the line drawers, I'm excited to see
13	what you're going to do with missed John. John?
14	MR. O'NEILL: Based on all the commission guidance,
15	you love my districts. You don't want any changes to the
16	State Senate? So we could just skip this.
17	CHAIR TURNER: No.
18	MR. O'NEILL: No, no, no. I can, of course talk
19	about the State Senate visualizations. Starting off
20	oh, I need to start my video. Starting off just to the
21	north, Jamie touched on this, but there was an Antelope
22	Valley, Victor Valley, potential configuration. That's
23	something where it would just be good to know from the
24	commission if in broad terms that's something that you
25	would like of if you'd prefer that we go back to not



1 having something like that.

2	Some general guidance I received from the
3	commissioner, which you asked to share with the rest of
4	the map drawers was to make sure that in drawing
5	boundaries around the rural cities to be going in and out
6	farther to try and take in some of the surrounding
7	unincorporated areas that are associated with those
8	cities, shifting to the south with some of the potential
9	VRA area districts with the there's one area around
10	San Bernadino Riverside and some of the communities to
11	the south there which continues to include Grand Terrace.
12	This would be another question for the
13	commissioners. I could have a go at excluding Grand
14	Terrace from that based on some of the community of
15	interest requests and Commissioner Kennedy's requests for
16	some of the other districts. But that would make for a
17	very, very narrow neck between the Riverside and San
18	Bernardino portions following the western portion of
19	Colton.
20	In terms of some of the areas farther to the south,
21	this configuration also features a southern Orange
22	County, northern San Diego district, which is heavily
23	weighted to the San Diego portion. Commissioners
24	generally expressed a preference to take a look there in
25	terms of whether it would be possible to either have a

www.escribers.net | 800-257-0885

e

cribers

district that's more balanced between the San Diego and Orange County portions or to be maintaining a bit of a harder line there between San Diego and Orange County. In this case just given the populations of State Senate Districts, I imagine a hard line would probably make more sense than trying to balance that.

7 With San Diego City specifically, I had a district there where it takes in a good portion of the coast and 8 9 the majority of San Diego city, but then just based on 10 some of the guidance I'd previously received from the 11 commission, and this is something that we heard similarly 12 today, some of the commissioners suggested that it 13 wouldn't necessarily make sense to continue north to 14 include areas like Solano Beach or Encinitas. And so, I 15 wound up going inland and north. But goes fairly far 16 north, so I would just want to get some confirmation 17 there that commissioners agree with that particular 18 decision.

And then with Orange County and the Riverside border, this is a series of visualizations, where happily, I was able to incorporate the commissioner's guidance to not be jumping across there. So I'll do my best to try and continue to maintain that and protect them. Just one more thing that I would note in the Orange County area that might -- some of the -- could be



1 inconsistent with some of the community of interest 2 testimony we received, or some of the commissioners might 3 have a concern there with just in splitting Garden Grove 4 and West Minsters. So that would be one thing to take a 5 look at in them of whether it's possible to be keeping those together, since that's been a request with some 6 7 other districts. Thank you, John. Appreciate it. 8 CHAIR TURNER: 9 Commissioner Sinay has a few responses. 10 COMMISSIONER SINAY: A response. Just to answer 11 your question about the city of San Diego, you bring up a 12 really good point. I hadn't even looked at how many 13 times we've split up the city of San Diego, how many 14 districts. So as much as when going north capturing as 15 much of the city of San Diego, and then grabbing other 16 cities, as needed, but just trying to -- or balance the 17 splits within the city of San Diego, I guess. So if it 18 ends up being in two different Congressional districts, 19 as much as possible, have some of the city of San -- you 20 know, the same amount of the city of San Diego. Is that 21 clear? 22 MR. O'NEILL: Yes, I follow. Thank you. 23 COMMISSIONER SINAY: Okay. Thank you. 24 CHAIR TURNER: Get out. Is that all you have 25 really?

	172
1	COMMISSIONER SINAY: Yes.
2	CHAIR TURNER: Okay. All right. Commissioner
3	Vasquez?
4	COMMISSIONER VASQUEZ: Yes, just wanted to affirm to
5	John that I am warming to the idea of the Antelope Valley
6	and Victor Valley being paired together. So I'm
7	comfortable with moving forward with that visualization,
8	unless other commissioners feel strongly otherwise.
9	MR. O'NEILL: Thank you.
10	CHAIR TURNER: We do not feel strongly otherwise.
11	Commissioner Sinay?
12	COMMISSIONER SINAY: Just because you asked.
13	CHAIR TURNER: Come on with it.
14	COMMISSIONER SINAY: Commissioner Vasquez, to answer
15	your question, I think a lot of the feedback we're
16	getting is that people like that visualization of the
17	Antelope Valley with Victor yeah. So I'm good with
18	that one. I just wanted to put that but I yes, go
19	ahead and answer.
20	COMMISSIONER VASQUEZ: So here's something we didn't
21	really address. But this takes us back to those
22	Congressional visualizations, which are which keep the
23	Antelope Valley with Santa Clarita. And I know that
24	throws that potentially throws a wrench in a lot of
25	things but was dare I open the door to that conversation.



1	COMMISSIONER SINAY: Well, I don't want it opened,
2	but how do you feel about it?
3	COMMISSIONER VASQUEZ: Part of me feels like on some
4	ways I'm weighing importance. I don't know.
5	Especially if we're getting community feedback that the
6	pairing of the Victor Valley and the Antelope Valley
7	makes sense to them, this that feels I'm not
8	sure I I'm not sure what the strong justification
9	would be for having a very different Congressional map
10	would be. So maybe if there's a strong other than
11	like this is how it worked out, or this is how we
12	started, if there's another strong, compelling
13	justification for a Congressional map looking different
14	from very different from the Senate and Assembly, I'd
15	be willing to entertain that, but I'm wondering if maybe
16	we have to go back to that Congressional map.
17	CHAIR TURNER: Well, our line draws hurt you, and
18	they will respond to it appropriately.
19	MS. SINAY: Okay. Now I'm ready.
20	CHAIR TURNER: Commissioner Sinay?
21	MS. SINAY: And I think this builds on what you were
22	saying, Commissioner Vasquez. And I think it's for the
23	whole we yeah, Commissioner Tulouch said it
24	earlier, and Commissioner Akutakawa said it. I think
25	we've all said it is that one of our priorities is really



1	looking at the strength of representation for communities
2	and making sure that they feel heard. So if there are
3	if there is a new opportunity district or, you know, if
4	it's between an opportunity district or not, or, you
5	know, opportunity districts plus community of interest is
6	good. Let's leave just leave it at that. But it kind
7	of went with San Diego. I John, I'm sorry if you
8	said, and I didn't hear you. But I need another cup of
9	coffee. I just want to make sure that with the Saint
10	districts, I know they're huge, but if there is an
11	opportunity to have another or a Latino opportunity,
12	you know, just exploring the South Bay Area and the
13	tribal.
14	MR. O'NEILL: I haven't said anything about that,
15	but I can certainly talk to the VRA attorneys about that.
16	CHAIR TURNER: Thank you. We will go to break in
17	three minutes. Commissioner Akutakawa?
18	COMMISSIONER AKUTAKAWA: Thank you. I just I
19	guess I wanted to just go back to Jamie. And I was
20	thinking about what I said about the big rectangle for
21	that San Gabriel Valley area. I was just quickly looking
22	through some additional communities of interest
23	testimony. I think the one thing and this aligns with
24	what I think Commissioner Sadhwani said this morning. On
25	the one hand, I think what I I guess, attempting to



1	describe this to at least have somewhat of a semblance to
2	what I'll call an Asian opportunity district.
3	However, there was something that, both in terms
4	of I think it was the it was one of the community
5	presentations that we had, and in it, they talked about
6	being able to align various other communities that go
7	deeper past the foothill communities, to that they have
8	access to the mountains and others. And I know that
9	there's been a number of community testimony from the
10	same organization, but if it helps, and it gives you that
11	flexibility to think about grouping further into the San
12	Gabriel Valley that includes Alhambra, Monterrey Park,
13	Rosemead, San Gabriel and going northward and combining
14	it with some of the foothill communities.
15	I thought I'd just say that out loud to you as well,
16	too. So if that gives you more flexibility, in terms of
17	creating the Senate district, and, I guess, the
18	Congressional district.
19	CHAIR TURNER: What thank you. Commissioner
20	Toledo?
21	COMMISSIONER TOLEDO: Yeah. So thinking back on
22	that, I think, you know, the community groups last week
23	gave really good input on some of their thoughts from
24	their community engagement efforts on how the VRA
25	districts might be able to look with both from the Asian

escribers

American community and from the Latino Community. So going back to those -- taking a look and saying that there's anything that might help us in crafting these things, of course, with our VRA attorneys would be, I think helpful, because there's some good points in there. Thank you.

7 Thank you. And with that, as we CHAIR TURNER: prepare to go to our break, I'd just like to say to our 8 9 line drawers, thank you so much for your flexibility in 10 hearing from our commissioners and being responsive to 11 the public input that we're receiving. And as you go 12 back now and try and incorporate everything that we said, 13 everything that we implied, and because of the wizards 14 you are, everything that we meant, the expectation is 15 that you'll comeback with perfect renditions, our next 16 level of visualizations. And I'm just excited, in all 17 honesty, to see what you come up with.

18 We recognize that every shift has implication ripple 19 effects for a different area, so this is why we are 20 excited for the team. I mentioned earlier, John, what 21 you do will impact Jamie. Jamie will impact Kennedy, 22 Tamina, and, of course it flows the other way. So I'm 23 glad that the four of you are working together on your 24 maps to ensure that, as you make whatever tradeoffs and 25 in actually applying what you heard, that you'll be the



1 right ones to do it, and we're looking forward to receive 2 So we're excited about it. it. Commissioners, thank you for just really doing your 3 4 best to give the direction and keep it high enough --5 high enough level, but deep enough so that they'll know what to do with it. We're going to go to break now for 6 7 15 minutes, and when we come back, what we will do is to take a vote on our directions that was given for the line 8 9 drawers for 10/23, 10/27, 10/28 and 10/29. 10 For the public, a couple of things. I want you to 11 know that you, like we've been saying, can continue to 12 engage with we draw the law CA -- always get that wrong. 13 Wedrawthelinesca.org. You can continue to submit there. 14 But we are also going to open for public comment today. 15 Now recognizing that short time period, our intent is to 16 ensure that we allow you ample time for public comment. 17 So once we open for public comment, we are willing to 18 stay and hear as many as we can. And depending on who's 19 calling in and how many calls we have, if we need to do a 20 continuance, we are prepared even to do that. 21 We want you to know that we want to hear from each 22 and every one of you. It's a balance that we have to do 23 between hearing from our public and being able to 24 actually get the job done. And if we open public comment 25 too soon, we won't get to our business at all. The line



www.escribers.net | 800-257-0885

drawers won't be able to receive from us and draw lines,
and we'll be stuck in a place of hearing and not doing
any of the work. So we thank you for your patience, and
looking forward to public comment today. So at this
time, we're going to go to break. We will be back at
3:20. Thank you.
(Whereupon, a recess was held from 3:07 p.m.
until 3:20 p.m.)
CHAIR TURNER: Welcome back. I hope you all enjoyed
your break. And thank you so much for all of the
wonderful exchange that we've had, commissioners and for
our staff and for our public that is patiently waiting.
At this point, what we're going to do I see so many
hands, I'm excited that I'll be able to share. We're
going to go straight into public comment for our agenda
item number two. And so, Katie, if you are ready
MR. MANOFF: I'm here to help you with that.
CHAIR TURNER: You're here to help Oh, we got
Kristian. Okay. So we are ready to go into public
comment on our agenda item number two. Thank you.
MR. MANOFF: So it's good Chair. In order to
maximize transparency and public participating in our
process, the commissioners will be taking public comment
by phone. To call in, dial the telephone number provided
on the livestream feed. It is 877-853-5247. When



1	prompted, enter the meeting ID number on the livestream
2	feed. It is 83289935025 for this meeting. When prompted
3	to enter a participant ID, simply press #.
4	Once you've dialed in, you'll be placed in a queue.
5	To indicate you wish to comment, please press star 9.
6	This will raise your hand for the comment moderator.
7	When it's your turn to speak, you'll hear a message that
8	says, "The host would like you to talk." Press star 6 to
9	speak. If you'd like to give you name, please state and
10	spell it for the record. You're not required to provide
11	your name to give public comment.
12	Please make sure to mute your computer or livestream
13	audio to prevent any feedback or distortion during your
14	call. Once you're waiting in the queue, be alert for
15	when it is your turn to speak. And, again, please turn
16	down the livestream volume. We will be enforcing a time
17	limit of two minutes with a warning at 30 seconds and 15
18	seconds remaining.
19	All right. We have a plethora of callers today.
20	First up, we have caller with the last four digits, 0619.
21	And on deck, we have caller 0260. Caller 0619, if you'll
22	please follow the prompts to unmute at this time. The
23	floor is yours.
24	RICHARD: Hello?
25	MR. MANOFF: Go ahead.

_	
1	RICHARD: Thank you. This s Richard, and I'm
2	calling as a resident of the Santa Clarita Valley. If
3	you look at the geographic map of this area, you will see
4	a Santa Susana Mountains that run east and west that
5	separate the San Fernando Valley to the south from the
6	Santa Clarita Valley to the north. If you go further
7	west, along that mountain range, you also separate the
8	San Fernando Valley to the south from the Simi Valley
9	area to the north at Rocky Peak. The mountain range
10	creates a natural boundary that separates the San
11	Fernando Valley area from the sister cities of Santa
12	Clarita and Simi Valley that have many things in common,
13	which do not align with the San Fernando Valley.
14	At the present, including any parts of the San
15	Fernando Valley into the Simi and Santa Clarita Valleys
16	does not keep our area whole, which is what we would like
17	to see. It makes no sense to separate the Porter Ranch
18	and Granada Hills areas from the San Fernando Valley,
19	which those residents don't want. And also have nothing
20	in common with the communities to the north.
21	Furthermore, the communities of Porter Ranch and Granada
22	Hills are part of the city of Los Angeles, which have
23	council districts which they belong to. So the Summarize
24	the San Fernando Valley
25	MR. MANOFF: Thirty seconds.

	181
1	RICHARD: needs to remain whole and the sister
2	cities of Simi Valley and Santa Clarita also need remain
3	whole and to continue to be joined together as was the
4	with the present district
5	MR. MANOFF: Fifteen.
6	RICHARD: the number lost in these district of
7	porter Ranch and Granada Hills could easily be made up by
8	continuing to having Simi Valley a part of the district
9	to the north. Using geographic boundaries that separate
10	the districts make sense, and should be considered.
11	Commissioners
12	MR. MANOFF: Time. Thank you. Next up, we have the
13	caller with the last four 0260. And after that will be
14	0703. 0260, if you could please follow the prompts to
15	unmute.
16	(Pause.)
17	MR. MANOFF: Caller with the last four digits of the
18	phone, 0260, please follow the prompts to unmute by
19	pressing star 6.
20	(Pause.)
21	MR. MANOFF: All right. It seems like there might
22	be some connectivity issue there. We're going to come
23	back to you. Next up, we have caller 0703. If you will
24	please follow the prompts to unmute. The floor is yours.
25	MR. STRATTON: Can you hear me?




1	MR. MANOFF: We can hear you. Go ahead, please.
2	MR. STRATTON: Hello. My name is Scott Stratton. Lat
3	name is spelled S-T-R-A-T-T-O-N. I've been a 31-year
4	resident of Santa Clarita. I agree with the comments
5	from the previous caller regarding keeping Santa Clarita
6	and the Antelope Valley's together but also recognizing
7	that we have a lot in common with the Simi Valley
8	community, not only geographically, but we share
9	resources of fire, and police. We are we have
10	similar very similar demographics, and it's as short
11	drive between the two communities. We have much less in
12	common with Porter Ranch and Northern Granada Hills
13	areas. But even though this crosses a county line, which
14	I know has been kind of guideline on the current
15	visualization, for me, it makes a lot of sense to keep
16	communities with similar identities similar demographics,
17	similar diversity together, as they are currently drawn
18	in the 25th Congressional District map. Thank you for
19	all you're doing to get this right. We know this is a
20	great deal of work. Appreciate your your time.
21	MR. MANOFF: Thank you so much.
22	Next up, we'll have caller with the last four, 8458
23	and after that will be caller 0057.
24	Caller 8458, if you'd please follow prompts to
25	unmute. The floor is yours.

MS. GALLEGOS: Thank you.

2	Hello, my name is Luz Gallegos Executive Director of
3	TODEC Legal Center, a 35-year-old immigrant justice
4	regional community organization founded in the city of
5	Perris, California.
6	Working and organizing at the grass root level with
7	the population that we serve, we are well aware of the
8	realities and challenges Latino residence in these
9	communities face on the daily basis. That is why it is
10	our responsibility to elevate our local realties as you
11	are making decisions for our communities that my impact
12	our VRA districts.
13	Perris and neighboring cities that and
14	communities that connect to what we locals call the
15	Perris Latino 215 corridor, we all connect not only by
16	the 215 freeway but by ethnicity, culture, community,
17	work, shop, school, economy, family, and immigrant
18	integrations, composed by Perris, Moreno Valley, Mead
19	Valley, Good Hope, Romoland, Nuevo, Lakeview, Homeland,
20	Winchester, Santa Jacinto, and a small portion of
21	Riverside.
22	I am calling in reference of two of your
23	visualization from the Assembly and Senate districts. I
24	will start with the Assembly visualization, page number
25	95, V-A-D-M-O-R-P-O-R-A-T-M-1-0-2-7. Our community

ecribers


	TOA
1	members have noticed that you have included the cities of
2	Hemet and East Hemet to the to our proposed Assembly
3	district.
4	Although, little by little, these communities
5	continue to grow and diversify, Latino community (sic)
6	that live in this community know the reality and have the
7	memory as to the back sentiments of the City of Hemet
8	dating back in time.
9	MR. MANOFF: Thirty seconds.
10	MS. GALLEGOS: An example I pose, we are asking for
11	you to please exclude Hemet and East Hemet from our
12	from our Assembly district and consider including Good
13	Hope in lieu of Hemet. In addition to visualization page
14	55, we are
15	MR. MANOFF: Fifteen seconds.
16	MS. GALLEGOS: we are asking you to remove
17	Temecula, Corona, Coronita, Wildomar, Menifee, Murrieta,
18	to this Senate district. And include the communities of
19	Riverside, Jurupa Valley, Lake Marino Valley, Perris,
20	neighborhood area, Santa Jacinto, Good Hope
21	MR. MANOFF: Thank you so much.
22	Next up, we have caller 0057, and after that, will
23	be caller 3966.
24	Caller 0057, if you could follow the prompts to
25	unmute, please. The floor is yours.




1	FEMALE SPEAKER: Good afternoon. My name is Alana
2	(ph.) and I'm calling regarding the visualization, page
3	95, number V-A-C (indiscernible) 10/27. The way the
4	mapping was done was not the best of interest for us
5	Latinos to make. As part of our community as part of
6	daily lives where we live, work, and engage, it does not
7	show the best interest for our community.
8	Hemet has a history of racism within Latino
9	community (indiscernible) environment. Coming from a
10	community of color, it's important that we shape together
11	and not divided. I ask you to exclude Hemet and East
12	Hemet of district Assembly. And instead, add Good Hope.
13	Thank you and have a great day.
14	MR. MANOFF: Thank you.
15	Next up, we've got caller 3966, and after that will,
16	be caller 4145.
17	Caller 3966, if you'd please follow the prompts.
18	The floor is yours.
19	FEMALE SPEAKER: Hi my name is Noemi (ph.). I am
20	calling in regards to the visualization page 95. And for
21	the MORPERHAM1027. The way our community is (audio
22	interference) shows our interest as Latino, Hemet is not
23	part of our community interest due to the amount of
24	racism that we have gotten in the past. Please exclude
25	Hemet from our district, and add Good Hope to our



district. Thank you.
MR. MANOFF: Thank you.
Next up, we've got caller 4145, and after that, will
be caller 9217.
Caller 4145, please follow the prompts to unmute.
The floor is yours.
MS. TAVOULARIS: Thank you. My name is Kathy
Tavoularis. I'm a councilwoman from the City of Orange
in Orange County. Parts of San Bernardino in Orange
County and Riverside County have become commuter counties
the last decade. And our area has gained population, of
course, which includes housing with prices that have been
soaring.
I believe our city is more like Yorba Linda and
Anaheim Hills. We have the same challenges and my
colleagues in these cities have similar concerns.
Currently, my city of Orange is split between two
Congressional districts, two Senate districts, and one
Assembly district, all with different issues that make no
sense.
It's a hodgepodge.
In addition, the City of Orange is divided into
districts. So my colleagues and I have to work with two
different Congress office (sic), two different Senate
offices, and an Assembly person, which can get very



1	confusing. We need a representative, especially
2	Congressional representative that understands the issues
3	of Orange. We're a city of 150,000 people.
4	There's no need to divide us up and put us with
5	cities that we have nothing in common with and can't
6	fight for the issues that that concern us, which is
7	housing and traffic, and all that great stuff. We need
8	somebody that can advocate for us and be there for us.
9	Thank you so much for letting me speak today.
10	MR. MANOFF: Thank you.
11	Next up, we've got caller 9217, and after that, will
12	be caller 9879.
13	Caller 9217, if you could please follow the prompts
14	to unmute. The floor is yours.
15	MS. MEAMBOR: Thank you. My name is Ulah Meambor
16	(ph.) and I live in the northernmost part of this this
17	state, Siskiyou County, near the Oregon border. I think
18	it may be known as region B. But this I've already
19	had submitted a comment. But I needed clarification and
20	I wanted to know if today's meeting will be on audio
21	or or I can access it later just to receive some
22	clarification on like the Senate district in Siskiyou
23	County, as well as the Assembly district.
24	And I don't know if this is possible at this time.
25	Was there someone there could tell me from what I



1	understand, that Siskiyou County in the Senate district
2	has remained whole and in the Assembly district, that it
3	pretty much remains as is? So I just need clarification
4	and and where to go, and get that information.
5	MR. MANOFF: Thank you so much.
6	CHAIR TURNER: Thank you. Siskiyou County is
7	whole well, in our current visualizations. And this
8	recording it the sessions are all recorded and will
9	be available on our website for you to go back and
10	review.
11	MR. MANOFF: Next up, we've got caller 9879, and
12	after that, will be caller 2435.
13	Caller 9879, if you could please follow the prompts
14	to unmute. The floor is yours.
15	FEMALE SPEAKER: Good afternoon. My name is Jimena
16	(ph.), and I'm calling regarding visualization page 95,
17	V-A-D MORPERHAM1027 because I feel like the mapping done
18	wouldn't benefit the Latino communities. But the City of
19	Hemet is not part of our interest community and has been
20	known to negatively affect Latinas because of racism.
21	Please exclude Hemet and East Hemet from our district and
22	consider adding Good Hope instead. Thank you.
23	MR. MANOFF: Thank you.
24	Next up, we've got caller 2435, and after that, will
25	be caller 3700.

	189
1	Caller 2435, if you could please follow the prompts.
2	The floor is yours.
3	MALE SPEAKER: Good afternoon, Commissioners. I'd
4	like to thank you for your hard work on this. I know
5	it's a difficult problem. Over the last several days,
6	we've heard comments from the commissioners about keeping
7	communities of interest based on industry together, such
8	as farming, logging, and the wine industry.
9	And I would like to submit to you that aerospace and
10	defense is also a critical industry to Californians. And
11	in that vein, I would like to see if we could keep the
12	Congressional district containing Simi Valley, Santa
13	Clarita, and the Antelope Valley together because that is
14	an access of a a defense and aerospace industries.
15	Further, I'm concerned about the San Fernando Valley
16	being ripped of thunder both both and Congressional
17	and State Senate districts.
18	It seems that the San Fernando Valley is the
19	community of interest and they have a lot of common
20	interests such as water all getting their water from
21	the Department of Water and Power and the Los Angeles
22	City Council. So I'd like you to take these under
23	consideration. Thank you for your time.
24	MR. MANOFF: Thank you.
25	Next up, we've got caller 3700, 3-7-0-0, and after



```
1
    that, will be caller 5696.
 2
         Caller 3700, please follow the prompts to unmute.
    Go ahead; the floor is yours.
 3
 4
         MS. WILSON: Hi. My name is Betty Wilson (ph.), and
 5
    I wanted to comment on zone as San Joaquin County.
                                                        We
    are asking the commission to seriously consider our
 6
 7
    submitted map, Congressional submitted by V1006202112,
    senatorial map, 10062021123, and two Assembly districts
 8
 9
    submitted ID, 10072021124.
         We were very careful to listen to the citizens that
10
11
    live and work in San Joaquin regarding their wishes to
12
    keep the county together. The message was very clear.
13
    They were asking for one Senate, one Congressional, and
14
    two Assembly districts. We heard that importance of
15
    equitable representation at the state and federal level
16
    to be sure our unique challenges are understood.
17
         We paid attention to our communities of interest and
18
    our diverse population, while complying with the
19
    commission's criteria. The districts we have presented
20
    are compact, populations areas are not bypassed, and
21
    census blocks are not split.
22
         Physical barriers are respected, and we believe we
23
    have supported Voting Rights Act based on our
24
    demographics. We ask the commission to support the
25
    wishes of the people to keep our county strong, together,
```



and to seriously consider the maps we have referenced
above. Thank you very much for your time.
MR. MANOFF: Thank you. And as a reminder to all of
our callers, your comments today are being interpreted
and transcribed in real time. So please speak at a
steady pace and slow down on those numbers and names so
we can get everything interpreted please.
Next up, we've got caller 5696, and after that, will
be caller 2948.
Caller 5696, if you could please follow the prompts.
The floor is yours.
MS. MARIQUENS: Hello. My name is Maribel Mariquens
(ph.), and I live in Congressional District 46. My
district has a proud Hispanic community. And I know that
the commission has the best interest of our district.
Therefore, if our district needs a larger population, we
should add additional Hispanic communities like those in
Fullerton by drawing them into our community.
Given our similar interest, values, and priorities,
I believe that this the best decision because our voices
need to be heard. Thank you.
MR. MANOFF: Thank you.
Up next, we've got caller 2948, and after that, will
be caller 3838.
Caller 2948, if you could please follow the prompts.



1 The floor is yours.

3	Seal Beach council member and former 2019 Mayor of Seal
4]	Beach. I've also spoken with the current Mayor, Joe
5 1	Kalmick, who's in full support of an OC Beach cities
6	district, which we saw a visualization about a week ago,
7	that includes all the Orange County beach cities.
8	First, I want to thank all the commissioners for
9	spending so much time on this redistricting effort. I
10	realize it's a long and difficult process. And I
11	appreciate all the hard work that you are doing.
12	I'd like to voice my support for the map that showed
13	Seal Beach and a district called OC coast, from San
14	Clemente to Seal Beach, which was shown in the southern
15	California Congressional visualization, State Senate
16	visualization, that was available when we looked a few
17	days ago.
18	We have many common interests with small beach
19	cities in Orange County from cleaning up polluted
20	beaches, sand replenishment, how to deal with traffic,
21	and along the Pacific Coast Highway, impacts of parking,
22	and ocean, and coastline perseveration. The issues that
23	Seal Beach deals with on a regular basis are many of the
24	same issues that these other Orange County beach cities
25	deal with. And most recently our life guards and staff



1	work closely with Huntington Beach, Newport Beach, and
2	Laguna Beach on the oil spill issue and clean up.
3	MR. MANOFF: Thirty seconds.
4	MR. MOORE: Seal Seal Beach residents would like
5	our representatives to understand the issues of being a
6	small beach city and problems of our area. And it's
7	important to understand the unique issues that Orange
8	County beach cities have to deal with, impacting issues
9	on our community and how to deal, and work together
10	address to address these concerns.
11	And both myself and the Mayor of Seal Beach, support
12	the OC beach cities district. Thank you for your time
13	today.
14	MR. MANOFF: Thank you.
15	Up next, we've got caller 3838, and after that, will
16	be caller 1868.
17	Caller 3838, if you could please follow the prompts
18	to unmute. Go ahead; the floor is yours.
19	FEMALE SPEAKER: Good afternoon. I'm commenting on
20	the Congressional north coast map, 10/27. As a resident
21	of the north coast, it is overwhelmingly important for
22	the coastline to remain together, including Del Norte,
23	Humboldt, Trinity, Mendocino, Sonoma, and Marin Counties.
24	That's keeping a continuous and contiguous coastline from
25	the Oregon border to the Golden Gate Bridge.



1	This is the current Congressional configuration,
2	which has worked well for the past ten years. Our
3	culture is one of resource conservation. Our industries
4	require environmental conservation. Major coastal
5	industries are fishing and tourism.
6	These industries need healthy waters, both ocean and
7	rivers. The culture of our conservation is common. It's
8	common to all of us locals who value the health of an
9	environment that determines our financial success and our
10	lifestyle. Our common legislature of protection is
11	paramount.
12	Additionally, these counties are linked together by
13	Highway 101 and Highway 1, which travel north and south
14	as should the linking of the counties in our district.
15	We are rural communities asking the commission to,
16	please, help us maintain our current Congressional
17	configuration. Please keep Marin with its coastal
18	neighbors to the north. Thank you, and thank you for all
19	the work you're doing.
20	MR. MANOFF: Thank you.
21	Up next, we will have caller 1868, and after that,
22	will be caller 9629.
23	Caller 1868, if you could please follow the prompts
24	to unmute. Go ahead; the floor is yours.
25	FEMALE SPEAKER: Thank you. I live in Tracy,

1	California. And I want to speak against the attempt to
2	divide San Joaquin County into three Congressional
3	districts. We currently have two Congressional districts
4	that serve the county.
5	And to try to break us up into a third Congressional
6	district will only further divide the people of San
7	Joaquin County and the efforts on the national level of
8	providing the support that we need for the issues that
9	are critical to our area that have very little in common
10	with the East Bay and the South Bay.
11	We are primarily an agricultural county. We have a
12	high rate of unemployment that is coupled with a very low
13	rate of college graduates. So this is not anything we
14	have in common with or neighbors to the west. I think
15	it's very important to the people in San Joaquin County
16	to be a cohesive unit, to feel a sense that we're all
17	working together. And dividing us into three
18	Congressional districts is not going to do that very
19	well.
20	MR. MANOFF: Thirty seconds.
21	FEMALE SPEAKER: Thank you for your time.
22	MR. MANOFF: Thank you.
23	Up next, we've got caller 9629, and after that, will
24	be caller 5308.
25	Caller 9629, if you could please follow the prompts



	190
1	to unmute at this time. The floor is yours.
2	MALE SPEAKER: Hello. Can you hear me okay?
3	MR. MANOFF: We can hear you.
4	MALE SPEAKER: Okay, fantastic. Hey, I'm calling
5	from central California, specifically Fresno. And I'm
6	I'm concerned with some of the proposed changes for these
7	visualizations. I personally feel like you are dividing
8	up our Hispanic community too much in the area,
9	specifically for southern Fresno.
10	I think this is a really big opportunity to make
11	sure we have a really strong voice for our area. But
12	these proposed changes would really divide that far too
13	much. And I think it would really hinder our our
14	our chance for for proper representation.
15	So I would really urge that the commission to
16	rethink the way they have Fresno divided up at this time
17	and really make sure that it's along the lines of making
18	sure that we have a strong Hispanic voice for our area.
19	And thank you very much for the opportunity to speak and
20	your work on the major project. Thank you. Bye.
21	MR. MANOFF: Thank you so much.
22	Up now, we've got caller 0495, and after that, will
23	be caller 5308.
24	Caller 0495, if you could follow the prompts to
25	unmute. Go ahead; the floor is yours.



1	FEMALE SPEAKER: Yes. Good afternoon. Can you hear
2	me?
3	MR. MANOFF: We can hear you. Go ahead.
4	MS. HOWARD: Great. Respected respected council
5	members commission members I'm so sorry thank
6	for your time and dedication to the efforts on this
7	redistricting process. I'm calling from Temecula. My
8	name is Martha Howard and I'm Latina Association of
9	Riverside County founder.
10	I want to bring my support for the maps that you
11	have presented under the visualization. And there are
12	three, on the Assembly, of State, of Congress. I'm going
13	to start with the Assembly, VAD (indiscernible) area,
14	12027, page 109. I strongly support that.
15	The State, V-S-D-S-W-R-I-D-1-0-2-7 on page 55, I
16	strongly support that visualization. And for the
17	Congress districts, V-C-D-S-W-R-I-Z-1-0-2-7, on page 68,
18	I strongly support that.
19	We in our community are supporting the
20	visualizations that you have presented for that. And we
21	can no longer remain isolated from our communities of
22	interest, nor from out sister cities. And thank you so
23	much for taking in consideration our comments, our maps,
24	and thank you so much for the work you have done.
25	MR. MANOFF: Thank you.

1	Next, we got caller 5308, and after that, we'll have
2 c	caller 5858.
3	Caller 5308, please follow the prompts to unmute.
4 G	Go ahead; the floor is yours.
5	MR. TORRES: Hello. Good afternoon. My name is
6 E	Eddie Torres. I am with the Inland Coalition for
7 I	Immigrant Justice. And I am calling on behalf the
8 v	visualization map, Assembly district, High Desert, 10/27.
9 A	And specifically, I wanted to mention that the Latino
10 c	communities within this district will be better served
11 w	with being coupled with the black and Latino communities,
12 r	reaching the across the Antelope Valley.
13	We have seen previous iterations of these
14 c	communities coupled together and with the Antelope
15 V	Valley, they created a VRA compliant district. The
16 c	current map that we have, the visualizations attempts
17 o	only seven (indiscernible) is very concerning.
18	Please consider adopting the VRA compliant district.
19 T	Thank you for your time.
20	MR. MANOFF: Thank you.
21	Next up, we've got caller 5858, and after that, will
22 b	De caller 9218.
23	Caller 5858, if you could please follow the prompts
24 t	to unmute. Caller with the last four digits 5858, if you
25 c	could please follow the prompts to unmute by pressing

escribers

	199
1	star 6 at this time. All right. Caller 5858 we are
2	going to come back to you.
3	Next up, we've got caller 9218. If you could please
4	follow the prompts to unmute. Go ahead, the floor is
5	yours.
6	MR. KNOBLOCK: Hello. My name is Steve Knoblock,
7	K-N-O-B-L-O-C-K. I'm a city council member in the City
8	of San Clemente. And I'd like the commission to consider
9	having an Orange County beach cities Congressional
10	district.
11	Our beach cities from Seal Beach to San Clemente
12	have a huge commonality in terms of our common issues
13	with traffic along PCH, local beach sand replenishment
14	issues, tourism, and traffic, particularly along the
15	Pacific Coast Highway.
16	This district is really a a natural district
17	because it's divided from other if you allow this,
18	it's divided from other Congressional districts by
19	natural boundaries such as the county boundary of San
20	Diego and the county boundary of Los Angeles.
21	We're also divided from our neighboring counties by
22	two major military bases and international port
23	facilities. Currently, Camp Pendleton to the south is
24	twenty mile wide, twenty mile deep, and completely
25	separates us from San Diego. People in Orange County



1	have really no community connection to the people in San
2	Diego County.
3	I've lived in Orange County forty years and and
4	San Diego twelve years. And I got to tell you, the
5	citizens of each really don't consider us a a with
6	commonality of interest. Not only are we bounded by
7	military base on the south but north, the City of Seal
8	Beach is separated from Los Angeles County by the by
9	the (indiscernible) Naval Weapons Station
10	MR. MANOFF: Thirty seconds.
11	MR. KNOBLOCK: and the international
12	international port. So I'd like to have (indiscernible)
13	to have one beach cities Congressional district, Laguna
14	Beach, Dana Pointe, San Clemente, ideally don't belong in
15	a in in a San Diego county district.
16	MR. MANOFF: Fifteen seconds.
17	MR. KNOBLOCK: And Huntington Beach does not belong
18	in Los Angeles. So I'd like to have one Congressional
19	beach districts with our with our Orange County beach
20	cities. Thank you very much for your consideration.
21	Appreciate it.
22	MR. MANOFF: Thank you so much.
23	Next up, we've got caller 0919, and after that,
24	we'll have caller 6058.
25	Caller 0919, if you could please follow the prompts



1	to unmute. Caller with the last four digits, 0919, if
2	you could please follow the prompts to unmute by pressing
3	star 6. Go ahead, the floor is yours.
4	MR. MULDOON: Hello. Am I on?
5	MR. MANOFF: You're on.
6	MR. MULDOON: Great, thank you. Hi. My name is
7	Kevin Muldoon. I'm the Mayor Pro Tem of Newport Beach.
8	I appreciate all the time you commissioners are giving to
9	us on a Friday afternoon. I know you do very important
10	work.
11	I'm calling on behalf of about 90,000 residents of
12	Newport. You know, you're probably familiar with the oil
13	spill and we have a lot of common needs and issues that
14	we face with our neighboring coastal cities. And I'm
15	calling to advocate for one unified Congressional seat
16	here in Orange County.
17	MR. MANOFF: Thank you very much.
18	Next up, we've got caller 6058, and after that,
19	we'll have caller 2261.
20	Caller 6058, if you could please follow the prompts
21	to unmute at this time. Go ahead, the floor is yours.
22	FEMALE SPEAKER: Hello?
23	MR. MANOFF: Yeah. We can hear you.
24	FEMALE SPEAKER: Hello, yes. Can you hear me?
25	MR. MANOFF: We sure can. Go ahead.



1	FEMALE SPEAKER: Okay, very good. Yes. I live
2	in I'm a I'm a resident of of Cypress for over
3	thirty years. And this is regarding VCD Harbor Gateway.
4	I am calling to request to please keep the cities of
5	Cypress, Los Alamitos, and Rossmoor to not to be
6	redistricted into Long Beach and L.A. county.
7	And see actually in Orange County, we need our own
8	Orange County representatives to deal with issues that
9	are Orange County based. We have schools that are part
10	of part of Orange County school system. Our utility
11	companies are different from Long Beach and L.A. County.
12	Our law enforcement has a mutual aid agreement
13	between the neighbor neighboring Orange County cities,
14	where they cross city lines and help one another. No
15	such agreement existed with Long Beach or L.A. County.
16	We are part of Orange County transit authority. And we
17	work with Orange County community to address issues of
18	homelessness, healthcare, education.
19	So we have a very strong connection to southern
20	border cities, culturally and economically. So we
21	partake in community events like in the cites of Orange
22	County, not with L.A. County or in our school district,
23	cross over Cypress, Los Alamitos, Rossmoor, Seal Beach,
24	Westminster, as well as our churches, temples, grocery
25	stores. They are all down south, like Los Alamitos,



1	Huntington Beach, Westminster, Garden Grove.
2	MR. MANOFF: Thirty seconds.
3	FEMALE SPEAKER: Okay. We also celebrate holidays
4	and festivals in Huntington beach, Garden Grove,
5	Westminster, not with Long Beach, Grand Prix, or boat
6	racing. So I implore you to leave the cities of Cypress,
7	Los Alamitos
8	MR. MANOFF: Fifteen seconds.
9	FEMALE SPEAKER: Rossmoor, as part of Orange
10	County, Congressional, Senate, and Assembly districts so
11	that we can have representation that speaks our needs and
12	concerns. Thank you very much for your time. And thank
13	you for all your all your hard work.
14	MR. MANOFF: Thank you so much.
15	CHAIR TURNER: Thank you.
16	I'd like to remind and just make an announcement for
17	all of our callers to please stay connected in the queue.
18	We will close the lines at 4:30 for public comment. The
19	lines will be closed, but we will address those of you
20	that are waiting in the queue. Thank you.
21	MR. MANOFF: Thank you for that reminder, Chair.
22	Up next, we've got caller 2261 and after that, we'll
23	have caller 7693.
24	Caller 2261, if you could please follow the prompts
25	to unmute at this time. Again, caller 2261, if you could



1	please follow the prompts to unmute by pressing star 6.
2	One more time.
3	FEMALE SPEAKER: Thank you.
4	MR. MANOFF: Go ahead; the floor is yours.
5	MS. HERNANDEZ: Thank you. Just for some of those
6	people that might be missing it, the prompt doesn't
7	actually come up. So go ahead a repeat that every single
8	time you unmute somebody.
9	But thank you all so much for taking public
10	comments. My name is Amanda Hernandez (ph.). And I'm a
11	lifelong resident of Apple Valley, California here in the
12	High Desert. I also serve on the Apple Valley Fire
13	Protection District. I just wanted to call in to say
14	thank you to the commission for the work that they're
15	doing and that the visualizations that were put out
16	reflecting the community.
17	The Congressional and Assembly visualizations that
18	keeps the greater High Desert mostly connected and tie us
19	with other rural communities in our region is it looks
20	great. And I just wanted to say that I also signed on to
21	a letter with over a dozen elected officials out here
22	from the Victor Valley, including mayors and council
23	members asking to not be with L.A. County or the Antelope
24	Valley.
25	And I just appreciate that the the committee



1	honored those at the Assembly and Congressional levels.
2	So I just want to say if the final map ended up being
3	close to these visualizations, our community would be
4	very happy. So I just wanted to express my gratitude for
5	your work and thank you for your time.
6	MR. MANOFF: Thank you.
7	Up next, we've got caller 7693, and after that, will
8	be caller 4828.
9	Caller 7693, if you could please follow the prompts
10	to unmute by pressing star 6 at this time. Go ahead; the
11	floor is yours. Caller 7693, you are unmuted. Please
12	make sure that your phone isn't muted.
13	MS. ROW: Hello. This Christine Row (ph.) and my
14	phone was muted. I'm a resident of West Hills, CA, which
15	is the far end of the West Fernando Valley. I'm looking
16	at both the Assembly and the Congressional districts.
17	Our boundaries for the it's important to keep the
18	San Fernando Valley whole, the boundaries being
19	Mulholland and on the south in the Santa Monica
20	mountains and the Santa Susana mountain peek to the top,
21	as referred to by other people.
22	Bell Canyon, which is in Ventura County is
23	landlocked. It no one can access there. So they must
24	go through West Hills to get out. So they should be
25	included in the Assembly district and the Congressional

ecribers

1 district. It's important that you not draw the districts 2 below Mulholland highway. 3 For example, we should be -- the San Fernando Valley 4 should be divided. For example, you've taken and created 5 a block where you've put Reseda, Lake Balboa, North Hills in with the areas to the east of the 405. They should 6 7 remain in the San Fernando Valley. Absolutely, do not take Porter Ranch and Granada Hills and put them into the 8 9 larger San Gabriel, Antelope Valley, Santa Cruz area. We deal with fires and other issues. 10 11 Thirty seconds. MR. MANOFF: And -- and the bottom line is -- so we 12 MS. ROW: 13 need to keep our -- our northern area is impacted by 14 fires and the -- the Aliso Canyon issues, the West Sand 15 Fernando Valley is impacted by --16 MR. MANOFF: Fifteen. 17 MS. ROW: -- the Santa Susana Field Lab. And so 18 please keep our Congressional districts and stuff whole. 19 And keep the area of Calabasas, Agoura Hills, and 20 Westlake Village with the --21 MR. MANOFF: Thank you so much. 22 Up next, we've got caller 4828, and after that, will 23 be caller 9316. 24 Caller 4828, if you could please follow the prompts 25 to unmute by pressing star 6. It looks like you got it.



1 The floor is yours.

2	MALE SPEAKER: Hi. Good afternoon, Commission. My
3	name is Jeremiah (ph.). I'm an Eagle Rock resident,
4	Highland Park. I just want to say, these are some of the
5	observations that I've seen on your first on this
6	visualization I'm sorry.
7	So Eagle Rock has always been a part of Northeast
8	Los Angeles community and is not a part of the
9	Glendale Northeast Los Angeles community is not part
10	of the San Fernando Valley, Glendale, or the San Gabriel
11	Valley.
12	Northeast Los Angeles is a community of interest
13	that's always been part of the City of Los Angeles and
14	the current map splits our community into the Valley and
15	the San Gabriel Valley. This is not what we need and
16	this is not what we want. Thank you and have a good day.
17	MR. MANOFF: Thank you.
18	Up next, we've got caller 9316, and after that, will
19	caller 2211.
20	Caller 9316, if you could please follow the prompts.
21	The floor is yours.
22	MALE SPEAKER: Hi. How's it going? I'm a long-time
23	resident of Northeast Los Angeles, specifically Eagle
24	Rock and the Highland Park area, the previous caller
25	stated. I noticed that the map is trying to split up



1Eagle Rock and Highland Park and put some of the2northeast communities within the valleys, San Gabriel and3the San Fernando Valley.4Eagle Rock and Highland Park are a long-time5community of the Northeast Los Angeles region. And we6would like it to remain. Just as many of other people7have been calling saying that their communities share8similar cultural and now, for Highland Park and Eagle9Rock economic similarities, we would like to keep our10communities together.11Northeast Los Angeles, as like, you know, the12previous caller was saying, has been a part of the13community of Northeast Los Angeles for many years. And14we would not like to see our communities split up. And15Northeast L.A. area boundaries have been between the 13416Freeway, the 2 Freeway, and the 5 Freeway, and the17enclave that reside within those communities are18Northeast Los Angeles, not valley or San Gabriel Valley.19Please keep our communities intact and let's keep20Northeast Los Angeles the way it is. Thank you.21MR. MANOFF: Thank you.22Up next, we've got caller 2211, and after that, will23be caller 0565.24Caller 2211, if you could please follow the prompts25to unmute. Go ahead; the floor is yours.		200
 the San Fernando Valley. Eagle Rock and Highland Park are a long-time community of the Northeast Los Angeles region. And we would like it to remain. Just as many of other people have been calling saying that their communities share similar cultural and now, for Highland Park and Eagle Rock economic similarities, we would like to keep our communities together. Northeast Los Angeles, as like, you know, the previous caller was saying, has been a part of the community of Northeast Los Angeles for many years. And we would not like to see our communities split up. And Northeast L.A. area boundaries have been between the 134 Freeway, the 2 Freeway, and the 5 Freeway, and the enclave that reside within those communities are Northeast Los Angeles, not valley or San Gabriel Valley. Please keep our communities intact and let's keep Northeast Los Angeles the way it is. Thank you. MR. MANOFF: Thank you. Up next, we've got caller 2211, and after that, will be caller 0565. Caller 2211, if you could please follow the prompts 	1	Eagle Rock and Highland Park and put some of the
 Eagle Rock and Highland Park are a long-time community of the Northeast Los Angeles region. And we would like it to remain. Just as many of other people have been calling saying that their communities share similar cultural and now, for Highland Park and Eagle Rock economic similarities, we would like to keep our communities together. Northeast Los Angeles, as like, you know, the previous caller was saying, has been a part of the community of Northeast Los Angeles for many years. And we would not like to see our communities split up. And Northeast L.A. area boundaries have been between the 134 Freeway, the 2 Freeway, and the 5 Freeway, and the enclave that reside within those communities are Northeast Los Angeles, not valley or San Gabriel Valley. Please keep our communities intact and let's keep Northeast Los Angeles the way it is. Thank you. Up next, we've got caller 2211, and after that, will be caller 0565. Caller 2211, if you could please follow the prompts 	2	northeast communities within the valleys, San Gabriel and
5 community of the Northeast Los Angeles region. And we 6 would like it to remain. Just as many of other people 7 have been calling saying that their communities share 8 similar cultural and now, for Highland Park and Eagle 9 Rock economic similarities, we would like to keep our 10 communities together. 11 Northeast Los Angeles, as like, you know, the 12 previous caller was saying, has been a part of the 13 community of Northeast Los Angeles for many years. And 14 we would not like to see our communities split up. And 15 Northeast L.A. area boundaries have been between the 134 16 Freeway, the 2 Freeway, and the 5 Freeway, and the 17 enclave that reside within those communities are 18 Northeast Los Angeles, not valley or San Gabriel Valley. 19 Please keep our communities intact and let's keep 20 Northeast Los Angeles the way it is. Thank you. 21 MR. MANOFF: Thank you. 22 Up next, we've got caller 2211, and after that, will 23 be caller 0565. 24 Caller 2211, if you could please follow the prompts	3	the San Fernando Valley.
6 would like it to remain. Just as many of other people have been calling saying that their communities share 8 similar cultural and now, for Highland Park and Eagle 9 Rock economic similarities, we would like to keep our 10 communities together. 11 Northeast Los Angeles, as like, you know, the 12 previous caller was saying, has been a part of the 13 community of Northeast Los Angeles for many years. And 14 we would not like to see our communities split up. And 15 Northeast L.A. area boundaries have been between the 134 16 Freeway, the 2 Freeway, and the 5 Freeway, and the 17 enclave that reside within those communities are 18 Northeast Los Angeles, not valley or San Gabriel Valley. 19 Please keep our communities intact and let's keep 10 Northeast Los Angeles the way it is. Thank you. 21 MR. MANOFF: Thank you. 22 Up next, we've got caller 2211, and after that, will 23 be caller 0565. 24 Caller 2211, if you could please follow the prompts	4	Eagle Rock and Highland Park are a long-time
 have been calling saying that their communities share similar cultural and now, for Highland Park and Eagle Rock economic similarities, we would like to keep our communities together. Northeast Los Angeles, as like, you know, the previous caller was saying, has been a part of the community of Northeast Los Angeles for many years. And we would not like to see our communities split up. And Northeast L.A. area boundaries have been between the 134 Freeway, the 2 Freeway, and the 5 Freeway, and the enclave that reside within those communities are Northeast Los Angeles, not valley or San Gabriel Valley. Please keep our communities intact and let's keep Northeast Los Angeles the way it is. Thank you. MR. MANOFF: Thank you. Up next, we've got caller 2211, and after that, will be caller 0565. Caller 2211, if you could please follow the prompts 	5	community of the Northeast Los Angeles region. And we
8 similar cultural and now, for Highland Park and Eagle 9 Rock economic similarities, we would like to keep our 10 communities together. 11 Northeast Los Angeles, as like, you know, the 12 previous caller was saying, has been a part of the 13 community of Northeast Los Angeles for many years. And 14 we would not like to see our communities split up. And 15 Northeast L.A. area boundaries have been between the 134 16 Freeway, the 2 Freeway, and the 5 Freeway, and the 17 enclave that reside within those communities are 18 Northeast Los Angeles, not valley or San Gabriel Valley. 19 Please keep our communities intact and let's keep 20 Northeast Los Angeles the way it is. Thank you. 21 MR. MANOFF: Thank you. 22 Up next, we've got caller 2211, and after that, will 23 be caller 0565. 24 Caller 2211, if you could please follow the prompts	6	would like it to remain. Just as many of other people
 9 Rock economic similarities, we would like to keep our 10 communities together. 11 Northeast Los Angeles, as like, you know, the 12 previous caller was saying, has been a part of the 13 community of Northeast Los Angeles for many years. And 14 we would not like to see our communities split up. And 15 Northeast L.A. area boundaries have been between the 134 16 Freeway, the 2 Freeway, and the 5 Freeway, and the 17 enclave that reside within those communities are 18 Northeast Los Angeles, not valley or San Gabriel Valley. 19 Please keep our communities intact and let's keep 20 Northeast Los Angeles the way it is. Thank you. 21 MR. MANOFF: Thank you. 22 Up next, we've got caller 2211, and after that, will 23 be caller 0565. 24 Caller 2211, if you could please follow the prompts 	7	have been calling saying that their communities share
10 communities together. 11 Northeast Los Angeles, as like, you know, the 12 previous caller was saying, has been a part of the 13 community of Northeast Los Angeles for many years. And 14 we would not like to see our communities split up. And 15 Northeast L.A. area boundaries have been between the 134 16 Freeway, the 2 Freeway, and the 5 Freeway, and the 17 enclave that reside within those communities are 18 Northeast Los Angeles, not valley or San Gabriel Valley. 19 Please keep our communities intact and let's keep 20 Northeast Los Angeles the way it is. Thank you. 21 MR. MANOFF: Thank you. 22 Up next, we've got caller 2211, and after that, will 23 be caller 0565. 24 Caller 2211, if you could please follow the prompts	8	similar cultural and now, for Highland Park and Eagle
 Northeast Los Angeles, as like, you know, the previous caller was saying, has been a part of the community of Northeast Los Angeles for many years. And we would not like to see our communities split up. And Northeast L.A. area boundaries have been between the 134 Freeway, the 2 Freeway, and the 5 Freeway, and the enclave that reside within those communities are Northeast Los Angeles, not valley or San Gabriel Valley. Please keep our communities intact and let's keep Northeast Los Angeles the way it is. Thank you. MR. MANOFF: Thank you. Up next, we've got caller 2211, and after that, will be caller 0565. Caller 2211, if you could please follow the prompts 	9	Rock economic similarities, we would like to keep our
previous caller was saying, has been a part of the community of Northeast Los Angeles for many years. And we would not like to see our communities split up. And Northeast L.A. area boundaries have been between the 134 Freeway, the 2 Freeway, and the 5 Freeway, and the enclave that reside within those communities are Northeast Los Angeles, not valley or San Gabriel Valley. Please keep our communities intact and let's keep Northeast Los Angeles the way it is. Thank you. MR. MANOFF: Thank you. Up next, we've got caller 2211, and after that, will be caller 0565. Caller 2211, if you could please follow the prompts	10	communities together.
<pre>13 community of Northeast Los Angeles for many years. And 14 we would not like to see our communities split up. And 15 Northeast L.A. area boundaries have been between the 134 16 Freeway, the 2 Freeway, and the 5 Freeway, and the 17 enclave that reside within those communities are 18 Northeast Los Angeles, not valley or San Gabriel Valley. 19 Please keep our communities intact and let's keep 20 Northeast Los Angeles the way it is. Thank you. 21 MR. MANOFF: Thank you. 22 Up next, we've got caller 2211, and after that, will 23 be caller 0565. 24 Caller 2211, if you could please follow the prompts</pre>	11	Northeast Los Angeles, as like, you know, the
14 we would not like to see our communities split up. And 15 Northeast L.A. area boundaries have been between the 134 16 Freeway, the 2 Freeway, and the 5 Freeway, and the 17 enclave that reside within those communities are 18 Northeast Los Angeles, not valley or San Gabriel Valley. 19 Please keep our communities intact and let's keep 20 Northeast Los Angeles the way it is. Thank you. 21 MR. MANOFF: Thank you. 22 Up next, we've got caller 2211, and after that, will 23 be caller 0565. 24 Caller 2211, if you could please follow the prompts	12	previous caller was saying, has been a part of the
 Northeast L.A. area boundaries have been between the 134 Freeway, the 2 Freeway, and the 5 Freeway, and the enclave that reside within those communities are Northeast Los Angeles, not valley or San Gabriel Valley. Please keep our communities intact and let's keep Northeast Los Angeles the way it is. Thank you. MR. MANOFF: Thank you. Up next, we've got caller 2211, and after that, will be caller 0565. Caller 2211, if you could please follow the prompts 	13	community of Northeast Los Angeles for many years. And
 16 Freeway, the 2 Freeway, and the 5 Freeway, and the 17 enclave that reside within those communities are 18 Northeast Los Angeles, not valley or San Gabriel Valley. 19 Please keep our communities intact and let's keep 20 Northeast Los Angeles the way it is. Thank you. 21 MR. MANOFF: Thank you. 22 Up next, we've got caller 2211, and after that, will 23 be caller 0565. 24 Caller 2211, if you could please follow the prompts 	14	we would not like to see our communities split up. And
<pre>17 enclave that reside within those communities are 18 Northeast Los Angeles, not valley or San Gabriel Valley. 19 Please keep our communities intact and let's keep 20 Northeast Los Angeles the way it is. Thank you. 21 MR. MANOFF: Thank you. 22 Up next, we've got caller 2211, and after that, will 23 be caller 0565. 24 Caller 2211, if you could please follow the prompts</pre>	15	Northeast L.A. area boundaries have been between the 134
 Northeast Los Angeles, not valley or San Gabriel Valley. Please keep our communities intact and let's keep Northeast Los Angeles the way it is. Thank you. MR. MANOFF: Thank you. Up next, we've got caller 2211, and after that, will be caller 0565. Caller 2211, if you could please follow the prompts 	16	Freeway, the 2 Freeway, and the 5 Freeway, and the
Please keep our communities intact and let's keep Northeast Los Angeles the way it is. Thank you. MR. MANOFF: Thank you. Up next, we've got caller 2211, and after that, will be caller 0565. Caller 2211, if you could please follow the prompts	17	enclave that reside within those communities are
 Northeast Los Angeles the way it is. Thank you. MR. MANOFF: Thank you. Up next, we've got caller 2211, and after that, will be caller 0565. Caller 2211, if you could please follow the prompts 	18	Northeast Los Angeles, not valley or San Gabriel Valley.
MR. MANOFF: Thank you. Up next, we've got caller 2211, and after that, will be caller 0565. Caller 2211, if you could please follow the prompts	19	Please keep our communities intact and let's keep
Up next, we've got caller 2211, and after that, will be caller 0565. Caller 2211, if you could please follow the prompts	20	Northeast Los Angeles the way it is. Thank you.
<pre>23 be caller 0565. 24 Caller 2211, if you could please follow the prompts</pre>	21	MR. MANOFF: Thank you.
24 Caller 2211, if you could please follow the prompts	22	Up next, we've got caller 2211, and after that, will
	23	be caller 0565.
25 to unmute. Go ahead; the floor is yours.	24	Caller 2211, if you could please follow the prompts
	25	to unmute. Go ahead; the floor is yours.



ecribers

	209
1	MALE SPEAKER: Hello. I'm calling in on behalf of
2	Pat West. I'll be reading a letter that Mr. West
3	submitted into the record today.
4	"My name is Patrick West, and I'm a long-time
5	resident of Cypress. We love our city and our community.
6	My family and I have been civically engaged across the
7	region for decades. I've been following with interest
8	the redistricting process, and I wanted to share a
9	thought with you about your Assembly presentation this
10	week.
11	In your Congressional maps, you place us with our
12	neighbors in Long Beach and Los Alamitos. As a former
13	city manager of Long Beach, this is fantastic. Cypress
14	and Long Beach border each other and are part of each
15	other's larger community. In your Assembly presentation,
16	there was direction by Commissioner Akutagawa to move
17	Cypress out of the Little Saigon district, which makes
18	sense.
19	I would recommend and request that you also include
20	Cypress with Long Beach and our neighbor Los Alamitos to
21	the south. If you need to move population out of the
22	Long Beach based Assembly district, perhaps Lakewood can
23	continue to be grouped with other cities in southeast Los
24	Angeles.
25	That would still keep Lakewood and North Long Beach

1	together and keep Lakewood with Long Beach in Senate and
2	Congress. These changes may serve Voting Rights Act
3	considerations more appropriately as well. I hope you
4	will consider adding Cypress to the Assembly plan with
5	Los Alamitos and Long Beach. Thank you."
6	And again, that was on behalf of Pat West of
7	Cypress.
8	MR. MANOFF: Thank you.
9	Next up, we will have caller 0565, and after that,
10	we will have caller 6252. And for those who are calling
11	in to give comments, just a reminder, if you could please
12	press star 9 to raise your hand. We see a lot of hands.
13	But we just want anybody who has recently called in.
14	Just a reminder, please press star 9 to raise your hand.
15	Again, we've got caller 0565, and after that, will
16	be 6252.
17	Caller 0565, please follow the prompts to unmute by
18	pressing star 6. Go ahead; the floor is yours.
19	MS. JONES: Yeah. Hi. Can you hear me?
20	MR. MANOFF: We sure can, go ahead.
21	MS. JONES: Hi. My name is Jennifer Jones (ph.) and
22	I am a resident of Simi Valley. Commissioners, first
23	off, thank you very much for all of the time, energy, and
24	effort you have put in to trying to do the right thing
25	and accommodate with the map drawing and make sure



1 everybody's voice is heard.

2	So I do appreciate that. The reason I'm calling is,
3	one, I would like to keep Simi Valley whole. Right now,
4	we have a sliver of Simi Valley that is not part of
5	Congressional district. So we would like all of Simi
6	Valley in one district.
7	And I would also like to have us with Santa Clarita
8	Valley. We have a lot in common with Santa Clarita
9	Valley; the aerospace, film industry, first responders.
10	We share resources in regards to any wildfires that may
11	be happening in both cities, on top of Magic Mountain.
12	Every single student in Simi Valley has a season
13	pass to go to Magic Mountain. I even have a season pass
14	to go to Magic Mountain. So a lot of community members
15	in Simi Valley actually travel to Santa Clarita and send
16	money there in the community because it's very similar to
17	Simi Valley.
18	So I hope that you can keep Simi Valley whole, Santa
19	Clarita whole, and keep Simi Valley and Santa Clarita
20	together. Thank you very much.
21	MR. MANOFF: Thank you so much.
22	Next up, we'll have caller 6252, and after that,
23	will be caller 3898.
24	Caller 6252, if you could follow the prompts to
25	unmute. If you could please press star 6. Go ahead; the

1 floor is yours.

2	MS. HUTCHINSON: Thank you very much. This is Helen
3	Hutchinson with the League of Women Voters of California.
4	I'm calling in about a letter that was submitted earlier
5	today from the league and from Common Cause, California.
6	It deals with opportunities for meaningful public
7	comments during your meetings. The details are in the
8	letter.
9	But please be consistent about when and how you take
10	public comment in all of your meetings. And in multi-day
11	meetings, please allow for public comment at least once
12	per day. We really appreciate the fact that that
13	happened these last two days.
14	And in your business meetings, please allow for
15	public comments for each substantive topic or discussion.
16	Thanks again, very much.
17	MR. MANOFF: Thank you.
18	Up next, we've got 3898, and after that, will be
19	caller 5819.
20	Caller 3898, if you could please follow the prompts
21	to unmute. Go ahead; the floor is yours.
22	MS. SCHOEN: Good afternoon, Commissioners. My name
23	is Casey Schoen (ph.) and I am calling from Long Beach.
24	I've been watching your Congressional visualization
25	discussion today, and I just want thank you for keeping

ecribers

1 our community together, not just for the Congressional 2 line but for the State Senate and mostly in the Assembly 3 as well. As you know for my neighbors who've already called 4 5 in, Long Beach is a special place. We are a diverse and inclusive community and supportive of so many cultures. 6 7 So thank you for keeping us together. 8 As a major city of the L.A., OC border, Long Beach 9 has historically been a great neighbor to our boarding 10 L.A. County cities to our north and our Orange County 11 neighbors to the east and south. 12 Earlier today, we heard a commissioner voice direction to add more cites to our north to the current 13 14 visualization, including Paramount and South Gate. We 15 completely agree that Paramount is a city that is much 16 more connected with us, Bellflower, Lakewood, Signal 17 Hill, and Hawaiian Gardens, the cities we are currently 18 grouped with. 19 However, Southgate is much more of a southeast L.A. 20 community than a community that organizes with us. Ι 21 expect that residents from South Gate will also make this 22 case in the future. We also heard earlier today, 23 direction given to remove Rossmoor, Los Al, and Cypress 24 from our current district visualization. 25 We have traditionally been in federal district with



www.escribers.net | 800-257-0885

cribers

	214
1	these Orange County neighbors, and we love working with
2	these cities. We share very similar costal community
3	experiences
4	MR. MANOFF: Thirty seconds.
5	FEMALE SPEAKER: with these cities and believe we
6	belong together in one Congressional district. If
7	population is a concern, we ask the commission to
8	consider keeping Rossmoor, Los Al, and Cypress in the
9	North Long Beach area visualization and going as far
10	north as Paramount.
11	MR. MANOFF: Fifteen.
12	FEMALE SPEAKER: But we know that there are many
13	options you have to consider. Ultimately, we want to be
14	supportive of you all and thank you for ideas. Thank
15	you.
16	MR. MANOFF: Thank you.
17	Up next, we've got caller 5819, and after that, will
18	be caller 7296.
19	Caller 5819, you can now unmute by pressing star 6.
20	Again, that's caller 5819, if you could please follow the
21	prompts to unmute at this time by pressing star 6. The
22	floor is yours.
23	MR. PERRY: Thank you. Michael Perry (ph.) here
24	from Big Bear Lake, California, thirty-eight-year
25	resident, and I appreciate all of the council's hard



1	work. We are as the council's commented, we are a
2	rural community here in Big Bear Lake. And we do support
3	the Congressional visualization, B-E-A-V-I-C-V-A-L, and
4	the Assembly visualization, V-I-C-V-A-L-H-I-G-D-E-F,
5	which keeps our rural Big Bear Valley united with the
6	rural desert communities in the High Desert around us.
7	And this this is very important for our community to
8	stay connected to other small communities and rural
9	communities that have the same common interest that we do
10	in our resources and our economy. Too often, our small
11	communities feels left out.
12	And in this case, the commission is really showing
13	that they have listened to our concerns and that they are
14	responding to our concerns. So thank you so much for all
15	of your efforts on behalf of our small rural communities.
16	MR. MANOFF: Thank you.
17	Up next, we've got caller 7296, and after that, will
18	be caller 6886.
19	Caller 7296, if you could please follow the prompts
20	to unmute by pressing star 6. Go ahead; the floor is
21	yours.
22	MS. KITAMURA: Thank you for your hard work,
23	Commissioners. It's good to hear some of the changes
24	that you're making during the visualization process.
25	This is Deanna Kitamura, calling again from Asian



1	Americans Advancing Justice, Asian Law caucus, calling on
2	behalf of the AAPI and AMEMSA State Redistricting
3	Collaborative.
4	You had questions about Gardena and Torrance and
5	where it might be cut. The community would prefer the
6	two cities kept whole and together if possible. But they
7	would prefer you prioritize keeping the COI whole over
8	having the two cities whole.
9	And if you're talking about where to cut, the
10	community lives just starts in Gardena in the southern
11	part portion of Gardena just above Moraine (ph.) and
12	they live in Torrance. The bulk lived east of Hawthorne.
13	So if you have to cut, that is where the community would
14	prefer the cuts to happen in those cities.
15	And hopefully, one or the other and both of the
16	those cuts in the cities. And with the time I have
17	remaining, I just wanted to add that in our Assembly in
18	Southern California Congressional proposals, we drew more
19	Latino opportunity districts in the visualizations tab.
20	And I urge you to assess whether you need to draw
21	additional districts in order to comply with the voting
22	rights act. Thank you.
23	MR. MANOFF: Thank you.
24	Up next, we've got caller 6886, and after that, will
25	be caller 0331.

1 Caller 6886, if you could please follow the prompts 2 to unmute. Again, that's caller with the last four 3 digits, 6886, you can now unmute by pressing star 6. Go 4 ahead; the floor -- oh. It looks like you muted again. 5 Try it one more time, caller 6886 please press -- go ahead; the floor is yours. 6 7 MR. GALE: Thank you, Commissioners and staff for the opportunity to address you today. My name is Darin 8 9 Gale. I live Sutter County. I'm the former deputy city 10 manager for the City of Yuba City. I want to express, 11 first, my appreciation to the commission for your service 12 to the state and for taking in the consideration the 13 feedback to receive for myself and many others from the 14 north state as part as your process. 15 As you know, there's a deep desire up here in the 16 northern Sacramento Valley communities to stay together, 17 the counties of Butte, Yuba, and Sutter, as well as 18 Tehama, Glen (ph.) Colusa, make up our bowl-shaped 19 valley. Unlike other parts of the state, our population 20 is really spread out across large land masses. 21 Chico and Redding are the only two cities in our 22 regions with populations greater than 100,000. We truly 2.3 are the definition of a small-town America. And we 24 really take great pride in that. Many of us often feel

25



ignored by government in California, not because of the

1	quality of our representative but because we are so
2	vastly outnumbered by other parts of the state.
3	We feel our voice just isn't heard in the state with
4	40 million people. That's why it's important for us not
5	to be drawn into districts that includes large urban
6	areas. I understand that some of the commissions
7	districts would attach us with Yolo, even Solano Counties.
8	And I that you will try to avoid that.
9	If you're form L.A. or San Francisco, Yolo may seem
10	like a large farming community but to us, Yolo County is
11	really an urban area. And and we do not share a lot
12	in common with both Davis and West Sacramento. They're
13	on the I-80 corridor and it makes much more sense to
14	connect them with the Delta or the Sacra varia (ph.)
15	Once again, I appreciate you listening to our
16	comments. And thank you for you for serving on the
17	commission.
18	MR. MANOFF: Thank you.
19	Up next, we've got caller 0331, and after that, will
20	be caller 3422.
21	Caller 0331, if you could please follow the prompts
22	to unmute at this time by pressing star 6. Go ahead; the
23	floor is yours.
24	MALE SPEAKER: Thank you very much. My name is
25	Wayne (ph.) calling from Fresno. The city of Fresno is a

ecribers

www.escribers.net | 800-257-0885

218

1majority of Latino city. And our Latino community is2important. We have similar interests and needs. And I3think we should be together in Congress, Assembly, and4Senate. As the commission draws anchor district in the5central valley, they should include the majority of the6City of Fresno in this anchor district to ensure the7Latino community is not being separated from each other.8There is an ability to draw an anchor district that9includes most of Fresno, with the exception of northeast10Fresno. The current maps skip over Latino precincts in11Fresno, which I do not think is the intention of the12commission and should not be done.13This would harm the ability of the Latino community14to elect a representative of their choice. So I urge the15commission to reconsider separating the Latino community16in Fresno. Thank you very much for your time.17MR. MANOFF: Thank you.18Up next, we've got caller 3422, and after that, will19be caller 1447.20Caller 3422, if you could please follow the prompts21to unmute. Caller 3422, go ahead. The floor is yours.22MR. MANOFF: We sure can. Please go ahead.23MR. MANOFF: We sure can. Please go ahead.24MS. SALAS: Okay. Hi. My name is Juanita Salas25(ph.). I called the commission in the past. I want to		
 think we should be together in Congress, Assembly, and Senate. As the commission draws anchor district in the central valley, they should include the majority of the City of Fresno in this anchor district to ensure the Latino community is not being separated from each other. There is an ability to draw an anchor district that includes most of Fresno, with the exception of northeast Fresno. The current maps skip over Latino precincts in Fresno, which I do not think is the intention of the commission and should not be done. This would harm the ability of the Latino community to elect a representative of their choice. So I urge the commission to reconsider separating the Latino community in Fresno. Thank you Up next, we've got caller 3422, and after that, will be caller 1447. Caller 3422, if you could please follow the prompts to unmute. Caller 3422, go ahead. The floor is yours. MR. MANOFF: We sure can. Please go ahead. MS. SALAS: Okay. Hi. My name is Juanita Salas 	1	majority of Latino city. And our Latino community is
 4 Senate. As the commission draws anchor district in the 5 central valley, they should include the majority of the 6 City of Fresno in this anchor district to ensure the 7 Latino community is not being separated from each other. 8 There is an ability to draw an anchor district that 9 includes most of Fresno, with the exception of northeast 10 Fresno. The current maps skip over Latino precincts in 11 Fresno, which I do not think is the intention of the 12 commission and should not be done. 13 This would harm the ability of the Latino community 14 to elect a representative of their choice. So I urge the 15 commission to reconsider separating the Latino community 16 in Fresno. Thank you very much for your time. 17 MR. MANOFF: Thank you. 18 Up next, we've got caller 3422, and after that, will 19 be caller 1447. 20 Caller 3422, if you could please follow the prompts 21 to unmute. Caller 3422, go ahead. The floor is yours. 22 MS. SALAS: Hi. Can you hear me? 23 MR. MANOFF: We sure can. Please go ahead. 24 MS. SALAS: Okay. Hi. My name is Juanita Salas 	2	important. We have similar interests and needs. And I
 central valley, they should include the majority of the City of Fresno in this anchor district to ensure the Latino community is not being separated from each other. There is an ability to draw an anchor district that includes most of Fresno, with the exception of northeast Fresno. The current maps skip over Latino precincts in Fresno, which I do not think is the intention of the commission and should not be done. This would harm the ability of the Latino community to elect a representative of their choice. So I urge the commission to reconsider separating the Latino community in Fresno. Thank you very much for your time. MR. MANOFF: Thank you. Up next, we've got caller 3422, and after that, will be caller 1447. Caller 3422, if you could please follow the prompts to unmute. Caller 3422, go ahead. The floor is yours. MS. SALAS: Hi. Can you hear me? MR. MANOFF: We sure can. Please go ahead. MS. SALAS: Okay. Hi. My name is Juanita Salas 	3	think we should be together in Congress, Assembly, and
 6 City of Fresno in this anchor district to ensure the 7 Latino community is not being separated from each other. 8 There is an ability to draw an anchor district that 9 includes most of Fresno, with the exception of northeast 10 Fresno. The current maps skip over Latino precincts in 11 Fresno, which I do not think is the intention of the 12 commission and should not be done. 13 This would harm the ability of the Latino community 14 to elect a representative of their choice. So I urge the 15 commission to reconsider separating the Latino community 16 in Fresno. Thank you very much for your time. 17 MR. MANOFF: Thank you. 18 Up next, we've got caller 3422, and after that, will 19 be caller 1447. 20 Caller 3422, if you could please follow the prompts 21 to unmute. Caller 3422, go ahead. The floor is yours. 22 MS. SALAS: Hi. Can you hear me? 23 MR. MANOFF: We sure can. Please go ahead. 24 MS. SALAS: Okay. Hi. My name is Juanita Salas 	4	Senate. As the commission draws anchor district in the
 Latino community is not being separated from each other. There is an ability to draw an anchor district that includes most of Fresno, with the exception of northeast Fresno. The current maps skip over Latino precincts in Fresno, which I do not think is the intention of the commission and should not be done. This would harm the ability of the Latino community to elect a representative of their choice. So I urge the commission to reconsider separating the Latino community in Fresno. Thank you very much for your time. MR. MANOFF: Thank you. Up next, we've got caller 3422, and after that, will be caller 1447. Caller 3422, if you could please follow the prompts to unmute. Caller 3422, go ahead. The floor is yours. MS. SALAS: Hi. Can you hear me? MR. MANOFF: We sure can. Please go ahead. MS. SALAS: Okay. Hi. My name is Juanita Salas 	5	central valley, they should include the majority of the
8There is an ability to draw an anchor district that9includes most of Fresno, with the exception of northeast10Fresno. The current maps skip over Latino precincts in11Fresno, which I do not think is the intention of the12commission and should not be done.13This would harm the ability of the Latino community14to elect a representative of their choice. So I urge the15commission to reconsider separating the Latino community16in Fresno. Thank you very much for your time.17MR. MANOFF: Thank you.18Up next, we've got caller 3422, and after that, will19be caller 1447.20Caller 3422, if you could please follow the prompts21to unmute. Caller 3422, go ahead. The floor is yours.22MR. MANOFF: We sure can. Please go ahead.23MR. MANOFF: We sure can. Please go ahead.24MS. SALAS: Okay. Hi. My name is Juanita Salas	6	City of Fresno in this anchor district to ensure the
 includes most of Fresno, with the exception of northeast Fresno. The current maps skip over Latino precincts in Fresno, which I do not think is the intention of the commission and should not be done. This would harm the ability of the Latino community to elect a representative of their choice. So I urge the commission to reconsider separating the Latino community in Fresno. Thank you very much for your time. MR. MANOFF: Thank you. Up next, we've got caller 3422, and after that, will be caller 1447. Caller 3422, if you could please follow the prompts to unmute. Caller 3422, go ahead. The floor is yours. MR. MANOFF: We sure can. Please go ahead. MS. SALAS: Okay. Hi. My name is Juanita Salas 	7	Latino community is not being separated from each other.
 Fresno. The current maps skip over Latino precincts in Fresno, which I do not think is the intention of the commission and should not be done. This would harm the ability of the Latino community to elect a representative of their choice. So I urge the commission to reconsider separating the Latino community in Fresno. Thank you very much for your time. MR. MANOFF: Thank you. Up next, we've got caller 3422, and after that, will be caller 1447. Caller 3422, if you could please follow the prompts to unmute. Caller 3422, go ahead. The floor is yours. MR. MANOFF: We sure can. Please go ahead. MS. SALAS: Okay. Hi. My name is Juanita Salas 	8	There is an ability to draw an anchor district that
 Fresno, which I do not think is the intention of the commission and should not be done. This would harm the ability of the Latino community to elect a representative of their choice. So I urge the commission to reconsider separating the Latino community in Fresno. Thank you very much for your time. MR. MANOFF: Thank you. Up next, we've got caller 3422, and after that, will be caller 1447. Caller 3422, if you could please follow the prompts to unmute. Caller 3422, go ahead. The floor is yours. MS. SALAS: Hi. Can you hear me? MR. MANOFF: We sure can. Please go ahead. MS. SALAS: Okay. Hi. My name is Juanita Salas 	9	includes most of Fresno, with the exception of northeast
 commission and should not be done. This would harm the ability of the Latino community to elect a representative of their choice. So I urge the commission to reconsider separating the Latino community in Fresno. Thank you very much for your time. MR. MANOFF: Thank you. Up next, we've got caller 3422, and after that, will be caller 1447. Caller 3422, if you could please follow the prompts to unmute. Caller 3422, go ahead. The floor is yours. MS. SALAS: Hi. Can you hear me? MR. MANOFF: We sure can. Please go ahead. MS. SALAS: Okay. Hi. My name is Juanita Salas 	10	Fresno. The current maps skip over Latino precincts in
 13 This would harm the ability of the Latino community 14 to elect a representative of their choice. So I urge the 15 commission to reconsider separating the Latino community 16 in Fresno. Thank you very much for your time. 17 MR. MANOFF: Thank you. 18 Up next, we've got caller 3422, and after that, will 19 be caller 1447. 20 Caller 3422, if you could please follow the prompts 21 to unmute. Caller 3422, go ahead. The floor is yours. 22 MS. SALAS: Hi. Can you hear me? 23 MR. MANOFF: We sure can. Please go ahead. 24 MS. SALAS: Okay. Hi. My name is Juanita Salas 	11	Fresno, which I do not think is the intention of the
 to elect a representative of their choice. So I urge the commission to reconsider separating the Latino community in Fresno. Thank you very much for your time. MR. MANOFF: Thank you. Up next, we've got caller 3422, and after that, will be caller 1447. Caller 3422, if you could please follow the prompts to unmute. Caller 3422, go ahead. The floor is yours. MS. SALAS: Hi. Can you hear me? MR. MANOFF: We sure can. Please go ahead. MS. SALAS: Okay. Hi. My name is Juanita Salas 	12	commission and should not be done.
 15 commission to reconsider separating the Latino community 16 in Fresno. Thank you very much for your time. 17 MR. MANOFF: Thank you. 18 Up next, we've got caller 3422, and after that, will 19 be caller 1447. 20 Caller 3422, if you could please follow the prompts 21 to unmute. Caller 3422, go ahead. The floor is yours. 22 MS. SALAS: Hi. Can you hear me? 23 MR. MANOFF: We sure can. Please go ahead. 24 MS. SALAS: Okay. Hi. My name is Juanita Salas 	13	This would harm the ability of the Latino community
 in Fresno. Thank you very much for your time. MR. MANOFF: Thank you. Up next, we've got caller 3422, and after that, will be caller 1447. Caller 3422, if you could please follow the prompts to unmute. Caller 3422, go ahead. The floor is yours. MS. SALAS: Hi. Can you hear me? MR. MANOFF: We sure can. Please go ahead. MS. SALAS: Okay. Hi. My name is Juanita Salas 	14	to elect a representative of their choice. So I urge the
 MR. MANOFF: Thank you. Up next, we've got caller 3422, and after that, will be caller 1447. Caller 3422, if you could please follow the prompts to unmute. Caller 3422, go ahead. The floor is yours. MS. SALAS: Hi. Can you hear me? MR. MANOFF: We sure can. Please go ahead. MS. SALAS: Okay. Hi. My name is Juanita Salas 	15	commission to reconsider separating the Latino community
 Up next, we've got caller 3422, and after that, will be caller 1447. Caller 3422, if you could please follow the prompts to unmute. Caller 3422, go ahead. The floor is yours. MS. SALAS: Hi. Can you hear me? MR. MANOFF: We sure can. Please go ahead. MS. SALAS: Okay. Hi. My name is Juanita Salas 	16	in Fresno. Thank you very much for your time.
 19 be caller 1447. 20 Caller 3422, if you could please follow the prompts 21 to unmute. Caller 3422, go ahead. The floor is yours. 22 MS. SALAS: Hi. Can you hear me? 23 MR. MANOFF: We sure can. Please go ahead. 24 MS. SALAS: Okay. Hi. My name is Juanita Salas 	17	MR. MANOFF: Thank you.
 Caller 3422, if you could please follow the prompts to unmute. Caller 3422, go ahead. The floor is yours. MS. SALAS: Hi. Can you hear me? MR. MANOFF: We sure can. Please go ahead. MS. SALAS: Okay. Hi. My name is Juanita Salas 	18	Up next, we've got caller 3422, and after that, will
 to unmute. Caller 3422, go ahead. The floor is yours. MS. SALAS: Hi. Can you hear me? MR. MANOFF: We sure can. Please go ahead. MS. SALAS: Okay. Hi. My name is Juanita Salas 	19	be caller 1447.
 MS. SALAS: Hi. Can you hear me? MR. MANOFF: We sure can. Please go ahead. MS. SALAS: Okay. Hi. My name is Juanita Salas 	20	Caller 3422, if you could please follow the prompts
 23 MR. MANOFF: We sure can. Please go ahead. 24 MS. SALAS: Okay. Hi. My name is Juanita Salas 	21	to unmute. Caller 3422, go ahead. The floor is yours.
24 MS. SALAS: Okay. Hi. My name is Juanita Salas	22	MS. SALAS: Hi. Can you hear me?
	23	MR. MANOFF: We sure can. Please go ahead.
25 (ph.). I called the commission in the past. I want to	24	MS. SALAS: Okay. Hi. My name is Juanita Salas
	25	(ph.). I called the commission in the past. I want to



thank you for taking our testimony seriously and making
sure that the Imperial County is drawn in with East
Coachella. We want to encourage you to continue mapping
Imperial County with Coachella at the Assembly, Senate,
and Congressional seats. We especially want to make sure
the commission conserve the Voting Rights Act on the
Senate seat. Again, thank you for your hard work. Thank
you.
MR. MANOFF: Thank you.
Up next, we've got caller 1447, and after that, will
be caller 4165.
Caller 1447, if you could please press star 6 to
unmute. Go ahead. The floor is yours.
MR. CARSON: Thank you. Hi. My name is Dan Carson.
I'm a councilmember from Davis, California. I'm very
much concerned about the proposed Senate and
Congressional maps, the visualizations, and how they
would move Davis and Yolo County into a districts that
would stretch all the way to the Oregon border, about 250
miles.
We believe the Assembly map that affects us is
generally reasonable but could be improved. As I
mentioned in terms of the Senate and Congressional maps,
it it would join our pretty urban area with a vast
array of sparsely populated rural areas.



1 It divorces our city and county from adjoining urban 2 and suburban areas in the Sacramento metropolitan area, map of Solano, East Bay, and Northern Sacramento Valley. 3 4 All of these things are a much better fit for us. So we 5 view this as a radical and unfortunate departure from the existing boundary lines we have. 6 7 Right now, we're in a much more compact geographic area comprised of mid-sized urban/suburban communities 8 9 that have a coherent community of interest. The new 10 Congressional and Senate lines are contrary we believe to 11 the principles upon which the state commission is 12 supposed to operate. And it would greatly hinder and 13 effect of representation of residents in the city of 14 Davis and Yolo County. 15 The other concern we have, on a whole on the 16 Assembly district, as I said, we think is a reasonable 17 one. 18 Thirty seconds. MR. MANOFF: 19 MR. CARSON: But we are concerned -- we are 20 concerned that the draft map excludes El Macero from the 21 redrawn Assembly district, which is an unincorporated --22 they're right next to the (indiscernible) Davis. We're 2.3 also concerned it inappropriately excludes Winters. 24 Our county --25 MR. MANOFF: Fifteen.

www.escribers.net | 800-257-0885

cribers

	222
1	MR. CARSON: serves as a model of
2	interjurisdictional collaboration and with this, is a
3	great partner with us. Don't divorce us, please.
4	MR. MANOFF: Thank you so much.
5	Up next, we've caller 4165, and on deck, we've got
6	caller 2915.
7	Caller 4165, if you could please follow the prompts
8	to unmute. Please press star 6. Again, caller 4165, you
9	can now unmute by pressing star 6. Caller 4165, one more
10	time, you can now unmute by pressing star 6.
11	All right. We will come back to you, 4165.
12	Up next, we've got caller 2915, and after that, will
13	be caller 4340.
14	Caller 2915, if you could please follow the prompts
15	to unmute by pressing star 6. Go ahead; the floor is
16	yours.
17	FEMALE SPEAKER: Good afternoon, Commissioners, and
18	happy Friday. My name is Maritza (ph.). I'm with the
19	organization Power California. I am calling on behalf of
20	visualizations in the San Joaquin Valley. I, myself,
21	being born and raised in the San Joaquin Valley, I'll
22	specifically be talking about Assembly visualization,
23	page 45, 10/27. A lot of these comments though can also
24	relate to visualization visualizations at the other
25	levels. So to start off with the Merced County, that's



on page 45, just want to take into consideration that we would like the commission to, instead of going north and south, pull west to include most of -- to include the rest of Merced County, and then also include communities in West Fresno County, such as Los Banos, Firebaugh, Mendota, and Dos Palos.

7 And moving to the Fresno map that's presented here, 8 so knowing the City of Fresno will need to be split. Do 9 want to also echo comments around having electing a VRAC in Fresno, and so taking into consideration that there is 10 11 a north-south divide in the City of Fresno. Typically, 12 Shaw and -- Shaw as the dividing line, and so this map 13 should include South Fresno and West Fresno together, and 14 exclude North Fresno and Clovis, and rather have North 15 Fresno --16 Thirty seconds. MR. MANOFF: 17 FEMALE SPEAKER: -- and Clovis in the map with 18 Madera, specifically those areas of Madera Rancho, and 19 Bonadelle Ranchos as well. 20 There is a long history of redlining and racism in 21 Fresno, and disinvestment (ph.) in South and West 22 Fresno --

23 MR. MANOFF: Fifteen seconds.

FEMALE SPEAKER: -- but we cannot -- so I want to take into consideration the historic discrimination, and



1	make sure that we have proper representation and fairness
2	in these maps. Thank you for your time.
3	MR. MANOFF: Thank you. And just a time check. Our
4	lines are closing in one minute. For those who have
5	called in, we are going to get to your calls, so please
6	stay connected with your hands raised. Again, if you
7	called in to give comment, please press star 9, to raise
8	your hand; that will raise your hand for the comment
9	moderator. And those liens are closed. Again, please
10	stay connected.
11	Up next we've got caller 4340, and after that, we'll
12	have caller 7474. Caller 4340, if you could please
13	follow the prompts to unmute by pressing star 6; go
14	ahead; the floor is yours.
15	MS. LADDISH: Thank you. My name is Kate Laddish,
16	K-A-T-E L-A-D-D-I-S-H. I live in the Yolo County, City
17	of Winters, which is on the Yolo-Solano Line just down
18	the road from Napa, and where the Coast Range and Central
19	Valley meet. We're connected to Bay Delta system by
20	Putah Creek, which has been restored, and now it's
21	(indiscernible) Chinook Salmon, and forms the wadeable
22	boundary between Yolo and Solano.
23	The area with the highest rate of wildfire ignitions
24	in the state is in the Greater Winters area where Yolo,
25	Solano, and Napa meet, and shared representation to



224

facilitate wildfire preparation, response, and recovery. Recreation at Lake Berryessa located in Napa, at the Yolo-Solano Napa line, is the major drive of Winters' economy, and management decisions there impact our city; children in Yolo and Solano attend Winters Joint Unified School District schools.

I urge you to unify Yolo and Solano counties and
districts, and to keep those counties whole. Yolo and
Solano are particularly closely intertwined, that share
economic, infrastructure, transportation, cultural,
educational, agricultural, and resource ties. We're the
connectors between the Bay Area and the Sacramento
regions.

14 Grouping Yolo and Solano in the northern end of the Delta with Napa would reflect the shared communities of 15 16 interest between these counties. I'm deeply concerned 17 that the visualizations for this week have most or all of 18 Yolo and Congressional and Senate districts that stretch 19 far north to the Oregon border and Northeastern Nevada. 20 Counties as different as Yolo, Siskiyou, and Modoc 21 would not be well served by these groupings. Districts 22 300 miles long would decrease access to representatives 23 by people with disabilities, and other access and 24 functional needs. I appreciate your discussion today, 25 pointing to --

225

cribers

1	MR. MANOFF: Thirty seconds.
2	MS. LADDISH: grouping Yolo and Solano, and
3	keeping these counties whole.
4	We refer to The Yolo Way. We collaborate county-
5	wide to seek innovative, equitable solutions to
6	challenges. The three-way split and the current Assembly
7	visualizations would significantly decrease our ability
8	to have appropriate representation, and to advocate for
9	assistance.
10	MR. MANOFF: Fifteen seconds.
11	MS. LADDISH: Carving Winters, part of Davis, West
12	Sacramento, and Clarksburg out of the rest of the county
13	does not reflect our county's cohesion. Thank you again,
14	so much for your work.
15	MR. MANOFF: Thank you. And as a reminder to our
16	callers, your comments are being interpreted today, if
17	you could please speak at a steady pace, and take your
18	time with county names and numbers as they are being
19	interpreted by both ASL and our live captioners.
20	All right; up next, we've got callers 7474, and
21	after that, will be caller 0405. Caller 7474, please
22	follow the prompts to unmute by pressing star 6. That's
23	for the caller with last four digits, 7474, if you could
24	please follow the prompts to unmute by pressing star 6.
25	I see you there. Go ahead; the floor is yours.

226



MALE SPEAKER: Thank you. Good afternoon. On
 behalf of our community in Bellflower, we thank you for
 now including us in the LB Harbor Visualization for
 Congressional Maps in L.A. County. We share so much with
 Long Beach, and we can be -- even be hard to tell where
 our city ends and theirs begins.

7 A lot of our friends live in Long Beach, and it's common for us to visit them and for them to come to us 8 9 too. It's our strong position that our community is best 10 served by being in the same Congressional district as our 11 neighbors in Long Beach and Lakewood. We share the same 12 roads, parks, and hospitals of these cities, and we even 13 share the same daily newspaper, the Long Beach Press-14 Telegram.

As you move forward through this process, please continue to align Bellflower with these regional partners, and similar communities, in the LB Harbor Congressional Visualization -- Visualization. It is incredibly important to us. Thank you for your service, and for your time.

MR. MANOFF: Thank you. Up next, we've got caller MR. MANOFF: Thank you. Up next, we've got caller and after that, will be caller 1323. Caller 0405, if you could please follow the prompts to unmute by pressing star 6? Go ahead; the floor is yours. MALE SPEAKER: Okay. Thank you, Commissioners for



1	your time and your service. And my comments are in
2	regards to Congressional district Southwest Riverside
3	10/27. I am glad to see that all of you have seen that
4	keeping the Orange County cities with Riverside County is
5	literally a mountain. There is a mountain of difference
6	between us and them, as far as our socio-economical, and
7	the way they're organized; and of course, the way that we
8	on the Riverside side do our things, where it's very
9	suburban.
10	And I also want to recognize and thank Commissioner
11	Kennedy for pointing out that if you remove Temecula City
12	from our area, that is an anchor city for us. That it
13	makes no sense to remove Temecula from us. They have
14	been largely without representation for the last ten
15	years because they are the only city in that current
16	Congressional district in Riverside County; and so to
17	do to do that that would be an injustice to them, and
18	to us, because we see them as our part of our COI.
19	I also want to comment on the Senate district,
20	Southwest Riverside County 10/27. I don't know if you
21	can explore combining two Assembly districts to make up
22	one Senate district, since it's essentially, they're half
23	and half. And so if that's possible, that
24	MR. MANOFF: Thirty seconds.
25	MALE SPEAKER: might make things here things a



1	lot easier instead of cutting everything up.
2	And of course we would also like to keep one or the
3	other, and that's (indiscernible) with this map is that
4	the City of Riverside County is being cut up into two
5	different districts.
6	MR. MANOFF: Fifteen seconds.
7	MALE SPEAKER: So if it's possible to put it back
8	together, that we would appreciate that, and maybe if we
9	can pick up cities to the east.
10	And so for that I just want express gratitude for
11	your time the time that you're putting into this, and
12	considering all of our options. Thank you.
13	MR. MANOFF: Thank you. Up next, we've got caller
14	1323, and after that, we'll have caller 8566. Caller
15	1323, if you could please follow the prompts by pressing
16	star 6 at this time. Again, for the caller with the last
17	four digits 1323, you can now unmute by pressing star 6.
18	One more time; caller 1323, please press star 6 to
19	unmute. All right, we're going to come back to you.
20	Up next we've got caller 8566, and after that, it
21	will be caller 5701. If caller 8566 could please unmute
22	by pressing star 6.
23	MR. ZUCKER: Hi. Can you hear me?
24	MR. MANOFF: We sure can, go ahead.
25	MR. ZUCKER: This is Lucas Zucker with CAUSE, for



Community Org representing farm workers in the Central Coast. I think Commission and staff did a great job with overall architecture of districts in our region. We'd strongly recommend a couple key tweaks particularly in the Assembly around the margins that are most pressing for voting rights.

7 First the Latino VRA Assembly District called Denzel 8 (ph.) now splits the farm worker towns of the Salinas 9 Valley, which are -- a very cohesive community of 10 interest, Soledad, Greenfield, and King City are 11 extremely similar connected to Gonzales in Salinas, and 12 farm workers in these towns travel and work at farms all 13 throughout the agricultural Salinas Valley which has 14 shared issues of groundwater pesticides, immigrant farm 15 worker rights. If you need to make some room, we'd 16 recommend removing Morgan Hill because that's more 17 connected with suburban Silicon Valley. 18 And second, the majority of people of color 19 coalition Assembly district called Ventura, now stretches 20 a little bit into southern Santa Barbara County, in 21 particular Montecito is literally one of the wealthiest 22 communities in the entire world. It's where Oprah, Ellen 23 DeGeneres, and now the British Royal Family live, and so

- 24 this is an incredibly inappropriate to put in the
- 25 district primarily made up of farm-worker communities.



1 So we'd recommend cutting out those parts of Santa 2 Barbara County, and maybe putting in some -- some or all 3 of Camarillo, which is more middle-class and part of the same agricultural plain as Oxnard. Thank you. 4 5 MR. MANOFF: Thank you. Up next, we've got caller 5701, and after them, will be caller 7791. Caller 5701, 6 7 would you please press star 6 to unmute at this time. Go 8 ahead; the floor is yours. 9 MALE SPEAKER: Thank you. Good afternoon, 10 Commissioners. My name is Nathan. I am calling from the 11 Fresno area, and I am calling to express some concern 12 over the way that our current visualizations are drawn. 13 At the Assembly, State Senate, and Congressional levels, 14 historically Fresno has had a majority Latino 15 Congressional, State Senate, and State Assembly seat, 16 with the further current visualization of Latino 17 communities all over the major Metro Fresno area are 18 disenfranchised and are split up into a number of 19 legislative seats. 20 We feel that this greatly disservices our community, 21 and makes it tougher for the Latino community to be able 22 to elect a representative that best serves their needs. 23 I draw particular attention to the commissioner's 24 comments on it being in the Northwest Fresno, together 25 with other parts of Fresno.

cribers

1 I think that you've heard a number of public 2 comments being made around keeping all of northwest, or northwest and northeast together with the City of Clovis 3 4 as a community of interest; and then keeping South Fresno 5 together with other parts of unincorporated Fresno County, and other rural communities into a district of 6 7 itself. So the community has been abundantly clear in what 8 9 we believe our communities of interest are, and how we 10 identify ourselves. We would ask this commission and 11 those making these decisions to be able to listen to us, 12 and take our feedback as we go forward in drawing these 13 lines. Thank you. 14 MR. MANOFF: Thank you. Up next, we've got caller 15 7791, and after that, it will be caller 2240. Caller 16 7791, will you please press star 6 to unmute? Caller 17 with the last four digits 7791, will you, please, follow 18 the prompts to unmute by pressing star 6? Go ahead; the 19 floor is yours. 20 MALE SPEAKER: Yes. As has already been stated, 21 it's important to recognize the enormous responsibility 22 that you guys have, and the work that you've been doing. 23 I'm a long-time resident of Simi Valley, and the major 24 issue that the commissioners have talked about, as well 25 as the public, is the importance of keeping communities



1 intact to ensure that their collective voices are heard, 2 and that each receives the representation that understands the needs and concerns of their communities. 3 4 And with that, I would ask that you keep Simi and 5 Moorpark together, along with Santa Clarita, in the same district as we have many shared values, needs, and 6 7 concerns. And again, thank you very much for your hard 8 work. 9 MR. MANOFF: Thank you. Up next, we have caller 10 2240, and after that, will be caller 9652. Caller 2240, 11 please follow the prompts to unmute at this time by 12 pressing star 6. That's caller with the last four digits 13 2240, if you could please follow the prompts to unmute by 14 pressing star 6. One more time, caller 2240, please 15 press star 6 to unmute. All right, we will come back to 16 you. 17 Up next, we've got caller 9652, and after that, we 18 will have caller 5592. Caller 9652 please press star 6 19 to unmute. 20 MS. ALLEN: Hello? 21 MR. MANOFF: Go ahead, the floor is yours. 22 MS. ALLEN: Okay. Thank you so much. Good 23 afternoon, Commissioners. This is Sky Allen again, from 24 IE United. Thank you for releasing these visualizations 25 and trying to balance out all of our thoughts about the

escribers

1	IE.
2	We do have some concerns, and I want to encourage
3	you all to take another look at the proposals that we
4	submitted. For Assembly, I want to uplift that our
5	proposal created seven VRA districts listed in the two
6	counties, and this one only has five, two of which are
7	right about 50 percent.
8	This is a big region. There are a lot of COIs that
9	we all want to keep whole, or as whole as far as
10	possible, but we also have large and growing communities
11	of color with distinct voting preferences, as your own
12	(indiscernible) analysis shows.
13	We worry that your new configuration of the High
14	Desert had a ripple effect that adversely impacted all of
15	the other VRA districts in the region, and that isn't
16	tradeoff we saw entirely gone to the west. Some of your
17	previous visualizations were closer to our Assembly
18	preferences. We would urge you to find ways not take
19	away any VRA Assembly districts.
20	With respect to Senate, we really oppose the San
21	Bernardino Riverside combined districts. We appreciate
22	your time to make the VRA district there, but there are
23	ways to do it that there's a VRA district in San
24	Bernardino and a VRA district in Riverside that more
25	reasonably respects those COIs.



1	Lastly, on Congressional map, Loma Linda, Grand
2	Terrace of Highland, we don't think should be included in
3	the San Bernardino District, having those cities included
4	severely weakens that VRA district, and we would prefer
5	you honor the COIs to the west, and group them more with
6	like Rialto and Fulton.
7	Also, in northwestern Riverside County, we'd like to
8	see that portion of Riverside south of the 60
9	MR. MANOFF: Thirty seconds.
10	MS. ALLEN: and east of the 91, swapped with
11	Latino communities in Corona in order to strengthen that
12	VRA district.
13	So in short, we see all of your hard work, and we
14	thank you for it. But we also worked really hard on
15	balancing VRA and COI considerations, and we encourage
16	you to
17	MR. MANOFF: Fifteen seconds.
18	MS. ALLEN: continue to review our proposal as
19	you do your redistricting in Inland Empire. Thank you so
20	much.
21	MR. MANOFF: Thank you. Up next, we've got caller
22	5592, and after that, will be caller 1036. Caller 5592,
23	you can now unmute by pressing star 6. Go ahead; the
24	floor is yours.
25	MALE SPEAKER: Hi, Good afternoon. Well, thank you

1 for the opportunity to speak, Commissioners. I'm calling 2 to express my support for a district here in Central 3 Valley that would include the majority of the City of 4 Fresno that encompasses the large Hispanic and Latino 5 community here. Our Hispanic-Latino community is an important demographic here in Fresno, and we share unique 6 7 education, housing, and employment needs, and should be 8 represented together in Congress, the Assembly, and the 9 Senate, not divided up. I know it's not the intent of the commission, but 10

the current map I see overlooks these important Latino 11 12 precincts. In order to provide an opportunity for our 13 Latino community to be fairly and adequately represented, 14 I encourage further consideration for a district that 15 includes most of Fresno, with the exception of Northeast 16 Fresno, in order to avoid separating the community in 17 Fresno, and maintaining a strong Latino voice. Thank 18 you. 19 MR. MANOFF: Thank you. 20 CHAIR TURNER: Thank you. And with that, I --21 MR. MANOFF: It looks like we've got time for one 22 more caller, before we break. 2.3 CHAIR TURNER: Okay. Let's try it. 24 MR. MANOFF: All right. Here we go. And again, 25 during the break, if you could please all stay connected.

236



1	We will be getting to your calls after the break.
2	Next up, we've got caller 1036, if you could follow
3	the prompts to unmute by pressing star 6. Go ahead; the
4	floor is yours.
5	MS. VARGAS: Thank you. I got right before the
6	break, awesome. Good afternoon, distinguished
7	Commissioners. My name is Analisa Vargas, and I'm the
8	lead community organizer with Communities for a New
9	California, also known as CNC. I'm a resident of the
10	City of Indio, and I grew up in the community of Thermal
11	located in the Eastern Coachella Valley. CNC is a member
12	of the IE redistricting hub, so this is general comment
13	in reference to the Assembly visualization.
14	CNC would like to provide input and say that the IE
15	hub redistricting maps meet the qualifications of our VRA
16	district and CVAP, and we recommended that you accept the
17	hub maps, as they demonstrate more VRA districts and a
18	stronger Latino CVAP in several communities that have
19	experienced decades of political disenfranchisement,
20	environmental, racism, and many forms of socioeconomic
21	inequities.
22	So the visualization seems to have a cascading
23	effect, and would result in the loss of two VRA districts
24	in the High Desert and Moreno Valley. And these our
25	maps have seven VRA districts which we think is very



1 strong. So we do believe the previous visualizations 2 honored these communities while the newest iterations do 3 not. 4 And lastly, in reference to the Assembly, Senate, 5 and Congressional visualization, and that they split up the Coachella Valley, while the current visualizations 6 7 aren't a deal breaker, but the IE redistricting --8 MR. MANOFF: Thirty seconds. 9 MS. VARGAS: -- hub map, better reflect our overall 10 preferences. Thank you so much for your time. 11 CHAIR TURNER: Thank you. And with that, I'd like 12 to just announce to those that are in queue that we do 13 have a hard stop today at 6:30 p.m., and with the number 14 of people in queue, there is a likelihood that we will 15 not get to everyone in the queue by 6:30. I am issuing a 16 continuance of meeting for tomorrow morning which is 17 October 30th, that will run from 9 a.m. until 1 p.m., or 18 close of business. 19 And so for anyone that we do not get to, I would 20 like to invite you to call back tomorrow morning, where 21 we will be concentrating on public comment at that time. 22 At this point, we do have to go to our required break. And we will be back at 6:05 -- at 5:05. Thank 23 24 you. 25 (Whereupon, a recess was held from 4:50 p.m.

238



	239
1	until 5:05 p.m.)
2	CHAIR TURNER: Thank you very much, and thank you
3	all for your patience. We are ready with our next
4	caller.
5	Kristian?
6	MR. MANOFF: All right. And as a reminder to our
7	callers, your comments today are being interpreted, and
8	live-transcribed, so please use a steady pace, and take
9	your time with those county names and numbers.
10	Coming up next, we've got caller 7856, and after
11	that, will be caller 2765. Caller 7856, if you could
12	follow the prompts to unmute by pressing star 6. That's
13	for a caller with the last four digits 7856, you can now
14	unmute by pressing star 6. All right, caller 7856, one
15	more time, if you could please press star 6 to unmute.
16	All right, we will come back to you.
17	Up next up next, we've got caller 2765, and after
18	that, will be caller 6620. Caller 2765, you can now
19	unmute by pressing star 6. Thank you so much. Go ahead;
20	the floor is yours.
21	MR. ZOSKY: My name Joe Zosky (ph.). I'm an elected
22	director at Santa Clarita Valley Water Agency.
23	Commissioners, thank you for your work and for extending
24	the public comment to tomorrow.
25	I would like for you to keep Santa Clarita Valley



1 and San Fernando Valley separate when considering State, 2 Assembly, and Congressional districts. Both communities have different needs in terms of water, and most 3 recently, brush fire issues. And it would be beneficial 4 5 to both counties if they have their own representation. 6 Thank you. 7 MR. MANOFF: Thank you. Up next, we've got caller 6620, and after that, will be caller 1724. Caller 6620, 8 9 if you could please follow the prompts to unmute by 10 pressing star -6. Go ahead; the floor is yours. 11 MR. RODRIQUEZ: Good afternoon, Commissioners. My 12 name is Jose Rodriquez. I am the Vice Mayor of National 13 City. Thank you so much for holding -- hosting this 14 meeting, and thank you so much for extending the public 15 comment period to tomorrow. It's truly appreciated. 16 I represent National City, which is around 65,000 17 people, 60 percent of which are Latino, 20 percent 18 Filipino, and 20 percent a mix of other ethnicity. It is 19 the largest percentage of Filipinos than any other city 20 in the state, and Filipinos are part of our fabric within 21 our city. So we are very diverse. We're very unique, 22 and we want to simply thank you for keeping National City 23 together, in both the Assembly, the Senate seats, that 24 keeps us with the South Bay, that is Chula Vista, as well 25 as San Ysidro.

cribers

1	However, the Congressional seat has moved us to
2	Central San Diego. That is alongside La Mesa, Del Cerro,
3	and the College area, all of which are neighborhoods that
4	we share very little cultural ties with.
5	So we have a very rich cultural history and economic
6	ties to the South Bay more than anybody else in our
7	region. And we would really appreciate keeping us
8	together with our South Bay families here in South San
9	Diego. Thank you so much for your time.
10	MR. MANOFF: Thank you. Up next, we've got caller
11	1724, and after that, will be caller 7930. Caller 1724,
12	please follow the prompts to unmute by pressing star 6.
13	Go ahead; the floor is yours.
14	MR. VAN DORN: Good afternoon, and I guess it's good
15	evening now. Commissioners, thank you for all your hard
16	work. My name Steve Van Dorn. I'm the president and CEO
17	of the Pleasanton Chamber of Commerce. I'm a long-time
18	Tri-Valley resident of over thirty years.
19	We certainly appreciate the commission has
20	recognized the Tri-Valley as a community of interest.
21	Your COI map of the Tri-Valley from your October 4th
22	meeting labeled Diablo 1007, is the most accurate
23	depiction of the Tri-Valley. Please refer to this map
24	when you consider what communities are included in the
25	Tri-Valley.

1 As you adjust your maps, please keep the Tri-Valley 2 whole for at least one state district and one federal district. The Tri-Valley has over 400,000 residents, and 3 4 can and should be a core of at least one or two 5 districts. For example, you can keep the Tri-Valley together in 6 7 an Assembly map if you combine the Tri-Valley with Castro 8 Valley, and Fairview, as one of your prior maps did. Or 9 combine the Tri-Valley with communities to the east and 10 to the northeast of us, like Brentwood, Byron, Discovery 11 Bay, Knightsen, maybe even Oakley. Those communities 12 have asked to be kept together. They share similar 13 suburban interests, and have similar housing, 14 transportation, water, and wildlife priorities to the 15 Tri-Valley. 16 We also have similar rural, and semi-rural 17 boundaries with Mount Diablo and as the Tri-Valley --18 MR. MANOFF: Thirty seconds. 19 MR. VAN DORN: -- and share the -- and share the 20 same government. An example of Congressional district 21 would be to combine us with Walnut Creek and Clayton to 22 the north; again, similar suburban communities, and with 23 Brentwood, Byron, Oakley, Discovery Bay to the 24 northeast --25 MR. MANOFF: Fifteen seconds.



	243
1	MR. VAN DORN: perhaps Mountain House and Tracy.
2	This would make total sense and would also combine
3	communities that share priorities.
4	Thank you for your time and consideration of my
5	comments. Have a good evening.
6	MR. MANOFF: Thank you. Up next, we've got caller
7	7930, and after that, will be caller 5682. Caller 7930,
8	please press star 6 to unmute. Again, that's caller with
9	the last four digits 7930, you can unmute at this time by
10	pressing star 6. One more time to caller 7930, if you
11	could please unmute by pressing star 6. All right, we
12	will come back to you.
13	Up next we've got caller 5682, and after that, will
14	be caller 2270. Caller 5682?
15	MS. JOHNSON: Good evening.
16	MR. MANOFF: Go ahead.
17	MS. JOHNSON: Good evening. This is Theodora
18	Johnson. I'm a rancher from Etna, in Siskiyou County,
19	and a long time our family's been here for many
20	generations, doing this. And I'm very concerned looking
21	at the Congressional District, the way it's been
22	visualized. Splitting Siskiyou County in half, it
23	appears. Really, we need to keep our county whole. And
24	you know, we're a real agricultural county, and we really
25	belong on the cowboy side, I would say, of the state. We



1	go to all of our business dealings go north-south, or
2	to the east. You know, getting to the coast is really
3	difficult. It takes a lot of time and dangerous travel
4	to get to the coast. They're very different climate and
5	different types of business over there. You know, we go
6	to rodeos, bull sales, horse sales, in places like Red
7	Bluff, McArthur. Again, it's down up and down the I-5
8	corridor and towards the east. We look for cow feed,
9	mostly to the south and to the east. We ship our calves
10	to Orland, when we sell calves. So you know, I think
11	it's really important that the other boundary lines we're
12	looking at in the visualizations don't do what this
13	Congressional line does. And I and I think it's
14	really concerning that this proposal would cut us off
15	from
16	MR. MANOFF: Thirty seconds.
17	MS. JOHNSON: the other rural/agricultural
18	communities that are sis you know, are our sister
19	communities. And so I appreciate your efforts on this,
20	and thank you for listening to our concerns.
21	MR. MANOFF: Thank you. Up next, we've caller 2270,
22	and after that, will be caller 3140. Caller 2270, you
23	can unmute at this time by pressing star 6. Again,
24	that's caller with the last four 2270. If you could
25	please unmute by pressing star 6? One more time. Caller



1 2270, you can unmute by pressing star 6.

2	All right. We will come back to you. Up next,
3	we've got caller 3140, and after that, will be caller
4	0514. Caller 3140, you can unmute at this time by
5	pressing star 6. Go ahead; the floor is yours.
6	UNIDENTIFIED SPEAKER: Yes. Hi. I want to thank
7	the commission for everything that you've been doing so
8	far. This is an incredible undertaking, and I don't envy
9	you. So I'm a long-time resident of Santa Clarita, and
10	I'm calling to advocate for Senate District map, North
11	L.A. County, from set A of the original visualization,
12	instead of the most recent visualization, which I believe
13	is labeled VSD-SCSFB-1027. This map most closely
14	resembles the likely Congressional map and makes sense
15	from a regional perspective. Santa Clarita doesn't share
16	anything in common with North Hollywood and Van Nuys, and
17	the Congressional and Assembly maps recognize this, so
18	should the State Senate seat.
19	I also want to advocate that the commission should
20	not try and bring Simi Valley back into the same
21	Congressional District as Santa Clarita. Having long
22	standing with connections with both communities, I can
23	say with confidence that there is almost nothing that
24	connects these two valleys. Simi residents know Santa
25	Clarita only for our theme park. And Santa Clarita



residents know Simi Valley for the Rodney King trial.
Simi Valley would be much better served being connected
with the surrounding communities in the Conejo Valley,
where they share common interests in a suburban area.
Thank you for your time.
MR. MANOFF: Thank you. Up next, we've got caller
0514, and after that, will be caller 4667. Caller 0514,
if you could please press star 6 to unmute? Go ahead.
The floor's yours.
MS. SHELLENBERGER: Good afternoon, Commissioners.
This is Lori Shellenberger, calling on behalf of
California Common Cause. And I'm not calling about
visualization, but instead to flag another important
issue related to accessibility to the commission's
policies, and want to want to lift up a letter that we
sent earlier this week on that topic. And of course,
thank you again for all your hard work and your
willingness to consider the feedback we've submitted on
various process-issues today.
The commission has voted on several important
policies, but unfortunately the policies adopted by the
commission are often not accessible to the public unless
the person knows the date upon which a final version of
the policy was posted in the hand-outs for the meeting at
which it was adopted. And in some instances, policies



1 are adopted after considerable discussion and with 2 ambiquous amendments, and it's difficult to locate a final amended version on the website. Leaving the public 3 4 to wonder about the details of what was ultimately 5 decided. This is also true, not just of your policies, but of 6 7 some of the great resources you've developed for yourself; such as the 2020 ready-reference guide, and the 8 9 mapping playbook. Those are things that, you know, would 10 be of interest and helpful to the public, but are, again, 11 only available to those who follow your meetings and 12 catch them among the hand-outs for a particular meeting. 13 In our letter, from earlier this week, we raised a 14 number of recommendations to address this issue. But in-15 short, please ensure that your policies are written 16 clearly and eliminate or address ambiguities before 17 adoption. And please dedicate a section of your website 18 to commission policies and critical resources you've 19 developed and relying upon with links to those policies 20 and resources. And a search function on the website 21 would be a bonus --22 MR. MANOFF: Thirty seconds. 2.3 MS. SHELLENBERGER: -- and really helpful. 24 Lastly, I just want to flag that, earlier this 25 month, we along with League of Women voters sent you a



	248
1	letter asking you about your use of closed session; and
2	in particular in relation to the RANRPP discussions
3	you're having.
4	MR. MANOFF: Ten seconds.
5	MS. SHELLENBERGER: That letter's not posted on your
6	website that we could find. Which raised concerns that
7	it it wasn't received or that other submissions are
8	not being posted. So we urge you to check on that. And
9	thank you, again, for all you're doing.
10	MR. MANOFF: Thank you. Up next, we've got caller
11	4667, followed by caller 8561. Caller 4667, can you
12	please follow the prompts to unmute by pressing star 6?
13	Go ahead, the floor's yours.
14	MALE SPEAKER: Thank you. This is Tom. I'm calling
15	to talk about the Districts from Tuol the Tuolumne to
16	Kern visualizations, from 10/27. My issues are, the
17	District is spread out from north to south, hundreds and
18	hundreds of miles, with no community of interest, and
19	very diverse interests from each community. What I'd
20	like to see is the northern portion of district, which
21	includes Sonora, Twain Harte, be matched up more closely
22	with where they receive their medical care, their health
23	care, and their media, into into Modesto.
24	Then as you move further south, into Mariposa
25	County, and Madera County, that portion district should

1	move, then, west as well. That would then where they
2	receive their health care, in either Merced and Madera,
3	depending on which community. That's where the community
4	interest is there. As we move further into northeast
5	Fresno and Clovis, they should not be with Kern. As well
6	as, you know, going all the way east down into Boron and
7	California City. It has no community interest with
8	Fresno northeast Fresno and Clovis. They should be
9	paired with Shaver Lake.
10	And then as you go down to Tulare County, you have
11	Three Rivers that should be paired into Tulare and
12	Visalia. These changes would be minor changes for every
13	district, because they would encompass the districts that
14	are west of the current Tuolumne to Kern County District,
15	and make the Kern portion of this district much more
16	compact, as it could come north into Tulare County, and
17	possibly take in some of King's, or Eastvale
18	MR. MANOFF: Thirty seconds.
19	MALE SPEAKER: eastern Tulare county, or wherever
20	it needs to go.
21	The reality is these districts this one district
22	is too far from north to south. There's no community
23	interest. There's no way to travel within the District.
24	There's the medical care is separated
25	MR. MANOFF: Fifteen.

ecribers

249

	250
1	MALE SPEAKER: and there's there's just no
2	continuity to this District. It needs to tightened up
3	for Voting Rights Act issues. Thank you.
4	MR. MANOFF: Thank you. And at this time, I'm going
5	to go to caller 4165.
6	MR. MCOSKER: Thank you.
7	MR. MANOFF: Go ahead, caller 4165.
8	MR. MCOSKER: Thank you, very much. This is Tim
9	McOsker. I really appreciate you coming back to me. I
10	want I live in the harbor area of San Pedro, and I and
11	my neighbors and friends and professional associates want
12	to thank you very much, commission, for recognizing the
13	public comment that came from our area, San Pedro, Harbor
14	City, Wilmington, the Gateway. We were very worried when
15	we saw the maps that put us in with Long Beach, a few
16	weeks ago, and we immediately wanted to share our
17	concerns with you. And we know how much you have on your
18	plate, and we want to thank you for not losing track of
19	us. We really appreciate the visualizations for the week
20	of October 27th. They really captured the spirit of San
21	Pedro. They captured the spirit of Wilmington and this
22	harbor area, and reflect in how we are. We really
23	connect with our cities to our communities to the
24	north. And Long Beach is great, but I think Long Beach
25	residents would agree, please continue to keep us



1 separate from Long Beach when you finish these lines, 2 straight -- statewide.

3	We know there might be some shifts here and there.
4	Please don't put us back in with Long Beach. Please keep
5	the lines north-south as they are. And I just want to
6	say that I and my neighbors strongly support the maps for
7	the San Pedro and Harbor/Gateway regions, as you have
8	recently presented them. And again, thank you very much
9	for your service.

~ ~ ~ ~ ~

~ 1~ - - - -

10 MR. MANOFF: Thank you. And again, to those who have called in, if you want to give comment today, please 11 12 press star 9. That will raise your hand for the 13 moderator, and that goes for people who we tried earlier 14 and they were unable to get through. If you're hearing 15 me now, press star 9. I will come back to you. 16 Up next, I've got caller 8561, and then after that, 17 will be caller 2252. Caller 8561, please follow the 18 prompts to unmute. That's caller with the last four 19 digits 8561. Thank you so much. The floor is yours. 20 MR. FLORES: Hi there. My name's Alejandro Flores. 21 I'm a member of the Latino community here in Fresno, and 22 I'm asking if the commission, please, could reconsider the current visualizations for Fresno. The way it is 23 24 currently set up, it will divide the voice and the power 25 of the Latino community here in the valley. If you guys





1	wouldn't mind considering drawing up Fresno with Anchor
2	City and dividing us by north using the dividing line
3	of northeast Fresno, north Fresno, by Shaw. This will
4	ensure that us Latinos have our voice stays our
5	voice is still heard within the federal and state levels
6	of the government. Thank you so much.
7	MR. MANOFF: Thank you. Up next, we've got caller
8	2252, and after that, we'll have caller 8006. Caller
9	2252, please follow the prompts to unmute. Go ahead; the
10	floor's yours.
11	UNIDENTIFIED SPEAKER: (In Spanish, not translated).
12	MR. MANOFF: (Spanish spoken). Up next, we've got
13	caller 8006, and after that, will be caller 0040. Caller
14	8006, if you could please press star 6 to unmute? Go
15	ahead; the floor's yours.
16	MR. SMITH: Hi. My name's Adam Smith, and I'm
17	calling from Bakersfield. Today and what I wanted to
18	talk about is the Congressional District currently. For
19	the last 50-years, Lancaster has been a part of the
20	Bakersfield Congressional seat in Kern County. We share
21	many of the same economic interests, transportation
22	corridors, and climate, and should remain that way moving
23	forward.
24	Additionally, this can be achieved, as well as being
25	compliant with the Voter's (sic) Rights Act, by returning

252

www.escribers.net | 800-257-0885

Clovis to a Fresno seat. A community that's two hours 1 2 away from Bakersfield, where Lancaster's down the street. So Lancaster should stay in the Kern County, the 3 4 Bakersfield seat, as it has since 1970, at least. And Clovis should return to a Fresno Congressional seat, a 5 community that's vastly different than ours. An economic 6 7 interest vastly different, an environment, and two hours away from the seat here in Bakersville. 8 9 Thank you very much for your time and your service. 10 MR. MANOFF: Thank you. Up next, we've got caller 11 0040, and after that, will be caller 2998. Caller 0040, 12 if you could please press star 6 to unmute. Caller with 13 the last four digits, 0040, you can now unmute by 14 pressing star 6, please. One more time for the caller 15 with the last four digits 0040, can you please press star 16 6 to unmute? Okay. We will be coming back to you. 17 Up next, we've got caller 2998, and after that, will 18 be caller 1566. Caller 2998, please press star 6 to 19 unmute. Go ahead; the floor's yours. 20 MS. JOHNSON: Hi. I am Sally Johnson, a resident of 21 Scott Valley in Siskiyou County. The draft Congressional 22 map shows the line dividing Siskiyou County in two, and 23 attaching half of the county to the coastal range. 24 Siskiyou County has little in common with the communities 25 along the coast. Siskiyou County is an agriculture-based



1	county. Siskiyou County has established agriculture as a
2	priority use on productive agricultural lands. There is
3	not mention of agriculture on either Del Norte or
4	Humboldt County's planning department websites.
5	Siskiyou County farmers and ranchers do little
6	business within the coastal range. Most business is done
7	to the east and south to Orland. The Congressional
8	District lines should reflect this. Siskiyou County has
9	a small, but effective, public transportation system it
10	shares throughout the entire county, including
11	transporting college students from Happy Camp and Scott
12	Valley, to College of the Siskiyous in Weed. The only
13	college in the entire county.
14	Our county's supervisor would be serving in two
15	separate Congressional Districts. By dividing Siskiyou
16	County, and moving the agricultural community of Scott
17	Valley to a district with little agriculture, completely
18	takes our voices away, and lets it be trampled by
19	communities we have nothing in common with.
20	Thank you for your time.
21	MR. MANOFF: Thank you. And up next, we've got
22	caller 1566, and after that, will be caller 7205. Caller
23	1566, if you'd please follow the prompts to unmute by
24	pressing star 6? Go ahead; the floor is yours.
25	MALE SPEAKER: Okay. Basically, you know, the here



1	in here in Fresno the state of Fresno, and we don't
2	want, you know, to to to split the Latino votes,
3	because we have a big majority of Latino here in the
4	Fresno area. So we don't want to split that, because we
5	don't we want want them to have the same
6	Congressional stand at the same Assembly. And that
7	also goes with the the Hispanics, and also with the
8	Asian community. We also have a big community so we
9	want to keep keep the everyone together, so.
10	That's basically what I have to say. Thank you.
11	MR. MANOFF: Thank you. Up next, we've got caller
12	7205, and after that, would be caller 9290. Caller 7205,
13	if you could please follow the prompts to unmute by
14	pressing star 6, at this time? Go ahead; the floor is
15	yours.
16	MS. BRIDGEWATER: Hi. My name is Tamika
17	Bridgewater, and I live in Simi Valley. One of your
18	callers said something to the effect of Santa Clarita and
19	Simi Valley don't have anything in common, but I have
20	children ages nineteen, sixteen, and thirteen, that all
21	play sports. And their entire time of playing sports,
22	whether it was through the school or a separate entity,
23	no matter what sport it is, all of our leagues are
24	connected to Santa Clarita. So at any given time, people
25	from Santa Clarita are in Simi, and vice versa.



www.escribers.net | 800-257-0885

1	Additionally, most people may not be aware, we don't
2	have a great deal of senior care in Simi Valley. Which
3	they are changing. They're building more, but a lot of
4	us have elderly family members in Santa Clarita in senior
5	care homes. And so it's very helpful to be able to
6	communicate with the same Congress-people and Assembly-
7	people when you need help. So I I I appreciate so
8	much what you guys have done because I've watched when
9	when you aren't taking calls and you were just drawing
10	lines, and trying to make sure you had enough people, and
11	trying to honor the wishes of the callers and
12	MR. MANOFF: Thirty seconds.
13	MS. BRIDGEWATER: dear God. I mean, God bless
14	you. God bless you, so much. Thank you so much. I
15	mean, I know this is like I mean, oh my God. God
16	bless you. Thank you. That's all.
17	MR. MANOFF: Thank you so much for those kind words.
18	MS. TURNER: Thank you.
19	MR. MANOFF: Up next, we've got caller 9290, and
20	after that, will be caller 9399. Caller 9290, if you
21	could please follow the prompts to unmute by pressing
22	star 6. Go ahead; the floor's yours.
23	MS. ORR: Hi. Thank you so much for your continued
24	hard work with these visualizations and for the chance to
25	speak. My name is Adria Orr, and I'm calling from



Advancing Justice Asian Law Caucus, on behalf of the AAPI 1 2 and AMEMSA State Redistricting Collaborative. I just wanted to call in to raise some concerns on behalf of the 3 4 Hmong community in the Fresno area, which is one of the 5 largest Hmong communities in the nation. So currently, all three levels of visualization 6 7 divide the Hmong community and Fresno into three different districts. The various Hmong communities of 8 9 interest in Fresno share a lot of common concerns and 10 should be kept together in one district to the extent 11 that it's possible. 12 Of particular concern is the Hmong community in and 13 around Sunnyside. This COI is cut into three districts 14 at the Assembly and Congressional level, and into two 15 districts at the Senate level. Additionally, to the --16 just to the east of Sunnyside is a growing community of 17 southeast Asian farmers who have shared interest and they 18 should be kept whole and together with Sunnyside, at all 19 levels of government. 20 The Sanger area, a little bit further to the east, 21 also has a growing number of Hmong farmers, whose 22 community and interests increasing overlap with the Hmong 2.3 community of interests in and around Sunnyside. These 24 areas -- the Hmong community of interest in and around 25 the Sanger area is currently individualizations divided



1	into two districts in each level of government. It
2	should be kept whole and in a district together with the
3	Hmong COI in and around Sunnyside.
4	It also should be kept in a Fresno County focused
5	district, rather than drawn into the large district that
6	stretches down to San Bernardino County, the state border
7	with Nevada as it's currently seen in the Assembly
8	visualization.
9	MR. MANOFF: Thirty seconds.
10	MS. ORR: We sent a map that shows just how our
11	various Fresno COIs have been cut in the Assembly
12	visualization. Uploaded it through the Airtable feedback
13	form. And you can also see Appendix B of our mapping
14	proposal for community testimony on behalf of the Fresno
15	communities of interest, as well as our mapping proposal
16	for an alternative suggestion for an Assembly district
17	MR. MANOFF: Ten seconds.
18	MS. ORR: configuration in this area. Thank you
19	so much for the opportunity to call in tonight.
20	MR. MANOFF: Thank you. Up next, we've got caller
21	9399, and after that, will be caller 9045. Caller 9399,
22	please follow those prompts to unmute by pressing star 6.
23	Go ahead; the floor is yours.
24	UNIDENTIFIED SPEAKER: Hey. How are you guys?
25	Thank you. Listen, I'm calling. I want to stress

1	strongly that you consider the maps that the Black/Brown
2	Redistricting Alliance submitted, particularly for the
3	area of the high desert of San Bernardino County,
4	Assembly District 33. We changed it to look more
5	compatible with or rather more commonalities between
6	the communities that we've selected, or that they
7	selected, and excluding the mountain-region of multi-
8	million-dollar homes, ski-resorts, and mountain resorts.
9	Taking that portion out of the district, and adding more
10	desert communities to our district, to make it more
11	having more common issues and our concerns about things
12	that are occurring here in the desert.
13	So please, consider that. The Black/Brown
14	Redistricting Alliance maps that they've submitted for
15	the AD, and for the Senate District, and for the
16	Congressional District. Thank you.
17	MR. MANOFF: Thank you. Up next, we've got caller
18	9045, and after that, will be caller 3392. Caller 9045,
19	if you could please follow the prompts to unmute? Go
20	ahead; the floor is yours.
21	MR. HERNANDEZ: Hello, everyone. First of all,
22	thank you for for the time and the opportunity to
23	provide public input. My name is (indiscernible)
24	Hernandez (ph.), calling from the Coachella Valley.
25	First of all, I'm calling regarding the Inland Empire

ecribers

1	Redistricting Hub submitted maps that have 7B or A
2	complying districts that span the IE. And the new
3	visualizations only allow for 5B or A compliant
4	districts, and two of those districts are barely above
5	fifty percent. We do believe the previous visualizations
6	honor these communities, while these new iterations do
7	not.
8	Also, regarding the Coachella Valley, it is
9	important to keep the Coachella Valley together. There
10	is an exceptional strong community of Spanish-speaking
11	Latinos folks, in this area. Communities in the
12	eastern Coachella Valley, they have lack of investment in
13	areas of housing, roads, sidewalks, street-lining, and
14	parks. The Coachella Valley must be kept together as a
15	whole so residents can properly advocate for their needs
16	and priorities as a community.
17	Thank you for the time and the opportunity.
18	MR. MANOFF: Thank you. Up next, we've got caller
19	3392, and after that, will be caller 5335. Caller 3392,
20	if you could please follow the prompts to unmute by
21	pressing star 6? That's caller with the last four digits
22	3392, you can now unmute, by pressing go ahead; the
23	floor is yours.
24	MS. PONCE DE LEON: Hi. Good evening,
25	commissioners. My name is Alejandra Ponce de Leon, with

Advancement Project California. Thank you so much for
 the continued leadership, and in creating an inclusive
 process of really trying to engage as many community
 members as possible throughout this whole time. And
 being here and adding an additional public comment period
 for tomorrow.

7 I was calling just to uplift the letter that we 8 submitted along with various partners, providing just 9 general recommendations, as you continue to move forward 10 in your visualization process. I just wanted to 11 highlight four key recommendations that are in the letter 12 that we submitted today, this afternoon.

13 One, we just want to continue to ask, you know, that 14 you continue to lean into the community-based experts 15 that have submitted both statewide and regional district 16 maps. That you will continue to gather valuable insights 17 from their process. Including how they've drawn VRA 18 districts, the overall architectures, of how they 19 captured each communities of interest, and the kind of 20 community of interest data that they are considering. 21 These are going to give you more insights in terms 22 of just, like, how to, like -- how to balance so many 23 different community needs and interests, and so 24 definitely want you to -- encourage you to continue to 25 lean into that community-based experts that have



1 submitted maps.

3 t	to respect the communities of interest and city
4 k	boundaries equally. There's a lot of conversation about
53	keeping cities whole, but definitely, it's a lot more
6 0	complex. And I think that there are a lot of different
7 i	issues that diversity of communities of interest
8 v	within cities, and recognizing that communities of
9 i	interest are very
10	MR. MANOFF: Thirty seconds.
11	MS. PONCE DE LEON: fluid and connect and have
12 s	similar interests with adjacent neighborhoods. And so
13 =	just keeping that in mind.
14	Third, you know, just to recognize that the VRA
15 c	compliance often requires splitting cities.
16	MR. MANOFF: Fifteen seconds.
17	MS. PONCE DE LEON: And so again, there's a lot of
18 i	issues there. Definitely we wanted to uplift that point,
19 a	and you know, continue to, like, balance all of these
20 c	different desires and needs.
21	And then lastly, to make block-equivalency files
22 g	public, as well, for all the
23	MR. MANOFF: Thank you. Up next, we've got caller
24 5	5335, and after that, will be caller 9133. Caller 5335,
25 i	if you could please follow those prompts to unmute by

1 pressing star 6? Go ahead; the floor's yours. 2 UNIDENTIFIED SPEAKER: Hello. I'm calling because 3 I'm concerned about how Fresno's being split. The Latino 4 community is being split in quite a few different 5 districts now, and I feel like that's going to minimize

6

7 like to the west of Fresno, I noticed that they -there's still a good portion of the San Joaquin River 8 9 communities that extend into another district; that goes 10 all the way south of Bakersfield. And I feel like that 11 takes away from that community's representation. And I'm 12 asking the commission to consider adding a few 13 communities south of the San Joaquin River, and keeping 14 Fresno together, so they can have the same minority farm-15 working community vote, and have their say in Congress. 16 Thank you.

their -- their ethnic vote on the matter. I also feel

MR. MANOFF: Thank you. Up next, we've got caller 9133, and after that, will be caller 6420. Caller 9133, if you could please follow the prompts to unmute at this time? Go ahead; the floor is yours.

MS. DOWLING: Thank you. My name's Debra Lee Dowling (ph.). I also live in Siskiyou County, and our family is part of the farming and ranching business here. We have a geographically large county, pretty much all committed to the agricultural business, in one way or



1 another. And although we're big, we're tightly knit. Α 2 hardworking people who don't always have their ears to the ground for things like what are happening, the 3 4 redistricting. As I understand it, even the mayor of our 5 county seat was taken by surprise, I quess, for whatever reason that people are working as hard and fast as they 6 7 can. And I think it's fair to say that those who are just 8 9 now hearing about it are horrified by the idea of 10 splitting our county and sending half of us to be with 11 the coast where we have -- I mean, difficult access, 12 physically, transportation-wise. The I-5 corridor is our 13 transportation. Our business, our economy, our culture, 14 are not so much in common with the coast. We don't even 15 want to be in common with the dope-growing interest. And 16 we just don't want to see this split of Siskiyou County 17 happen. I'm asking if you would please try to fix that, 18 because --19 MR. MANOFF: Thirty seconds. 20 MS. DOWLING: I'd like to also mention that our 21 climate issues are different. Thank you. 22 MR. MANOFF: Yeah. 2.3 MS. DOWLING: Good night. 24 MR. MANOFF: You -- you have twenty seconds 25 remaining. Very good. Thank you so much.

www.escribers.net | 800-257-0885

1 MS. DOWLING: Oh. Okay. 2 MR. MANOFF: Have -- have a good night. All right. Up next, we've got caller 6420, and then 3 4 caller 1956, after that. Caller 6420, if you could 5 follow the prompts to unmute, please. Caller 6420, if you could please follow the -- go ahead; the floor is 6 7 yours. Caller 6420, you are unmuted. Can you hear me? Make sure your phone isn't muted. 8 9 UNIDENTIFIED SPEAKER: Yes. I can hear you. Oh. 10 MR. MANOFF: There you are. Go ahead. 11 UNIDENTIFIED SPEAKER: Hi. I'm a Coachella Valley 12 lifelong resident. I'm calling regarding the Senate 13 District that you have drawn between San Bernardino and 14 Imperial, Riverside, San Diego County. So essentially 15 the last southeast Senate seats that you've drawn. If 16 you pull up google maps to-date, and you type in the 17 directions between Needles, California and Sunny 18 Seaville, California, that is a five-and-a-half-hour 19 drive. That is a Senate District that the demographers 20 have drawn up for you all to consider. It is extremely 21 upsetting to see that district be so large. When we 22 started having conversations with the redistricting 2.3 commission about the Senate seat out here, in our region, 24 we were letting you know that a district between Blythe 25 to Temecula was too large.

265

1	Now, you have somehow managed to double the
2	geographic size of our Senate District. My request is
3	that the commission work with the demographers to draw
4	lines that encompass only Riverside and Imperial County,
5	and exclude any territories within San Diego and San
6	Bernardino County. And this really this my request
7	does not only sit for the State Senate seat, but it also
8	sits for the State Assembly seat. Thank you.
9	MR. MANOFF: Thank you. And just a reminder to
10	those who have called in to give comment today, please
11	press star 9. That will raise your hand. For those who
12	we tried to go earlier, and we were unable to unmute, if
13	you could please press star 9. We see you, and we will
14	come back to you.
15	Up next, I've got caller 1956, and after that, will
16	be caller 3948. Caller 1956, if you could please follow
17	the prompts to unmute by pressing star 6? Go ahead; the
18	floor is yours.
19	UNIDENTIFIED SPEAKER: Well, first of all, God bless
20	you all for all the hard work that you're doing. I say
21	that as somebody who is the daughter of an almost 94-
22	year-old Holocaust survivor. My parents moved to Orange
23	County in 1956, and we are long-time residents since
24	then. Since the Track of Rossmoor opened in 1960. My
25	parents are original home owners. My dad passed away,
	A



1	but my mom's still here, sitting right next to me, as is
2	my son. And we're really calling to say that we would,
3	you know, respectfully ask that Rossmoor, that's always
4	been unincorporated, along with Philla Park. We are the
5	two that, you know, people come from all over. They move
6	here because of the wonderful community that we are.
7	That we maintain the representation with our Orange
8	County cities. My dad started Palm Harbor Hospital,
9	Anaheim General, Fountain Valley Hospitals, that still
10	service the communities out here. I'm the former
11	associate director of the Anti-Defamation League of
12	Orange County, as well as the former deputy city attorney
13	of Garden Grove. My dad opened his practice in
14	Westminster. My sisters and I all went to all of the Los
15	Alamitos Unified School District, and before that, we
16	were part of Anaheim Union School District.
17	All our news, Orange County Magazine, Orange County
18	Register, Orange County Weekly; all of our utilities, the
19	Los Alamitos Naval Air Station, the Huntington Beach Air
20	Show
21	MR. MANOFF: Thirty seconds.
22	UNIDENTIFIED SPEAKER: We basically my husband is
23	buried in Harbor Mount Olive, and I know I'll be there
24	someday with him in Costa Mesa. And again, I just think
25	with our sheriff, with everything that, you know, we work
	,

1 with here in Orange County --2 MR. MANOFF: Fifteen. 3 MS. DOWLING: -- our values. You know, we like Long 4 Beach, but you know, our values and our culture, 5 everything, the fabric of who we are, is here in Orange County. So I want to thank you so much for that. 6 7 MR. MANOFF: Thank you. And up next, we've got caller 3948, and after that, we have caller 0180. Caller 8 9 3948, if you could please follow the prompts to unmute by 10 pressing star 6. Go ahead; the floor is yours. 11 MALE SPEAKER: Hello. I just want to say, thank 12 you, for allowing this public comment to happen. My name 13 is Justin. I'm from the city of Fresno. And I just want 14 to say that Fresno's -- the City of Fresno has a huge 15 Latino community that is very important to us, with 16 similar interests and needs, and should be together in 17 Congress, Assembly, and Senate. So as the commission 18 draws anchor districts in Central Valley, they should 19 include the majority of the City of Fresno in this anchor 20 district to ensure the Latino community isn't being 21 separated from each other. And the reason why I say this 22 is because the current map -- the current maps skip over 23 the Latino precincts in Fresno. Which I don't think is 24 the intention of the commission, and shouldn't be done. 25 There is no ability to -- or there is an ability to draw



1 an anchor district that includes most of Fresno, with the 2 exception of northeast Fresno. I feel that with the 3 current maps, this would harm the -- the ability of the 4 Latino community to elect a representative of their 5 choice. So I urge the commission to reconsider -- I'm sorry. 6 7 To reconsider separating the Latino community in Fresno. 8 And thank you so much. 9 MR. MANOFF: Thank you. And we are at about forty 10 minutes left in our time here together. I want to let 11 the people with their hands raised know that I see them, 12 and to let you know that there is hope in sight. We 13 are -- up next, we'll have caller 0180. Then will be 1153, then 1270, then 2769, and then caller 4201. 14 And 15 those are all the raised hands that I have. If you did 16 not hear the last four digits of your number, please 17 press star 9 to get in the queue. 18 Up next, we've got 0180. If you could go ahead and 19 press star 6 to unmute? That's caller with the last four 20 00 -- I'm sorry. 0180. If you could please press star 6 21 to unmute. One more time. Caller with the last four 22 0180, if you could please press star 6 to unmute? 2.3 All right. We will come back to you. Up next, 24 we've got caller 1153, and after that, will be 1270. 25 Caller 1153, if you could please press star 6 to unmute.



1 Again, that's caller with the last four 1153, you can 2 unmute at this time by pressing star 6, please? Go 3 ahead; the floor is yours. 4 MS. SWANSON: Thank you. My name is Rebekah 5 I am a teacher, a mom, community member, and Swanson. 6 city council member in Hesperia. And I want to thank the 7 commissioners for their time and what they've been able to do, and for being there to hear from our community. 8 9 We -- certainly in Congressional visualizations that 10 kept -- keep our San Bernardino County high desert 11 intact. I appreciate that they see that. Keeping us 12 with other rural communities to whom we're tied. 13 really means a lot to me to have the commission take our 14 public input seriously, and it's reflected in the 15 visualization. I want to say thank you for that, but 16 also, I wanted to say too that we have really benefited 17 from having representation from State Senator Scott Will. 18 And part of our desire to be placed with others in the 19 high desert area -- he made it his focus to build a 20 bridge between our communities, but as he will come out, 21 we don't have (indiscernible) and leadership is going to 22 be continued. So we -- we really, really appreciate that 2.3 the commission is listening to us. And I want to thank 24 you again. 25 MR. MANOFF: Thank you. And this time, I'm going to

www.escribers.net | 800-257-0885

1	go back to caller 0040, they've raised their hand.
2	Again, this is caller 0040, if you could try again, star
3	6 to unmute. Go ahead; the floor is yours.
4	MR. SHARMA: Thank you. I appreciate your time. My
5	name is Rischi Paul Sharma. I'm a councilman down in
6	Laguna Niguel, California. I certainly appreciate the
7	large large task at hand here. Laguna Niguel sits on
8	the south end of Congressional District Number 48. As
9	electeds, our ability to act effectively necessitates an
10	intimate understanding with many things. Amongst those,
11	the history, geography, social issues, and values of the
12	people we represent. Geographically, the separation
13	presented by Camp Pendleton Marine Corps, does in fact
14	dramatically distinguish the communities north of
15	Pendleton from those south of Camp Pendleton. Now
16	looking at San Clemente north to Huntington Beach,
17	collectively, we're all threaded together with a unique
18	set of social issues, connecting the infrastructure such
19	as Pacific Coast Highway, road management, tourism,
20	police and fire services, and environmental concerns.
21	We are uniquely a community of interest and
22	respectfully request to be a united district of Orange
23	County beach cities. Thank you for your time and
24	consideration. I yield the phone.
25	MR. MANOFF: Thank you. Glad we were able to

1	reconnect with you. Next up, is caller 1270, and after
2	that, will be caller 2769. Caller 1270, if you could
3	please follow the prompts to unmute by pressing star 6?
4	Again, that's caller with the last four go ahead; the
5	floor is yours.
6	UNIDENTIFIED SPEAKER: Thank you. One second,
7	please. Yes. Thank you so much for all the work that's
8	been done so far. This has been amazing, and it's been
9	incredibly difficult. I'm calling in support of
10	visualization east Contra Costa 10/27. This Assembly
11	district map fulfills the community interest, and brings
12	some of the agricultural islands in (indiscernible) areas
13	of east Contra Costa County together.
14	East Contra Costa heavily relies on having a healthy
15	San Joaquin Delta to provide fresh water to farm. We
16	have amazing year-round farmers market as a result.
17	Also, much entertainment and sporting events takes place
18	on the delta. The City of Oakley sponsors a really hard-
19	fought fishing tournament. You guys should come out and
20	try it sometime.
21	We also share transportation routes, and Highway 4,
22	and Vasco Road, to get to various other highways. To get
23	from as far as far as Stockton, all the way to Oakland
24	in San Francisco. We need a strong, cohesive
25	representation to keep to ensure that the San Joaquin

272

1 Delta gets funding to shore up, clean up, and reinforce 2 its channels and tributaries. 3 We've seen several maps that kind of chop the San 4 Joaquin Delta in half, and we can't have the top of the 5 San Joaquin Delta with one representation and the bottom with another. The biggest threat to the health of the 6 7 entire San Joaquin Delta is intrusion of sea water 8 salinating the fresh farm water that is -- is needed by 9 all who participate --10 MR. MANOFF: Thirty seconds. -- in -- in -- in the delta and also 11 MR. SHARMA: 12 all of the tributaries. So I -- I strongly support this 13 visualization map east Contra Costa 10/27. Thank you so 14 much for all of your work, and I appreciate your time. 15 MR. MANOFF: Thank you. And up next, we've got 16 caller 2769, and then after that, it'll be caller 4201. 17 And again, if you want to speak tonight, press star 9. 18 Up next, caller 2769, if you could please press star 19 6 to unmute? Again, that's caller with the last four 20 digits 2769, if you could please press star 6 to unmute? 21 One more time. Caller with the last four digits 2769. 22 Go ahead; the floor is yours. 2.3 Hi. Thank you. My name is Robert. MALE SPEAKER: 24 I am a lifelong Kern County resident, and I want to 25 reiterate on a point that was made earlier. The -- the



1	areas of Clovis and Fresno don't share a community of
2	interest, in my eyes, with Bakersfield. It's it's a
3	distance of 120, 130 miles. It's a two-hour drive.
4	It's you would be doing in my mind, you would be
5	nothing but quieting the voices that stand out.
6	They're I mean, they're two beautiful, separate
7	communities, and they should stay as such, in my opinion.
8	Thank you for your time.
9	MR. MANOFF: Thank you. And our last hand of the
10	night is caller 4201. Again, if you have called in to
11	give comment tonight, and you have not yet spoken, and
12	you wish to speak, please press star 9 to raise your
13	hand. And we will come back to you.
14	Caller 4201, if you could please follow the prompts
15	to unmute? Again, this is for the caller with the last
16	four digits 4201, if you could please press star 6 to
17	unmute? Go ahead; the floor is yours.
18	MR. WALDMAN: Thank you. The prompt doesn't show
19	up, by the way. I just happened to hit it. Well I
20	I'm the only thing standing between you and finishing.
21	This is Stuart Waldman, from the San Fernando Valley
22	Redistricting Coalition. I apologize, I had called in
23	earlier and apparently missed my time slot. We the
24	visualizations regarding the San Fernando Valley are
25	great. We appreciate them. You listened after A and B.



1	I do have concerns that all the changes that are going to
2	push districts down may have a negative impact on the San
3	Fernando Valley. We are hoping that we will have
4	districts wholly contained in the valley San Fernando
5	Valley. Or districts that are majority San Fernando
6	Valley.
7	We also ask that there are 760,000 Latinos in the
8	San Fernando Valley. I don't understand why your
9	attorney is telling you, you don't have to have a
10	Congressional seat. We never had a Congressional seat
11	before that was Latino until the independent
12	redistricting commission. It we should have one
13	again. We should have a Senate seat, and we should also
14	have two Assembly seats.
15	Let's see. Mulholland, we continue to ask that
16	that that you not go south of Mulholland. That you go
17	east, west, or north, if you have to leave the valley.
18	And we hope that the lack of comments from the
19	commissioners are evidence that you also like the
20	districts as well.
21	So I want to thank you for your hard work, and I'm
22	sure I'll talk to you soon.
23	MR. MANOFF: Thank you so much. And again, for
24	those who have called in tonight who have not spoken and
25	given comment, if you could please press star 9, that

1	will raise your hand. Again, that's star 9, on your
2	telephone keypad. Well, we can only hope that you are
3	content to listen.
4	Chair, we have no raised hands at this time.
5	MS. TURNER: Okay. Wonderful. Thank you, Kristian.
6	Job well done. And thank you to all the callers that
7	have dialed in to speak and give us public comment,
8	feedback, input.
9	MR. MANOFF: Oh. We do have a hand now.
10	MS. TURNER: We certainly do appreciate you. And
11	one
12	MR. MANOFF: Chair, would you like to take the
13	caller that
14	MS. TURNER: I
15	MR. MANOFF: raised their hand?
16	MS. TURNER: I do hear you. One second.
17	MR. MANOFF: Okay.
18	MS. TURNER: And I'd just like to say, I appreciate
19	all of you for listening this time period. We have one
20	hand that wanted to be the last. The very last, after
21	Mr. Stuart. So we are going to invite you to share at
22	this time. Yes, Kristian.
23	MR. MANOFF: Sounds good. And this is going to be
24	caller 8029; we see your hand. If you could please press
25	star 6 to unmute? The floor is yours.

276



1 UNIDENTIFIED SPEAKER: (In Spanish, not translated). 2 MR. MANOFF: (Spanish spoken). 3 MS. TURNER: (Spanish spoken). Thank you so much. 4 And just to let everyone know that we will have the 5 comments that come in non-English translated. And they will be posted. We will get those comments, and we 6 7 appreciate you for calling in. And with that, we have one more hand. We have our, we have our final hand for 8 9 the evening. Our final-final. 10 MR. MANOFF: And that's caller 9244, if you could 11 please press star 6 to unmute. 12 UNIDENTIFIED SPEAKER: (Spanish spoken). 13 MR. MANOFF: The floor is yours. 14 UNIDENTIFIED SPEAKER: (In Spanish, not translated). 15 MR. MANOFF: (Spanish spoken). 16 MS. TURNER: (Spanish spoken). Okay. And everyone 17 else in queue, looks like, have spoken. Yeah. We will 18 be available tomorrow for public comment. We start at 9 19 a.m. tomorrow morning. And so we are going to adjourn. 20 The agenda is posted, and so we are going to adjourn 21 until that time. Tomorrow morning at 9 a.m. And we do 22 hope you'll join us, or encouraging others for public 2.3 comment tomorrow. Thank you. 24 (Whereupon, the public meeting adjourned at 25 6:08 p.m.)

277

CERTIFICATE OF REPORTER

I do hereby certify that the testimony in the foregoing hearing was taken at the time and place therein stated; that the testimony of said witnesses were reported by me, a certified electronic court reporter and a disinterested person, and was under my supervision thereafter transcribed into typewriting.

And I further certify that I am not of counsel or attorney for either or any of the parties to said hearing nor in any way interested in the outcome of the cause named in said caption.

IN WITNESS WHEREOF, I have hereunto set my hand this 14th day of November 2021.

PETER PETTY Certified Court Reporter CER-493

CERTIFICATE OF TRANSCRIBER

I do hereby certify that the testimony in the foregoing hearing was taken at the time and place therein stated; that the testimony of said witnesses were transcribed by me, a certified transcriber and a disinterested person, and was under my supervision thereafter transcribed into typewriting.

And I further certify that I am not of counsel or attorney for either or any of the parties to said hearing nor in any way interested in the outcome of the cause named in said caption.

IN WITNESS WHEREOF, I have hereunto set my hand this 14th day of November, 2021

GINGER BREWER Certified Transcriber CDLT-203